We are IntechOpen, the world's leading publisher of Open Access books Built by scientists, for scientists

5,300 Open access books available 130,000

155M



Our authors are among the

TOP 1%





WEB OF SCIENCE

Selection of our books indexed in the Book Citation Index in Web of Science™ Core Collection (BKCI)

Interested in publishing with us? Contact book.department@intechopen.com

Numbers displayed above are based on latest data collected. For more information visit www.intechopen.com



Chapter

Automation of the Expertise of the Roman Mosaic Arts in Constanta: Analytical and Statistical Models for a Fuzzy Inference-Based System

Silviu Ioniță and Daniela Țurcanu-Caruțiu

Abstract

The biggest problem faced by the specialists in the field of cultural heritage is the identification of the original elements for their separation from the large mass of the mosaic components that come from completions of the different restoration works. This chapter deals with analytical models for statistical evaluation of the morphological and chromatic characteristics that represent suitable metrics for making decisions in the field of cultural heritage. A classifier model based on fuzzy logical inference, which integrates discrete and statistical characteristics of the mosaic components, is presented. The classification will be done in a space of conventional measures (metrics) for identifying and separating the mosaic components. The exemplification of the method is made on the Roman Mosaic of Constanta, a historical monument that is currently in an advanced stage of deterioration and which requires urgent restoration-conservation interventions. This artifact dates from the third or fourth century, (possibly under the emperor Constantine the Great, 306–337); it is a pavement that has decorative elements specific to this marine area, part of a large construction that took place, in antiquity on three terraces, located on the Black Sea on the docks of the old Port Tomis.

Keywords: automatic reasoning, expertise, mosaic artifacts, artificial intelligence

1. Introduction

The mosaic represents a category of monumental art in which the decorative technique of assembling small pieces of ceramic materials, glass, natural stone, etc. is used by gluing them together with a suitable adhesive. The mosaic has a strong visual effect of esthetic nature and is characterized by a high resistance to wear and moisture. Thus, mosaics are an artifact commonly found in archeology specific to many cultures and civilizations since ancient times. As a decorative art and for monumental design, the mosaic technique is also present in the modern and contemporary era.

The mosaic is a component of the tangible immovable cultural heritage when it is found as a work of decorative art within monuments or archeological sites. Ancient mosaics, especially from the Roman period, represent a distinct form of monumental art frequently used on pavements. However, the archeological research of the mosaic floors raises certain problems due to the peculiarities of this type of artifact, namely, the large surface, the uneven wear of the component elements, the degradation of the decorative structure, and the chromaticity of the elements. The investigations on the cultural heritage line encounter problems related to the originality of the work as a whole and to the identification of the elements completed during the possible restorations, as well as the establishment of their chronology [1].

In general, investigations on cultural heritage involve human expertise on the one hand and the involvement of appropriate analysis technologies on the other. Currently, the field of cultural heritage research benefits from information technology in different forms—from traditional databases, digital multimedia archives, to advanced image analysis tools, big data knowledge discovery, and cognitive computing.

The involvement of computer science in archeology has been discussed since the early 1970s by James Doran in his pioneering work [2]. He points out that archeologists collect large amounts of data on complex problems in which information is poorly structured, so the use of computer applications would be indispensable. The major challenge in the field of archeological information is the management of imperfect knowledge in terms of uncertainty and incompleteness of facts. For several decades, human experts have relied on software applications for support in their decisions.

Expert systems are the most popular tools capable of performing logical deductions and automatic reasoning in distinct fields using existing facts and knowledge currently provided by human experts. **Table 1** contains a presentation of knowledge-based applications of expert system type and simulation programs in the field of archeology and cultural heritage investigation, published until 1996 and cited in [3]. Over the last two decades, computer applications have evolved from standalone products to computer systems based on distributed networks and data capable of integrating and accessing multimedia information. Cognitive computing and big data are current benchmarks of information technology that give considerable impetus to the development of artificial intelligence applications in various fields, including archeology [4]. In support of information management in the field of cultural heritage, several major projects, generally funded by the European Union, have been developed.

A distinct category of projects is aimed at digitizing museums and archeological sites, for example, the SMARTMUSEUM (Cultural Heritage Knowledge Exchange Platform) project is a research and development project sponsored under the European Commission's 7th Framework (FP7–216923), as well as the multitude of applications in the field of virtual museums and virtual archeology [5]. All these information technologies together with the advancement of the physical investigation methods of the artifacts, which can provide more and more detailed data related to the nature and structure of the materials, contribute to the development of knowledge-based systems in the field of cultural heritage [6, 7].

In the case of mosaics, as a kind of intangible and immovable cultural heritage, an essential activity is the expertise of the artifact status based on the data on the historical background, the artistic characteristics, the physical structure and condition, as well as possible interventions on it in a certain context.

The first step of the expertise consists in collecting the data and organizing them as characteristic vectors for the classification of the studied objects. The next step is to convert the data into knowledge and make up the pieces of knowledge that will

Application	Type of application/Subject	Reference Ennals & Brough 1982	
_	Expert system translation of an archaeological guide book		
BEAKER	Expert system for the identification and classification of ceramic beakers	Bishop & Thomas 1984	
_	Expert system for ageing horse remains on the basis of tooth characteristics	Brough & Parfitt 1984	
EXCHANGE	Simulation program for studying sociocultural changes in a multi-actor exchange environment	Doran & Corcoran 1985; Doran 1987	
_	Expert system for simulating the interpretation of Seljukid and Greek iconography	cf. Lagrange & Renaud 1985	
CONTRACT	Simulation program to demonstrate a mechanism of discontinuous socio- cultural collapse as provoked by internal change	Doran 1986a	
RHAPSODE	Classification system for Bronze Age axes	Ganascia et al. 1986	
_	Example programs (6) that reproduce complex reasoning processes as reflected in archaeological texts	Gardin et al. 1988	
_	Expert system shell for the identification of finds from excavations	Rugg 1986	
ARCHAEOPTEREX	Expert system for the analysis of bird bones	Baker 1987	
ASPA	Design for an argument support program	Stutt 1988	
FAST	Expert system for functional analyses of stone tools, using metrical and use- wear information	Grace 1989	
KIVA	System emulating the reasoning processes of archaeologists in interpreting hypothetical archaeological sites, based on the findings from American Pueblo cultures		
VANDAL	Expert system for the provenance determination of archaeological ceramics, based on instrumental neutron activation analysis Vitali 1989		
RAPS	Rule-based system for dating Japanese keyhole tombs	Ozawa 1989	
 Expert system prototype for the classification of Bronze Age burials 		Gegerun et al. 1990	
PALAMEDE	Expert system evaluating urbanization evidence for early state societies	Francfort 1991	
ESTELAS	Intelligent database prototype for confirming the existance of social differen- tation in the late Bronze Age in the southwestern Iberian Peninsula, based on warrior decorated stelae		
-	Simulation program for testing contrasting models for the emergence of Upper Paleolithic social complexity Palmer & Doran 1992		
_	Hybrid neural network for archaeofaunal ageing and interpretation Gibson 1992; 1996		
WAVES	Expert system for analyzing and teaching use-wear analysis Van den Dries 1993; 199		
PYGMALION	Expert system for the classification of Phoenician pottery (800-550 BC), by means of pattern recognition		

Table 1.

Examples of archeological applications which handle knowledge by means of artificial intelligence [3].

form the basis of a logical inference system for estimating the conservation status and the degree of intervention on the mosaic.

2. Sources for the construction of the knowledge treasure

The field of cultural heritage research is multi- and interdisciplinary. The work of the experts in this field is quite complex, having the task of identifying and documenting as accurately and completely as possible the artifacts, to monitor their condition in order to make the most appropriate decisions regarding the interventions for the maintenance and restoration of the objects. The main issue of the cultural heritage expert is knowledge management, which is mainly based on collaborative work with specialists from complementary fields: historians, archeologists, plastic artists, ethnographers, and increasingly with specialists in transversal disciplines contributing to the investigation process: chemists, physicists, geologists, biologists, as well as computer scientists. Therefore, the major effort consists in merging information from different fields in an attempt to obtain a consolidated knowledge system regarding the heritage object. Three basic steps are distinguished in the formation of a knowledge system:

- i. Establishing an ontology in the approached field.
- ii. Collecting relevant data.
- iii. Conversion of data into knowledge.

The construction of the ontology is the first stage for organizing the data and information on the path of transforming them into knowledge necessary to solve the problems of a certain domain.

The domain ontology contributes majorly to the ordering of information by describing taxonomies, naming the categories, properties, and relationships between the specific data. Creating an ontology is a challenge that faces problems related to the reliability of information in terms of trust, incompleteness, and correctness.

Another aspect is related to the automatic generation of ontologies, which is in principle completely different from the traditional "manual" generation mode performed by knowledge engineers. Automating the generation of ontologies is also a challenge launched with Semantic Web and related technology Resource Description Framework (RDF) as a specification for data modeling. In this sense, a prominent concept is the knowledge graph used by Google, and it uses the principle of web search engine to extract relevant information and return an infobox which is a subset of structured information for the searched topic. The essential feature of this type of ontological synthesis is that it is generated ad hoc based on access to online resources such as the Wikipedia encyclopedia and the Wikidata, Wikibase, and DBpedia product suite. In this way, the actual construction of the ontology practically overlaps with the ad hoc generation of knowledge by querying large amounts of data from distributed web resources. This is the operating mechanism for virtual assistant applications such as IBM Watson, Google Assistant, Amazon Alexa, Cortana from Microsoft, Bixby from Samsung, or Apple's Siri. These products invoke artificial intelligence and understand natural language but nevertheless cannot provide expert level assistance in some areas, especially due to the lack of structured information.

The main shortcoming of ontology generation applications based on web resources predefined as online encyclopedias is the insufficient refining capacity to cover the particular issue of cultural heritage. Therefore, the constitution of the ontologies specific to the different sub-branches remains an open problem, which will be solved unequally, in time, as the expert communities will carry out concrete collaborative projects. Approaches in this area are reported in the literature [8, 9]. The collection of relevant data on heritage objects is a permanent activity through which systematic information is obtained, this being possible with advanced means of investigation using modern equipment for destructive and nondestructive analysis. The advantage of these methods is that they reveal new aspects, and a relative disadvantage of them would be the high cost of the equipment.

In the case of mosaics, as a decorative surface art, investigating the visual component is essential in obtaining nondestructive morphological and chromatic characteristics of the artifacts. Image-based investigations provide descriptions of the visual forms related to both the structural composition and the chromaticity of the areas of interest. By analyzing the image in the visible spectrum, a number of quantitative and qualitative nondestructive evaluations of the artifacts are possible [10, 11]. They can also provide valuable information and other types of passive scans, such as X-ray scanning, fluorescence, etc., and complementary physico-chemical analyses of an invasive nature, which involve the taking of small samples from the mosaic.

3. Automatic image analysis

Imagery is the main source of data needed to form the knowledge base of an artifact [11]. Different types of descriptors are used to characterize the outline and the interior of the interest form, topology, and morphology of the regions of interest [12], as follows:

- Outline descriptors
- Regional descriptors
- Texture descriptors
- Morphological descriptors

A variety of algorithms for particular descriptors in each family mentioned above are reported in the literature. The first step is to address only those specific algorithms that contribute to the best classification of the regions of interest of the mosaic surfaces.

The next step is to develop consistent knowledge based on the classification obtained. An essential step for accomplishing these steps is the integration of appropriate algorithms for the automation of the image analysis and classification process. All digital image analysis and processing algorithms are based on pixel value which depends on color, illumination, and surface quality. Therefore, information can be obtained on materials and pigments, on the degree of finishing and flatness of the mosaic pieces. The illumination of the surface of interest when acquiring the image influences globally and locally—through reflections and diffusions the value of the pixels. In principle, the image analysis is done on intensity-type images (gray level or with a single color component) and on binary images (black and withe) obtained from the first. Most descriptors, such as contour, regional, and some morphological, operate only on binary images. Thus, the results of the image analysis are strongly dependent on the level of the reference threshold used to separate the gray levels into black and white. The choice of the reference threshold is generally a compromise, its value being influenced by external factors such as ambient lighting, directional light sources, and camera position at the time of image acquisition. In these conditions it is preferable to use those methods of analysis that do not depend on the conversion threshold and operate with measures applied to the intensity images. The basic requirement is to get the best quality images.

3.1 Texture descriptors

A defining visual feature for the morphological characterization of the mosaic is considered the texture. The strongest descriptors for texture are in the category of statistics: contrast, energy, homogeneity, and entropy; they form a vector of statistical characteristics or texture attributes [12, 13]. In summary they are formally described in **Table 2**.

We mention that the statistical measures of contrast, energy, and homogeneity are calculated based on the gray-level co-occurrence matrix (GLCM) derived from the image intensity of interest [13].

The analysis of the chromatic characteristics of the mosaic can provide essential information about general and local wear, about possible restoration interventions. Chromatic analysis is applied independently of texture analysis and uses histograms

Property	Formula	Notes	
Contrast	$\sum_{i}\sum_{j}(i-j)^{2}p(i,j)$	Give a measure of the intensity contrast between the current pixel $p(i,j)$ and its neighbor, applying over the whole image	
Energy	$\sum_{i}\sum_{j}p(i,j)^{2}$	Give the sum of squared pixels value	
Homogeneity	$\sum_{i} \sum_{j} \frac{p(i,j)}{1+ i-j }$	Give a measure of the closeness of distributions of pixel values to matrix diagonal	
Entropy	$- \underset{i}{\overset{\sum}{\sum}} p(i,j) \log_2(p(i,j))$	Give the scalar value of the entropy of the whole image	
F able 2. Itatistical properti	ies used for texture descri	ption.	

of perceptual components of HSV [10]. This proves a method available to the expert for the detailed analysis in the comparative study of various pieces or particular mosaic areas.

3.2 Morphological image descriptors

An image can be considered as an assembly (a lot of component parts) having a similarity of variable topological shape and regularity. The morphological analysis of the image approaches the notion of form by applying transformations consisting of (i) extracting some simpler relevant forms called structural elements, from the complex forms of the image, and (ii) comparing some classes of structuring elements with the elements of the image. Structural elements can be considered as regular polygonal shapes such as square, rectangle, rhombus or octagon, as well as the round disk type. Their size is defined by a single dimensional parameter. An interesting structural element used in our approach is the linear one, in the form of the right-hand segment whose size is controlled by two parameters: its length and its orientation angle, measured against the horizontal axis in the opposite direction to the clockwise. The application of the morphological descriptor on an intensity image with gray levels leads to a transformation of it as shown in **Figure 1**.

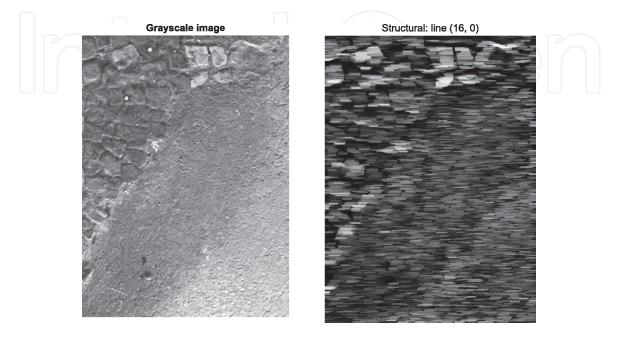


Figure 1. A linear structuring element with length 16 pixels and angle 0° applied to the grayscale picture.

This descriptor is useful in classifying the images of interest as a discriminator for the variation of the cumulative intensity of the pixels according to the length and orientation of the linear structuring element. An algorithm for calculating this discriminator involves calculating the intensity of the pixels for the entire range of lengths and all the angular positions of the structuring element and detecting the maximum intensity variation. The classification of the images evaluated according to the pair (length, angle) of the structuring element (star) gives us a measure of the degree of structuring of the mosaic.

The automation of the expertise for mosaic investigation is possible by integrating the analysis tools in the form of an application program that will provide solutions for classification of the mosaic surfaces by areas of interest.

3.3 Feature vectors for classification

Feature vectors are composed of elements representing statistical measures of the analyzed image. In our study we considered the four descriptors for texture as defined in **Table 2**. They are the basic vector for classifying a set of N images of the same size, obtained by dividing the image of interest. The proper classification consists of applying the k-means clustering algorithm, which evaluates a possible group structure in the data observed for the four descriptors. Thus, proposing a number of k classes in which the given images could fit, the algorithm distributes the observed data based on distance metrics, in k clusters.

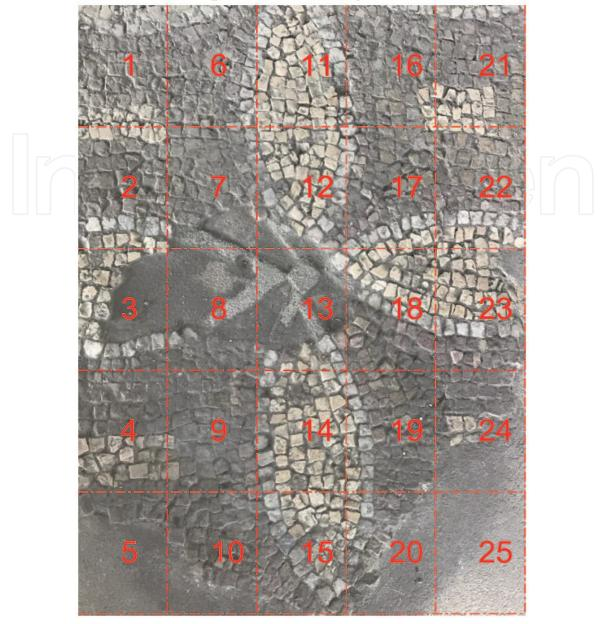
An important aspect for classification is the characterization of clusters in terms of their size, dispersion, and separation. The silhouette of the cluster is dimensionally characterized by the number of elements (objects) that compose it and the value of the silhouette—a number that designates the extent to which a particular object belongs to that cluster. A common dimensional measure of clusters is the average of the silhouette values, the situation being better if the average is higher. Clusters of elements with the values of the closest figure represent a good solution, while values of 0 or even negative denote a confusing belonging of the respective element to one cluster or another or belonging to a wrong cluster.

Clusters can also be characterized in the plane of the characteristic variables, by 2D representations of the points for characteristics taken by two, showing much more clearly the dispersion of data within each cluster by their grouping in relation to the center or weight and possibly the degree of overlap of some clusters.

3.4 Classification examples

Let be the working image taken from Roman Mosaic of Constanta, presented in **Figure 2**, that we propose to classify using the vector of texture characteristics and morphological descriptors. This operation will be performed automatically with the help of an application program developed in MATLAB that uses special functions for image processing [13]. The working steps of the program are as follows:

- The image of interest is read.
- The number of the image division is given by horizontal (*n_x*) and vertical (*n_y*) to obtain *K_max* = *n_x* × *n_y* subimages to be analyzed.
- The number of classes *k_classes* proposed for classification is given.



Original selected picture

Figure 2.

Image of interest divided in 5×5 subimages.

• The program evaluates the formal descriptors, applies the k-means classification algorithm, and performs the clustering of the results.

Figure 3 shows graphically the results obtained for several classification solutions for different number of classes.

If the number of partitions of the image of interest is changed, the classification solutions change accordingly. The following are two situations: for 9, respectively, 16 partitions of the same original image. **Table 3** presents the classification result for the original image divided into nine images of interest based on the structural morphological descriptors, resulting in four classes. Comparatively, classification, based on the vector of texture descriptors in three classes, generates the solution from **Table 4**. **Figure 4** shows how the classification is based on the two categories of descriptors.

A new classification test for the same mosaic portion divided into 16 areas (images) of interest, for k = 3 belonging classes for texture analysis, reveals the

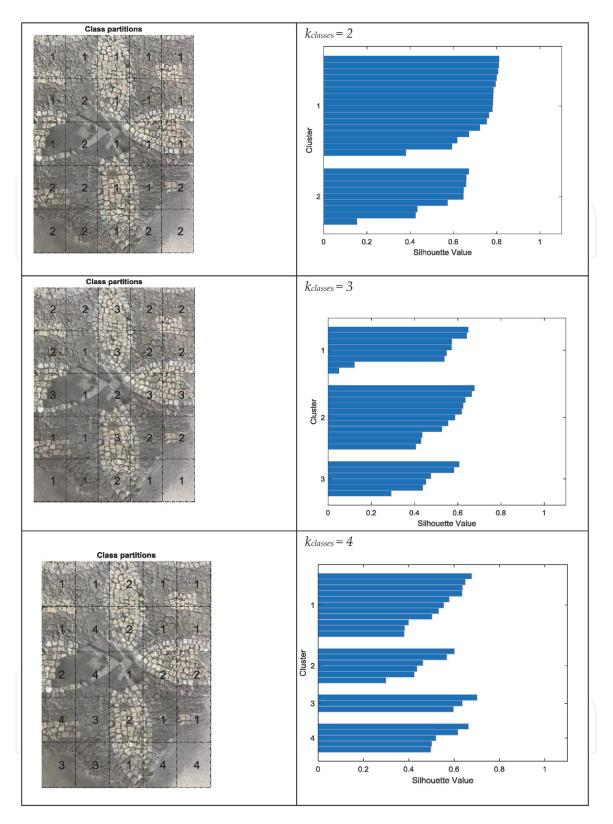


Figure 3. Image classification and clustering.

solution in **Table 5**. The morphological analysis also reveals in this case four classes, and the classification solution is presented comparative in the same table.

Some differences can be noted due to the different numbers of classes and the different natures of the descriptors used in the two cases presented. It is not a question of judging whether one classification or another is correct but rather to explain the plausibility of the solutions obtained. The plausibility of a classification solution is ultimately verified by the human expert who uses visual perception in connection with the domain ontology.

Heritage

Class no.	Image partition no.	Strel parameters (length, angle)
1	1, 2, 4, 7, 8	5, 43°
2	3, 9	2, 122°
3	5	2, 32°
4	6	5, 133°

Table 3.

Classification based on morphological descri	ptors.
--	--------

ssification based on morphological descriptors.		
Class no.	Image partition no.	Descriptors
1	4,8	Contrast, energy, homogeneity, entropy
2	3	
3	1, 2, 5, 6, 7, 9	

Table 4.

Classification based on statistical texture descriptors.

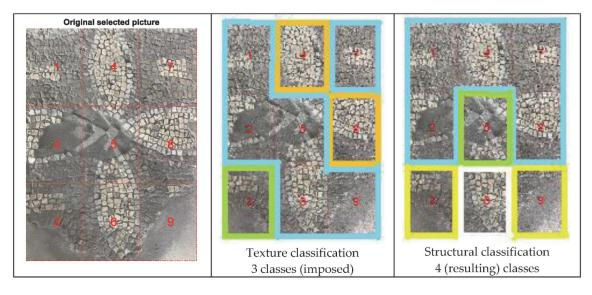


Figure 4.

An example of classifying image partitions into two modes.

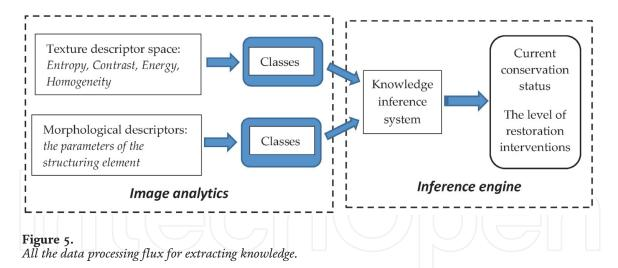
Class no.	Texture classification	Morphology classification	
1	3, 4, 7, 8, 16	1, 2, 3, 7, 9, 10, 11, 13, 14, 15	
2	5, 9,10,14	4, 14	
3	1, 2, 6, 11, 12, 13, 15	5, 16	
4		8, 12	

Table 5.

Image partitions grouped on classes.

4. The system of knowledge inference

The step of converting the data into knowledge is done by interpreting the clusters obtained after classification in the space of the descriptors in correlation with elements of the ontology in the mosaic field. Thus, the relationships between the mosaic descriptors generate different classification solutions that will logically



connect with conclusions regarding the current conservation status of the mosaic, respectively the degree of intervention on it. In **Figure 5**, the process of data fusion for knowledge construction is presented schematically.

4.1 Building knowledge

The main technique used here for representing knowledge is based on rules that operate with hypothesis-type and conclusion-type sentences. A rule is an assertion with the generic structure If () -Then () implementing a conditional relationship between a premise and a consequence. The linguistic terms for the construction of sentences in the composition of the rules are the names of the quantitative descriptors of image analysis, as well as qualitative attributes regarding the state of the artifact and the restoration intervention on it. These linguistic terms are actually variables defined on numerical discourse domains and make the connection between numerical and knowledge space. There are input variables in the premise part of the rules and output variables in the conclusion part. The input variables are of a physical type defined on real numerical discourse domains, while the output variables are more or less qualitative and are represented on conventional definition domains.

Table 6 presents the variables manipulated in the knowledge formation process for the characterization of the mosaic and their fields of description.

The intervention on the mosaic has the following classes:

i. Original (artifact without intervention).

ii. Little (a small surface restoration).

iii. Possible (a multi-zone restoration).

iv. Obvious (a larger surface restoration), which can be *right* or *incorrect*.

The current state of conservation of the mosaic has the following four classes: *very good*, *good*, *poor*, and *very poor*.

In practice, different combinations can be found in the correspondence matrix of the two qualitative variables.

The representation of knowledge in the form of rules is based on the cause-effect relationships observed between the input and output variables. Following the experiments, the relationships between the image descriptors were monitored, and the sensitivity and consistency of the dependencies were identified by analyzing the clusters from the perspective of their separation (distinction) and the scattering of

Variable	Туре	Definition	
Clusters similarity	Input	Dimensional similarity ratios between two clusters	
Cluster dimension	Input	Number of elements of the cluster (width)	
Cluster component dispersion	Input	Uniformity of silhouette values, usually the average of the values on the cluster	
Number of structural classes	Input	Resulting combinations between dimensions and positions of the reference structural element (e.g., a linear segment)	
Dimension of structuring element	Input	Morphological measure	
Entropy	Input	Texture descriptor	
Energy	Input	Texture descriptor	
Contrast	Input	Texture descriptor	
Homogeneity	Input	Texture descriptor	
Intervention	Output	Conventional from 0 to 10	
Conservation	Output	Conventional from 0 to 10	

Table 6.

Variables for knowledge building.

data within the clusters. We used, for example, another image of Roman Mosaic of Constanta containing original portions in different degradation states and portions with obvious interventions, which was classified into three classes as shown in **Figure 6**. The following are observed:

- a. The largest group of portions is *class 1*, which contains poorly preserved mosaic—with varying degrees of wear, with significant defects, including missing elements, possibly with limited, incorrect intervention.
- b. A large group of analyzed portions is *class 2*, which contains well-preserved original mosaic.
- c. *Class 3* is the most restricted in this case; it contains only two portions where it is intervened obviously, incorrectly.


The dendrogram (**Figure 6c**) provides useful information on the relatedness (relationships in terms of similarity) of the analyzed images.

Analyzing the dependencies of the data in the descriptor space, it is found that the most distinct groups are noted in the following relations:

- Contrast vs. homogeneity (see Figure 7a)
- Contrast vs. energy (see Figure 7b)
- Contrast vs. entropy (see **Figure 7c**)

Therefore, these dependencies provide us with the first source of facts for constituting knowledge. The following sentences link the numerical data with the expert's observations:

• Mosaic is well preserved (class 2): Contrast is high, entropy is high, energy is low, and homogeneity is low.



(a) Original classified picture

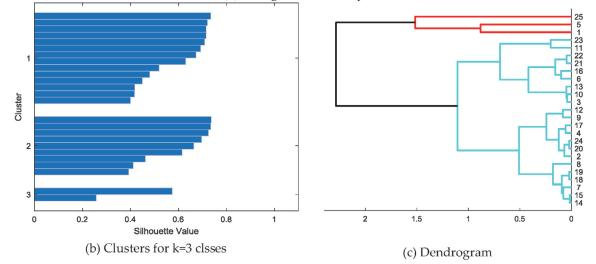
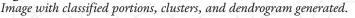


Figure 6.



- Mosaic is poorly preserved (class 1): Contrast is medium (i.e., lower than in the previous class), entropy is medium, energy is medium, and homogeneity is medium.
- Mosaic has obvious intervention (class 3): Contrast is low, entropy is low, energy is high, and homogeneity is high.

Some interpretations on the statistic descriptors are given in following in order to provide a better understanding of their meanings in this study. The entropy is probably the most popular descriptor in information theory counting the randomness of a system states. It is conceptually close related on entropy thermodynamics in terms of order and disorder in a multiparticle system. Basically, high entropy denotes disorder, a lot of diversity, so a wealth of details. Usually, the degradation of artifacts leads to the loss of original details which is reflected in lower entropy.

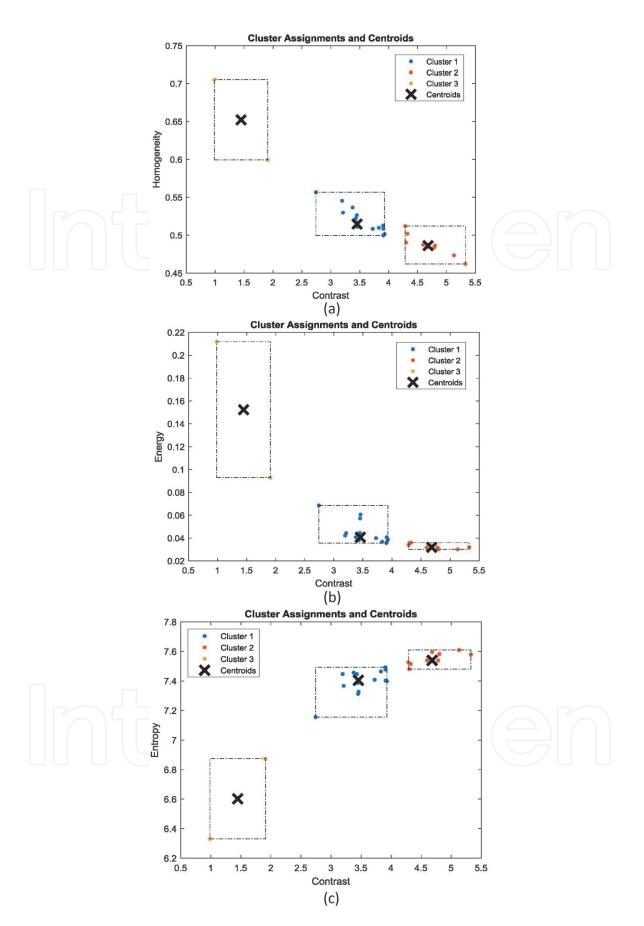


Figure 7.

(a) Data grouping in the contrast-homogeneity plan. (b) Data grouping in the contrast-energy plan. (c) Data grouping in the contrast-energy plan.

Thus, in the case of the studied mosaic artifact, it is observed that the entropy decreases in the areas susceptible to degradation due to wear or lack of elements. Moreover, the entropy is even lower in the case of coarse restoration interventions.

However, entropy is not an absolute indicator to quantify the integrity of the mosaic texture. Some confusion is possible if entropy is considered as the only descriptor, and therefore contrast is considered as a descriptor of discrimination. Contrast is a measure of the difference in intensity of a pixel in the image relative to its neighbor, which is calculated over the entire image. For a constant image, the contrast is zero. Therefore, the contrast is higher for mosaic areas with many better contoured details.

Homogeneity is a statistical measure for approximating the distribution of pixel values in relation to the diagonal of the gray-level co-occurrence matrix. For a purely diagonal matrix, the homogeneity has a maximum value of 1. This makes the surfaces without morphological and chromatic details to have high homogeneity.

Finally, energy is a global indicator of the image that increases with its chromatic intensity and uniformity. Therefore, the energy is higher on evenly colored portions and decreases in proportion to the complexity of the texture details. A constant image has a maximum energy of 1. Energy can be a good discriminating indicator for restored mosaic portions.

4.2 Estimators with fuzzy logic

The fuzzy approach is fully justified for the mosaic expertise issue. First of all, the fuzzy logic works well with the uncertainty of the decision model and in conditions of uncertainty of the numerical data. Fuzzy logic treats physical and qualitative variables by providing a consistent and robust response in roughly defined approximate conditions.

The current state of conservation of the mosaic is a qualitative, subjective attribute, which can be conventionally quantified on a rating scale from 0 to 10, zero corresponding to "very poor" and grade 10 to "very good." The intervention is also a qualitative characteristic that can be evaluated quantitatively by the extent of the restored areas. When the intervention is certain, the question arises to evaluate whether the restoration was correct or incorrect. The correctness of the mosaic restoration is also a qualitative attribute, but which can be evaluated quantitatively in comparison with original areas. The metrics used for the qualitative evaluation of the mosaic result from the automatic classifications based on image descriptors in numerical form that will serve as inputs for estimators with fuzzy logic.

In principle, a system of fuzzy estimators consisting of independent blocks for partial decisions will be built, which will be linked to generate the final decision regarding the state of conservation of the mosaic, respectively the intervention on it.

4.2.1 Designing the fuzzy estimator

The proposed estimator operates with three input variables: two texture descriptors of the evaluated image (contrast and energy) and a quantifier for the consistency of the class, respectively the width of the cluster to which the evaluated image belongs. Input variables are described by fuzzy sets defined on real numeric fields of speech. The output variables (from the conclusions) are described by fuzzy sets on conventional definition fields for the current state of conservation, respectively, for the degree of intervention, as shown in **Figure 8**. The generic assertion for constructing the first fuzzy inference block will be of the following form:

If (Contrast is {Low, Medium, High}) and (Energy is {Low, Medium, High}) then (Conservation is {Very Poor, Poor, Good, Very Good})

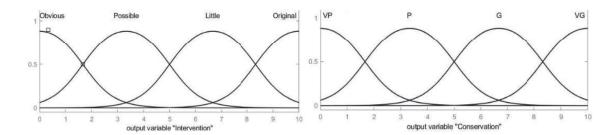
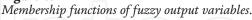


Figure 8.



The third variable results from the automatic classification and represents the size of the class in which the evaluated image falls, being quantified by the width of the cluster of the respective class, as a percentage in relation to the total number of elements. This variable intervenes with the output of the first block, as an input to the second block of the fuzzy system, which estimates the degree of intervention on the mosaic. The generic assertion for the second fuzzy inference block is as follows:

If (Conservation is {Very Poor, Poor, Good, Very Good}) and (Cluster_Width is {Small, Medium, Big}) then (Intervention is {Obvious, Possible, Little, Original})

The design of the blocks with fuzzy logic and the implementation of the functional model was done with the Fuzzy Logic Toolbox and the Simulink package in the MATLAB programming environment. The functional system, which estimates, based on the input data resulted from the processing of the image of interest—the conservation status and the intervention level—is shown in **Figure 9**.

4.2.2 Results and interpretation

With the help of the software modules for processing and decision based on fuzzy logic presented above, the mosaic in **Figure 10** was evaluated resulting in the graphs presented in **Figure 11** with the notes for the Kmax = 25 portions of the artifact.

First we observe a few peaks on the *conservation* curve (circle markers) that corresponds to the images with the numbers 3, 6, 10, 11, 13, 16, 21, 22, and 23. They are all above the level 6.7, which belongs to the class good. Two of them, 11 and 23, are qualified towards very good class. Other remarkable points on the same curve denote minimal values (square markers) that correspond to images 1 and 25, which are qualified as poor and very poor, respectively. The low grades also have the

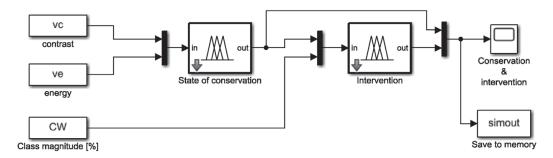


Figure 9. Model of fuzzy inference system.


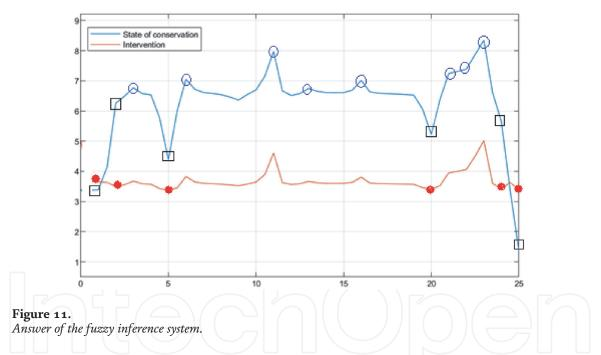


Figure 10. *Mosaic artifact partitioned into 25 subimages for analysis.*



images with numbers 5 and 20 but also 2 and 24. All these belong rather to the poor image class.

The interpretation of *intervention* curve reveals some peaks, which, however, do not exceed grade 5 as are images 11 and 23. They show the best preserved parts of mosaic but few interventions are not excluded. On the contrary, the points marked with red points denote possible interventions for images that were already qualified as poor. These images are 1, 2, 5, 20, 24, and 25 that were detected with obvious level of intervention and visually confirmed as such.

5. Conclusions

Automatic analysis of images with mosaic-type artifacts and automatic classification of images of interest is sustainable and efficient. The mathematical tools for the analysis of textures are powerful enough if they are combined into feature vectors to obtain classification solutions.

It turns out that the development of logical inference systems using the mosaic ontology is possible and perfectible at the same time, by introducing new variables to refine the decision.

In this chapter we have integrated into a software application functions for processing the data from the images and calculating some descriptors needed in the classification process. We also presented a solution for using artificial intelligence models consisting of fuzzy inference systems for knowledge in the field of mosaic expertise. Fuzzy systems are estimators for solutions of framing the mosaic portions in the conservation-intervention matrix. The rule bases reflect the human expertise that can then be applied repetitively, thus allowing the automation of decision support within the management of cultural heritage.

The obtained results prove the concept and validate the proposed solution at the experimental level. Like any logical-formal model, validation under relevant conditions is dependent on the correctness of the data. Thus, for a correct analysis, the images of the mosaic, as a primary source of data must meet certain conditions from the acquisition phase, as follows:(i) to be taken at an angle right to the surface of the mosaic (in the direction of normal); (ii) to be captured under uniform lighting conditions, without shadows, reflections, etc.; (iii) to be taken from the same height (constant distance) for the entire surface: and (iv) the resolution must be as high as possible.

Other directions for improving the system response and achieving a ready-touse system for mosaic expertise would be to merge several chromatic variables and descriptors, as well as research to find new morphological descriptors.

Acknowledgements

This study was supported by the grant PN-III-P1-1.2-PCCDI-2017-0476, no. 51PCCDI/2018, from UEFISCDI-MEN.

Author details

Silviu Ioniță^{1*} and Daniela Țurcanu-Caruțiu²

1 Regional Center of Research and Development for Materials, Processes and Innovative Products Dedicated to The Automotive Industry (CRC&D-Auto), University of Pitești, Pitești, Romania

2 Center of Expertise of Artworks by Advanced Instrumental Methods (CEOAMIA), Ovidius University, Constanța, Romania

*Address all correspondence to: silviu.ionita@upit.ro

IntechOpen

© 2020 The Author(s). Licensee IntechOpen. This chapter is distributed under the terms of the Creative Commons Attribution License (http://creativecommons.org/licenses/ by/3.0), which permits unrestricted use, distribution, and reproduction in any medium, provided the original work is properly cited.

References

[1] International Committee for the Conservation on the Mosaic. Available from: https://iccm-mosaics.org/

[2] Doran J. Systems theory, computer simulations and archaeology. World Archaeology. 1970;**1**(3):289-298

[3] Van Den Dries, Monique Henriëtte. Archaeology and the application of artificial intelligence: Case-studies on use-wear analysis of prehistoric flint tools. 1998. Available from: https:// openaccess.leidenuniv.nl/handle/1887/ 13148 [Accessed: 30 October 2019]

[4] Puyol-Gruart J. Computer science, artificial intelligence and archaeology. BAR International Series. 1999;**757**:19-28

[5] Berni M et al. Smartmuseum: A cultural heritage knowledge exchange platform based on ontology-oriented, context-aware and profiling systems. In: Proceedings of 2009 Electronic Imaging and the Visual Arts EVA'09. 2009

[6] Prabawasari VW et al. Knowledgebased systems in the information system of Indonesian C. In: DEStech Transactions on Environment, Energy and Earth Sciences SEEIE. 2016

[7] Poux F et al. 3D point clouds in archaeology: Advances in acquisition, processing and knowledge integration applied to quasi-planar objects. Geosciences. 2017;7(4):96

[8] Fernández-López M. Overview of methodologies for building ontologies.
In: IJCAI99 Workshop on Ontologies and Problem-Solving Methods: Lessons Learned and Future Trends. Vol. 430.
1999

[9] Corcho O, Fernández-López M, Gómez-Pérez A. Methodologies, tools and languages for building ontologies. Where is their meeting point? Data & Knowledge Engineering. 2003;**46**(1): 41-64 [10] Ioniță S, Țurcanu-Caruțiu D. Intelligent image processing and optical means for archeological artifacts examination. In: Advanced Methods and New Materials for Cultural Heritage Preservation. London: IntechOpen; 2019

[11] van der Maaten L, Boon P, Lange G, Paijmans H, Postma E. Computer vision and machine learning for archaeology.
In: Proceedings of Computer Applications and Quantitative Methods in Archaeology. 2006. pp. 476-482.
Available from: https://publikationen.
uni-tuebingen.de/xmlui/bitstream/
handle/10900/61550/CD49_Maaten_
et_al_CAA2006.pdf

[12] Vertan C, Ciuc M. Fundamental Techniques of Processing and Analysis of Images (in Romanian). Bucharest: Matrix Rom; 2007. pp. 182-184

[13] Matlab product documentation [online]. Available from: https://www. mathworks.com/help/images/ref/reg ionprops.html [Accessed: 15 June 2018]

