

The Saqqara Necropolis through the New Kingdom

Biography of an Ancient Egyptian Cultural Landscape

> *B*γ Nico Staring

culture \mathscr{E} history of the ancient near east

The Saqqara Necropolis through the New Kingdom

Culture and History of the Ancient Near East

Founding Editor

M.H.E. Weippert

Editor-in-Chief

Jonathan Stökl

Editors

Eckart Frahm W. Randall Garr B. Halpern Theo P.J. van den Hout Leslie Anne Warden Irene J. Winter

VOLUME 131

The titles published in this series are listed at *brill.com/chan*

The Saqqara Necropolis through the New Kingdom

Biography of an Ancient Egyptian Cultural Landscape

Ву

Nico Staring



BRILL

LEIDEN | BOSTON



This is an open access title distributed under the terms of the CC BY-NC-ND 4.0 license, which permits any non-commercial use, distribution, and reproduction in any medium, provided no alterations are made and the original author(s) and source are credited. Further information and the complete license text can be found at https://creativecommons.org/licenses/by-nc-nd/4.0/

The terms of the cc license apply only to the original material. The use of material from other sources (indicated by a reference) such as diagrams, illustrations, photos and text samples may require further permission from the respective copyright holder.

Library of Congress Cataloging-in-Publication Data

Names: Staring, Nico, author.

| Names: Staring, Nico, author. | | | | |
|---|--|--|--|--|
| Title: The Saqqara necropolis through the New Kingdom : biography of an ancient | | | | |
| Egyptian cultural landscape / by Nico Staring. | | | | |
| Description: Leiden ; Boston : Brill, [2023] Series: Culture and history of the | | | | |
| ancient Near East, 1566-2055 ; volume 131 Includes bibliographical references | | | | |
| and index. | | | | |
| Identifiers: LCCN 2022045508 (print) LCCN 2022045509 (ebook) | | | | |
| 1SBN 9789004467132 (hardback) ISBN 9789004467149 (ebook) | | | | |
| Subjects: LCSH: Ṣaqqārah (Egypt)–Antiquities. Memphis (Extinct city) Tombs– | | | | |
| Egypt–Ṣaqqārah. Tombs–Egypt–Memphis (Extinct city) Cultural | | | | |
| landscapes–Egypt–Ṣaqqārah. Cultural landscapes–Egypt–Memphis (Extinct | | | | |
| city) Excavations (Archaeology)–Egypt–Ṣaqqārah. Excavations | | | | |
| (Archaeology)–Egypt–Memphis (Extinct city) Egypt–History–New Kingdom, | | | | |
| ca. 1550-ca. 1070 B.C. | | | | |
| Classification: LCC DT73.S3 S73 2023 (print) LCC DT73.S3 (ebook) | | | | |
| DDC 932/.2–dc23/eng/20220927 | | | | |
| LC record available at https://lccn.loc.gov/2022045508 | | | | |
| LC ebook record available at https://lccn.loc.gov/2022045509 | | | | |
| | | | | |

Typeface for the Latin, Greek, and Cyrillic scripts: "Brill". See and download: brill.com/brill-typeface.

ISSN 1566-2055 ISBN 978-90-04-46713-2 (hardback) ISBN 978-90-04-46714-9 (e-book)

Copyright 2023 by Nico Staring. Published by Koninklijke Brill NV, Leiden, The Netherlands. Koninklijke Brill NV incorporates the imprints Brill, Brill Nijhoff, Brill Hotei, Brill Schöningh, Brill Fink, Brill mentis, Vandenhoeck & Ruprecht, Böhlau, V&R unipress and Wageningen Academic. Koninklijke Brill NV reserves the right to protect this publication against unauthorized use.

This book is printed on acid-free paper and produced in a sustainable manner.

For Rohan and Bodhi

•••

Contents

Preface and Acknowledgements XI List of Figures, Plates and Tables XV Abbreviations XXIII

1 A Quiet and Desolate Plateau, Once Bustling with Life 1

- 1.1 Theme, Rationale, and Scope of This Book 1
- 1.2 The 'Walking Dead' at Saqqara
- 1.3 Problems and Research Questions 7
- 1.4 A Few Notes on Landscape Archaeology 12
- 1.5 Landscape Biography 13
- 1.6 Structure of This Study 17

2 Exploring Landscape: Layerdness, Temporality, Authorship 18

- 2.1 The Layered Landscape 18
- 2.2 Landscape and Temporality 25
- 2.3 Landscape's Temporal Paradox 29
- 2.4 The Landscape Connecting Moments in Time 33
- 2.5 Landscape Authorship 39
- 2.6 Pitfalls of Desired Life-Paths 41
- 2.7 Landscape, Temporality, and Heritage Practices 46
- 2.8 Landscape and Social Norms 50

3 The Memphite Necropolis at Saqqara in the New Kingdom 54

- 3.1 Topography of the North Saqqara Plateau and Its Eastern Escarpment 54
- 3.2 The North Saqqara Wadi's: A Network of Desert Roads 61
- 3.3 The River Nile and Its Changing Floodplain 63
- 3.4 A Scattered Cemetery? 67
- 3.5 The Necropolis as a Space Inhabited by the Living and the Dead 70
- 3.6 A Myriad of Tomb Numbering Systems (and Their Absence) 73
- 3.7 Introducing a New Tomb Numbering System for the Saqqara New Kingdom Necropolis 78
- 3.8 Memphite Tombs and Tomb Clusters Not Included in This Study 79

4 The Unas South Cemetery 83

- 4.1 Extent of the Cemetery 83
- 4.2 History of Excavation 84
- 4.3 Notes on the Site before the New Kingdom 88
- 4.4 The New Kingdom before the Amarna Period 90
- 4.5 The Expanding Cemetery in the Reign of Amenhotep 111 110
- 4.6 The Amarna Period 120
- 4.7 Post-Amarna Period: Reign of Tutankhamun 123
- 4.8 Excursus: The Memphite Tomb of Horemheb 133
- 4.9 Transition of the 18th to the 19th Dynasty 146
- 4.10 The Cemetery's Lateral Growth in the Early 19th Dynasty 153
- 4.11 Reign of Ramesses 11, First Half 161
- 4.12 Reign of Ramesses 11, Second Half 170
- 4.13 The 'Labyrinth' at Its Most Complex: Towards the End of the New Kingdom 186

5 The Teti Pyramid Cemetery and the Cliff of Ankhtawy 201

- 5.1 Setting the Scene 201
- 5.2 A New Kingdom Cemetery Founded on the Remains of the Old Kingdom 203
- 5.3 Methodological Problems with Virtually Recreating a Largely Lost Cemetery 205
- 5.4 Notes on the Extent of the Cemetery 206
- 5.5 A Cemetery of Pit-Burials 207
- 5.6 Evidence for Above-Ground Markers of Pit-Burials 210
- 5.7 The Earliest Evidence for Tomb Chapels: Reign of Amenhotep 111 213
- 5.8 Late 18th Dynasty: Amarna and Post-Amarna Period 221
- 5.9 Ramesside Period 228
- 5.10 Rock-Cut Tombs in the Cliff of Ankhtawy 241

6 The Dead and the Living in the Memphite Cultural Landscape 250

- 6.1 The Place of the Tomb in the Memphite Cultural Landscape 250
- 6.2 The Sokar Festival at Memphis 255
- 6.3 From Object to Landscape: The Sokar Festival and the Stela of Ptahmose (MMA 67.3) 258
- 6.4 The Cemetery En Route to the Serapeum 273
- 6.5 Temples of Millions of Years and Their Relationship to the Necropolis 277
- 6.6 On *Wadi's* and Pyramid Causeways: Accessing the Teti Pyramid Cemetery 283

6.7 Closing Note on the Landscape of the Living East of the Teti Pyramid Cemetery and the Cliff of Ankhtawy 288

7 Saqqara through the New Kingdom: Synthesis and Final Thoughts 291

- 7.1 A Cultural Landscape Forever in the Making 291
- 7.2 Unas South Cemetery 293
- 7.3 Teti Pyramid Cemetery and the Cliff of Ankhtawy 298

Catalogue of New Kingdom Tombs at Saqqara 302

Bibliography 465 Index 516

Preface and Acknowledgements

This book is the product of a years' long interest in the New Kingdom necropolis at Saqqara, probably ignited during a lecture offered to prospective Egyptology students at Leiden University way back in 1999. The sixteen-year old me had to wait another two years before enrolling in (Near Eastern) Archaeology in 2001, and it was not until 2007 that I could finally participate in the excavations at Saggara organised by the Leiden Museum of Antiquities (RMO) and Leiden University. My deep interest in the site ultimately led to a PhD research proposal, which was awarded with an IPRS research grant by the Australian government, and an MQRES grant awarded by Macquarie University. It allowed me to conduct my doctoral research at that university in Sydney, Australia (2012-2015). The thesis-by-publication model that I adopted resulted in a number of academic journal articles that mainly focused on various monumental tombs built for the Memphite elite in the 2nd millennium BCE. These tombs were accessed by early-19th century explorers and antiquities diggers, and had since been lost under the shifting desert sands of the North Saqqara plateau. My study combined the information available through these early explorers, such as mid-19th century photographs capturing now-lost monuments, tomb elements dispersed over public and private collections around the globe, and the actual archaeological data excavated in the last half a century or so. Still, many questions remained unanswered after finishing my research. For one thing, up to that time, there had been no studies that aimed to contextualise the known tombs in their environmental setting. The present publication aims to fill this lacuna.

This book is the outcome of a study conducted within the research project entitled 'The Walking Dead at Saqqara: The Making of a Cultural Geography', funded with a VIDI Talent Scheme research grant awarded by the Dutch Research Council (NWO), dossier no. 016.vidi.174.032, and hosted at the Leiden University Institute for Area Studies (LIAS). Lara Weiss (National Museum of Antiquities, Leiden) conceived the idea of writing the research proposal at around the time of the 'Abusir and Saqqara in the Year 2015' conference held in Prague. We then combined forces with Ramadan Hussein (Eberhard Karls University of Tübingen) and wrote the proposal in fruitful collaboration. Unfortunately, we did not succeed in securing funding at our first attempt, so we decided to rework the proposal and re-submit it the next year. All extra efforts paid off, and the project, led by Lara Weiss, was officially started in autumn 2017. Due to Ramadan's obligations on another successfully funded project of his, the third position within the research team was then taken up by Huw Twiston Davies, who had just received his PhD from the University of Liverpool.

During the last two years of my fellowship, the covid-19 pandemic made doing research particularly challenging. Access to resources was greatly limited due to the year-long closure of the Netherlands Institute of the Near East (NINO) library in Leiden. In addition, conducting archaeological fieldwork at Saqqara has been impossible since the spring season of 2019. Thus, altogether two brief seasons of work in 2017 and 2018 were used to gather new data from the field. It also meant that much of the initial research plans had to be changed. For example, the projected geophysical subsurface survey of the area surrounding the archaeological concession area had to be postponed, and it has not been possible to obtain GPS data on the spot, necessary for the production of the plans used through this book. All in all, this study relied more heavily on archival and published material and less on fresh finds from the field although there was no shortage of material to work on!

The lion's share of the last two years of work were done from the home 'office', often in the company of an enthusiastic toddler and, since almost a year now, a newborn competing for attention also. Absolutely much fun, but not necessarily contributing much to one's research productivity, especially in the critical final stages of writing a book. The combination of factors just described led to the situation where the present book was far from finished towards the end of contract at Leiden University. This created a rather stressful situation, further augmented by the uncertain future of an early-career researcher. It was therefore a big relief to receive news that my research proposal for a next project was granted. It secured my position as a postdoctoral researcher (Chargé de recherches) of the Fonds de la Recherche Scientifique—FNRS at the University of Liège in Belgium. Much of the writing of the present book was done during the first four months of my fellowship at Liège, as well as during the final months of my one year dual appointment at Leiden University and KU Leuven University (postdoctoral teaching position). Therefore, in addition to NWO and Leiden University's LIAS, my two other employers should also be thanked for making it possible to spend time on writing this book.

The first individuals that I should like to thank here are the three members of the Walking Dead research team, Lara Weiss, Huw Twiston Davies, and Ramadan Hussein. It is largely due to the confidence and perseverance of Lara that this project came into existence in the first place.

This research relies heavily on the data gathered by the former EES-Leiden and current Leiden-Turin archaeological expedition to Saqqara in collaboration with the 3D Survey Group of the Politecnico di Milano. I am much indebted to all past and present field directors, in particular Geoffrey Martin, Maarten Raven, René van Walsem, Lara Weiss, Christian Greco, Paolo Del Vesco, and Daniel Soliman. All other past and present team members are also much thanked, and I should like to single out Barbara Aston, who has always been happy to answer my questions and offer feedback on my written work, and Corinna Rossi, who shared preliminary results of her work.

Writing this book would not have been possible without the permission to work at Saqqara, which the Egyptian authorities granted to the Leiden-Turin expedition and its forerunners. I should like to express my gratitude to H.E. Prof Khaled el-Anany, Minister of Tourism and Antiquities, the current and previous Directors and Chief Inspectors of Saqqara, colleagues in the antiquities department, and all others who have worked with the expedition over the years.

At Saqqara, I should like to thank my dear friends and colleagues, Ola el-Aguizy and Mohammad M. Youssef. They have been incredibly generous in sharing information and keeping me up to date on the results of their archaeological work. I am much looking forward to many more years of working in the field alongside them.

In a way, the present book builds further on the subject explored for my PhD, and I thank my former supervisors, Boyo Ockinga and Susanne Binder, for their guidance during the 3.5 years spent working Down Under. My new project at the University of Liège explores different aspects related to the Memphite necropolis, and I should like to thank Dimitri Laboury for exchanging many ideas.

In the course of my postdoctoral fellowship in Leiden, I have had the pleasure to participate in various conferences and projects related to the subject under study. It created opportunities to engage with the material from different angles, and to exchange ideas with a large number of scholars. In particular, I should like to thank Filip Coppens and all members of the Czech Science Foundation research project 'Continuity, Discontinuity, and Change' (2019–2022) at the Czech Institute of Egyptology of Charles University, Prague, in particular the members of the New Kingdom workgroup, Gabriele Pieke and Dana Bělohoubková; Fredrik Hagen, Rune Olsen and Daniel Soliman, organisers of the 'Tomb Construction in New Kingdom Egypt' international conference held at the University of Copenhagen (2017); and Ángeles Jiménez-Higueras, who initiated the 'New Approaches to Ancient Egyptian Funerary Landscapes' session during the 6th Landscape Archaeology Conference in Madrid (2021).

Fellow Saqqara enthusiasts (in addition to those already mentioned), Anne Herzberg, Beatrix Gessler-Löhr, Vincent Oeters, Jacobus van Dijk, Alain-Pierre Zivie, Hana Navrátilová, Julia Hamilton, Elaine Sullivan, Tarek Tawfik, and Daniela Picchi are thanked for sharing their thoughts on the subject, and for offering very helpful insights. I am also grateful to all those who helped me with the photographic material and line drawings published in this books: W. Raymond Johnson (The Epigraphic Survey, Oriental Institute, The University of Chicago); Robbert Jan Looman (RMO photo department); Caris-Beatrice Arnst (Ägyptisches Museum und Papyrussammlung, Berlin); Athena van der Perre (The sura Project, Royal Museums of Art and History, Brussels); Claudia Lacher-Raschdorff and Mustafa Tupev (Deutsches Archäologisches Institut, Abteilung Kairo); Campbell Price and John Dittmer (Glasgow Museums Saqqara Geophysical Survey Project), Ian Carroll (Institute of Archaeology, University College London); JP Witteman (Buro JP); and Anna Consonni (Museo Archeologico Nazionale di Firenze).

Sasja van der Vaart-Verschoof read the final draft of the book manuscript, and corrected the English text, saving me from numerous errors and 'Dunglish' grammar.

The final manuscript was professionally handled by the skilful people at Brill Academic Publishers, and I should like to express my gratitude to Katelyn Chin, acquisitions editor Ancient Near East & Jewish Studies, for accepting the book proposal, Emma de Looij, associate editor, for guiding me through the process, the CHANE series editors, and the two anonymous peer reviewers of the manuscript.

Finally, I would like to thank my family for their unwavering support. The research-related absences in particular put a lot of pressure on the home situation, especially one that includes young kids. Thanks are in particular due to my wife, Karuna, for her understanding, patience, and love. My kids, Rohan (2017) and Bodhi (2021), made the coming about of this book a *big* challenge, yet enriched my life in so many ways. I hope they will remain as curious-minded as they are now, and it is to them that I dedicate this book.

Leiden and Liège, February 2022

List of Figures, Plates and Tables

Figures

- 1 Map of Egypt. Image by the author 2
- 2 The early-19th century excavations transformed the surface of the North Saqqara desert plateau into a moon-like landscape. Photograph by the author, 2019 8
- 3 The mud-brick 'skeleton' of the tomb of Ry (038/USC). Photograph by the author, 2013 $\,$ 10 $\,$
- 4 Buried courtyards of New Kingdom tombs in the Unas South Cemetery. Photograph by the author, 2019 10
- 5 View down an alley in the modern-day village of Edfu, built on the old *tell*. Photograph by the author, 2007 19
- View of the Teti Pyramid Cemetery, facing south. Photograph by the author,
 2013 21
- Relief-decorated pilaster from the tomb of Amenemone (213/TPC), Paris, Musée du Louvre B 48 = E 3028. Photograph © 2016 Musée du Louvre / Christian Décamps 22
- 8 The excavation of the 'New Kingdom' necropolis at Saqqara in full progress, 2019. Photograph by the author, 2019 23
- 9 Site transformation processes in action while excavating during a sandstorm.
 Photograph by the author, 2007 28
- An example of a multitemporal urban landscape: image of Leiden, 2019.
 Photograph by buro JP 30
- An example of a multitemporal urban landscape: image of Leiden, c. 1900.
 Photograph by Deyhle's Lichtdrukken, Retrieved from Erfgoed Leiden en omstreken, public domain 34
- "Lugdunum Batavorum—Anno 1675" City plan of Leiden, 1675. Copper engraving by Christiaan Hagen, Retrieved from Erfgoed Leiden en omstreken, public domain 35
- Concentric marks scratched in the pavement of Meryneith/re's (032/USC) entrance doorway. Photograph courtesy of the Rijksmuseum van Oudheden, Leiden 36
- 14 The plans of a selection of New Kingdom tombs built in the North Saqqara plateau. Image by the author 43
- 15a Lithograph of a watercolour by David Roberts, titled "Bazaar of the Silk-Mercers, Cairo". After Haghe, L., Roberts, D. (1846–1849), *Bazaar of the Silk Mercers*, Retrieved from the library of congress,
 www.loc.gov/item/2002718712/ 49

- 15b The Al Ghouriyya area behind the mosque-madrassa and mausoleum of al-Ghouri, Cairo, 2006. Photograph by the author, 2006 49
- Information panel signalling "The New Kingdom Cemetery of Saqqara".
 Photograph by the author 50
- 17 The western side of the southern cliff of the Bubasteion. Photograph by the author, 2019 56
- 18 The eastern escarpment of the North Saqqara plateau. Photograph by the author, 2019 57
- 19 Aerial photograph of the former seasonal lakes to the east of the Old Kingdom pyramids at Abusir. The UCL Institute of Archaeology, Aerial Photographic Archive for Archaeology in the Middle East (AP 1329), Taken by the Royal Air Force, 1927 58
- Aerial photograph of the pyramid of Netjerikhet/Djoser, 1924. After Firth, C.M., Quibell, J.E. (1935), *The Step Pyramid*, Excavations at Saqqara, Cairo: IFAO, II, PL. 6 [top], reproduced with kind permission 59
- 21 Palm groves at the edge of the floodplain close to the foot of the escarpment of the North Saqqara plateau. Scan of a photograph (Edition photoglob 5210) held in the archive of the Royal Museums of Art and History, Brussels © KMKG–MRAH, EGI.04372 60
- 22 The North Saqqara plateau and its network of *wadi's*. Satellite images by Google earth (february 2007), adapted by the author 62
- 23 Tentative reconstruction of the Saqqara–Memphis landscape during the New Kingdom. Satellite image by Google Earth, adapted by the author 66
- 24 Aerial photograph of the North Saqqara plateau during the annual inundation of the Nile. The UCL Institute of Archaeology, Aerial Photographic Archive For Archaeology in the Middle East (AP 1342), taken by the Royal Air Force, date unknown 67
- The North Saqqara plateau with its main clusters of New Kingdom activity.
 Composite Google Earth satellite image (Februari 2007), adapted by the author
 68
- View of the central part of the North Saqqara plateau from near the
 Bubasteion, facing south. Photograph by the author, 2019 71
- The Unas South Cemetery seen from atop the pyramid of Djoser, facing south.Photograph by the author, 2013 84
- The Unas South Cemetery seen from atop the pyramid of Unas, facing west.Photograph by the author, 2019 85
- 29 Distribution of Old Kingdom tomb shafts in the Unas South Cemetery, Leiden-Turin concession area, reused in the New Kingdom. Image by the author 90
- 30 East-west section of the massive wall made with bricks stamped with the name

of Amenhotep II. After Lacher-Raschdorff, C. (2014), *Das Grab des Königs Ninetjer in Saqqara: Architektonische Entwicklung Frühzeitlicher Grabanlagen in Ägypten*, Wiesbaden: Harrassowitz, PL. 42f. Image © Dai Cairo / Claudia Lacher-Raschdorff 92

- 31 The structure of Amenhotep II near the causeway of Unas. Image by the author 94
- 32 Unas South Cemetery, Leiden-Turin concession area, during the mid-late 18th Dynasty, *temp*. Amenhotep II (?). Image by the author 96
- Large mud-brick wall (108/USC) visible in the southern section of the
 Leiden-Turin concession area. Photograph by the author, 2017 97
- 34 The location of the Court of Octagons in the ruins of the monastery of Apa Jeremias in relation to the New Kingdom necropolis south of the Unas causeway. Image by the author 100
- False-door stela of Thutmosis, vizier during the reigns of Thutmosis IV and Amenhotep III, Florence, Egyptian Museum inv. no. 42565–ME2565.
 Photohraph su concessione del museo archeologico nazionale di firenze (Direzione regionale musei della toscana) 105
- 36 Unas South Cemetery, Leiden-Turin concession area: pit-burials, *temp*.
 Amenhotep 111. Image by the author 111
- Pit-burial of Hesynebef (048/USC) marked above-ground by a headstone supported by a built platform. Photograph courtesy of the Rijksmuseum Van Oudheden, Leiden 112
- Round-topped stela of Hatiay, the overseer of cattle of Amun in the reign of Amenhotep 111, Florence, Egyptian Museum inv. no. 42593–ME2593.
 Photograph su concessione del museo archeologico nazionale di firenze (Direzione regionale musei della toscana) 114
- Fragment of the upper part of the stela of Meryptah, Leiden, National Museum of Antiquities AP 11. Photograph courtesy of the Rijksmuseum Van Oudheden, Leiden 117
- The Unas South Cemetery, Leiden-Turin concession area, in the late 18th
 Dynasty reign of Amenhotep IV/Akhenaten. Image by the author 121
- The Unas South Cemetery, Leiden-Turin concession area, in the late 18th
 Dynasty, late Amarna/immediate post-Amarna period. Image by the
 author 126
- Tomb of Iniuia (009/USC) after excavation in 1993, facing north-east.
 Photograph courtesy of the Egypt Exploration Society/Rijksmuseum van
 Oudheden, Leiden 126
- 43 The Unas South Cemetery, Leiden-Turin concession area, in the late 18th Dynasty post-Amarna period, *temp*. Tutankhamun, early. Image by the author 128

- The Unas South Cemetery, Leiden-Turin concession area, in the late 18th
 Dynasty post-Amarna period, *temp*. Tutankhamun. Image by the author 128
- 45 Tomb of Maya (028/USC), after excavation by the EES-Leiden expedition in 1986, seen from atop the entrance pylon, facing west. Photograph courtesy of the Egypt Exploration Society/Rijksmuseum van Oudheden, Leiden 129
- 46 The Unas South Cemetery, Leiden-Turin concession area, in the late 18th Dynasty post-Amarna period, *temp*. Tutankhamun–Horemheb. Image by the author 130
- Schematic cross section of the tomb of Horemheb (046/USC). Image by the author, adapted from Raven, M.J., Verschoor, V., Vugts, M., Van Walsem, R. (2011B), *The Memphite Tomb of Horemheb Commander in Chief of Tutankhamun, v: The Forecourt and the Area South of the Tomb with Some Notes on the Tomb of Tia*, Palma 6, Turnhout: Brepols, Fig. 1.14. 140
- 48a Superstructure and subterranean complex of the tomb of Horemheb (046/USC), Phase 1. Image by the author 143
- 48b Superstructure and subterranean complex of the tomb of Horemheb (046/USC), Phase 2. Image by the author 143
- 49 The Unas South Cemetery, Leiden-Turin concession area, in the late 18th to early 19th Dynasty. Image by the author 147
- 50 The entrance doorway to tomb 090/USC, facing west, during excavation by the Leiden-Turin expedition in 2019. Photograph by Paolo Del Vesco/Leiden-Turin expedition to Saqqara, 2019 148
- The memorial chapel of the priest Yamen (010/USC) built against the south exterior wall of the tomb of Maya (028/USC). Photograph courtesy of the Egypt Exploration Society/Rijksmuseum van Oudheden, Leiden 151
- 52 The Unas South Cemetery in the early 19th Dynasty, temp. Seti I–early Ramesses II. Image by the author 154
- 53 The long-lost tomb of Hormin (047/USC) identified on the SGSP geophysical survey map. Image by the author, adapted from the map produced by the Glasgow Museums Saqqara Geophysical Survey Project, 2009, reproduced with kind permission by John Dittmer, and the elevation map produced by the 3D survey group, Politecnico di Milano/Leiden-Turin expedition to Saqqara, 2019 157
- 54 The tomb of Ptahmose (027/USC) during excavation by the Cairo University expedition in 2013. Photograph by Ola El-Aguizy, reproduced with kind permission 158
- The Unas South Cemetery in the 19th Dynasty, first three decades ofRamesses II. Image by the author 162
- 56 The freestanding pyramid of Tia (057/USC) built in the courtyard of the tomb of Ramose (039/USC). Photograph by the author, 2017 166

- The anonymous chapel o84/USC built in the passageway between the tombs of Ptahemwia (025/USC) and an anonymous official (082/USC). Photograph by the author, 2017 168
- 58The newly added 'porch' built in front of the entrance to the tomb of Ry
(038/USC). Photograph by the Leiden-Turin Expedition to Saqqara, 2015169
- 59 Anonymous chapel 105/USC. Photograph by the author, 2017 169
- 60 The Unas South Cemetery in the 19th Dynasty, *temp*. Ramesses 11, second half. Image by the author 170
- 61 The stone-built mastaba of Minnefer. Photograph by the author, 2019.
 Reproduced with kind permission by Ola El-Aguizy/Cairo University 173
- The excavation of the half underground tomb-church of the monastery of Apa Jeremias by James Quibell, 1908–1910. After Quibell, J.E. (1912), *Excavations at Saqqara* (1908–9, 1909–10): *The Monastery of Apa Jeremias*, Cairo: 1FAO, pl. 18.2. 176
- The stela of an anonymous individual (104/USC) set against the north wall of the forecourt of Raia (042/USC). Photograph courtesy of the Rijksmuseum van Oudheden, Leiden 183
- 64 The Unas South Cemetery at the end of the New Kingdom. Image by the author 188
- 65 The ruinous remains of the tomb of Tjairy (058/USC). Photograph by the author, 2017. Reproduced with kind permission by Ola El-Aguizy/Cairo University 191
- 66a The late 19th to 20th Dynasty stela of Pendua (019/USC). Photograph courtesy of the Rijksmuseum van Oudheden, Leiden 196
- 66b Stela of Pendua (019/USC), excavation no. SAK 2003—R083. Photograph courtesy of the Rijksmuseum van Oudheden, Leiden 197
- 67 In the 20th Dynasty, the mud-brick pyramid of Ry (038/USC) was cut away in order to create a passage between this tomb (bottom) and its eastern neighbour, Raia (042/USC) (top). Photograph courtesy of the Rijksmuseum van Oudheden, Leiden 199
- 68 Old Kingdom and Middle Kingdom monuments in the Teti Pyramid Cemetery. Image by the author 202
- A view down the *Rue de tombeaux*, facing south. Photograph by the author,
 2019. Reproduced with kind permission by Mohammad M. Youssef/Ministry of
 Tourism and Antiquities, Saqqara 204
- 70 Spatial distribution of New Kingdom pit-burials in the Teti Pyramid Cemetery, projected on the earlier Old Kingdom cemetery. Image by the author 208
- 71 The Teti Pyramid Cemetery (north) in the late 18th Dynasty reign of Amenhotep 111. Image by the author 214
- 72 The round-topped stela of Nebneteru [437], late 18th Dynasty, *temp*.

Amenhotep III, Leiden AM 8-b. Photograph courtesy of the Rijksmuseum van Oudheden, Leiden 219

- The Teti Pyramid Cemetery (north) in the late 18th Dynasty, Amarna and immediate post-Amarna period, *temp*.
 Amenhotep IV/Akhenaten–Tutankhamun. Image by the author 220
- 74 The Teti Pyramid Cemetery (north) in the late 18th Dynasty, *temp*. Tutankhamun–Horemheb. Image by the author 225
- 75 The Teti Pyramid Cemetery (north) at the end of the New Kingdom. Image by the author 229
- A view of the Teti Pyramid Cemetery (north). Photograph by the author, 2019, Reproduced with kind permission by Mohammad M. Youssef/Ministry of Tourism and Antiquities, Saqqara 230
- A view of the pyramid and temple of Teti, facing south. Photograph by the author, 2017 235
- The Teti Pyramid Cemetery (south) in the Ramesside period. Image by the author 236
- 79 The Teti Pyramid Cemetery at the end of the New Kingdom. Image by the author 237
- 80 The Cliff of Ankhtawy in the Old Kingdom. Image by the author 242
- 81 The Cliff of Ankhtawy in the late 18th Dynasty, *temp*. Amenhotep 111. Image by the author 242
- 82 The Cliff of Ankhtawy in the late 18th Dynasty, immediate post-Amarna period, temp. Tutankhamun. Image by the author 246
- 83 The Cliff of Ankhtawy in the Ramesside period. Image by the author 246
- 84 The North Saqqara plateau north: Teti Pyramid Cemetery and Cliff of Ankhtawy in the New Kingdom. Image by the author, projected on the map produced by the Ministère de l'Habitat et de la Reconstruction (MHR) sheet H 22, Le Caire 248
- The North Saqqara plateau with the main clusters of New Kingdom tombs (TPC, Bub, USC). Image by the author, projected on the map produced by the Ministère de l'Habitat et de la Reconstruction (MHR) sheet H 22, Le Caire 251
- 86 Representation of the Sokar procession as depicted on relief-decorated blocks from the chapel of Ptah-Sokar at Memphis, dated to the time of Amenhotep III and reused in another temple structure dated to the time of Ramesses II. Drawings by Will Schenck, reconstruction by W. Raymond Johnson, reproduced with kind permission 257
- Stela of Ptahmose, Metropolitan Museum of Art 67.3. Photograph © The
 Metropolitan Museum of Art, Harris Brisbane Fund, 1967. Public domain 259
- 88 The events and places mentioned in the stela of Ptahmose, MMA 67.3. Satellite images by Google Earth (february 2007), adapted by the author 265

- 89 Approaching the Unas South Cemetery through the Wadi Gamal from the south, facing north. Photograph by the author, 2019 267
- 90 The Wadi Gamal seen from the southernmost part of the Unas South Cemetery, facing south. Photograph by the author, 2019 268
- 91 The mouth of the Wadi Gamal marked by palm groves, facing east. Photograph by the author, 2019 268
- 92 Relief-decorated block of a Ramesside high priest of Ptah, Berlin Äм 12410. Photograph © Staatliche Museen zu Berlin—Ägyptisches Museum und Papyrussammlung, Inv. NO. ÄM 12410, Photo: Sandra Steiß 270
- 93 Relief-decorated block of an anonymous high-ranking Memphite official, dated to the late 18th Dynasty, Berlin ÄM 12412. Scan of a photograph held in the Geoffrey Thorndike Martin Memphite New Kingdom Archive 271
- Relief-decorated blocks from the tomb of Ipuia (121/TPC). After Quibell, J.E.,
 Hayter, A.G.K. (1927), *Excavations at Saqqara: Teti Pyramid, North side*, Cairo:
 IFAO, PL. 10, reproduced with kind permission 272
- 95 Hypothetical (processional) routes crossing the North Saqqara plateau. The UCL Institute of Archaeology, Aerial Photographic Archive for Archaeology in the Middle East (Photo AP 1333), Taken by the Royal Air Force, 1927, adapted by the author 274
- 96 View of the pyramid of Unas from near the south-western corner of the tomb of Horemheb (046/USC), facing north. Photograph by the author, 2019 275
- 97 Natural depression to the southeast of the Unas South Cemetery, facing east.
 Photograph by the author, 2019 278
- 98 Possible means of accessing the Unas South Cemetery in the New Kingdom.Photograph by the author, 2019 284
- 99 The stone-paved causeway of Unas, facing west. Photograph by the author, 2019 284
- 100 A selection of the major Ptolemaic (infra-)structures projected on the New Kingdom Teti Pyramid Cemetery. Image by the author 289

Plates

- 1 The New Kingdom cemeteries on the North Saqqara plateau. Image by the author 304
- 2 Plan of the Unas South Cemetery (USC). Image by the author 305
- 3 Plan of the Teti Pyramid Cemetery (TPC). Image by the author 306
- 4 Plan of the Cliff of Ankhtawy / Bubasteion cemetery (Bub). Image by the author 307

Tables

- 1 Chronology of the New Kingdom. 3
- 2 New Kingdom tombs located on the North Saqqara plateau used in this study. 79
- 3 Items from Saqqara New Kingdom tombs sold by Giuseppe di Nizzoli. 103
- 4 List of tomb owners in the Unas South Cemetery, mid-18th Dynasty. 110
- 5 List of stelae derived from tombs in the Unas South Cemetery and Teti Pyramid Cemetery, late 18th Dynasty, *temp*. Amenhotep 111. 116
- 6 List of tomb owners in the Unas South Cemetery, late 18th Dynasty, Amarna period. 121
- List of tomb owners in the Unas South Cemetery, late 18th Dynasty, post-Amarna period. 124
- List of tomb owners in the Unas South Cemetery, late 18th to early 19th
 Dynasty. 147
- 9 List of tomb owners in the Unas South Cemetery, early 19th Dynasty. 153
- List of tomb owners in the Unas South Cemetery, 19th Dynasty, temp.
 Ramesses II, first half. 161
- List of tomb owners in the Unas South Cemetery, 19th Dynasty, temp. Ramesses 11, second half. 171
- List of tomb owners in the Unas South Cemetery, late 19th to 20th Dynasty. 188
- 13 List of tomb owners in the Teti Pyramid Cemetery, mid-late 18th Dynasty. 215
- 14 List of tomb owners in the Teti Pyramid Cemetery, late 18th Dynasty, Amarna and post-Amarna period. 221
- List of tomb owners in the Teti Pyramid Cemetery, late 18th Dynasty, *temp*.Tutankhamun–Horemheb. 226
- List of tomb owners in the Teti Pyramid Cemetery, north, Ramesside period. 230
- List of tomb owners in the Teti Pyramid Cemetery, between the pyramids of Teti and Menkauhor, Ramesside period. 238
- List of tomb owners in the Cliff of Ankhtawy (Bubasteion), mid-late 18th
 Dynasty. 243
- 19 List of tomb owners in the Cliff of Ankhtawy (Bubasteion), late 18th Dynasty, post-Amarna, and 19th Dynasty. 247
- 20 Key to the catalogue of New Kingdom tombs at Saqqara. 303

Abbreviations

| ÄA | Ägyptologische Abhandlungen | |
|----------|---|--|
| AAAG | Annals of the Association of American Geographers | |
| ÄAT | Ägypten und Altes Testament | |
| ACER | Australian Centre for Egyptology: Reports | |
| AcOr | Acta Orientalia | |
| AIRA | American Indian Rock Art | |
| AJA | American Journal of Archaeology | |
| Ä&L | Ägypten und Levante | |
| AM | Archeologie Magazine | |
| AoF | Altorientalische Forschungen | |
| ASAE | Annales du Service des Antiquités de l'Égypte | |
| ASE | Archaeological Survey of Egypt | |
| BAÄ | Beiträge zum Alten Ägypten | |
| BACE | Bulletin of the Australian Centre for Egyptology | |
| BAe | Bibliotheca Aegyptiaca | |
| BAR IS | British Archaeological Reports International Series | |
| BdE | Bibliothèque d'Étude | |
| BEHE SHP | Bibliothèque de l'École des Hautes Études, 1ve section: Sciences Histori- | |
| | ques et Philologiques | |
| BEM | Bulletin of the Egyptian Museum | |
| BibEt | Bibliothèque d'études | |
| BIE | Bulletin de l'Institut Égyptien | |
| BIFAO | Bulletin de l'Institut français d'archéologie orientale | |
| BMPES | British Museum Publications on Egypt and Sudan | |
| BSAE/ERA | British School of Archaeology in Egypt / Egyptian Research Account | |
| BSFE | Bulletin de la Société Française d'Égyptologie | |
| CAJ | Cambridge Archaeological Journal | |
| CASAE | Cahiers Supplément aux ASAE | |
| CdE | Chronique d'Égypte | |
| CENiM | Cahiers « Égypte Nilotique et Méditerranéenne » | |
| CGC | Catalogue général des antiquités égyptiennes du Musée du Caire | |
| CHANE | Culture and History of the Ancient Near East | |
| CRAIBL | Comptes rendus de l'Académie des Inscriptions et Belles-lettres | |
| EA | Egyptian Archaeology: The Bulletin of the Egypt Exploration Society | |
| EAO | Égypte—Afrique et Orient | |
| EES EM | Egypt Exploration Society Excavation Memoirs | |
| EES OP | Egypt Exploration Society Occasional Publications | |
| | | |

| ENIM | Émmta Nilationa at Máditamonáanna | | |
|---------|--|--|--|
| ENiM | Égypte Nilotique et Méditerranéenne | | |
| EPIC | Ethnographic Praxis in Industry Conference | | |
| EU | Egyptologische Uitgaven | | |
| FuB | Forschungen und Berichte | | |
| GM | Göttinger Miszellen: Beiträge zur ägyptologischen Diskussion | | |
| GOFIV | Göttinger Orientforschungen IV. Reihe Ägypten | | |
| GOP | Giza Occasional Papers | | |
| НӒВ | Hildesheimer ägyptologische Beiträge | | |
| HdO | Handbuch der Orientalistik | | |
| нтвм 7 | Hall, H.R. (1925), <i>Hieroglyphic Texts from Egyptian Stelae</i> Etc., Part 7, Lon- | | |
| | don: British Museum. | | |
| нтвм 8 | Edwards, I.E.S. (1939), <i>Hieroglyphic Texts from Egyptian Stelae</i> , etc., Part 8, | | |
| | London: British Museum. | | |
| нтвм 9 | James, T.G.H. (1970), <i>Hieroglyphic Texts from Egyptian Stelae</i> , etc., Part 9, | | |
| | London: British Museum. | | |
| HTBM 10 | Bierbrier, M.L. (1982), Hieroglyphic texts from Egyptian stelae, etc., in the | | |
| | British Museum, Part 10, London: British Museum. | | |
| JAEA | Journal of Ancient Egyptian Architecture | | |
| JARCE | Journal of the American Research Center in Egypt | | |
| JAS | Journal of Archaeological Science | | |
| JEA | Journal of Egyptian Archaeology | | |
| ЈЕН | Journal of Egyptian History | | |
| JEOL | Jaarbericht van het Vooraziatisch-Egyptisch Genootschap "Ex Oriente | | |
| | Lux" | | |
| JES | The Journal of Egyptian Studies | | |
| јеѕно | Journal of the Economic and Social History of the Orient | | |
| JNES | Journal of Near Eastern Studies | | |
| JSSEA | Journal of the Society for the Study of Egyptian Antiquities | | |
| JUA | Journal of Urban Affairs | | |
| КМТ | кмт. A Modern Journal of Ancient Egypt | | |
| KRI | Kitchen, K.A. (1975–1989), Ramesside Inscriptions, Vols 1–8, Oxford: Black- | | |
| | well. | | |
| KSG | Königtum, Staat und Gesellschaft früher Hochkulturen | | |
| LD | Lepsius, C.R. (1897–1913), Denkmaeler aus Aegypten und Aethiopien, Ber- | | |
| | lin: Nicolaische Buchhandlung | | |
| мÄS | Münchner ägyptologische Studien | | |
| MÄSB | Mitteilungen aus der ägyptischen Sammlung, Staatliche Museen zu Berlin | | |
| MÄU | Münchner ägyptologische Untersuchungen | | |
| MB | Medelhavsmuseet Bulletin | | |
| MDAIK | Mitteilungen des Deutschen Archäologischen Instituts, Abteilung Kairo | | |
| | | | |

| MEEF | Memoirs of the Egypt Exploration Fund | | |
|-----------|--|--|--|
| MIEAA | Monographs of the Institute of Egyptian Art and Archaeology | | |
| MKS | Middle Kingdom Studies | | |
| MMAB | The Metropolitan Museum of Art Bulletin | | |
| ММАР | The Metropolitan Museum of Art Papers | | |
| ммј | Metropolitan Museum Journal | | |
| MonAeg | Monumenta Aegyptiaca | | |
| NAR | Norwegian Archaeological Review | | |
| NeHeT | Revue numérique d'Égyptologie (Paris-Sorbonne—Université Libre de | | |
| | Bruxelles) | | |
| NKMN | New Kingdom Memphis Newsletter | | |
| NYHS Cat. | Anonymous (1915), Catalogue of the Egyptian Antiquities of the New York | | |
| | Historical Society, New York | | |
| ово | Orbis Biblicus et Orientalis | | |
| OIP | Oriental Institute Publications | | |
| OLA | Orientalia Lovaniensia Analecta | | |
| OLP | Orientalia Lovaniensia Periodica | | |
| OMRO | Oudheidkundige Mededelingen uit het Rijksmuseum van Oudheden te | | |
| | Leiden | | |
| PALMA | Papers on Archaeology of the Leiden Museum of Antiquities | | |
| PdÄ | Probleme der Ägyptologie | | |
| PES | Prague Egyptological Studies | | |
| PIA | Papers of the Institute of Archaeology | | |
| PM III/2 | Porter, B., Moss, R.L.B. (1978), Topographical Bibliography of Ancient Egyp- | | |
| | tian Hieroglyphic Texts, Reliefs, and Paintings. 111 ² Memphis, Part 2. Ṣaqqâra | | |
| | to Dahshûr. 2nd. rev. edn by PhDr. Jaromir Málek, Oxford: Griffith Insti- | | |
| | tute. | | |
| PMMA | Publications of the Metropolitan Museum of Art, Egyptian Expedition | | |
| PN | Ranke, H. (1935), Die ägyptischen Personennamen, Glückstadt: Augustin. | | |
| RdE | Revue d'égyptologie | | |
| RiME | Rivista del Museo Egizio | | |
| RT | Recueil de travaux relatives à la philologie et à l'archéologie égyptiennes | | |
| | et assyriennes | | |
| RVV | Religionsgeschichtliche Versuche und Vorarbeiten | | |
| SAGA | Studien zur Archäologie und Geschichte Altägyptens | | |
| SAK | Studien zur altägyptischen Kultur | | |
| SAOC | Studies in Ancient Oriental Civilization | | |
| SASAE | Supplément aux Annales du Service des Antiquités de l'Égypte | | |
| SDAIK | Sonderschrift des Deutschen Archäologischen Instituts, Abteilung Kairo | | |
| SEAP | Studi di Egittologia e di Antichità Puniche | | |
| | | | |

| Urk. IV | Helck, W. (1955–1961), <i>Urkunden der 18. Dynastie</i> , Heft 17–22, Berlin: Akademie-Verlag. | |
|---|--|--|
| VA | Varia Aegyptiaca | |
| WA | World Archaeology | |
| Wb. Erman, A., Grapow, H. (1971 [1957]), Wörterbuch der Aegyptische | | |
| | Berlin: Akademie-Verlag. | |
| WdO | Die Welt des Orients. Wissenschaftliche Beiträge zur Kunde des Morgen- | |
| | landes | |
| zÄs | Zeitschrift für ägyptische Sprache und Altertumskunde | |

A Quiet and Desolate Plateau, Once Bustling with Life

1.1 Theme, Rationale, and Scope of This Book

This book is the first comprehensive monographic treatment of the New Kingdom (c. 1539–1078 BCE; Table 1)¹ necropolis at Saqqara,² the vast archaeological site c. 15 km south of present-day Cairo (Fig. 1).³ The site is named after the modern town, سقارة, located at the south end of the North Saqqara plateau.⁴ The modern place name, Sakkāra, was adopted in the 19th century to refer to the adjoining archaeological site located on the elevated desert plateau on the west bank on the Nile.⁵ The ancient Egyptians employed a range of toponyms

1 For the New Kingdom, the absolute dates used throughout this book follow Gautschy (2014), table 8 (P1₁). Note that the chronological table published in Hornung et al. (2006), Part IV.2, contains outdated views regarding the length of the reigns of Horemheb (the 'long reign' of 27 years) and Seti I (11 years), and includes Smenkhkare as an independently reigning king, succeeding Akhenaten. There exists discussion about the end of the Amarna period and the precise line of succession after Akhenaten, see e.g., Dodson (2018); Gabolde (1998). This book adheres to the view posited by Van der Perre (2014), who deems it highly unlikely that Akhenaten's co-regent Smenkhkare (who married the king's daughter Meritaten) had an independent reign beyond the reign of Akhenaten (i.e. he passed away before Akhenaten). Van der Perre established that year 16 was the highest documented regnal year of Akhenaten (documented in a graffito in the Deir Abu Hinnis stone quarry near Tell el-Amarna), and that Nefertiti was still alive at that point in time. The queen ascended the throne as king Ankh(et)kheperure Neferneferuaten, possibly as regent and tutor of Tutankhaten. When she died after at least three years on the throne, Tutankhamun, then 8 years old, started his own reign, although the actual power lay with a small group of officials, including Horemheb and Maya, who built their tombs at Saqqara. For the length of the reigns of Horemheb and Seti I, see Van Dijk (2008); (2011), respectively.

5 It has been suggested that the French Egyptologist Auguste Mariette (1821–1881) should be credited for being the first to use the name of the nearby village, Saqqara, to also refer to the

² For an earlier, popularising treatment of the New Kingdom necropolis at Saqqara, focusing on the results of the first 15 years of the joint Egypt Exploration Society, London, and National Museum of Antiquities, Leiden, see Martin (1991).

³ According to a measurement taken from Google Earth, the distance between the city centre of Cairo (the Egyptian Museum at Tahrir square) and the northern tip of the North Saqqara plateau is 17.9 km 'as the crow flies'.

⁴ Saqqara is listed as a UNESCO World Heritage site since 1979, forming part of 'Memphis and its Necropolis—The Pyramid Fields from Giza to Dahshur', see: https://whc.unesco.org/en/list/86/, last accessed on 29.12.2021.

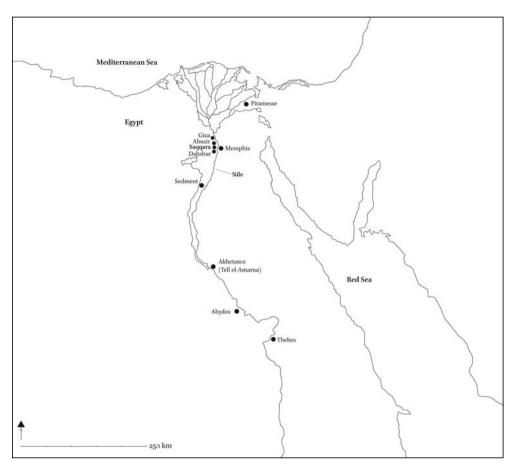


FIGURE 1 Map of Egypt IMAGE BY THE AUTHOR

to refer to the specific locations on this plateau.⁶ hr imn.tt Mn-nfr, 'on the west of Memphis', was often used to refer to the site in the New Kingdom.⁷

adjacent necropolis site. If we follow the words of Ahmed Zéki (1924–1925, 41), Mariette was not too impressed by the village, as he described it as *"une misérable bourgade, jetée aux confins de désert libyque, avec une maigre population qui végétait autour de quelques palmiers"*. For the most recent discussion on the etymology of Saqqara (the village), including arguments for rejecting the suggestion that modern Saqqara derives from the name of the ancient Egyptian god, Sokar (cf. Haarmann 1995, 894–1895), see Van der Vliet (2017), 167–171.

⁶ The archive of Memphite *choachytes* offers more detailed information about the local toponymy in the later periods of Egyptian history, see: Martin (2009).

⁷ Staring (2015a), with further references. In the New Kingdom variously referred to as *Mnnfr* ('enduring of beauty'), *In.w-hd* (White Walls), and *Hw.t-k3-Pth* (*Ka* temple of Ptah). In

| New Kingdom | с. 1539–1078 все |
|-----------------------------|----------------------|
| 18th Dynasty | c. 1539–1290 |
| Ahmose | 1539-1515 |
| Amenhotep 1 | 1514-1495 |
| Thutmosis 1 | 1494–1483 |
| Thutmosis 11 | 1482–1469 |
| Hatshepsut | 1468–1447 |
| Thutmosis III | 1468–1414 |
| Amenhotep 11 | 1414–1388 |
| Thutmosis IV | 1388–1378 |
| Amenhotep III | 1378-1339 |
| Amenhotep IV/Akhenaten | 1339-1322 |
| Neferneferuaten (Nefertiti) | 1322-1319 |
| Tutankhaten/amun | 1319-1310 |
| Ay | 1309–1306 |
| Horemheb | 1305-1290 |
| 19th Dynasty | c. 129 0–1190 |
| Ramesses I | 1290-1289 |
| Seti 1 | 1288-1279 |
| Ramesses 11 | 1279-1213 |
| Merenptah | 1213-1204 |
| Seti 11 | 1203-1198 |
| Amenmesse | 1203-1201 |
| Siptah | 1197-1193 |
| Tawosret | 1192-1190 |
| 20th Dynasty | c. 1190–1078 |
| Sethnakhte | 1190–1188 |
| Ramesses III | 1187-1157 |
| Ramesses IV | 1156-1150 |
| Ramesses v | 1149–1146 |
| | |

TABLE 1 Chronology of the New Kingdom

medieval times, topographers referred to the desert edge as Abu Harmis or Deir Abu Harmis, after the abandoned Monastery of Apa Jeremias. In early medieval and late antique sources the latter is described as 'the Monastery of Apa Jeremiah in de desert of Memphis'. See Abu'l-Makarim in Evetts (1895), 199.

| New Kingdom | с. 1539–1078 все |
|---------------|------------------|
| Ramesses VI | 1145-1137 |
| Ramesses VII | 1136-1130 |
| Ramesses VIII | 1129-1128 |
| Ramesses IX | 1127-1110 |
| Ramesses x | 1109-1107 |
| Ramesses XI | 1106-1078 |
| | |

TABLE 1 Chronology of the New Kingdom (cont.)

The place name brings the urban context of the cemetery in focus, emphasising that the site was viewed as a component of the *lived* urban environment.⁸ A network of paths and tracks, more and less formal, connected habitation areas in the east to the extra-urban city of the dead in the west.

For more than three millennia, Saqqara had served as the main place of burial for the inhabitants of Memphis, Egypt's metropolis in the north. Memphis was a centre of major political and religious importance throughout Egyptian pharaonic history, and sat among the most important capital cities of the ancient world in the 2nd millennium BCE.⁹ The living inhabitants of Memphis shaped the necropolis over many generations,¹⁰ and so the life histories of both the city and its necropolis were closely intertwined.

8 Cf. Stevens (2018). Anna Stevens (2018), 104, rightly argues that "[u]nderstanding the built, natural and conceptual components of urban landscapes collectively is central to writing effective biographies of ancient sites."

- 9 For the problematic nature of the term 'capital' in the ancient Egyptian context, see e.g., Hagen (2016). Moeller (2016), 15–16, argues that from as early as the Old Kingdom, the national capitals "held a permanent seat for the central government—that is, the royal court closely linked to major economic and religious institutions such as temples dedicated to nationally worshipped gods and goddesses." Quite similarly Martin (2000), 101, defined the main 'Residence City' or 'capital' as 'the place where the king and his courtiers and chief officials made their more-or-less permanent headquarters, necessitating an extensive complex of palaces, administrative buildings, storehouses and the like'. Ahmed Badawi, in his study *Memphis als zweite Landeshauptstadt im Neuen Reich* (1948), was the first to recognise Memphis's prominence in the New Kingdom.
- For the living inhabitants of Memphis, see Herzberg (2022, in press). A selection of the individuals are also discussed in Auenmüller (2013) in relation to the territoriality of ancient Egypt's elite. For Memphis in the subsequent Third Intermediate Period, see Jurman (2020).

The city's eminent position in the New Kingdom affected the nature of its desert-edge necropolis. The latter's prominence is underlined by the fact that some of the kingdom's most influential priestly, administrative, military, and court officials chose to construct their tombs¹¹ in this cultural landscape which, at the time, was already ancient. It also used to be a very *lively* place, one where ancient people worked, lived, and moved through.¹² In the past, it was not just a place for the dead. Rather, or perhaps first and foremost, it was a place frequented and shaped by the living.¹³ The living are at the heart of this study, asking how they, as individuals and in groups, shaped, perceived, and experienced this cultural landscape through time, and how, *vice versa*, their actions were shaped by the (ever changing) landscape.

1.2 The 'Walking Dead' at Saqqara

This book is the outcome of a study conducted within a four-year research project, entitled 'The Walking Dead at Saqqara: The Making of a Cultural Geography', funded by the Dutch Research Council (NWO), and hosted by the Leiden University Institute for Area Studies (LIAS).¹⁴ The overarching research project seeks to answer the question of how religion was appropriated by individuals and groups at Saqqara. This question emerges from the long-held view that Egyptian religion is essentially static; a view which contrasts sharply with the

In this study, 'tomb' refers to a burial that is marked above-ground with a built structure, whether it be a small mud-brick chapel of less than 50 cm high (e.g., 087/USC, tomb of NN), or a temple-shaped monument measuring 65 m from entrance to cult chapels (046/USC, tomb of Horemheb). Burials not marked above ground are not the subject of this study, even though these are also found in the study area. A proper analysis of the 'simpler' graves requires a separate research project. A large quantity of 'simple' burials were excavated by early (20th century) Egyptologists, such as James Quibell, and their study requires research in the unpublished archives of the excavators.

Pretty much like today, it should be noted. Saqqara still is a place where people work (the local and international excavators, inspectors of antiquities, tour guides, guards, water and souvenir vendors, etc.), live (the workmen's village built for Cecil Mallaby Firth's (1878–1931) specialist excavators is still inhabited to this day by their descendants, located just beyond the pyramid of Teti on the edge of the plateau), and move through (tourists and all others just listed).

¹³ On this topic, see also Staring (2021b). With regards to the premise of the necropolis as a place for the living, one is also reminded of the oft-quoted words of Prehistorian Mike Parker-Pearson (1993), 203: "the dead do not bury themselves".

¹⁴ For a more comprehensive outline of the research project, see Weiss (2021); (2019b). The subject of the present book builds forth on my doctoral thesis, submitted to Macquarie University, Sydney, Australia: Staring (2015b).

archaeological and textual evidence derived from cemetery sites throughout Egypt. The case study of Saqqara is exceptionally well-suited to analysing longterm changes and traditions, because of the time depth represented in the archaeological record.

The term 'cultural geography' is meant to cover the full range of activities, religious and non-religious, performed by groups and individuals at Saqqara (or elsewhere). It is used as a neutral term that covers the various adjectives commonly practiced in Egyptology to classify landscapes. Necropolises are often referred to as 'religious landscapes', for example.¹⁵ An Egyptian necropolis surely was a place imbued with religious significance. Such is implied by one of the words Egyptians used to refer to such sites, hr.t(y)-ntr, to be translated as 'that which is under (the charge of) the god'.¹⁶ Yet not all activities that took place there were religiously motivated or of a strictly religious nature. Equally common classifiers of cemetery landscapes, such as 'ritual',¹⁷ 'sacred',¹⁸ and 'cultic',¹⁹ fail to fully account for the multiplicity of meanings a necropolis site potentially had, and the pluriform nature of activities that took place in them. For example, the ancient site of Abydos in the south of Egypt, according to David O'Connor, "is best understood as a sacred landscape (...), albeit one with important administrative and economic dimensions as well" (emphasis NS).²⁰ The clause of this observation suggests that sacred landscapes have usually no administrative or economic dimensions. The case of Saqqara, so well documented for the later periods of pharaonic history,²¹ emphasises that these realms were fused and that their boundaries were extremely fuzzy. In addition, all the above adjectives hold predominantly Western ideas that are projected onto non-Western contexts, which is problematic.²² 'Cultural geography' thus serves as a more neutral umbrella term to help detect the manifold ways in which in landscapes "meaning and social understandings are constructed, contested and negotiated".23

¹⁵ E.g., Bács (2018).

¹⁶ Ockinga (2007), 139.

¹⁷ E.g., Sullivan (2020); Willems (2020); Williams (2018); Rummel (2018); (2013); Effland/ Effland (2010); Ullmann (2007).

¹⁸ E.g., Jiménez Higueras (2020); Regulski (2019); Bickel (2016); Pischikova (2015); Dorman/ Bryan (2007).

¹⁹ E.g., Pasquali (2011).

²⁰ O'Connor (2009), 71. For the 'administrative and economic dimensions' of Abydos, see the town of Wah-sut, e.g. Picardo (2015).

²¹ See e.g., Cannata (2007); Smith (1974).

²² Michaels (2006), 275.

²³ Atkinson (2005), xv.

The *Walking Dead* project holds that the formation of a cultural geography can be traced through the analysis of three overlapping fields of human action. These are identified in relation to this study as the three main expressions of 'religious agency', namely 'religious practices', 'transmission of images and texts', and 'landscape'. In the landscape, religion can be 'instantiated' (a term signalling the (material) form and content which the actions of (religious) agents can take)²⁴ through a virtually endless range of different media like gestures (e.g., voice offerings, pr(i).t hrw), objects (e.g., offering pottery, votive stelae, graffiti), monuments (e.g. memorial chapels, tombs), and images and texts (e.g., Book of the Dead spells and vignettes).²⁵ Within the framework of the Walking Dead research project, the religious practices at New Kingdom Saqqara are studied by Lara Weiss,²⁶ and the transmission of religious texts (taken from the Book of the Dead corpus) by Huw Twiston Davies.²⁷

1.3 Problems and Research Questions

To the modern-day visitor, the North Saqqara plateau might seem like a quiet and desolate place. It is difficult for the non-specialist, and, admittedly, for many trained Egyptologists also, to make much sense of the site now dotted with countless ruins of structures, sandy hills, and pits both deep and shallow (Fig. 2). The present-day situation differs little from that witnessed by some of the early European explorers of the site. Take, for example, Georg Erbkam (1811–1876), the surveyor and architect of the four years long Prussian expedition to Egypt led by Carl Richard Lepsius (1810–1884). Two days after Erbkam had set foot on the terrain (on 13 February 1843), he penned down the following account that leaves little to the imagination:

Ich orientiere mich heut zuerst von dem Pyramidenfelde, indem ich zuvörderst auf die größte der hiesigen Pyramiden steige, dann nach dem

²⁴ Albrecht et al. 2018, 5–7. 'Instantiation' is comparable to views expressed by Samuels (1979) in the context of urban geography, although employing different terminology. He argues that the 'landscape of impression' is a layer of ideologies and cultural representations of space and place (incl. planning concepts), which forms the context of the actual creation or making of landscapes, a 'landscape of expression'.

Gasparini (2020), 309. The space in which religious agents are embedded, is "the situational result of the entanglement of landscape and 'things'".

²⁶ Weiss (2022).

²⁷ Twiston Davies (forthcoming).



FIGURE 2 The early-19th century excavations transformed the surface of the North Saqqara desert plateau into a moon-like landscape PHOTOGRAPH BY THE AUTHOR, 2019

äußersten, sehr entfernten Punkt des Feldes wandre (…).²⁸ Das Feld ist öde, wüst und langweilig, nichts als Schutthaufen und Brunnen; fast nirgends hat man einen Überblick als auf der Pyramide. Knochen, Schädel, Thiergebeine, Mumienfetzen, Alles liegt umhergeworfen rings um Einen, ein trostloser Anblick, zumal die Wüste selbst weder Formen noch Farben darbietet; dieses Todtenfeld hält gegen das von Ghize keinen Vergleich aus.²⁹

Lepsius's team had just travelled south from Giza, the site that had served as the expedition's first base camp, from where countless monuments were explored and documented. Giza had a lot to offer, certainly to the eyes of an architect. Saqqara, on the other hand, was less impressive, to put it mildly. Erbkam describes the desert-edge archaeological site as a "barren, desolate, and boring" place that offered "nothing but piles of rubble and pits"—certainly no great advertisement.

²⁸ The Step Pyramid of Netjerikhet Djoser.

²⁹ Erbkam (1842–1843), 149, see: https://www.deutschestextarchiv.de/book/view/erbkam_ta gebucho1_1842?p=149, last accessed on 26.01.2021. For more on Erbkam and his experience with the Prussian expedition to Egypt, see e.g., Freier (2013).

Erbkam's observations touch upon two major problems that have, in the past, affected the study of Memphis and its necropolis and which modern scholars are also facing to this day:³⁰

1. Saqqara as a scattered necropolis existing virtually outside the Memphite necropolis

The New Kingdom necropolis of Saqqara exists largely in public and private collections around the world.³¹ The large-scale and uncontrolled excavations of the (early-) 19th century resulted in the unparalleled dismantling and (partial) removal of tomb structures (Figs 3–4). These early stages in the exploration of the Memphite necropolis were often poorly documented (if at all). Moreover, the sale of the large collections gathered by prominent collectors (European diplomats and businessmen) led to the dispersion and worldwide distribution of tomb elements and funerary objects. These activities, again, are generally poorly documented. It goes without saying that these activities cumulatively led to the loss of information about the archaeological context and architectural setting of the scattered tomb elements and objects, which has ultimately detracted from their scientific value.

- 2. A biased view of Memphis in Egyptological literature
 - There is a scarcity of surviving, standing monuments at Memphis (e.g., the temple of Ptah) and its necropolis. The comparatively favourable situation at Thebes has created a bias in the Egyptological literature. The 'Southern City' and its necropolises have long been the main sources of information for studies on a range of aspects of New Kingdom society. The idea has long persisted that Thebes functioned as the administrative capital of Egypt during the entire New Kingdom, and that its temple complexes represented the country's most important sacerdotal centre.

These observations are taken as the main thread of this study, and by setting the living users of the necropolis in focus, the two-fold aim of this book is formulated as follows.

First, it is meant to serve as a companion to the New Kingdom necropolis at Saqqara. Surprisingly, to date no complete overview of tombs in the Mem-

³⁰ Staring (2015b), 1–3.

³¹ The first comprehensive attempt at reconstructing the Saqqara New Kingdom necropolis on the basis of the dispersed tomb elements now held in collections around the globe, is Jocelyne Berlandini's unpublished PhD thesis (1973). At the time of writing her thesis, no New Kingdom tombs were accessible at Saqqara. The first archaeological expedition with an exclusive focus on the New Kingdom, the EES-Leiden expedition, started work only in 1975.



FIGURE 3 The mud-brick 'skeleton' of the tomb of Ry ($_{038}/_{USC}$) Photograph by the author, 2013



FIGURE 4 Buried courtyards of New Kingdom tombs in the Unas South Cemetery PHOTOGRAPH BY THE AUTHOR, 2019

phite necropolis built in the New Kingdom exists.³² This study endeavours to fill this gap in the Egyptological literature. Academic research hitherto has focused mainly on the study of individual tomb structures (e.g., archaeological tomb publications), usually detached from their spatial setting. Yet, any monument is meaningful only within the larger landscape that provides its context.³³ Without knowledge of the landscape setting, we cannot answer questions pertaining to the choices underlying tomb location, or make statements about a cemetery's growth over time. Thus, the research questions that guide the analysis of this study, include:

- Why were certain areas of the necropolis selected for burial in certain time periods?
- How were tombs accessed from the distant habitation areas?
- What were the tombs' spatial relations to contemporaneous and older monuments?
- What effect did earlier structures have on the positioning of tombs and structuring of the necropolis in later times?
- How was access to (certain parts of) the necropolis managed? Was access restricted? If so, to whom, and who decided?

Second, this book aims to introduce landscape biography³⁴ as a useful conceptual tool to study the long-time interaction between people and landscapes in the shaping of a cultural geography.³⁵ Writing a biography of any landscape is all about examining how a landscape and its dwellers created and 'reshaped' each other in one continuous movement.³⁶ It also involves producing a (not *the*) story about the landscape, and, as an "explicit act of remembrance", this story produces an account of life and dwelling in the Memphite region in the 2nd millennium BCE for present-day society.³⁷ This makes the study itself a

36 Kolen/Renes 2015, 21.

³² There exists no reference work comparable to e.g., Kampp (1996) for the contemporary Theban necropolis. Even recent studies such as Sullivan (2020) take note of only a small selection of the tombs that were built during the period under study.

³³ Cf. Holtorf (2015), 179.

³⁴ The concept of landscape biography has been extensively described by Kolen/Renes (2015), who applied it to Northwest European (pre-)history to modern times. Landscape biography also influenced the ERC Consolidator Grant-sponsored DiverseNile project (2019), led by Julia Budka and hosted at the Ludwig-Maximilians-Universität Munich, see Budka (2020); (2019b). See also Polkowski (2015) for its application to the study of rock art in Egypt's Dakhleh Oasis.

³⁵ For a definition of cultural geography, see e.g., Cosgrove (1994), 111: "patterns and interactions of human culture, both material and non-material, in relation to the natural environment and the human organization of space".

³⁷ Roymans et al. (2009), 352.

form of heritage practice, which also enables one to critically evaluate heritage practices at the Saqqara archaeological site.

1.4 A Few Notes on Landscape Archaeology

Studies focused on landscape are numerous in archaeology.³⁸ It is therefore surprisingly difficult to find a clear and satisfactory definition of what is meant by this "fuzzy and ambiguous"³⁹ term. Traditionally, scholars have struggled in particular with the dichotomy between nature and culture in defining what a landscape is, who dwells in it, and who is responsible for its construction. Because of the difficulty of defining the term, it is useful to start with a very brief historic outline of 'landscape'.

At its origins, the term landscape denoted a communal, collective work. The English word derives from Dutch *landschap* or German *Landschaft*. In its early, 16th century usage, 'lantschap' indicated "an area carved out by axe and plough, which belongs to the people who have carved it out".⁴⁰ It was "an area of cultural identity based on tribal and/or blood ties". In today's popular usage of the word, landscape signifies the specific arrangement or pattern of "things on the land", and refers to "the *look* or the *style* of the land",⁴¹ by which is meant the social or cultural significance of the observed order or make up. For geographers, landscape is understood as a built morphology. To them, landscape refers to the shape and structure of a place. Landscape also refers to a form of representation, a usage heavily influenced by the genre of landscape painting.⁴² This view of landscape has been adopted in the Merriam-Webster dictionary (2018), in which two definitions are presented for landscape: (1) "a picture of natural inland scenery," and (2) "a portion of land that the eye can see in one glance." The landscape, then, is conceptualised as the backdrop to human action. This

41 Meinig (1979).

An earlier version of this section was published in Staring et al. (2019), 12. For an excellent and concise introduction to landscape archaeology and Egyptology, the reader is referred to Jiménez Higueras (2020), 17–22, also published in Brill's CHANE series. There is no need to repeat the introduction in the present study. Kluiving/Guttmann-Bond (2012), 11–30, serves as a solid historiography of landscape archaeology. The breadth of the discipline of landscape archaeology was yet again emphasised in the wide range of subjects presented at the latest Landscape Archaeology Conference (LAC 2020+1), held (online) in Madrid, 8–11 June 2021.

³⁹ Michaels (2006).

⁴⁰ Olwig (1993), 311.

⁴² Antrop (2007), 23–26.

view, drawing on 1960s environmental archaeology, is not how landscape is understood in the context of the study presented in this volume.

Landscape is related to, but not identical with nature. This view is perhaps best articulated by cultural geographer Donald Meinig, who argues that

the idea of landscape (...) begins with a naive acceptance of the intricate intimate intermingling of physical, biological, and cultural features which any glance around us displays. Landscape is, first of all, the unity we see, the impressions of our senses rather than the logic of the sciences.

Landscape can be found all around us. Yet while the landscape may be contemporary to its dwellers, glimpses of older landscapes always remain visible, and these potentially continue to be meaningful. The past endures, and therefore, as Tim Ingold has noted, "the landscape is never complete: neither 'built' nor 'unbuilt', it is perpetually under construction".⁴³ In other words, landscape has an important temporal aspect.⁴⁴

In the proceedings of the first international conference on Landscape Archaeology, published in 2012, the editors note that in today's scholarship there are, essentially, two approaches to the topic. The first, 'landscape as territory' definition, is used by processual archaeologists, earth scientists, and most historical geographers. Post-processual archaeologists, new cultural geographers and anthropologists, on the other hand, "favour a more abstract definition of landscape, based on how it is perceived by the observer".⁴⁵ The present study adheres to the second of these perspectives.

1.5 Landscape Biography

This study adopts a biographical approach to understanding the shaping of the Saqqara cultural landscape. The notions of landscape and the analytical concepts drawn from the biographical approach as adopted in the present study are further detailed in Chapter 2.⁴⁶ The present section is meant to briefly introduce the concept. At the core of the term 'landscape biography' lies the

⁴³ Ingold (1993), 162.

⁴⁴ The temporality of landscape has been explored in-depth in Kolen (2005).

⁴⁵ Kluiving/Guttmann-Bond (2012), 11–30.

⁴⁶ See also Staring (2019), 208–209.

premise that it is useful to conceptualise the history of a landscape as a lifehistory.⁴⁷ The concept of 'life-history' was introduced by anthropologist Ruth Tringham,⁴⁸ interested in the transformation of spatial structures (houses) in a historical context.⁴⁹ The analytical value of the concept is aptly illustrated when she writes:

the house has to be considered as an individual, as a dynamic entity whose every month of life is significant for the men and women who act in and around it. It seems to me that the concept of life-history of the house has a more historical and humanistic significance than the term *use-life*. It concerns the time aspect—the duration of the house, the continuity of its next generation (its replacement), its ancestors and descendants, the memories of it that are held by its actors, the ghosts that are held within its walls and under its foundations. In other words, I become interested in its biography. In this respect, I am interested not only in its appearance of external wall and bounded interior space, but its appearance on the broader landscape through time.⁵⁰

A biography as the written history of a person's life provides a comprehensive description of the life of an individual, but it involves more than just the summing up of notable events or moments in their life. A biography presents a life *story*, it narrates not every detail, but highlights various aspects, and aims to grasp the broader picture of one's life journey. All is situated in the historical,

I am aware of the critique of the 'life' metaphor in e.g., contemporary urban studies with respect to book titles such as 'The Death and Life of Great American Cities' (Jacobs 1961), and 'City Life-cycles and American Urban Policy' (Norton 1979). Such notions of cities as natural entities can be traced back to Darwinian ideas about evolution (cf. Roberts 1991). The underlying premise is that, much like humans, cities evolve, and that they all undergo the same developments, involving a natural curve of growth and decline in the time between birth to death (cf. Eisinger 1993). Clearly, in conceptualising the 'lives' of cities in terms of *human* life cycles, death is seen as the unavoidable consequence of life. Such views of decay and death of cities have, in urban studies, somewhat fallen out of fashion by now. It is therefore important to stress at the start of this book that the biography metaphor adopted in the present study is strictly *not* seen in this evolutionary manner. For critique on the 'life' metaphor in relation to the 'cultural biography of objects' (cf. Gosden/Marshall 1999), see: Joy (2009).

⁴⁸ Tringham (1995). For a recent example of the life history approach to ancient Egyptian tombs, see: Gnirs-Loprieno (2021).

⁴⁹ The concept leans on geographer Allan Pred's concept of place: Pred (1990); (1984).

⁵⁰ Tringham (1995), 98.

social, and/or geographic context in which that life takes place. Along the same lines, in the social sciences, the biographical method as a research methodology is understood as

The collection and analysis of an intensive account of a whole life or portion of a life (...) Rather than concentrating upon a 'snapshot' of an individual's present situation, the biographical approach emphasises the placement of the individual within a nexus of social connections, historical events and life experiences (the life history).⁵¹

Human biographies are notably limited and closed, because humans have more or less finite life cycles with a fixed beginning (birth) and end (death) with distinguishable life stages in between. Biographies of landscapes have no clear-cut beginning or end. To borrow the words of archaeologist Tim Ingold, the landscape is 'always in the nature of "work in progress".⁵² A landscape's life-history or biography can be seen as a never-ending process of growth and aging. The making of a cultural geography may thus be viewed as a cumulative process. Landscapes play a part in the closed biographies of the individuals dwelling in them; the biographies of landscapes, on the other hand, far outlive those of their dwellers. The significance of studying the changing landscape and its interaction with humans in order to understand the formation of a cultural geography is perhaps best captured by Jan Kolen and Johannes Renes, when they state that

as an essential part of human life worlds, landscapes have the potential to absorb something of people's lives, works and thoughts. But landscapes also shape their own life histories on different timescales, imprinted by human existence, affecting personal lives and transcending individual human life cycles.⁵³

The relationships between the life histories of landscapes and people have in the last two decades attracted growing scholarly interest. This has resulted in the creation of landscape biography as a new approach to landscape history. Landscape biography as a 'research strategy'⁵⁴ was developed by archaeolo-

⁵¹ Miller (2003).

⁵² Ingold (1993), 162.

⁵³ Kolen/Renes (2015), 21.

⁵⁴ Roymans et al. (2009).

gists, geographers and historians in the Netherlands in the mid-1990s.⁵⁵ While the approach they developed was new, its foundations were not. The landscape biography approach is rooted in theories borrowed from the disciplines of social anthropology and geography. It combines insights from anthropological studies of material culture—object biography (also known as 'the social life of things')—as proposed by social anthropologists Igor Kopytoff⁵⁶ and Arjun Appadurai,⁵⁷ with those of cultural geographer Marwyn Samuels's 'biography of landscape'.⁵⁸ Current landscape biography also integrates insights from philosopher and cultural historian Michel De Certeau,⁵⁹ who is interested in the idea of the city as a locus of everyday life and the people who are actively engaged in the continuous production of living space. The views of Samuels and De Certeau with respect to 'landscape authorship' are further explored in Section 2.5.

Finally, the notion of biography which is meant to conceptually ground this study is aptly formulated by Christopher Ratté, curator of a 2018 Kelsey Museum exhibition focused on 'urban biographies'. In his explanation of what is meant by 'urban biographies', the word 'city' may well be replaced by 'necropolis' to fit the case study of the present book:

Just as the biography of a human being is the story of what makes that person unique as an individual, so the biography of a city is the story of the unique experience of an urban community over time. How do cities come into being? How do they change and evolve?⁶⁰ How do urban communities create and articulate individual identities through development of their built environments, through the layout of streets, for example, or the construction of "signature" buildings? We can all conjure up images of modern skylines that simultaneously say "I am a city" and "I am dif-

⁵⁵ For a comprehensive outline of the landscape biography approach and its place within the history of landscape studies, the reader is referred to: Kolen/Renes (2015); Roymans et al. (2009). For the theoretical and philosophical underpinnings of the approach, see Kolen (2005).

⁵⁶ Kopytoff (1986).

⁵⁷ Appadurai (1986).

⁵⁸ Samuels (1979). He foregrounded the human element in the shaping and reshaping of landscapes, arguing that the latter "cannot be conceptualised without taking into account the life histories of individuals and groups that have shaped them over time", asking "How is it that the *who* behind the image and facts of landscape, or the "biography of landscape," no longer grips our attention?" (Samuels 1979, 53).

⁵⁹ De Certeau (1984).

⁶⁰ See n. 47 above for reservations regarding the use of this term. I would rather say 'grow' or 'accumulate'.

ferent from other cities," and most contemporary cities also bear clear witness to passage of time, from historic buildings to suburban developments. 61

1.6 Structure of This Study

Chapter 2 engages with the theoretical and methodological concepts underlying landscape biography. The concept (cultural) landscape is elucidated by describing a number of its main characteristics, such as 'layerdness' and 'temporality'. The chapter discusses 'landscape authorship', presumed 'desired lifepaths', and consequences for heritage practices.

Chapter 3 introduces the data sources underlying the present study, and the methodology employed. The Saqqara New Kingdom necropolis is set in its environmental setting, and the corpus of tombs (both reconstructed and excavated) listed in the catalogue at the end of this study is elucidated. The analysis of the spatial and diachronic distribution of tombs in the necropolis (chapters 4 and 5) combines information pertaining to the natural environment with landscape phenomenology (e.g., visibility, accessibility, location, interrelation, etc.) in a diachronic perspective and augmented with corroborated data including prosopography (i.e. titles, filiations, professional association, etc.).

Chapters 4 and 5 form the core of this study, and describe the development of the two clusters of tombs ('cemeteries') located on the North Saqqara plateau through the New Kingdom. Chapter 4 focuses on the Unas South Cemetery, and dwells largely on material gathered by the former EES-Leiden and current Leiden-Turin archaeological expedition to Saqqara (1975–present). Chapter 5 aims to draw together the scattered results of roughly 200 years of excavations in the Teti Pyramid Cemetery.

Chapter 6 aims to answer the question why the tombs were located where they are, and why the necropolis developed as it did. In so doing, the study draws on the limited textual evidence available on the topic, and situates the cemeteries, studied 'in isolation' in Chapter 4 and 5, in their wider landscape setting.

Chapter 7 constitutes a conclusion to this study.

⁶¹ Kelsey Museum (2018), 4. Kelsey Museum of Archaeology of the University of Michigan, *Urban Biographies, Ancient and Modern*, see: https://exhibitions.kelsey.lsa.umich.edu/urb an-biographies, last accessed on 29.06.2021.

Exploring Landscape: Layerdness, Temporality, Authorship

2.1 The Layered Landscape

The continued use of a site through time can potentially result in the accumulation of layers. Settlement sites present a case in point. The long-time use of the same space can lead to the build-up of multiple strata. In such cases, the stratigraphy tells the story of a site though time.¹ In Near Eastern archaeology, the phenomenon observed in settlement sites is called *tell* formation. It refers to the process of vertically growing settlement mounds, accumulating layer upon layer.² The story of such sites can be 'retrieved' archaeologically by studying the sequence of deposits formed by past events. Ideally, the story can be gleaned from a neat vertical section cut through (part of) the mound. Such a section would ideally show the progression of subsequent moments through time as they have materialised in the archaeological record. New layers are founded upon older layers (thereby covering them up), and so the layered landscape gradually and continuously expands. Yet to argue that landscapes (and the settlement sites located therein) simply grew (and continue to grow) vertically by building anew upon older layers, and that by simply peeling off the layers of past depositions one can easily reconstruct the development of a landscape over time, is of course an oversimplification of the archaeological facts.

¹ Or rather the trained archaeologist reads their interpretation of the story of that site through time.

² Parallel to the Arabic *tell*, meaning 'mound' or 'small hill', the word *kom* is also often used. The various ruin mounds defining the archaeological site of Memphis, for example, are referred to as *koms*, such as Kom el-Fakhry, Kom el-Rabi'a, and Kom el-Qal'a. These three *koms* include settlement remains dated to the New Kingdom. The modern village of Saqqara is also built on a ruin mound, sporadically referred to as Tell Saqqara. The site has received comparatively little scholarly attention, probably because it is not easily accessible due to the modern occupation. There are no *tells* present at the North Saqqara plateau. However, quite like the situation at *tell* sites, an accumulation of remains formed by generations of people using the same space (whether it be a single structure or a complete site) has sometimes resulted in a complex layering of structures and deposits. In the Teti Pyramid Cemetery, for example, New Kingdom tomb chapels were built on deposits (several metres of accumulated sand and rubble that has built up over the course of many centuries) covering underlying Old Kingdom mastaba tombs.



FIGURE 5 View down an alley in the modern-day village of Edfu, built on the old *tell* PHOTOGRAPH BY THE AUTHOR, 2007

In reality, the material remains of various periods in time are literally intertwined. There is no neat stratification where the old is always covered by the new. Reality displays a much more complex mix of things. A view down a small alley in the modern-day village of Edfu in the south of Egypt helps to illustrate this point (Fig. 5). The modern city grew upon the ruin mound or *tell* of ancient Edfu—a major provincial town and capital of the 2nd Upper Egyptian nome.³ While the modern town has long developed far beyond the limits of the ancient settlement, people continue to live among the material traces of the past. The Ptolemaic temple of Horus Behdety, for example, prominently features in the urban landscape. Construction of the temple in its present form may have been initiated in regnal year 10 of Ptolemy III Uergetes (237 BCE) and finished under Ptolemy XII Neos Dionysos (57 BCE),⁴ it is just as much 'of the present' because it is part of the modern streetscape. In the lived urban landscape, the past and present cannot be easily separated, just as much as the past

³ See Moeller (2016), 317–321; (2010), for current archaeological investigation of the (Middle Kingdom) settlement.

⁴ Vernus (1986), col. 324.

cannot be ignored in the lives of the present-day inhabitants. The past simply lives on in the present. It forms an integral part of it.⁵ The old temple may 'date' to the Ptolemaic period in the sense that it was constructed at that time; yet it also formed part of every subsequent contemporary streetscape, up to this day.

So, a more nuanced view doing justice to the more complex reality would be to describe the landscape as a 'palimpsest'.6 The word derives from the Latin *palimpsestus*, which in turn derives from Greek *palimpsestos*, translated as 'again scraped'. In medieval textual studies the term refers to reused parchment manuscript pages in which a previous text, scraped away, can sometimes be recognised as it shows through (the) new text(s). In case of the medieval manuscripts, the older traces may have nothing to do with the later traces in the sense that the content and composition of the new text is not influenced by the content and composition of the underlying older text. It is the surface of the same medium that is used again to write. Sections of the old text normally will not be integrated into the new composition, for example. Palimpsests work differently in (archaeological) landscapes. The traces of older landscapes could very well influence the shaping and use(s) of the same places in the future. Thus, earlier traces serve not as a mere passive, almost invisible backdrop to the same landscape in later times. On the contrary, traces from the past very clearly have agency. The material deposits resulting from human actions that were formed in various periods in time can be seen mixed together in a single landscape, so that the past forms an integral part of the present. Or rather, the past forms an integral part of *every* present. It means that the continuously accumulating material remains of the past can very actively play a part in the lives of people for generations to come.

Saqqara is a prime example of a palimpsest or layered landscape, sometimes quite literally so. Take, for example, the north section of the plateau surrounding the Old Kingdom pyramid of King Teti (c. 2305–2279 BCE).⁷ Here a large cemetery grew of courtiers from Egypt's 6th Dynasty. The so-called mastaba's⁸ of Mereruka and Kagemni, with their multiple relief-decorated rooms accessible to visitors, are perhaps the best known among the many monuments situated there. Over time, a thick deposit of sand and rubble gradually filled the areas in between the freestanding tomb structures. This happened up to

⁵ Moreover, the observant pedestrian may notice stone elements made in pharaonic times jutting out of the treaded-mud street here and there. Antiquities are sometimes excavated from underneath the houses located in the old town: Farout (2007).

⁶ Van Dyke/Alcock (2003).

⁷ The dates of the Old Kingdom are after Hornung et al. (2006), 490.

⁸ Arabic word for 'bench', in Egyptology used for the bench-shaped form of certain Old Kingdom elite tombs.



FIGURE 6 View of the Teti Pyramid Cemetery, facing south PHOTOGRAPH BY THE AUTHOR, 2013

the point where practically all man-made structures were covered and were no longer visible on the desert surface. Only the larger buildings such as the pyramid of Teti and those of his queens visually remained part of the landscape. Several hundred years after the first phase of use of this area for burial, the then-contemporary desert surface came to serve as the location of a cemetery made of relatively modest tombs of officials of the New Kingdom. One of the best-known owners of a freestanding tomb structure in this area was Amenemone (213/TPC), the chief of goldsmiths and overseer of craftsmen of the king (Fig. 6). Amenemone is literally surrounded by the past. When he had his tomb built in the reign of Tutankhamun, the nearby pyramids of Teti and Menkauhor (c. 2373-2366 BCE)—the latter not featured in figure 6—had already stood there for more than 1,000 years. The foundation stones of Amenemone's tomb were laid atop the roof of a chapel of an Old Kingdom official named Ka-aper. The floor levels of the two superimposed superstructures were separated by a thick deposit of accumulated sand and rubble predating the New Kingdom. Thus, the cemetery seen in this image is both literally and visually layered. The past was also conceptually layered. For example, the iconographic programme of Amenemone's tomb includes the representation of the 5th Dynasty King



FIGURE 7 Relief-decorated pilaster from the tomb of Amenemone (213/TPC), Paris, Musée du Louvre B 48 = E 3028 PHOTOGRAPH © 2016 MUSÉE DU LOU-VRE / CHRISTIAN DÉCAMPS

Menkauhor, carved in raised relief on a pilaster decorating the north wall of the portico (Fig. 7).⁹ In its original context, the image of the king, standing and facing right, would have looked out to his pyramid, which stood on the eastern edge of the plateau, at a distance of less than 200 m from the tomb of Amenemone,¹⁰ forging a link between past and present. The image emphatically

⁹ Ockinga (2004), 31–32 [13], pls 21, 22 a–b, 68.

For the pyramid, see Hawass, (2010); Berlandini (1978). Ockinga (2004), 20, following Berlandini, suggests that Amenemone may have been involved in the supervision of the production of statues of King Menkauhor and their ornaments, including actual pieces of jewellery, as depicted with such care for detail in the relief-decorated block Louvre B $48 = E_{3028}$.



FIGURE 8 The excavation of the 'New Kingdom' necropolis at Saqqara in full progress, 2019 PHOTOGRAPH BY THE AUTHOR, 2019

grounds the tomb in this ancient sacred landscape. Amenemone inscribed himself in the ancient sacred landscape of Saqqara, and in turn inscribed the past in his funerary monument.

Let us move through time and have a look at the archaeological site today. The not to be missed Step Pyramid¹¹ was built almost 5,000 years ago today at the centre of the North Saqqara archaeological site. It dominates the presentday landscape in much the same way as it did ever since its construction in the 3rd Dynasty reign of King Netjerikhet/Djoser, who reigned c. 2592–2566 BCE (Fig. 8). The time elapsed since the pyramid's construction clearly has had its effects on both the structure and its surrounding landscape. The place now may look and feel desolate, as already signalled in the introduction, yet the presentday feel does not reflect the situation in the remote past. The surrounding plateau has seen people and their man-made structures come and go, and the natural landscape has changed also. That the Step Pyramid has maintained its place in the changed landscape does not imply that it has not itself changed—because it has, both under the influence of natural effects and human agency.¹²

¹¹ After the Arabic *el-Har'am el-Moodur'rag*, 'Pyramid of Steps', see: Lane (2000), 201.

¹² The works of non-cultural and cultural transformation processes, respectively. See Schiffer (1976).

Efforts to combat the effects of these transformation processes are well visible in the photograph of figure 8. In recent years attempts have been made to put a halt to the degradation of the monument caused by the combined forces of cultural (e.g., the removal of stone blocks) and non-cultural transformation processes (e.g., wind and water erosion). The scaffolding has been put in place to facilitate construction work at the pyramid in order to consolidate its present-day structural condition. It is, in other words, an attempt to counter the transforming effects that the progression of time has (had) (and will continue to have) on the building. Despite the progression of time and the changes the monument underwent along the way, it still is the same pyramid, albeit not *exactly* the same as witnessed by its earliest contemporaries. Its appearance today might rather be seen as a *re*interpretation of its early image. One could even argue that in its present-day form, the pyramid represents the sum total of all its transformations through time. Its early contemporaries witnessed the pyramid in its early life (set in a temporally different landscape), whereas we today witness it at a more advanced age¹³—which does not represent the end of its life-history, however. The aging monument now forms part of a modern-day landscape that includes the visible remains shaped at many different moments in time. The photo also shows us that the landscape is still actively in the making. The continued shaping and reshaping of the landscape is captured by the archaeological workforce in the foreground of the image, busily shifting sand. They are visibly transforming the site.¹⁴ To point to the archaeologists at work and attributing them with site-transforming powers may seem rather trivial. Self-evident as it may seem, the contributions of archaeologists, past and present, to the (trans)formation of the landscape is seldom explicitly acknowledged in publications. Wrongly so, because archaeological work has seriously impacted the archaeological landscape. It influences not just the way in which we perceive and experience it; it also influences our interpretations of how the landscape was perceived and experienced by the people that form the subject of our study. A simple glance at early aerial photographs of the site makes clear that the funerary landscape we are studying today has changed markedly.¹⁵ Per-

¹³ I deliberately use 'more advanced age' instead of the adjective 'old' to classify 'age', because the latter would imply we know that the pyramid is nearing the end of its life. In the very long term (say in 100,000 years), the pyramid in 2022 might prove to be still in an early stage of its life history.

¹⁴ At the same time processes not visible to the naked eye (because they are either too small or their transformational effects take long to show visible results) are at work too, such as wind causing erosion of the pyramid and changing the rolling of the desert landscape.

¹⁵ It is the responsibility of archaeologists to carefully evaluate the impact present-day activities have on the archaeological site they are working at. This calls for means to assess their

haps most eye-catching are the large-scale excavations led by James Quibell (1867–1935) at the beginning of the 20th century. His campaigns usually lasted for months. At any given time, up to 180 local workers were employed to carry out various duties on site. Donkeys were gradually replaced by a narrow-gauge railway by which sand and rubble were removed on an almost industrial scale. Huge debris mounds in the landscape still remind us of their work.¹⁶ These mounds—not only created by Quibell, but also by many others before him and long after—have altered the landscape considerably, sometimes beyond recognition. All this happened over the course of just a few generations. The period studied in this book, the New Kingdom, is separated from us by more than three millennia. It should come as no surprise, then, that the present-day archaeological landscape is very different from that observed at any one point in time during the New Kingdom. Given the fragmentary nature of the archaeological sources available to us today, we are able to produce only a partial reconstruction of the past landscape(s) at best.

2.2 Landscape and Temporality

The term 'layered landscape' was introduced to archaeology to describe a landscape's inherently temporal dimension.¹⁷ As an analytical concept, temporality highlights the passage of time that has left a visible mark on the landscape, which ultimately impacts on how a landscape is perceived and experienced by people. The concept of temporality is central to the archaeological profession, or, in the words of Tim Ingold, archaeology is best understood as the study of the temporality of the landscape.¹⁸

effects and record the modifications of the landscape caused by them. The Leiden-Turin archaeological expedition to Saqqara has introduced the use of Digital Surface Models in their work on which to plot, among other things, the exact location and progressive three-dimensional accretion of archaeological spoil heaps in the various dumping areas at the site: Del Vesco et al. (2020), 66-67.

¹⁶ Quibell seems to have been well aware of the consequences of his actions. He initially sketched out the locations of the spoil heaps in his archaeological reports, e.g., Quibell (1907), fig. on p. v. The archaeological missions working at Saqqara that followed his example are extremely few, which makes it difficult and time consuming to unravel the modern transformations of the landscape brought about by our predecessors in the field. See e.g., Del Vesco et al. (2020), 64–67, for attempts in the Leiden-Turin concession area while deconstructing the spoil heaps created by our predecessors.

¹⁷ Renes (2015).

¹⁸ Ingold (1993). For a critical review of this publication, see Hicks (2016). Hicks posits four theses about temporality, landscape, modernity and revisiting: the passage of time trans-

The term 'temporality' probably needs some clarification, not the least because it is a rather ambiguous word. The scholarly literature does not always offer a clear-cut definition of what is meant when it is used, or it is used differently across the academic disciplines of the social sciences, philosophy, and history.¹⁹ At its core, the concept of temporality is similar but not the same as time, because whereas time seeks to measure and mark the progression of moments 'objectively' by fixing their duration (such as a clock measuring the lapse of time),²⁰ temporality could be described as the subjective progression not through time but through moments. Thus, while time is usually understood as referring to a linear sequence of moments, temporality denotes the *sense* of time, or how the passage of time is *experienced* in daily life activities.²¹ In this book, the temporality of the landscape is similarly understood, namely as the "internal feeling of the continuous transformation of the landscape, along with all its inhabitants".²² The use of the term emphasises that the landscape and those who dwell(ed) in it are (and were) continuously in motion.

Time and human life experience are closely tangled. Building on philosopher Henri Bergson's influential notion of duration $(dur\acute{e})$,²³ it has been argued that the 'irreversible nature of human life experience' constitutes a core aspect of what is meant by temporality.²⁴ In more lay terms, the premise of the 'irreversible nature' means that no two actions can be experienced as

forms archaeological knowledge; archaeological knowledge transforms the passage of time; an archaeological landscape is an object that is known through remapping; and archaeological knowledge is what we leave behind. His study concludes that archaeology is best understood not as the study of the temporality of the landscape, as argued by Ingold, but as the study of the temporality of the landscape revisited.

¹⁹ In philosophy, temporality stems from Heidegger's (1927) "Zeitlichkeit" of "Dasein": Olafson (1987), 75–101.

²⁰ Note that the passage of time is of course conceived of and reckoned with differently across societies: Dietler/Herbich (1993); Elias (1992).

²¹ Time estimation experiments in psychology measure an individual's perception of time, or subjective time; an individual's cognitive capacity of keeping track of time units. See e.g., Maggetti et al. (2015). For research on perceived temporality and subjective experience, see e.g., Larson (2004). Examples: protracted duration indicates a prolonged sense of time—in other words: something appears to take longer (i.e. more time) than measured by a clock. In such a case one would say that 'time drags on'. Compression designates the opposite sense of time. In such a case one would say that 'time flies when you're having fun'. In cases of protracted and compressed duration, temporality denotes the dynamic shifting of time perception in occupation. Such instances are referred to as irregular correspondences of time (as recorded on a clock) and lived experiences (the sense of time).

²² Quoted from Cornejo/Olivares (2015), 95.

²³ Bergson (2013 [1910]).

²⁴ Abbey (2015).

completely identical to one another simply because time moves on. Take, for example, the experience of riding a bike for the very first time. This experience cannot be replicated, because when one rides a bike for the second time, one inevitably brings along the baggage of prior experience. Thus when one prepares a bike for riding next time, prior experience makes one anticipate on the situation that will unfold. Past experiences endure through time, or, in the words of Bergson:

Pure duration is the form which the succession of our conscious states assumes when our ego lets itself *live*, when it refrains from separating its present state from its former states. For this purpose it need not be entirely absorbed in the passing sensation or idea; for then, on the contrary, it would no longer *endure*. Nor need it forget its former states: it is enough that, in recalling these states, it does not set them alongside its actual state as one point along-side another, but forms both the past and the present states into an organic whole $(...)^{25}$

This description echoes the conceptual underpinnings of the palimpsest or layered landscape (Section 2.1). To further illustrate the concept of duration, we may use the metaphor of a rolling snowball to represent the sense of time. The shape of the rolling snowball continuously changes as it moves. It will never return to take on one of its former shapes. In its present shape it represents an accumulation of all shapes it previously took. The same could be argued for individual buildings, observed in the example of the Step Pyramid of Djoser in the previous section. The only difference between the snowball and the pyramid is that the latter does not move in space. The concept of duration naturally also applies to entire landscapes, ultimately transforming them into a 'temporal collage'²⁶ or palimpsest.

The irreversibility of human life experience also implies that one is always developing toward a somewhat uncertain future for which one must prepare, because since no two actions (or situations) will ever be the same, one will never know exactly how every new situation will unfold. Therefore, the lives of people happen within what can be described as a 'boundary zone' of the just barely known (it has just been experienced, and yet it essentially belongs already to the realm of the past) and the unknown future.²⁷

²⁵ Bergson (2013 [1910]), 100.

²⁶ Lynch (1972), 171.

²⁷ Abbey (2015).



FIGURE 9 Site transformation processes in action while excavating during a sandstorm PHOTOGRAPH BY THE AUTHOR, 2007

Landscapes are also subject to the principle of the irreversibility of human life experience. The fact that landscapes are continuously in the making means that, strictly speaking, people can never visit the same place twice. Archaeologist Cornelius Holtorf aptly illustrates this fact with Heraclites's aphorism that "no man ever steps in the same river twice", because other waters are ever flowing onto the person stepping in the river.²⁸ The shifting desert sands at a site such as Saqqara could easily take the place of the flowing water in Heraclites's metaphor of the river. The cemetery changes from day to day, even without the interference of people (or, perhaps better said, especially without their interference), because the combined forces of wind and sand will do the job. Everyone who has worked at Saqqara will be familiar with the fact that the excavation site on the first day of a season looks quite different from how it was left behind in the year before. The site changes slowly but surely—and on some days, with severe sandstorms, a site can transform visibly in just a matter of hours (Fig. 9).²⁹

²⁸ Holtorf (2015), 179.

²⁹ Jacobus van Dijk (2016), 91, narrates how, in 1983, a sandstorm exposed a dyad statue standing in one of the many shallow depressions marking the open courtyard of the now-buried

2.3 Landscape's Temporal Paradox

The intricacies of time and temporality in a lived landscape—that is, a landscape continuously being shaped and re-shaped under the influence of human dwelling—can perhaps be best illustrated with a modern-day setting. It allows us to take an ethnographic approach to studying the shaping of the landscape. Understanding the everyday workings of the contemporary urban landscape might ultimately help us to understand some of the processes underlying the formation of the ancient cemeteries at Saqqara also. Conversely, the archaeological approach to the study of lived landscapes enables one to study an aspect which ethnography cannot. Archaeology offers a long-time perspective,³⁰ a deep diachronic outlook on a landscape's development through time.

The example of the contemporary urban landscape takes us to a street in the centre of the university town of Leiden in the Netherlands, not too far from where I am sitting at my desk typing this text (Fig. 10).³¹ The photograph was taken in early spring of 2019. It captures a contemporary situation which any present-day inhabitant of this town would immediately recognise and appreciate in its temporal context. Although it is unlikely that anyone will immediately guess the exact date that the photo was taken, it can certainly be estimated by identifying a number of diagnostic (or time-specific) features. These include, for example, the life-stage of the trees planted in the middle section of the street (these are still rather young), the particular shops that are housed in the buildings that line the street (the tenants of these buildings change every now and then, and the combinations of exactly these outlets help us narrowing down the time frame), the election posters affixed to the billboard in the centre of the scene (pointing to a specific and well-datable event, although the photograph was taken in the run-up to the election day and thus does not 'date' to it), and the style of the clothes worn by the people walking and biking about (fashion is indeed an important dating tool in art history, for example). All diagnostic features combined offer a clear sense of the temporal setting of

tombs in the Unas South Cemetery. Clearly, sandstorms not just bury features, they can also expose them.

³⁰ Or *longue durée*. Here, *durée* has a different meaning from 'duration' used by Bergson. The expression *longue durée* was introduced by the Annales School of historical writing to set in focus the long-term structures of history (it examines extended periods of time and draws conclusions from historical trends and patterns) as opposed to short-term time scales focused on events. See in particular Braudel (1949).

The following description to illustrate the concept of temporality of the landscape is inspired by Olivier (2001), 66–67.



FIGURE 10 An example of a multitemporal urban landscape: image of Leiden, 2019 PHOTOGRAPH BY BURO JP

this scene-at least to the initiated, such as the town's inhabitants and frequent visitors. Should they be shown this photograph, they might not be able to tell precisely on what date the photo was taken, yet they would know that it must have been fairly recent. A photo taken in the 1990s from exactly the same spot would have been notably different. Even though the buildings lining the street would have remained the same, other shops were housed in them, people dressed according the then-prevailing fashion, the coffee-truck in the foreground would have been alien to the Dutch streetscape back then, and the pavement differed, because our photograph shows that it has just been repaved (one of the fences that were used to close off the street still sits on the sidewalk). Whereas there are various clear indications to date this scene to 2019, probably none of the things visible in this scene date, *stricto sensu*, to the spring of 2019, because none of the features are a product of that specific point in time. To start with, the urban landscape here is not made of early 21st century buildings; these were all constructed long ago. The people walking the street probably do not all wear brand-new clothes; in fact, even if the clothes were brand new to them, because they were bought from a store moments ago, it is highly unlikely that the clothes were also manufactured on the day the photograph was taken. Of course the people themselves do not 'date' to 2019 either, in the sense that they were likely all born in different years-the baby in the orange stroller perhaps being the exception. What these observations are meant to illustrate, is that the streetscape here is not a sterile environment in which a single temporality flourishes. Such would arguably be a situation one might experience only in museums,³² where objects are taken out of their real-life, multitemporal settings and (re-)arranged according to their date of manufacture rather than (prolonged) use. Think of the way in which Egyptian collections are usually exhibited, chronologically arranged to reflect the major time periods such as 'Old Kingdom', 'Middle Kingdom', 'New Kingdom', and so on—as if the material remains from these periods did not mingle in their environmental setting. What we are witnessing here in the Leiden streetscape is, in contrast, a 'palimpsest landscape' or 'temporal collage'.

Now, imagine this street being excavated by future archaeologists. How would they date the site? In answering this question, let us think about how tombs in ancient Egyptian cemeteries are often met. The man-made structures would provide the first leads. Based on the architectural features and ground plans of the buildings (assuming that not much of the walls above the first few courses of stone survive in the future), the scene would easily be assigned to a period between the 17th and 18th centuries. The church on the left (Hartebrugkerk) was built in 1836 and the one in the background (Marekerk) between 1639 and 1649. All of the traces pointing to later human activities would then be labelled under the heading of 'reuse'. This part of the life history of an ancient Egyptian tomb is usually hidden away in a paragraph whereas the main text would focus on the first stage(s) in their lives, namely those involving construction and initial use (burial of the tomb owner)-stages that form just a short episode in their much longer life histories. The objects found in excavation would probably be detailed in a catalogue, neatly categorised according to their date of manufacture. Such a presentation would create the false impression that a similar clear-cut distinction also existed in real life, where in every period people were surrounded exclusively by things 'dated' to their time. The photograph in figure 10 emphasises that the opposite is the case, because, in

Or, in the proceedings of the quinquennial conference Abusir and Saqqara in the Year (presently covering the years 2000–2020). The papers are grouped according to the Egyptological periodisation of Egyptian history: 'Archaic Period and the Old Kingdom'; 'Middle Kingdom'; 'New Kingdom'; 'Late Period and Beyond'. Kolen (2005) observes that the refining of chronologies as practiced in archaeology has given rise to a meticulous, objective organisation of archaeological and historical observations. This, he argues, has not necessarily led to a better understanding of the past *changes* that occurred in landscapes.

reality, "the present here is this imperceptible and continual process of increasing the unbelievable mess of the past", in the words of archaeologist Laurent Olivier.³³

No real landscape, cityscape or streetscape is homogenous in the sense of displaying an assemblage of products dating to one particular moment in time. The Leiden streetscape is made of a series of past temporalities that make the present 'multitemporal' or 'layered'. One could argue that the past here exists in the present, or rather, that the past largely *is* the present.³⁴ The continuity of the past into the present has been described as a 'temporal paradox'.³⁵ The paradox being that things from the past do not stay in the past, but continue to be around in every new present instant. The past endures. The present-day streetscape is a clear example of such a paradox, because it is made of a mix of elements from different periods in time. The young trees were planted at the same time when the street was paved, yet the trees themselves pre-date the street in its present form (remember the street had just been *re*paved). The individual stones are of course older than the pavement, perhaps even older than the trees if the stones were reused and previously formed part of another street (in which case the stones' object biographies are more complex altogether). The long row of centuries-old buildings lining the street all have modern-day features affixed to their façades. They include house number signs, sun shades, the lettering of the shops' names, and so forth. In fact, if one were to take a closer look, it would appear that none of the buildings in this image survived in their original state. Instead they are the products of centuries worth of reworking (including maintenance, which essentially transforms a building)³⁶ and repurposing (not all buildings serving as shops have always been shops, for example; some were initially residential houses). Thus, paradoxically, the buildings are both old and new; or, neither old nor new. At the same time, the scene also shows details which do not date from the past, but which can be said to belong to an 'ever-present', or, as Olivier puts it, the "never-changing within

³³ Olivier (2001), 66–67.

³⁴ Paraphrasing Olivier (2001), 66–67.

³⁵ Lucas (2010).

³⁶ I have just started to paint the exterior woodwork of my house, which is maintenance. If I would not do this or postpone it indefinitely, the effects of time would cause the house to gradually break down. In carrying out maintenance, I have used a colour different from that selected by the previous owners of the house, and in so doing, I have also transformed the building. In addition to being maintenance work, the choice of paint colour also serves to express personal taste, which differentiates my house from those of my neighbours that are of the same architectural design.

the ancient".³⁷ Examples include the shadows cast by the people on the rainsoaked paving stones and the cloudy sky looming over the scene.

2.4 The Landscape Connecting Moments in Time

Every period in time, every present instance, is in fact very heterogeneous, not just in the minds of people, but also materially in the sense that it is made up of fragments of different pasts. It is what we call a temporal collage, and it has the ability to connect moments in time which may be very distant from each other.³⁸ The Saqqara necropolis with its long life-history takes this to the extreme, where the present-day visitor can come face-to-face with buildings made as much as 5,000 years ago. In the example of the contemporary scene of Leiden (Fig. 10), the street takes its shape from an abandoned canal that has been filled in (Fig. 11). It was turned into a street to meet the infrastructural needs of the changing city. The advent of automotive travel strongly impacted the town's urban fabric.³⁹ Many people walking about the street today will probably be unaware of the canal's former existence. Yet, the way in which those same people move through the city is directly influenced by the canal's former presence and, by extension, influenced by individuals such as city planners who are now of course long dead.

The example of Leiden can also be taken to a wider, spatial view. If we zoom out from the previous images (Figs 10–11) and take a look at the modern map of the city centre, we recognise clearly the layout of the city as drawn on a map as early as 1675 (Fig. 12).⁴⁰ The city's landmarks are displayed as icons in the map's decorative frame, yet none of these landmarks were built in the year 1675. Several of the old buildings have since disappeared, and a number of the city's canals have been filled in and turned into streets. Yet, the layout devised cen-

³⁷ Olivier (2004), 209.

³⁸ Lucas (2010). Note that materiality is not a prerequisite to forge links between past and present. Think of the ancient Egyptian temples made for the gods that were repeatedly demolished to make place for new versions. The Satet temple on Elephantine island is a case in point. It was repeatedly rebuilt, on the same spot, over the course of many centuries, while retaining a link to the original place of reverence, the 'source' of the inundation of the Nile: German Institute of Archaeology (1998).

³⁹ And later still, some canals-turned-streets were made car-free zones. Thus, practices of automotive travel were not the last incentive to transform the urban landscape.

⁴⁰ Copperplated city plan drawn by Christiaan Hagen in 1675: "Lugdunum Batavorum— Anno 1675", see: Erfgoed Leiden en Omstreken PV_PV370.3, retrieved from: https://www .erfgoedleiden.nl/collecties/beeldmateriaal, last accessed on 10.02.2022.



FIGURE 11 An example of a multitemporal urban landscape: image of Leiden, c. 1900 PHOTOGRAPH BY DEYHLE'S LICHTDRUKKEN, RETRIEVED FROM ERFGOED LEIDEN EN OMSTREKEN, PUBLIC DOMAIN

turies ago still resonates in the modern-day city, where it continues to influence present-day behaviour. It affects how space is perceived and used. The activity of an entire community is sediment in the network of paths and tracks in the city,⁴¹ spanning many generations. The movement of people, past and present, can therefore be said to be 'embodied'⁴² in the very fabric of the city because, in their layout, streets impose a habitual pattern on the movement of people.43 A graphically appealing example to illustrate movement embodied on the side of the landscape are stone stairways in old buildings. The stone steps can be visibly worn by intensive use over a long period of time. The wear and tear of the steps thus embodies the movement of many people past and present. Or one may think of the concentric grooves left in the limestone pavement stones in the entrance to the tomb of Meryneith/re (032/USC), caused be the repeated action of opening and closing the wooden door (Fig. 13). These grooves embody the many visitors that entered and left the monument in the past. Movement is embodied not only in the landscape (in its network of paths and tracks, and the configuration of buildings), but also in the people, in what archaeologist

⁴¹ Cf. Ingold (1993).

⁴² Following Low (2003).

⁴³ Ingold (1993), 167, following Jackson (1989), 146.

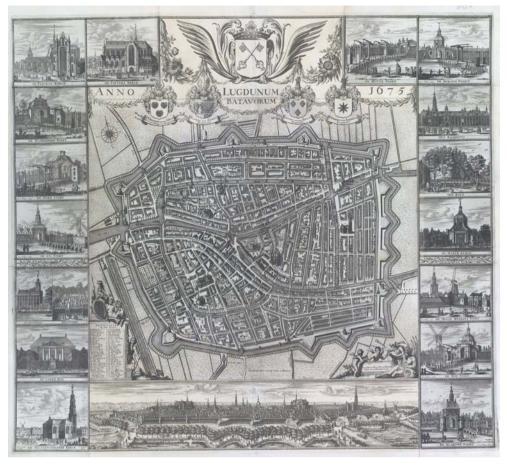


FIGURE 12 "Lugdunum Batavorum—Anno 1675" City plan of Leiden, 1675 COPPER ENGRAVING BY CHRISTIAAN HAGEN, RETRIEVED FROM ERFGOED LEIDEN EN OMSTREKEN, PUBLIC DOMAIN

Tim Ingold terms their 'muscular consciousness'. Think of the ancient visitors to Saqqara: in ascending and descending the elevated desert plateau they physically experienced the landscape.⁴⁴

The spatial configuration of streets and buildings and other material (and immaterial) features in the urban environment influence the choices people can potentially make as they go from location A to B. As archaeologists, we can make use of the spatial organisation of a city (or a city of the dead, or

⁴⁴ Today, visitors normally arrive by car or bus, and do not themselves physically experience the steep escarpment.




FIGURE 13 Concentric marks scratched in the pavement of Meryneith/re's (032/USC) entrance doorway PHOTOGRAPH COURTESY OF THE RIJKSMUSEUM VAN OUD-HEDEN, LEIDEN

necropolis, for that matter), with its idiosyncratic configuration of man-made structures in its unique natural landscape setting, to reconstruct how people would have made use of space in the built environment. For example, we may be able to deduce how groups and individuals moved through the landscape, to identify what places would have seen more traffic than others. High traffic of the living potentially made such places attractive locations for certain purposes, for example tomb building. Building activities and infrastructural projects (such as the construction of new roads) also need(ed) to reckon with all that which was made before. An archaeological example of a city in ancient Egypt where residents and 'urban planners' had little of the pre-existing to reckon with, is Akhetaten (Tell el-Amarna) in Middle Egypt. The city was purposely built at a site previously uninhabited (or rather: barely inhabited). Still, the people populating Akhetaten did not exist and operate in a temporal void. On the contrary, their building of houses and arranging of the city's neighbourhoods was largely shaped by their prior experience gained elsewhere. Thus, the layout of their far-away hometowns potentially influenced the shaping of the new city, and ultimately also the way in which people moved through the urban fabric and how they used and experienced space. Even the newly developed architecture associated with the king and the cult of the Aten were not entirely without ties to how things were done in the past in their spatial configuration.⁴⁵

The need to reckon with all that which already existed also goes for cities that were rebuilt following large-scale catastrophes. Take, for example, the city of Rotterdam, which was heavily bombed during World War II. After the war, city planners seized the opportunity to completely alter the street pattern, and realise current ideas and ideals of what a modern city should look like.⁴⁶ If one compares the pre- and post-war city plan, one immediately notices the increase of open spaces between (blocks of) buildings. The spacious, modern (i.e. 1950s) city contrasts sharply with the cramped neighbourhoods of the old city which has its roots in the Middle Ages. Some argue that one can distinguish two different cities that share the same location, separated by time.⁴⁷ And yet the current street plan does show that some of the new city's main roads were grounded in the pre-existing layout. Some main roads were rebuilt on exactly the same spot, which influenced the further laying out of the city and its neighbourhoods. And because the city was oriented on the same river as before (the course of which was not altered significantly), the old plan is remotely recognisable in the new version. And finally, because an attempt was made to make a modernised version of the old city (and not an altogether alien one), the new city is in many respects a reinterpretation of the former, which has left its marks, even if (heavily) masked.

⁴⁵ Bělohoubková et al. (2021).

⁴⁶ E.g., Rooijendijk (2005), 4–12.

⁴⁷ Blog post by Frans Blok, "Rotterdam dubbelop: twee steden vergeleken", published on 27.10.2014, http://www.3develop.nl/blog/plattegrond-rotterdam-vroeger-nu, last accessed on 31.01.2022.

The street in Leiden and the city plan of Rotterdam possess not only a connecting capacity; both also vividly illustrate how memory of the past (as material trace) operates 'masked'. It means that the past does not enter the present unfiltered; rather, it 'flows' into the 'mould' of the present day and thereby adopts the form of the present. Material remains from the past are (re-)interpreted and potentially ascribed new meanings in later times. The remains thus become an interpretation of the past, fulfilling the needs of the present day. It reminds me of the historiography of the Democratic Republic of the Congo, written by Belgian archaeologist and author, David Van Reybrouck. He mainly relied on oral sources, especially when addressing the colonial period and, via oral traditions, reached to the pre-colonial era, i.e. before the establishment of the Congo Free State in 1877.⁴⁸ Van Reybrouck collected many stories of peoples' personal pasts, but realised that their experiences of these pasts are largely (de)formed or (re)shaped by the present socio-economic situation in which people now live:

Uiteraard, het is altijd riskant om te extrapoleren naar het verleden wat mensen vandaag vertellen: niets zo hedendaags als de herinnering.⁴⁹

 \langle Translation: Of course, it is always risky to extrapolate to the past that which people are telling today: nothing as contemporary as the memory. \rangle

His remark very well captures the concept of memory as it is defined in the social sciences. Lynn Meskell uses a similar definition working with ancient Egyptian sources.⁵⁰ She states that "memory cannot exist in a thinglike state since it is always subjective and spatiotemporally situated". Every memory inevitably becomes a 'present past',⁵¹ because people observe and interpret traces of more distant pasts to serve the needs and interests of their present lives. Amenemone and his image of King Menkauhor, referred to earlier in this chapter, illustrate this point for the Saqqara New Kingdom necropolis. The image was not included in the iconographic programme of Amenemone's tomb as a random historic curiosity, but it was meant to fulfil a specific goal.

⁴⁸ Van Reybrouck (2010).

⁴⁹ Van Reybrouck (2010), 13.

⁵⁰ Meskell (2008), 236.

⁵¹ Terdiman (1993).

2.5 Landscape Authorship

Current landscape biography⁵² juxtaposes the work of cultural geographer Marwyn Samuels⁵³ with philosopher Michel De Certeau.⁵⁴ Both scholars employ the term 'landscape authorship' in attempting to identify the key players in the shaping of the urban landscape. Both conveniently (for the present study, that is) illustrate their views with Manhattan in New York as a case study. Samuels argues that the urban landscape of Manhattan is a prime example of a landscape inextricably linked to influential individuals. They include the urban planner Robert Moses, the 'father' of the skyscraper Louis Sullivan, and a whole range of influential families, politicians, industrialists, and so forth. To Samuels, they are the authors of the landscape. His argument: the city would have developed very differently without their involvement. Their life stories are inseparably linked to the life story of Manhattan. And their creations influence the daily lives of the millions of people living, working, and passing-by in the city.

De Certeau, on the other hand, sets in focus the concept of the city as a place where every-day life takes place. Instead of looking at the city 'from above' (as it appears on a map), he descends to street level to see how people (inter-)act with(-in) the built environment. He views the people who live, work, and pass by in the city not as mere passive users of the space created by others (i.e. Samuels's influential individuals), but rather as what he calls the 'ordinary practitioners' who continually and actively produce lived space.

The opposing views of landscape authorship of Samuels and De Certeau can perhaps be best grasped with the phenomenon known as a desire path or elephant trail. It illustrates a conflict between the vision of the urban planner and the actual users of the infrastructure. Clearly, there exists a discrepancy between the desired life-path of a road network and its realisation, the latter being the way in which it is operated by its intended users. Thus while the paved pathway theoretically imposes a habitual pattern on the movement of people, the desire paths created by the actual users of urban space (De Certeau's *Wandersmänner*) gradually show up as the accumulated imprint of countless journeys that people have made as they have gone about their everyday business. The path has arisen out of the movement of people. The desire path created by the actual users of urban space might ultimately be regulated, for example

⁵² Kolen et al. (2015); Kolen (2005); Roymans et al. (2009).

⁵³ Samuels (1979).

⁵⁴ De Certeau (1984).

if the municipality should decide to pave it—a practice often observed in the Netherlands, where desire paths (*olifantenpaadjes*) are considered both symptom and accelerator of urban decay.

The everyday examples from past and present indicate that the interpretations of landscape authorship outlined by Samuels and De Certeau should not be seen as two strictly opposing mechanisms that are mutually exclusive. Rather, in the words of historian David Koren,⁵⁵ both shape the lived urban landscape in a continuous dialectic movement. In this way, spatial imagination on the one hand, and spatial acting on the other influence and succeed each other. At this point, one may be reminded of a stela erected by King Ugaf at Abydos and re-inscribed for the 13th Dynasty King Neferhotep 1.⁵⁶ The stela, forming one of a series of four, was meant to demarcate, in the area traversing the necropolis, the sacred processional way in the *wadi* connecting the temple of Osiris in the east to Peqer and the 'tomb' of Osiris at Umm el-Qaab in the west, and ensure that the private tombs built in the adjoining cemeteries to the north (North Cemetery) and south (Middle Cemetery) would not encroach upon the sacred way. An excerpt from this royal decree reads:

As for anyone who shall be found within these stelae, except for a priest about his duties, he shall be burnt. Moreover, as for any official who shall cause a tomb to be made for himself within this holy place, he shall be reported and this law applied to him and to the necropolis-guard as (is the case) today. But as for everywhere outside this holy place, (it is) an area where people may make tombs for themselves and where one may be buried.⁵⁷

The fact that it was deemed necessary to erect these stelae suggests that the practice of building tombs in the 'sacred space' was already widespread. It nicely illustrates the existence of continuous negotiation between the official administration and expected behaviour at sacred sites on the one hand, and the popular acting in such spaces on the other. Perhaps the royal decree had an effect on the short term; in the long term, however, the *wadi* would come to serve rather different purposes, as witnessed by the siting of the American dig house built in its west extent.

⁵⁵ Koren (2015), 255.

⁵⁶ Now held in the Cairo Egyptian Museum: JE 35256. See Leahy (1989).

⁵⁷ Translation after Leahy (1989), 43.

2.6 Pitfalls of Desired Life-Paths

Every new moment, every present instant, contributes to the ever growing accumulation of the past. The scene of Leiden captured in figure 10 therefore represents not a still life. It should rather be seen as a snapshot of a streetscape 'in the making', in the sense that at no point it can be said to be finished. Of course the task of re-paving the street was completed when the street reached the form anticipated at by those responsible for its design and construction. Yet one therefore cannot argue that the street reached its finished state, because such an argument would imply that the street would forever remain unchanged.

In the example of the desire paths, we observed that a discrepancy exists between the desired life-path of a road network design and its realisation. The same is true for cemeteries and the individual tombs such sites are made of. Tombs and tomb complexes would have been used for prolonged periods of time, albeit sometimes alternating with periods of inactivity or abandonment.⁵⁸ The activities pertaining to the planning and building of a tomb, and the subsequent burial of the tomb owner, all occupied a comparatively short period of time in the 'life' of a tomb. Much vaster in number were the years pertaining to what is sometimes referred to as its 'afterlife'⁵⁹—a problematic term in this context.⁶⁰ A tomb usually outlives its builder, and therefore the '(use-)life' metaphor has recently received criticism. One could argue that from the use-life perspective a tomb is made to perform a certain function set by certain expectations. This is, in other words, the tomb's desired life path or perceived emic ideal biography. It means that a tomb will be used until it is no longer 'useful' in performing that function. Becoming 'use-less' (being no longer used as it was originally intended to) does not, of course, signify the 'end' of a tomb's life. On the contrary, even a seemingly decommissioned or abandoned monument can actively be part of a landscape. Also, the continued use of a tomb may not necessarily conform to what we would consider 'appropriate' treatment. It is therefore essential to emphasise that people cannot foresee at the outset whether what they consider the desired life-path of a tomb will actually be realised, because changes in meaning and use can of course only be

⁵⁸ For these and the following observations, see also Staring (in press, a).

⁵⁹ Term: Bradley (1993). The metaphor is also practiced in e.g. urban studies, see for example Binelli (2012).

⁶⁰ In the publication of the tomb of Meryneith (032/USC), Raven (in Raven/Van Walsem 2014, 327), uses the term to refer to all material traces pertaining to activities post-dating the burial of the initial tomb owner.

comprehended with the benefit of hindsight. Therefore, tombs might be considered not as finished monuments but rather perhaps as 'works in progress', in a sense continuously in the making, adaptation, reuse, graffiti making, and so forth being thus an integral part of the biographies of monuments.

In figure 14, we are looking at a cross section tombs—or rather burials marked with a built superstructure—from the three main New Kingdom cemeteries on the North Saqqara plateau. They present a range of architectural forms and layouts, and were made for individuals of different social backgrounds and with different financial means at their disposal. The different colours show that the examples cover a large part of the New Kingdom. And the fact that some have more than one colour, indicates that these were worked on over longer periods of time. The plans of individual tombs do not show what was per-haps the most significant thing that influenced the course of their biographies: namely their spatial relationships to other tombs in the same cemetery. The blocking of a pathway at one end of the cemetery could affect the level of accessibility of a tomb at the other end, for example. And this is not insignificant for the 'lives' of tombs, because these were dependent on the living carrying out maintenance work, looking after the offering cult, and so forth. Accessibility was key.

Like the desire paths, the continued use of a tomb at Saqqara may not necessarily have conformed to what people in the past considered (or currently consider) 'appropriate' treatment. In the publication of the tomb of Meryneith (032/USC), Maarten Raven goes so far as to label the later Ramesside users of the western chapels for burial as 'invaders'.⁶¹ The negative connotation of the word⁶² makes assumptions about the perceived *emic* 'ideal' of how an ancient Egyptian tomb should be used, while it actually reflects an *etic* ideal, conforming to the expectations of the modern researcher.

The tension between initial design and the actual use of space is not an exclusively modern phenomenon. Examples from the ancient world abound, and range in scale from the wider landscape to single architectural units. Take for example the 4th Dynasty Valley Temple of King Menkaure at Giza, which was originally envisioned as a stone-built megalithic monument.⁶³ Plans changed when the king suddenly died before he could see the temple to completion. It was then decided to finish the structure by using less durable mate-

⁶¹ In Raven/Van Walsem 2014, 328.

⁶² Merriam-Webster dictionary has: 1) to enter for conquest or plunder; 2) to encroach upon (infringe); 3a) to spread over or into as if invading; 3b) to affect injuriously and progressively.

⁶³ Reisner (1931).





Cliff of Ankhtawy (Bubasteion)

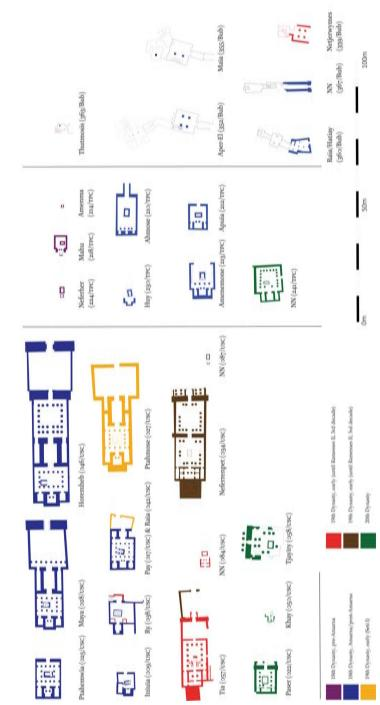


FIGURE 14 The plans of a selection of New Kingdom tombs built in the North Saqqara plateau IMAGE BY THE AUTHOR

rial (mud bricks) instead. Text sources inform us that the structure continued to be used as a memorial temple of the king until the end of the Old Kingdom, spanning a period of more than 300 years. Yet, it was not used exactly according to how the architect had envisioned it. Space within the building itself was soon redefined and repurposed. Not long after the structure came to serve as the dead king's mortuary temple, houses of the serving temple staff were built within the monumental perimeter walls.

The priestly settlement eventually took up most of the space inside the walls, which affected the way in which space was used altogether. Over time, parts of the original structure were demolished or adjusted to accommodate the dwellings and other facilities such as granaries to serve the temporary residents. Following damage caused by a flood from a storm, measures were taken to renovate the building. These measures were especially aimed at safeguarding and rebuilding the settlement and not at restoring the building to its former glory (which, as we know, did not resemble a situation as designed by its builder to begin with). Only the sanctuary was rebuilt at its original location. Barry Kemp used the example of what he terms the "villagization" of the temple to illustrate "how great could be the gap between intention and practice, between the products of superlative craftsmanship and the way they were treated, and between the inner world of bureaucratic order and the rough reality outside".⁶⁴

At this point a distinction should be made between specific and generalised (or idealised) biographies, as raised by archaeologist David Fontijn.⁶⁵ Generalised biographies go back to a widely-shared expectation as to an object's (or building's, landscape's) kind of life path. If one were to study the life histories of specific objects or types of buildings in any given society (tombs, for example), it will become apparent that these histories often follow the same patterns.⁶⁶ Thus, apparently, there are culturally specific expectations for the general life-path of objects or buildings. Fontijn notes that "we often only come to realise that such idealised biographies exist if we see an object being treated in a way that deviates from its desirable life-path".⁶⁷ Think of the example of the football boots of Egyptian and Liverpool FC forward Mohamed Salah, that were displayed next to ancient Egyptian sandals to coincide with the Champions League Final and World Cup in 2018.⁶⁸ The only reason for these shoes to

⁶⁴ Kemp (2006), 209, fig. 74.

⁶⁵ Fontijn (2002), 26; Gosden/Marshall (1999), 170–171.

⁶⁶ Kopytoff (1986), 66.

⁶⁷ Fontijn (2002), 26.

⁶⁸ Adidas Deadly Strike X17 boots, London, British Museum EA 95151. Displayed in Room 61, May–July 2018, see The British Museum online catalogue, https://www.britishmuseum .org/collection/object/Y_EA95151, last accessed on 03.08.2021.

end up displayed in the British Museum is the fact that Salah wore them. To paraphrase Fontijn, "the lives of football boots may vary, but in general they do not end up in museums".⁶⁹ Salah's football boot is an example of a *specific* biography, which is about the idiosyncratic histories of objects. In Egyptian funerary archaeology, we may point to the example of the 1st Dynasty royal tomb of Djer (c. 2870–2823 BCE) which from the Middle Kingdom onwards was treated as the mythical tomb of the god Osiris. Tombs within a single cemetery can have deviating life paths; however, such a transformation is not usual for tombs in ancient Egypt. In the New Kingdom necropolis at Saqqara, we may point to the tomb of Horemheb (046/USC), the general who became king. His private tomb was transformed into a quasi-royal memorial temple: a life path intimately linked to the specific biography of its commissioning patron.

The display of Salah's football boots in a museum gallery sparked off a dispute, which connects the object to some of the points raised in relation to landscape as a temporal collage. In Section 2.1, it was argued that the past exists in the present, or rather, that the past largely *is* the present. The exceptional decision to display the football boots in a gallery surrounded by ancient Egyptian objects was criticised by prominent Egyptian archaeologist Zahi Hawass, who argued that it shows "disrespect to the great Egyptian history", and further expressed that

it is completely inappropriate to have his shoe displayed between Pharaonic monuments, because these are sacred pieces. If the British Museum wanted to honor Salah, it should have built a museum for him or put the shoe in a special room.⁷⁰

Salah's boot was displayed alongside ancient Egyptian footwear in the British Museum to demonstrate that, from a material culture point of view, the object presents a newer example of the same object category. In so doing, the museum intended to demonstrate possible continuity from the pharaonic past to the present.⁷¹ Hawass's critique, on the other hand, supposedly rejects any such continuity (although this was most likely not the point he was making).⁷²

⁶⁹ Fontijn (2002), 26, uses the hypothetical example of wedding rings and John Lennon's guitar to make the same points.

⁷⁰ Tawfeek (2018).

For this subject, see e.g., Haikal (2014); (2011).

⁷² The critique was likely not so much targeting the suggested continuity; it rather signals disrespect towards ancient Egyptian heritage from the side of its British keepers.

2.7 Landscape, Temporality, and Heritage Practices

Even institutionalised efforts aimed at maintaining a present-day appearance—which is looked after by the heritage management branch⁷³—will never entirely succeed in preventing a street from changing. Time and temporality ultimately bring about change one way or another. This is all the more true for an environment lived in by people. The tension between targeted efforts at preserving a certain urban image on the one hand, and the people who live there on the other, reminds me of a section in my first travel guidebook of Egypt, the Lonely Planet.⁷⁴ The point raised in an annotated section about the history and sights of Cairo's Al Azhar area aptly illustrates the illusion of a never-changing lived urban landscape.⁷⁵ The text first notes that the area is "home to a dense 21st-century population still living in what are essentially medieval quarters", and that it "retains a vital human presence that lifts it above being more than a mere open-air museum". It then signals that the Ministry of Culture has taken an interest in this "neglected" area—neglected, undoubtedly, from the point of view of tourism and heritage management, yet certainly *not* neglected from the part of the people who populate the neighbourhood. In the early 2000s, the ministry commenced many conservation projects aimed at restoring the grand buildings in this quarter to their former glory. These actions, according to the guidebook text, immediately received strong criticism. Critics argued that historic buildings were not so much conserved but rebuilt, and the plan to relocate inhabitants of this neighbourhood "sounds suspiciously like an attempt to turn a living neighbourhood into a theme park". Such measures essentially led to removing the people and activities that gave (and, fortunately, still give) the area its character. The bottom line is that continuous transformations are an inherent aspect of any landscape lived-in by people. Removing the people equals depriving the landscape of its character.

What the measures aimed at restoring the Al Azhar area of Cairo actually accomplish, is emulating the image of what is collectively thought of as its former glory. The area is restored not to a random previous state; it is transformed to match a certain canonical image. In other words, there is a discrepancy between the landscape taken as "that part of the outside world that one can

⁷³ The definition of cultural heritage practised by UNESCO considers it as "both a product and a process, which provides societies with a wealth of resources that are *inherited* from the past, *created* in the present and *bestowed* for the benefit of future generations" (emphasis NS). Alonso/Medici (2014), 130.

⁷⁴ Humphrey et al. (2004), 88.

⁷⁵ See also Meskell (2012) on this subject.

perceive from a particular view," and landscape as "its representation in a work of art". Jan Kolen and Johannes Renes suggest that the ambiguity of the word 'landscape'

mobilised a continuous exchange between this outside world and representational world, with landscape painting becoming a measure for the design of 'real' landscapes, gardens and estates, and the 'picturesque' qualities of these landscapes being pictured, re-valued, reproduced and transformed in art, for example painting and photography.⁷⁶

As an effect of the continuous exchange between the outside world and the representational world, the representations (whether it be in paintings, photographs, film, literature, etc.) could eventually, through time, build up to form a canonical image. By means of 'artistic icons' (for example famous paintings featuring a certain (urban) landscape), people get accustomed to what certain parts of that particular landscape look like. Over time, this can lead to a schism between a landscape's current image and what it should look like. It can motivate authorities to preserve and restore the actual outside world in particular ways in order to keep it (or bring it back) in harmony with the representational world. This complex dialogue between the lived-in landscape and its canonical image can be observed 'in action' in the example of Cairo's Al Azhar area. Various views of the neighbourhood were introduced to a Western audience through the paintings of romantic artists such as David Roberts (1796–1864). Their cityscape paintings contributed over many years to the creation of a canonical image. The modern-day efforts aimed at restoring the neighbourhood—or rather transforming it to match the canonical image—are meant to meet the expectations of tourists, it seems. Traveling to Egypt, (Western) tourists expect to see and experience precisely the scenes that they have gotten so accustomed to through the works of art made by their compatriots, now on display in their national museums. Their image may clash with the reality observed in an area that houses a sizable modern population living among all that which was made before. The inhabitants are confronted with the infrastructure and architecture designed (by Samuels's influential individuals) for a population that lived in a different time with different needs. The adaptation of the urban fabric (by De Certeau's "Wandersmänner") to meet present-day needs is seen by some (e.g., policy makers, heritage managers, Western tourists) as messing with cultural heritage.

⁷⁶ Kolen/Renes (2015), 29.

Today, the tourist visiting the Al Azhar neighbourhood will certainly not be disappointed, as the Al Ghouriyya area behind the mosque-madrassa and mausoleum of al-Ghouri neatly matches the scene painted by Roberts in 1838 (Fig. 15). Luckily, though, the area is as lively as it was depicted in the early 19th century, although my photograph taken at night time does not quite capture the liveliness.

Choices made in preserving certain heritage sites or transforming them to match the looks of a former temporality are by no means undisputed. An example from Leiden pertains to the plans of the municipality, a few years ago, to restore a certain wooden bridge to its original colours. The precise colours used were retrieved following intensive archive research.⁷⁷ The municipality's plan was met with resistance from local residents, who were of the opinion that the 'old' colours looked out of place in the current setting.⁷⁸ A not all too insignificant detail in the whole discussion is, that the wooden bridge was not the original 17th century structure, but one built only in 1983, serving as a replica of the old bridge, removed in 1817. In this case, the striving for authenticity touches on giddy nonsense as the bridge in its present state 'dates' to the 1980s and the surrounding urban landscape has changed almost beyond recognition since the bridge was included the cityscape drawing of c. 1669 that served as a model for the reconstructed bridge.

The examples cited above lay bare the tensions between the concerns of heritage management and the users of the landscape, foremost of which are the inhabitants. In practice, heritage management often aims at preserving a canonical image of a building or landscape, which in turn could be based on (an) interpretation(s) of the/a real landscape(s). Preserving such canonical images may go hand in hand with economic interests. From a biographical perspective on landscape, Roymans et al. argue that "heritage is never an objective historical given, but is closely tied up with the social construction of values and identities in contemporary society".⁷⁹ With successive 'heirs' to heritage, continuously different interests are employed and values and meanings attached to heritage.⁸⁰

Blog post by André van Noort and Monique Roscher, "#vvDw: kleuren van de Rembrandtbrug", published on 18.04.2017, https://www.erfgoedleiden.nl/nieuws/vondst-van -de-week/871-kleuren-van-de-rembrandtbrug, last accessed on 12.04.2021.

⁷⁸ News item by Chris de Waard, "Omwonenden op de barricade voor behoud witte Rembrandtbrug", https://sleutelstad.nl/2017/11/17/omwonenden-op-barricade-behoud-witte-r embrandtbrug/, last accessed on 12.04.2021.

⁷⁹ Roymans et al. (2009), 351–352.

⁸⁰ Roymans et al. (2009); Kolen (2005), 225–295; Bender (1993).



FIGURE 15A Lithograph of a watercolour by David Roberts, titled "Bazaar of the Silk-Mercers, Cairo" AFTER HAGHE, L., ROBERTS, D. (1846–1849), *BAZAAR OF THE SILK MERCERS*, RETRIEVED FROM THE LIBRARY OF CONGRESS, WWW.LOC .GOV/ITEM/2002718712/

FIGURE 15B The Al Ghouriyya area behind the mosque-madrassa and mausoleum of al-Ghouri, Cairo, 2006 PHOTOGRAPH BY THE AUTHOR, 2006

One problem central to heritage practices cited in the examples above, concerns the choice of highlighting or prioritising one temporal layer of a landscape (or rather its canonical image) over the plethora of previous layers. This brings us back to the Saqqara archaeological site. A few years ago, the cemetery with New Kingdom tombs south of the Unas causeway was opened to visitors. The Leiden archaeological expedition marked the occasion by installing an information panel (Fig. 16) signalling the cemetery that is hidden from view to the unknowing visitor. The panel refers to the area as the 'The New Kingdom Cemetery of Saqqara', not an altogether correct description of the place, however. While indeed the big tombs date to this period, it was also used as a cemetery long before the New Kingdom, and long after. Thus, the name for the cemetery highlights only one 'temporal layer', whereas the site was very much



FIGURE 16 Information panel signalling "The New Kingdom Cemetery of Saqqara" PHOTOGRAPH BY THE AUTHOR

multitemporal. The information panel is somewhat symptomatic of the heritage management strategy employed at the site, because while the area under excavation was in continuous use as a burial ground from the earliest dynasties until the Late Antique, and assorted human activities can be traced until the present day, exclusively the New Kingdom tombs received proper treatment aimed at their preservation, and form the main subject of academic publications. In this case, the good intentions of heritage management resulted in the creation of a landscape that is much less temporally heterogeneous than it once used to be.

2.8 Landscape and Social Norms

In Section 2.4, we learned that the spatial configuration of streets and buildings, along with other material and immaterial features in the urban environment, influence(d) the choices people could potentially make when navigating from location A to B. We will briefly focus on the immaterial aspects, that include social norms, or expected behaviour when approaching or entering certain spaces. For example, people generally behave differently in a church than they do in a pub. And they behave differently in a football stadium than at a cemetery site. Why is that? One could argue that there is no practical reason why one should not behave the same in both settings. Generally, it is not exclusively the materiality of space that regulates people's behaviour; what is important is the social situatedness of space. Space and place are more than just the spatial configuration of material facts. It also has an emphatically social, emotional aspect, which is socio-temporally grounded and could shift meaning over time.⁸¹

To further illustrate the complexities associated with expected behaviour in cemeteries, let us move to the city of Copenhagen. An ethnographic study conducted in 2014 focused on how space was experienced by 'users' and 'nonusers' in two of the city's modern cemeteries, Bispebjerg kirkegård and Vestre kirkegård.⁸² Due to a general tendency in the population towards cremation rather than inhumation, the city council was faced with the question of what to do with the increasingly available free space in cemeteries no longer used for gravesites. Researchers were consulted to draw up a development plan for the city's cemeteries, and identify what new ways of using this urban space were seen as socially acceptable, relevant, and meaningful by its citizens. The researchers adopted a user-centred approach and interviewed people who regularly used (that is, visited) the cemetery and people who never used the cemetery even though they lived nearby. The non-users indicated that they did not use the cemetery for leisure (walks) because they felt they would intrude, or were unsure about how to behave inside a cemetery. One area of the cemetery closest to the house of one of the interviewed non-users was marked as particularly uninviting, even though it was a fairly open space with very few graves—precisely the sort of conditions which the city council had earmarked as having a high potential for different types of recreational use. The city council reasoned that space not used for burial equals opportunities for different uses. This dichotomy between expectation and reality led the researchers to conclude that

by directing an anthropological lens at the cemetery, and taking our cue from how users think and feel, we offer a perspective fundamentally different from that of the urban planner, the architect, or the landscaper. (...) ethnography on the ground challenged the more top-down approach

⁸¹ For example, one of Amsterdam's most popular concert halls, Paradiso, popularly referred to as 'pop-temple', is housed in a former church communion building. In this church, people do behave like they do in pubs.

⁸² Nielsen/Groes (2014).

of urban planners. In urban planning the focus is on making structures accessible (...) rather than exploring the emotional barriers and motivations that affect people's choice (...)⁸³

In this conclusion resonates the continuous dialectic movement in which spatial imagination on the one hand and spatial acting on the other are engaged or, to link the example to the authors quoted in the present chapter, Samuels versus De Certeau in action. At this point we may also reference Christopher Tilley, the 'patriarch' of landscape phenomenology in archaeology, who adds that

[w]hat space is depends on who is experiencing it and how. Spatial experience is not innocent and neutral, but invested with power relating to age, gender, social position and relationships with others. Because space is differentially understood and experienced it forms a contradictory and conflict-ridden medium through which individuals act and are acted upon. The experience of space is always shot through with temporalities, as spaces are always created, reproduced and transformed in relation to previously constructed spaces provided and established from the past. Spaces are intimately related to the formation of biographies and social relationships.⁸⁴

Traditional narratives of ancient Egypt, including those dealing with necropolis sites, often take an approach akin to that of Samuels, the top-down approach practiced by the urban planner.⁸⁵ Kings and high officials are usually identified as the key players, or the 'authors' of the landscape ("king X built the temple of god Y"). Such views run the risk of ignoring the actual use and users of a site, and due to the predominant focus on the early life stage(s) of individual monuments (such as tombs), we also ignore the diachronic perspective. With movement through time comes changes in use, experience, and perception of landscape. Use and reuse are sometimes referred to as belonging to the 'afterlife' of buildings, as if the life of a building ends when its original design is transformed by actively using it. As I hope to demonstrate in this book, influential individuals certainly had their share in shaping the cultural geography of Saqqara at Memphis. But that is not the whole story. By taking a biographical

⁸³ Nielsen/Groes (2014), 111.

⁸⁴ Tilley (1994), 11.

⁸⁵ Also Staring (2019).

approach, the active role of the 'ordinary practitioners' in shaping the cultural geography is highlighted, setting the living users in focus. This creates a fuller understanding of the dynamics that were at play in a lived necropolis. By focusing on the necropolis from the perspective of landscape biography, the life histories of all tomb structures and other buildings continuously influence and succeed each other.

The Memphite Necropolis at Saqqara in the New Kingdom

3.1 Topography of the North Saqqara Plateau and Its Eastern Escarpment

Saqqara occupies the central part of the larger Memphite necropolis, spreading over c. 6.2km bordered by Abusir in the north and by Dahshur in the south (Fig. 1).¹The Saqqara archaeological site can be subdivided into the North Saqqara and South Saqqara plateaus. The present study is occupied exclusively with the North Saqqara plateau.

The plateau is bound to the north and south by natural features: a series of *wadi's*—former seasonal water courses—and a number of smaller plateaus and hills. Greater Saqqara covers the slope of the *gebel* and elevated desert plateau less than 3km west of Memphis. The ruin hills marking the location of the core of the former capital city—the area including, but not limited to, the remains of the major temple structures, kings' residences, and harbour area—are today located on the west bank of the Nile.² Ancient Memphis perhaps should not be conceptualised as a single city, but rather as a dispersed urban conglomerate extending along the Memphite necropolises between the eastern branch of the Nile and the desert ridge in the west.³ The contemporary and archaeologically well-known city of Akhetaten (Tell el-Amarna) offers material for comparison. The built urban area extends, north to south, over an area of c. 7km (built over the course of no more than twelve years), and two clusters of private tombs are located on its northern and southern extent, in the cliff sides of the hills east of the city.⁴ The North and South group of

¹ The 'borders' between the sites were much more fuzzy in the study period.

² Gräzer Ohara (2020) offers a succinct overview of the archaeological site and its standing monuments, along with references to more detailed studies. The nine volumes of the Survey of Memphis (1985–2016) also provide a thorough introduction to the complex archaeology of Memphis. Pasquali (2011) offers a detailed overview of the Memphite cultic landscape through the New Kingdom. For a reconstruction of Ramesside Memphis, largely based on textual sources, see Kitchen (1991).

³ For a characterisation of this situation in the Old Kingdom (which likely continued, in one way or another, through the New Kingdom), see: Love (2003), 76–79 (with further references).

⁴ Stevens (2016), fig. 1.

tombs may have been linked to the southern and northern suburbs of the city, where the tombs' owners once resided. A similar situation may have existed at Memphis–Saqqara. In this way, the known situation at Akhetaten may help explain why the main clusters of tombs on the North Saqqara plateau were located where they are, perhaps partially linked to specific (sub-)urban areas (see Section 3.4). As is discussed further below, Memphis was initially founded on an island in between two branches of the Nile. This situation impacted how the landscape was experienced and navigated in the New Kingdom, even though at that time the western branch had lost most of its water supply. The formalised Bahr el-Libeini canal today represents the last remainder of that western branch.

Today, the North Saqqara plateau rises to c. 40–45m above the floodplain. The eastern escarpment is for the most part covered by wind-blown desert sand⁵ and the spoil heaps of early-modern excavators.⁶ Only in selected areas along the scarp of the plateau the steep cliffs of limestone can still be observed rising up from the floodplain. These are especially well pronounced at the site of the Bubasteion (Fig. 17). There being such a prominent landmark led to the suggestion that these white limestone cliffs lent the Early Dynastic (c. 2900-2545 BCE) town its name: *Inb.w-hd*, 'White Walls'.⁷ The Early Dynastic settlement was indeed located north of the present-day ruin hills of Memphis, upon the narrow stretch of land between the escarpment and the (former) western branch of the Nile. The bright limestone cliffs must have been well-visible to the residents of the early settlement. Further north, roughly opposite the modernday village of Abusir, the cliffs were partially freed of sand as a result of the October 1992 earthquake.⁸ The presence of the steep scarp at this location may suggest that the whole eastern escarpment between Abusir and Saqqara shared the same morphology. The limestone cliffs can indeed be observed along various lengths of the eastern escarpment south of the Bubasteion, to a point

⁵ The surface of the North Saqqara plateau can be characterised as limestone outcrops with a thin layer of aeolian sand.

⁶ In the course of the large-scale excavations of the Djoser complex, the Unas causeway, and the Jeremias monastery, huge amounts of sand were moved across the North Saqqara plateau, and these activities changed the face of the landscape considerably.

⁷ E.g., Jeffreys (1999), 15 (as quoted by Love 2006, 212), makes the suggestion based on a later description of Ibn Sa'id, a medieval Islamic traveler, who referred to nearby Fustat—situated close to the escarpment of Muqattam—as a "white city". Jeffreys's suggestion, further developed by Love, has also been welcomed with skepticism, see e.g., Verner (2012) 103–104, who supports the more widespread idea that the white walls in the toponym refer to the Memphite palace of the king.

⁸ Willeitner (1993), 258.



FIGURE 17 The western side of the southern cliff of the Bubasteion PHOTOGRAPH BY THE AUTHOR, 2019

as far south as the north face of the shallow *wadi* near the valley temple of Unas, which the last king of the 5th Dynasty used to lay down the causeway connecting the valley temple to the pyramid nearly 666 m west on the plateau (Fig. 18).

The North Saqqara plateau stands out on the flanks of the Western Desert, bounded to the west by *wadi's*, while the (previously) seasonally inundated Nile Valley demarcates it on the east side. The North Saqqara plateau is further bound to the north by the prominent Wadi of Abusir and to the south by the Wadi Merire. The modern villages of Abusir and Saqqara that lent their names to the archaeological sites were established near the mouths of the two prominent *wadi's*, founded upon natural elevations in the landscape. As elsewhere in the Nile Valley, settlements developed upon natural mounds in the floodplain (either old rover levees or *wadi* fans) that remained dry during the annual inundation. Such was also the situation at Saqqara, where the modern village developed upon the built remains of an earlier settlement.⁹ Geo-archaeological

⁹ On his map of the Memphite necropolis, Perring (1839) indicates here "ancient mounds and substructions". The village of Abusir (Abooseer e' Sidr) is marked on his map as "ancient mound supposed site of Busirish". Georg Erbkam, the surveyor of the Prussian expedition to Egypt led by Carl Richard Lepsius, on 19 May 1843 similarly notes in his diary that the modern



FIGURE 18 The eastern escarpment of the North Saqqara plateau PHOTOGRAPH BY THE AUTHOR, 2019

research on the ancient *tell* at Saqqara, carried out a little more than 20 years ago today, suggests that an ancient watercourse flowed along the mound's east side. Whether this means that the village was founded on the west bank levee of this channel or that it was situated on a high area of the desert edge, remains to be studied, however.¹⁰

The Wadi of Abusir opens into the Lake of Abusir in the north.¹¹ This lake could possibly be identified as the (semi-)permanent Lake of Pharaoh, known from post-New Kingdom sources.¹² In more recent times, a series of seasonal

village of Saqqara must have been built on an ruin mound: https://www.deutschestextarch iv.de/book/view/erbkam_tagebucho1_1842?p=213, last accessed on 18.11.2020. More recent archaeological research on Tell Saqqara has been very limited, consisting of a field survey and auger core programme carried out in the late 1990s. This research focused on the valley edge and floor of the floodplain at South Saqqara, between the pyramids of Pepi I and the Mastabat Faraun of Shepseskaf further south: Casey (1999), 24–25.

¹⁰ Casey (1999), 24–25.

¹¹ A recent study of the Lake of Abusir that should be mentioned here, is Earl (2010), cited in Bunbury (2019), 60, with fig. 4.2. I have not been able to consult this thesis myself. For a more recent assessment, see Toonen et al. (2020).

¹² Nicholson (2016), 20. Geo-archaeological work (borings) by Earl suggests that in the later periods of pharaonic history it was a semi-permanent lake, suitable for breeding the ibises



FIGURE 19 Aerial photograph of the former seasonal lakes to the east of the Old Kingdom pyramids at Abusir THE UCL INSTITUTE OF ARCHAEOLOGY, AERIAL PHOTOGRAPHIC ARCHIVE FOR ARCHAEOLOGY IN THE MIDDLE EAST (AP 1329), TAKEN BY THE ROYAL AIR FORCE, 1927

lakes formed in this area, as can be clearly distinguished on old (aerial) photographs (Fig. 19). The Abusir lake was fed not by a canal connecting it to a surface water source such as (a branch of) the Nile, but by groundwater that collected in the bedrock during the Nile flood.¹³ In the inundation season, the flood contributed to a rise of groundwater, and its penetration on the surface created a shallow lake—or rather series of such lakes, because these existed not only at the mouth of the Wadi Abusir, but also in at least two other locations along the eastern escarpment. The first was east of the royal pyramid complexes of Sahure (c. 2428–2416 BCE) and Nyuserre (c. 2402–2374 BCE) at Abusir, and the second at the site of the valley temple of Unas (c. 2321–2306 BCE) in the

that were mummified and deposited in nearby galleries of the sacred ibis in large quantities: Earl (2010), 86 (cited by Nicholson 2016, 20).

¹³ Bárta (2013), 79.



FIGURE 20 Aerial photograph of the pyramid of Netjerikhet/Djoser, 1924 After firth, c.m., quibell, j.e. (1935), *the step pyramid*, excavations At saqqara, cairo: 1fao, 11, pl. 6 [top], reproduced with kind per-Mission

south.¹⁴ The latter seasonal lake can be observed in an aerial photograph of the pyramid of Djoser taken in 1924 (Fig. 20).¹⁵ In the Old Kingdom the lakes were bound to the east by a river levee. The natural lakes gradually transformed into marsh areas,¹⁶ and seasonal lakes were created annually by the inundation of

¹⁴ Giddy (1994), 195; Jeffreys/Tavares, (1994), 156, 159.

¹⁵ More seasonal lakes existed in the Memphite floodplain further to the south. Casey (1999) concluded from the analysis of cores taken in low-lying areas adjacent to the causeways and valley temples of Pepi I, Djedkare-Isesi, and Pepi II that perennial standing water in these areas is unlikely, and that the theory of lakes associated with these pyramid valley temples appears to be untenable. The evidence from the lakes further north along the eastern escarpment support this view, and rather points to a seasonal character of the lakes.

¹⁶ It has been suggested that the ecosystem facilitated the breeding of the millions of ibises that were deposited in the underground galleries for the sacred ibis in the later periods of pharaonic history: Nicholson et al. (2013).



FIGURE 21 Palm groves at the edge of the floodplain close to the foot of the escarpment of the North Saqqara plateau SCAN OF A PHOTOGRAPH (EDITION PHOTOGLOB 5210) HELD IN THE ARCHIVE OF THE ROYAL MUSEUMS OF ART AND HISTORY, BRUSSELS © KMKG-MRAH, EGI.04372

the Nile. While the lakes are today no longer there, their former presence can be reconstructed by reviewing the modern-day palm groves scattered along the eastern escarpment of the plateau, because this palm thrives in $6 \,\mathrm{m}$ or more of damp soil (Fig. 21).¹⁷

The floodplain on the eastern side of the Nile is markedly narrower than it is on the west side. To the east of the floodplain are situated the Tura-Massara limestone quarries that supplied stone for the many building projects at Memphis and its necropolises.¹⁸

¹⁷ As noted by Bunbury (2019), 60. In the selected areas along the eastern escarpment, the damp subsoil results from the ancient lake beds and the abandoned western Nile channel. The river's westernmost migration is today marked by the Bahr el-Libeini or Mariyutiya canal.

¹⁸ Harrell (2016).

3.2 The North Saqqara Wadi's: A Network of Desert Roads

The Abusir Wadi extended southward to the site today occupied by the remains of the unfinished step pyramid of the 3rd Dynasty King Horus Sekhemkhet (2565–2559 BCE). Just west of the pyramid (which stands on the western edge of the North Saqqara plateau), the *wadi's* southern limit is marked by an outcropping ridge of gravelly limestone.¹⁹ This ridge runs through the southernmost section of the so-called Gisr el-Mudir²⁰ and towards the escarpment of the North Saqqara plateau near the site of the pyramid of Sekhemkhet.²¹ A gap in this ridge,²² approximately halfway along its length between the escarpment and the south-east corner of the Gisr el-Mudir, opens into a more modest *wadi* running north-south and connecting to the Wadi Merire which discharges towards the inundation in the east (Fig. 22).

In the area located between the southern edge of the North Saqqara plateau and the Wadi Merire lie a series of smaller hills, today referred to as Tabbet el-Guesh.²³ The area is divided approximately in half by the north-south running Wadi Gamal, which in the north connects to the east-west Wadi Sekhemkhet and in the south joins the Wadi Merire. The pyramid of Pepi I is situated on the northern edge of a small plateau bound to the north by the Wadi Merire and to the south by the broad Wadi Taflah. South of the Wadi Taflah extends the South Saqqara plateau.

¹⁹ This is one of the upper fossil-rich beds of the Giran el-Ful member of the Maadi Formation: Reader (2004), 63–68.

²⁰ An Early Dynastic rectangular structure, the purpose and date of which remain debated (a funerary enclosure comparable to the structures known from Abydos in the south of Egypt?) See e.g., Čwiek (2021); Dodson (2016), 8–10.

²¹ Reader (2017), 2 and fig. 2.

Reader (2017), 2, 7, questions the natural character of this part of the *wadi*, opening up the possibility that it might represent a man-made feature. Note that the feature is also well pronounced in the map produced by the Prussian expedition led by Lepsius: LD I., pl. 33.

²³ The four features are: hill Tb NE, koms Tb SE and Tb SW, and plateau. The name Tabbet el-Guesh ('hill of the army') derives from hill Tb NE, where the Egyptian army set up an observation and defence post in the 1960s (abandoned in the 1980s). The western hills have been the focus of archaeological investigations since 2000, which uncovered part of a cemetery dated to the Old Kingdom and First Intermediate Period. See: Dobrev (2017); Dobrev et al. (2016); Dobrev (2006).

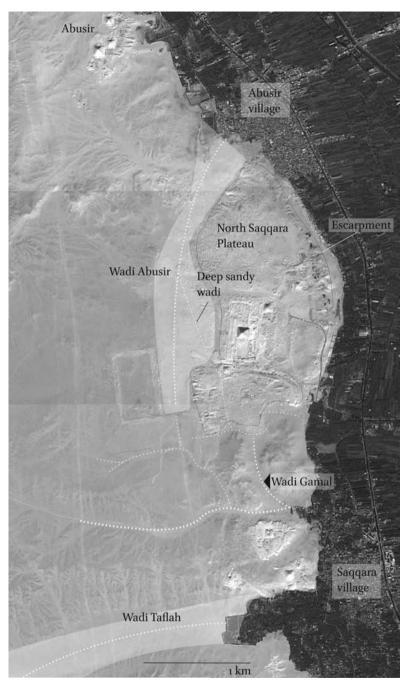


FIGURE 22 The North Saqqara plateau and its network of *wadi's* SATELLITE IMAGES BY GOOGLE EARTH (FEBRUARY 2007), ADAPTED BY THE AUTHOR

3.3 The River Nile and Its Changing Floodplain

Any study of the urban context of the Memphite necropolises requires an assessment of its riverine landscape through time. Memphis and the North Saqqara plateau may be fixed on the map (meaning that their physical locations have not changed over the last three millennia), yet the wider landscape (and the floodplain in particular) has changed markedly. Thus, in order to understand how people moved through the landscape, and explain the spatial patterning of tomb clusters on the plateau, it is necessary to consider how the landscape changed and what it may have looked like in the New Kingdom. Recent studies of landscape evolution allow us to redraw the maps of the Memphite region for subsequent periods. At least six geomorphological processes played, in complex interplay, roles in the shaping of the floodplain in the 'capital zone'.²⁴ These include sea-level fluctuations, migration of the delta head, lateral migration of the river (i.e. migrating over the width of the floodplain), vertical aggradation (and degradation) of the floodplain (i.e. the build-up and eroding of sediments), incursions of desert and wadi sand into the Nile Valley, and aeolian sand flux into the valley and the river.²⁵

The following presents a summary of the changes in the Memphite floodplain, and sketches the reconstructed situation in the New Kingdom.²⁶ In the Protodynastic and Early Dynastic period, two branches of the Nile ran through the Memphite floodplain, a main channel and a lateral distributary channel. The first was situated on the eastern side of the Nile Valley²⁷ and the latter ran close to the western plateau. Early Dynastic Memphis (*Inb.w-ḥd*) was founded not on the east end of the floodplain, near the main Nile channel, but on the western end, probably on a levee, on the narrow stretch of land between the

²⁴ Lehner (2006). The Memphite area corresponds to the northern end of the so-called 'capital zone', the narrow end of Nile Valley stretching from the Fayum entrance, near Maidum in the south, to the present-day apex of the Nile Delta, c. 80km to the north near Giza. In this area were located the 'capitals' of various periods of Egyptian history, including Middle Kingdom Itjtawy in the south and Memphis in the north.

²⁵ Bunbury et al. (2017), 73; Bunbury/Jeffreys (2011), 66. The latest reconstructions of the Memphite floodplain through time are the result of a combined effort of geo-archaeology (borehole recordings), remote sensing (satellite imagery) and the study of historic topography (topographic maps). Of particular interest are the publications of the Survey of Memphis and the Giza Plateau Mapping Project: all cited and reviewed in Lehner (2006).

²⁶ For a concise outline of the shifting of the Nile channels through the pharaonic period, see Hassan et al. (2017), 67–68.

²⁷ As such, the eastern, main channel of the Nile connected various important early sites (both settlements and cemeteries), including Tura and Helwan and, further to the north, Maadi and Heliopolis.

western branch and the eastern escarpment of the desert plateau.²⁸ This location is not far from the mouth of the Wadi Abusir, the main 'access road' to the elevated desert plateau where the contemporary royal tombs and those of the high elite were situated. The latter were in fact built on the edge of the plateau, so that they were visible from the town in the valley below.

Through the Old Kingdom, the western branch of the Nile gradually shifted eastward, while the eastern branch moved in the opposite direction. In the time of Djoser, which witnessed major building activities on the western plateau, the western branch had migrated eastward close to the modern Shubrament canal. The lateral channel of the Nile migrated faster than the main channel because it was situated in an area of the floodplain that is at a relatively higher elevation, and the western channel would have dried out mid-winter when water flow in the Nile was low.²⁹ The western channel shifted c. 1640m eastward during the 500 years of the Old Kingdom, to a position immediately west of Kom el-Fakhry (one of the ruin mounds of ancient Memphis), a position today marked by the Mariyutiya canal, which in the 20th century replaced the Bahr el-Libeini canal that had formalised the remains of the western branch of the Nile.³⁰ The main Nile channel previously running on the east side of the floodplain migrated westward. The two movements thus created a relatively narrow strip of land towards the centre of the floodplain, the Memphis Island, which was almost entirely enclosed by the two branches of the Nile. Fekri Hassan suggests that the northern part of the Memphis Island was already settled in the time of Djoser, which would place the king's residence immediately opposite his pyramid complex.³¹ The decision to move the residence and centre of occupation from its previous position southward has been explained as a reaction to the shifting of the western Nile branch in combination with high floods. Cores taken on the northern side on the Memphis ruin field identified Old Kingdom pottery, indeed pointing to activity at that time. The Old Kingdom town perhaps included an early forerunner of the later temple of Ptah located at Kom el-Fakhry. According to Hassan, Pepi I established his pyramid town, known as *niw.t Mn-nfr Ppy/Mr.y-R^c*, on the western part of Memphis Island, close to the western branch of the Nile. Of all the pyramids situated on the eastern edge

²⁸ The site is today occupied by the dig-houses of the Egyptian antiquities organisation and the expanding village to the east. See e.g., Jeffreys (2012).

²⁹ Described in Hassan (2010).

³⁰ The main road to and from Cairo runs along the eastern and western side of the Mariyutiya canal.

³¹ Hassan et al. (2017), 68. Note, however, that there is no tangible archaeological evidence to support this view at present.

of the Saggara plateau, Pepi I's is indeed located closest to the projected Memphis Island. The pyramid town later lent its name to the royal residence, Mn-nfr. While Hassan situates both pyramid town and residence on the island, others, such as David Jeffreys and Jaromir Málek, argue that Pepi I's pyramid town was located in the valley immediately east of his pyramid, and that the site only later joined with the temple area at Kom el-Fakhry.³² The presence of the western branch of the Nile would seem to render the latter interpretation impossible. The two sites simply cannot have joined physically, although they could have been at immediate opposite sides of the western Nile branch. Jeffreys suggests that the joining may have happened after the Old Kingdom, which witnessed a period of drought with very low Nile floods and encroachment of aeolian sand from the western desert.³³ He mentions the Wadi Taflah as the source of the sand. The effects of the spreading of sand from the desert were drastic.³⁴ The Survey of Memphis cores show that the Old Kingdom settlement was covered by at least 3m of sand, and the western channel became silted. In combination with tectonic tilting of the floodplain, which diverted water to the eastern branch of the Nile, the western branch of the Nile would decrease to become a very shallow body of water that could probably even be forded in spring.³⁵

The westward migration of the eastern or main branch of the Nile continued in the Middle Kingdom, and in the New Kingdom resulted in the situation drawn in figure 23.³⁶ The Memphis Island was tightly enclosed by the two branches of the Nile. Indeed, during the annual inundation, Memphis would have very clearly stood out in the landscape as an island, reminiscent of the situation created annually before the construction of the Aswan High Dam (Fig. 24). In the New Kingdom, the difference in the elevation of the settlement (Memphis) and the surrounding floodplain was only about 2 m, which would have potentially led high floods to submerge parts of the settlement.³⁷ The aver-

34 Bunbury/Jeffreys 2011, 69, connect these events to the desertification of the Sahara.

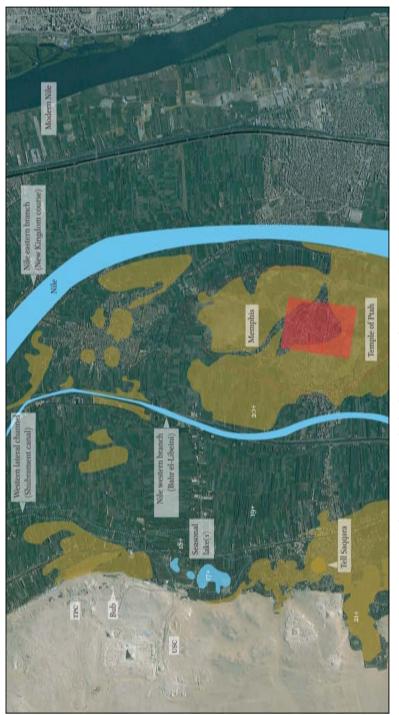
³² Jeffreys (2012), 228; Málek (1997), 95.

³³ A situation not only known from historic sources, but also confirmed by analysis of cores taken in the Memphite floodplain.

³⁵ Bunbury/Jeffreys (2011), 71–73.

³⁶ Figure 23 is largely based on the observations presented in Lehner (2006), pl. 5, which takes its elevations from the 1977 Ministère de l'Habitat et de la Reconstruction (MHR) maps (scale 1:5,000), and reconstructions of the ancient courses of the Nile presented in Hassan et al. (2017). It must be stressed that the present study has taken no new geological measurements; the image merely serves to illustrate approximately the environment of Saqqara in the New Kingdom, based on the results of recent research. Additional future geo-archaeological research is highly desirable, however.

³⁷ High floods were also a threat to the city in the Ptolemaic period. For example a papyrus from that period deals with flood-dyke reparations: Thompson (1988).



Tentative reconstruction of the Saqqara–Memphis landscape during the New Kingdom. SATELLITE IMAGE BY GOOGLE EARTH, ADAPTED BY THE AUTHOR FIGURE 23



FIGURE 24 Aerial photograph of the North Saqqara plateau during the annual inundation of the Nile THE UCL INSTITUTE OF ARCHAEOLOGY, AERIAL PHOTOGRAPHIC ARCHIVE FOR ARCHAEOLOGY IN THE MIDDLE EAST (AP 1342), TAKEN BY THE ROYAL AIR FORCE, DATE UNKNOWN

age water depth over the valley floor for the flood peak would have been around 1.5 m.³⁸ From the early Ramesside period onwards, the eastern branch of the Nile migrated eastward again, which allowed the town to expand in that direction also.

3.4 A Scattered Cemetery?

To date, four areas with clusters of tombs dating to the New Kingdom have been identified at the North Saqqara plateau (Fig. 25). These are, from north to south:

- 1. the eastern escarpment above the modern-day village of Abusir;
- 2. the area north and east of the pyramid of 6th Dynasty King Teti (Teti Pyramid Cemetery);

³⁸ Lehner (2006), 98.

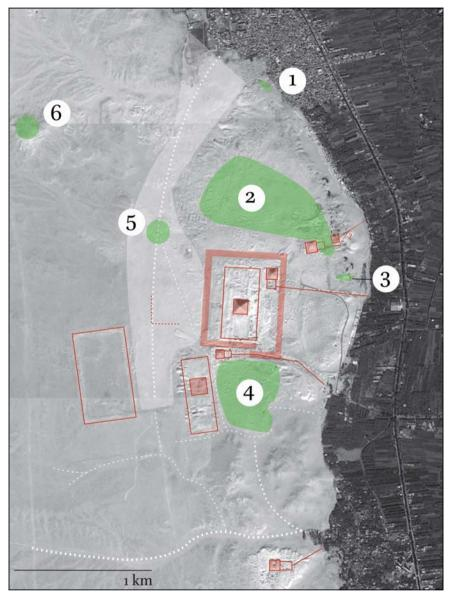


FIGURE 25 The North Saqqara plateau with its main clusters of New Kingdom activity COMPOSITE GOOGLE EARTH SATELLITE IMAGE (FEBRUARI 2007), ADAPTED BY THE AUTHOR

3. the Cliff (dhn.t) of Ankhtawy,³⁹ also known as the southern cliff of the Abwab el-Qotat ('tombs of the cats'), the site of the later Bubasteion;⁴⁰

4. the area south of the Unas causeway ('Unas South Cemetery').

This patterning gives the site the character of a scattered cemetery,⁴¹ although this image might be the result of chance discovery rather than reflecting the situation in the past. Each cemetery produced distinctive tomb architecture, which was to some degree influenced by specific local geological conditions, such as for example the (in)availability of a steep cliffside suitable for making rock-cut tombs. The choices underlying the formation of tomb clusters in exactly the four identified locations were likely prompted by a variety of phenomenological considerations.⁴² These included (but were not limited to) visibility, accessibility, interrelation, etc.⁴³

- De Meulenaere (1960). The designation *dhn.t 'nh-t3.wy* is found in the so-called "tomb with 39 cow": PM III/2, 592. It is a now-lost rock-cut tomb, described by W.M. Flinders Petrie (Sayce MSS 22a: notes made by Petrie in 1880–1882, among the papers of the Reverend Archibald Henry Sayce, kept at the Griffith Institute, Oxford, see PM III, xxxiii) and indicated on the plan of the necropolis in the Baedeker guide of Egypt, 1897 (pl. after p. 126), close to the Valley Temple of Unas (similarly indicated in the map of the North Saqqara plateau by Dodson 2016, fig. 1.1). Petrie dates the tomb to the Late Period, while Málek (1981), 158 n. 17, proposes a Ramesside date, probably because of the name, Ramose (Zivie 2015 argues unconvincingly that this individual should be identified as King Ramesses I). Petrie notes "a huge Apis being sculptured standing out from the wall at right angles, beside the tomb well". The description would suggest a representation of the goddess Hathor rather than the bovine Apis. In the Memphite necropolis, Hathor was also known the Lady of the Sycamore, Mistress of the Western necropolis, and Lady of the Valley, She who resides in the West, Lady of the Two Lands in the Sacred Land (i.e. necropolis): Staring (2015b), 245-246. The Ramesside tomb of Netjerwymes (359/Bub) contains the half-sculpted representation of a Hathor cow emerging from the living rock, which comes close to Petrie's description. It opens up the possibility that the "tomb with cow" is actually the tomb of Netjerwymes, and that the positioning on the plan published in the Baedeker guide is incorrect. This suggestion is further corroborated by the fact that the tomb may have been accessible to visitors as early as the time of Muhammad Ali, as can be seen from the description of Pascal-Xavier Coste (1787-1879), who visited a tomb with the representation of the Hathor cow on 2 April 1820: Zivie (2015); (1998).
- Some demotic papyri from the archives of funerary priests (*choachytes*) working at the site mention a 'temple of the Peak of Ankhtawy': Martin (2009), 49–50; Text 5a, line 11:
 P. Malcolm = P. BM EA 10384, dated to the Ptolemaic period. The peak could possibly be identified with the most elevated area of the plateau near the Bubasteion, reaching an elevation of c. 55 m ASL.
- 41 After Tawfik (2003), 508.
- 42 That is, pertaining to people's sensory experiences of landscape. Cf. Tilley (1994).
- 43 For these considerations in relation to the Saqqara necropolis, see also Sullivan (2020).

The clusters numbered 1-3 are all situated in the same general area of North Saggara plateau, whereas no. 4, the Unas South Cemetery, lies more isolated at the plateau's southern extremity. There are reasons to believe that the former clusters formed part of a single cemetery, and that the latter formed a separate cemetery. The social-demographic make-up of the tomb clusters (to be explored in chapters 4 and 5) and the local geography are suggestive of this. Regarding the latter, the North Saggara plateau has no flat surface, but is rather undulating, containing a series of markedly more elevated areas (Fig. 26). The main clusters of tombs of the New Kingdom, the Unas South Cemetery and the Teti Pyramid Cemetery, developed on the southern and northern such areas of the North Saqqara plateau, respectively. Thus, it appears that during the New Kingdom, tomb building concentrated on these more elevated areas of the plateau. There is no reason to believe the two cemeteries were at one point in the New Kingdom connected. Indeed, in the last 200 years, no remains of tombs of the period have been excavated in the areas in between the two cemeteries.⁴⁴ For these reasons, the southern and northern cluster are treated separately in the following chapters 4 and 5.

3.5 The Necropolis as a Space Inhabited by the Living and the Dead

The necropolis was constructed and experienced as a space inhabited both by the living and the dead. Thus ancient Saqqara was populated by humans (priests carrying out the cult of the dead, workmen and artists making new tombs, people visiting family sepulchres, etc.), spirits of deceased humans called the '3.yw n.w imn.tt 'nh-t3.wy, 'blessed souls of the Western Anchtawy'⁴⁵—and deities.⁴⁶ The deceased humans also included the deified kings

Note that the map of the Saqqara archaeological site produced by Jacques De Morgan (1897) suggests that there were more areas with substantial clusters of New Kingdom tombs, including east of the pyramid complex of Netjerikhet Djoser. This area has, to my knowledge, not been subjected to controlled excavations. The area has been covered by a geophysical survey conducted by a Scottish mission (SGSP). The survey map indicates the presence of subsurface structures. However, these cannot be dated with certainty to the New Kingdom, because the forms of the structures are not comparable to those of the tombs of this period excavated to date.

⁴⁵ So in the graffito of the scribe Hednakhte (19th Dynasty, *temp*. Ramesses 11, year 47): Navrátilová (2015), 108–111, 170–173 (M.2.3.P.19.3).

⁴⁶ This is in line with how the ancient Egyptians conceptualised the created world overall, see: Lucarelli (2010).



FIGURE 26 View of the central part of the North Saqqara plateau from near the Bubasteion, facing south PHOTOGRAPH BY THE AUTHOR, 2019

who were revered in their pyramid temples (Old Kingdom)⁴⁷ and in the temples of Millions of Years (New Kingdom), located nearby at the foot of the escarpment (see Chapter 6).

Foremost among the gods dwelling in the Saqqara plateau were the Memphite city-god Ptah and his living manifestation, the Apis bull, Sokar, Hathor, and Sakhmet. The mid-18th Dynasty naos-shaped stela of Paser [402], an overseer of the royal household (*im.y-r ip.t nsw*), offers an early example⁴⁸ for an offering formula in a private monument displaying the close connection between the Memphite gods and the necropolis:⁴⁹

htp-di-nsw Pth-Skr-Wsir ntr '; nb R-st; w Inpw im.y-wt tp.y dw=f nb t;-dsr hr.y-ib k;.yt imn.tt Hw.t-Hr hr.yt-tp sm.yt wn.t tph.t n.y ;h.w

⁴⁷ For the New Kingdom graffiti in the pyramid complexes of the Old and Middle Kingdom, see e.g., Navrátilová (2015).

^{48 &#}x27;Early' in the sense of an early New Kingdom example.

⁴⁹ Stela Paris, Musée du Louvre C 80: Pierret (1878), 16. The text is inscribed on the right-hand side jamb. The stela entered the collection in 1857 and is of unknown provenance. The title held by the stela owner suggests it derives from the Unas South Cemetery.

An offering which the king gives to Ptah-Sokar-Osiris, great god, lord of Rosetau (and) Anubis,⁵⁰ who is in the *wt* (place of embalming), who is on his mountain, lord of the holy land (i.e. necropolis), who is in the midst of the western hill/high ground (i.e. the desert plateau) (and) Hathor, who is upon the desert/necropolis, opener of the cavern(s)/tomb(s) of the spirits (of deceased humans).

Festival processions staged in honour of the respective deities (especially Sokar) were occasions for the inhabitants of Memphis to walk about the elevated desert plateau (see Chapter 6).

In the New Kingdom, the superstructures of private tombs—varying in size and complexity, ranging from modest chapels to conspicuous templeshaped monuments (see Fig. 14)⁵¹—were conceived as private mortuary temples (adopting the architectural design and layout of the temples built for gods and kings: 'temple-tombs') in which the tomb owners enjoyed the proximity to (a selection of) the (Memphite) deities and where the gods (Re-Horakhty, Osiris, etc.) could be worshipped in perpetuity.⁵² The tombs usually have an east-west main axis, and the preferred orientation of the tombs' superstructures was to the east, facing the rising sun (Re-Horakhty) on the eastern horizon.⁵³ A stela fragment from the tomb of the late 18th Dynasty army general Amenemone (005/USC) designates Re-Horakhty *ntr '3 nb p.t hr.yib smy.t imn.tt*, 'great god, lord of the sky, who is in the midst of the western necropolis', emphasising the close link this god held to the Memphite necropolis.⁵⁴

⁵⁰ On stela Berlin ÄM 7274 of Hormin (047/USC), the early 19th Dynasty overseer of the royal household at Memphis (*im.y-r ip.t nsw n.t Mn-nfr*), Anubis is designated as s; wsir, 'son of Osiris'.

⁵¹ For previous studies dealing with the architectural layout of Saqqara New Kingdom tombs, see e.g., Hays (2011); Raue (1995); Kitchen (1979).

⁵² For the Memphite temple-tombs, see: Van Dijk (1988), 42–45. See also Raue (1995), 258 n. 13.

⁵³ A study conducted by two MA students (Andrea Tenconi and Mattia Zambernardi) in Landscape Architecture and Landscape Heritage at the Politecnico di Milano, School of Architecture and Urban Panning (2021), observed a strong correlation between the orientation of monumental New Kingdom tombs and the sun at dawn, suggesting that the tombs were built in such a manner that they received sunlight straight along their eastwest axis during two days a year (Corinna Rossi, personal communication on 06.03.2021).

⁵⁴ Stela fragment Paris, Musée du Louvre C 143: Pierret (1878), 49.

3.6 A Myriad of Tomb Numbering Systems (and Their Absence)

One of the major difficulties of working with the Saqqara New Kingdom necropolis is that the majority of tombs are 'lost'.⁵⁵ These were excavated in the early 19th century, and due to the shifting desert sands, soon thereafter disappeared from view and memory. The tombs excavated (including those subsequently lost) are usually not numbered, which makes it difficult to keep track of how many New Kingdom tombs we know of. At the same time, multiple numbering systems are in use for a small number of tombs. This practice differs from e.g. Thebes, where the majority of individual tombs have been assigned their unique TT ('Theban Tomb') number. Such a systematic numbering system prevents any possible confusion when referring to a certain tomb. For example, when a publication refers to "the tomb of Ptahmose at Saqqara", there are at least 14 possible candidates. One could of course add one of the principal titles held by the individual in question; however, a unique number would end any possible doubt. In this section I propose to implement an allencompassing numbering system for the Saqqara New Kingdom necropolis. Before introducing the system, let us first review in brief the existing numbering systems, almost all of which are tied to single excavation concession areas.

3.6.1 LS-numbers: C.R. Lepsius 1843

The Prussian expedition led by Lepsius was the first to systematically number the monuments encountered and uncovered. Thus, when working at Saqqara in spring 1843, the pyramids and tombs were assigned their unique LS (Lepsius Saqqara) numbers, 1–31, making no distinction in their date.⁵⁶ The tombs dated to the New Kingdom are LS 8 (Meryre), LS 11 (*NN*), LS 12 (Huy), LS 13 (*NN*), LS 25 (Urkhiya), LS 26 (Iry), LS 27 (Maya), LS 28 (Raia), and LS 29 (Hormin).⁵⁷ Numbers LS 8–13 are situated in the Teti Pyramid Cemetery and LS 25–29 in the Unas South Cemetery.

3.6.2 H-numbers: A. Mariette, 1889

In his monumental work *Les mastabas de l'Ancien Empire*, published posthumously, Auguste Mariette (1821–881) uses different letters to list all the known

⁵⁵ See Martin (1991), 199–205, for a far-from-complete list of the missing tombs.

⁵⁶ LD, Text, I, 139–186.

⁵⁷ LS 30 might possibly be of New Kingdom date also. It is described as a tomb shaft (*Brunnen*) "... wo man den Ring des Dr. Abbott mit dem Vornamen Amenophis' II Aa-chepru-Ra gefunden hat", LD, Text, I, 10 [18], 185. However, the find of a finger ring is not sufficient evidence to date the tomb shaft. The small object may just as well have fallen in.

Memphite Old Kingdom tombs. The letter H lists the tombs Mariette designates as 'caput-mortuum'. The entries also include blocks of New Kingdom date. The entry for H 8 presents the lower part of a rectangular stela inscribed for Iny,⁵⁸ found on 8 February 1861 south of the *grande Pyramide*, i.e. the pyramid of Djoser.⁵⁹ The entry for H 9 includes three fragments of relief-decorated blocks of limestone.⁶⁰ Mariette found the blocks on 30 November 1850 among the Old Kingdom tombs south of the pyramid of Djoser. These blocks bear the name and titles of Meryneith. While the codes H 8 and H 9 refer to the respective tombs, the relief blocks were not found in situ.⁶¹

3.6.3 Loret-Tomb Numbers: V. Loret, 1897–1899

Victor Loret (1859–1946), on behalf of the Service des Antiquités de l'Égypte (SAE), briefly excavated an area north of the pyramid of Teti,⁶² including the area now usually referred to as the *Rue de tombeaux*.⁶³ During his work he uncovered six tomb structures of New Kingdom date, which he numbered 1–6. These are: Loret no. 1 (Ahmose); Loret no. 2 (Amenemone); Loret no. 3 (Penamun); Loret no. 4 (Tjay); Loret no. 5 (Mose); Loret no. 6 (Mahu).⁶⁴

In addition to the structures of varying date, he also recorded 130 tomb shafts. These shafts span the Old Kingdom through to the Late Period. Since Loret never published more than a brief preliminary report, and since he did not excavate all shafts drawn on his map, it is presently impossible to know which of the tomb shafts recorded by Loret are of New Kingdom date. Yet it is still possible to single out some of the most likely New Kingdom tomb shafts by selecting their shape (rectangular shafts are characteristic of the New Kingdom, although not exclusively) and their height. The latter is indicated for every single tomb shaft, and it indicates the height difference between what Loret calls the Old Kingdom elevation and the highest point of the shaft. The elevations of the tomb shafts that are without any doubt New Kingdom—those of tombs Loret no. 2, Loret no. 5, Loret no. 6—range between 2.5 and 4.5 m. Thus, all rect-

60 Mariette (1889), 449.

⁵⁸ Mariette (1989), 450. Also published in Mariette (1872), 20, pl. 62.b.

⁵⁹ At Mariette's time the causeway of Unas had not yet been cleared of sand.

⁶¹ In this respect it is worthy of note that an archaeological expedition of the Supreme Council of Antiquities led by Magdi el-Ghandour (1997a) in the mid-1990s found yet another block inscribed for Meryneith among the remains of a mud-brick mastaba located c. 200 m south of the site of the official's actual tomb.

⁶² Loret (1899).

⁶³ Following Capart (1907).

⁶⁴ Loret does not assign a name to tomb no. 6. The identification with Mahu follows Gessler-Löhr (2007a), 76–80.

angular shafts with a clearly marked rim situated between 2.5 and 4.5 m above the Old Kingdom level (i.e. those potentially dating to the New Kingdom) have been included in the present study. These are shafts no. 6 (Nebansu),⁶⁵ 8–12,⁶⁶ 18, 24, 52 (Tyay),⁶⁷ 53, 56, 71, 79.

The area excavated by Loret has more recently been re-excavated and further explored by more archaeological missions, including Macquarie University, re-excavating tomb Loret no. 2 of Amenemone,⁶⁸ and the Supreme Council of Antiquities (scA). The latter mission relocated tomb Loret no. 5 of Mose,⁶⁹ and further excavated Loret no. 1 of Ahmose.⁷⁰ In addition, Loret shaft no. 55, located on the southwest edge of Loret's excavation area, can now be paired with the tomb chapel of Pakharu.⁷¹ The chapel must have been accessible as early as the early 1840s, since a stela of that man was seen by Lepsius in the antiquities dealership of Youssef Massara (c. 1760–1842+) at Cairo.⁷²

3.6.4 S2700s: SAE-numbering System of J.E. Quibell 1912–1914

Working on behalf of the Service des Antiquités de l'Égypte, Quibell, assisted by A.G.K. Hayter, excavated for two seasons in two areas north of the pyramid of Teti: west of the mastaba of Mereruka, and east of the mastaba of Kagemni.⁷³ The latter area partly overlaps with the area excavated earlier by Loret and Lepsius. The publication by Quibell and Hayter reports not just on the built superstructures of tombs, but for the first time also adds details about the 'lesser' burials, including individuals buried wrapped in palm-fibre and reed mats. The structures recorded in excavation were assigned S 2700 numbers. New Kingdom tombs with a built superstructure were excavated in the area east of the mastaba of Kagemni. These include S 2720 of Mernakht; S 2727 of Merya (Meryhor); S 2730 (possibly including S 2736) of Ipuia; S 2732 (NN); S 2733 (NN = LS 11); and S 2735 of Huy (= LS 12).

⁶⁵ So identified by Gessler-Löhr (2007a), 18, 72–73, pl. 7.

⁶⁶ One of the shafts 8–11 probably belongs to a man named Tjay, see: Gessler-Löhr (2007a), 73–74, with nn 66–71, pl. 8.

⁶⁷ Singled out by Loret in his report. See also Gessler-Löhr (2007a), 74–75, with nn 72–80, pls 10–11.

⁶⁸ Ockinga (2004).

⁶⁹ Youssef (2017), 240–264, pls 127–145; Hawass (2003), 154–155, with fig. on p. 157.

⁷⁰ Youssef (2017), 269–275, pls 150–154.

⁷¹ Youssef (2017), pls 110–113.

⁷² LD, Text, 1, 17.

⁷³ Quibell/Hayter (1927).

3.6.5 Bub.-Numbers: Mission archéologique française du Bubasteion, 1980–Present

The limestone cliffs of the southern escarpment of the later Bubastieion have been the focus of research by the Mission archéologique française du Bubasteion (MAFB) since 1980, led by Alain-Pierre Zivie. The mission recovered rockcut tombs on two distinct levels of the cliff.⁷⁴ The tomb structures situated on the lower level, some with a freestanding structure added to the cliff-side entrance, are numbered Bub. 1.1–27. The tombs situated on a higher level are numbered Bub. 11.1–7. Their numbering starts on the eastern edge of the cliff and continue towards the west. The numbering system does not differentiate between New Kingdom and earlier or later tombs. The tombs of New Kingdom date are Bub. 1.1 of Aper-El/Aperia; Bub. 1.3 of Resh; Bub. 1.5 of Merysakhmet; Bub. 1.6 of Nehesy; Bub. 1.13 of Seth; Bub. 1.16 of Netjerwymes/Parakhnawa; Bub. 1.19 of Thutmosis; Bub. 1.20 of Maia; Bub. 1.21 of Penrennutet; Bub. 1.27 of Raia(y)/Hatiay; Bub. 11.3 (NN); Bub. 11.4 of Meryre/Sennefer; and Bub. 11.x of Ptahmose. In 2018, an archaeological mission of the Supreme Council of Antiquities, led by Mostafa Waziri and Mohammad M. Youssef, continued the clearance of the southern cliff in a westward direction. Three tombs found in course of the first season have been dated to the New Kingdom. The mission discontinued the numbering system employed by the MAFB. Instead, a new numbering system was introduced, the New Kingdom tombs being SBW 18/I (Tomb no. 1); SBW 18/VI (Tomb no. 2); and SBW 18/II (Tomb no. 6).

3.6.6 Saqqara Tombs (st): Cairo University Expedition, 1984–Present

An archaeological mission of the Faculty of Archaeology of Cairo University has worked in the necropolis south of the Unas causeway since 1977. The large majority of funerary structures was excavated in 1984–1988, led by Sayed Tawfik (1936–1990), amounting to 36 tombs and burial pits, including the remains of Old Kingdom mastabas and later structures.⁷⁵ The New Kingdom tombs were assigned st (Saqqara Tombs) numbers. The numbering system takes the monument of the Vizier Neferrenpet, st 0, as its centre. Those excavated to the north of st 0 are numbered st 1–9; those to the south st 101–108; to the west st 201–220.⁷⁶ Work in the concession area resumed in 2005, under the direction of Ola

⁷⁴ See e.g., Zivie (2013), pl. 1.

⁷⁵ Tawfik (1991).

⁷⁶ At this point, the description offered by Tawfik (1991), 406, conflicts with the map presented as pl. 1, because he notes that 18 tombs were excavated west of ST 0 (i.e. numbered ST 201–218), while the map also includes tombs ST 219 and 220, extending the row of tombs in a northward direction. Tawfik offers no further details on the latter two tombs.

el-Aguizy.⁷⁷ Since then, an additional seven monumental tombs and smaller chapels have been uncovered. The first tomb excavated by the continued expedition, in 2006, was that of the Chief of Medjay of the King, Wadjmose, which was assigned number ST 220, a number previously assigned to the anonymous tomb situated at the northern extent of the concession area. All of the tombs excavated afterwards have not been numbered, thus discontinuing the system

started in the 1980s.

3.6.7 Macquarie University Archaeological Mission 1983–2010

The archaeological expedition of Macquarie University, Sydney, started work in the area north and northwest of the mastaba of Mereruka in 1983. The concession area partly overlapped and continued further west where Zaki Saad (1901-1982) excavated in 1942, and where Mahmud Abd el-Raziq worked on behalf of the Egyptian Antiquities Organisation (EAO). The eastern extent of the concession area overlapped with the area where Loret worked almost a century before. Thus, in 1994–1995, the expedition relocated the tomb of the Chief of Craftsmen, Amenemone, which Loret had numbered tomb no. 2.78 It is thus far the only tomb of New Kingdom date found by the expedition that has been fully published. In 2007, the expedition redirected its attention to the central part of the Teti Pyramid Cemetery, further to the north and east of the tomb of Amenemone. The remains of four New Kingdom tomb superstructures with walls made of mud bricks were discovered in this area.⁷⁹ These tombs had been largely dismantled in antiquity, possibly in conjunction with the construction of the stone-paved Serapeum Way, which left the tombs with little more than their lower courses of mud bricks. The four tombs were numbered TNM (Teti Cemetery North, Middle Section) New Kingdom Tomb nos 1-4. Their state of preservation meant that all four were found to be anonymous. Only the owner of TNM New Kingdom Tomb no. 2, of which only the tomb shaft remained, has been tentatively identified as Ptahmay, known, among other elements, from a statue group now held in the Berlin Egyptian Museum, ÄM 2297.

3.6.8 Varia

In addition to the above archaeological expeditions that worked at Saqqara in the last 180 years, various others employed different systems to document archaeological features. For example, the former (EES-)Leiden archaeological expedition working in the Unas South Cemetery employed a range of systems.

⁷⁷ El-Aguizy (2007).

⁷⁸ Kanawati/Hassan (1996), pl. 14; Ockinga (2000); (2004).

⁷⁹ Ockinga (2011); (2012).

Usually, only 'minor' tombs are referred to in publications by an archaeological feature number, while the larger temple-shaped tombs are referred to by the name of their main tomb owner. The current Leiden-Turin archaeological expedition, a continuation of the former, employs a different system, numbering according to archaeological contexts. As such, the three limestone chapels and one larger mud-brick tomb excavated immediately north of the tomb of Maya are referred to by one of their context numbers; one of the small chapels in that area consisting of a chapel (context no. 125) and tomb shaft (context no. 131) is referred to as 'chapel 125.'⁸⁰

3.7 Introducing a New Tomb Numbering System for the Saqqara New Kingdom Necropolis

In order to end confusion caused by the absence of a coherent tomb numbering system, it was decided for this study to introduce a new system that covers all New Kingdom tombs built at the North Saqqara plateau. The proposed numbering system reckons with the spatial distribution of tombs at Saqqara. Thus, tombs clustered in clearly demarcated areas of the North Saqqara plateau (see Section 3.4) are grouped together. The four clusters of tombs identified at the beginning of this study are (1) Unas South Cemetery; (2) Teti Pyramid Cemetery; (3) cliff of Ankhtawy; (4) cliffs opposite Abusir village. The tombs are listed in the catalogue at the end of this study.

As mentioned earlier, a substantial number of tombs are today lost. These tombs are also numbered, and in some cases their location could be reconstructed. There is also a large number of tombs known only by (fragments of) reliefs, stelae, statues, and other elements found in controlled excavations. These tomb elements point to the existence of *a* tomb in either of the two cemeteries, but their precise location cannot be ascertained. The distinction between tombs with a known location and those without has been made in the catalogue. In addition to this category of 'lost' tombs, there exists a considerable number of objects and architectural elements that are known to derive from Saqqara, but their exact provenance is unknown. These were mainly excavated in the 19th century and subsequently entered public and private collections around the globe. The provenance of these objects and tomb elements was not recorded by their excavators (often anonymous to us today).

⁸⁰ Del Vesco et al. (2019), 12-13.

| Location | Tomb numbers | Total | Share of total at the North Saqqara plateau |
|--------------------------------|------------------|-----------|---|
| Unas South Cemetery | 001-207 | 207 (128) | 40.7% |
| Teti Pyramid Cemetery | 208-351; 504-509 | 150 (80) | 29.5% |
| Cliff of Ankhtawy / Bubasteion | 352-367 | 16 | 3.1% |
| Lost | 368-501 | 134 | 26.3% |
| Above Abusir Village | 502-503 | 2 | 0.4% |
| | | 509 | 100% |

TABLE 2 New Kingdom tombs located on the North Saqqara plateau used in this study

In total, 509 tombs have been collected for the purpose of this study (Table 2):⁸¹

For the convenience of the reader, when referring to a certain tomb, its number will always be accompanied by the abbreviation of the cemetery where it is located, for example 046/USC for the tomb of the army general, Horemheb. The 'lost' tombs will be noted in square brackets, e.g., [479] for Kasa, general of the army.

3.8 Memphite Tombs and Tomb Clusters Not Included in This Study

This section briefly touches upon the tombs and tomb clusters situated immediately north and south of the study area. These tombs are not taken further into consideration in discussions of the growth and development of the Saqqara New Kingdom cemeteries. However, it is important to acknowledge that while the centre of (elite) funerary activity at Memphis was on the North Saqqara plateau, the adjoining areas also received built funerary monuments.

3.8.1 Rocky Outcrop in Northern Saqqara

The rocky outcropping located c. 1.5km northwest of the Serapeum is probably best known for the enigmatic temple-like structure built for Khaemwaset,

⁸¹ This study only takes into account the presumed tomb structures; as such, the number (509) differs from the much larger number of Memphite individuals collected by Herzberg (2022, in press).

fourth son of King Ramesses II and high priest of Ptah. Archaeological excavations on the summit of the outcrop have revealed one substantial tomb of the New Kingdom to date. It was made for Isisnofret, who bears the title *šps.t*, 'noble woman'.⁸² She has been identified as a daughter of Khaemwaset.⁸³ A relief block found at the latter's hilltop monument depicts both father and daughter.⁸⁴ The superstructure of Isisnofret's tomb, located c. 40 m northeast of Khaemwaset's monument (probably a *ka* chapel), is oriented north to south. As such, the central axis of the tomb is oriented towards (and perpendicular to) the central axis of her father's monument, which is oriented east to west. The arrangement suggests that the two monuments formed a unity. It also suggests that it concerns an isolated tomb, not forming part of a larger cemetery.

The tomb of Isisnofret is constructed of limestone, and comprises a pylon entrance, courtyard with colonnade, antechamber with four pilasters, three chapels in the west, and a pyramid situated due west of the tomb. Curiously, a sloping east-west passage that gives access to the burial chamber is situated outside the tomb's perimeter, while the burial chamber, which still included a limestone sarcophagus,⁸⁵ is situated underneath the pyramid. A funerary cache associated with this tomb was found c. 10 m north of the tomb. Possible objects deriving from the tomb surfaced on the antiquities market in the 1840s. Lepsius in his Denkmäler notes that he bought from Solomon Fernandez (fl. 1830–1860) in Cairo three small statuettes (shabtis) bearing the name of Isisnofret.⁸⁶

3.8.2 Saqqara South

At a site northwest of the Firth Intermediate Period (c. 2118–1980 BCE) pyramid of Qakare Ibi, itself located northwest of Shepseskaf's Mastabat Faraun, Gustave Jéquier (1868–1946) found no fewer than 17 stelae that were reused as

⁸² Kawai (2011); Yoshimura/Kawai (2010), 467–483; Kawai (2014). Isisnofret is not the same as the homonymous lady mentioned on a two-sided stela deposited at the tomb of Horemheb, 046/USC.

⁸³ Note that a relief fragment bearing a representation along with a single, framed column of text in sunk relief mentioning Isisnofret has been found in the Cairo University concession area of the Unas South Cemetery, see: Leblanc (1993), pl. IB. Perhaps this block is to be associated with the tomb of Khaemwaset, which might be located in the vicinity of the monastery of Apa Jeremias, where more blocks bearing the latter's name have been found.

⁸⁴ Kawai (2011), fig. 4. She is probably to be identified as a daughter of King Merenptah. See Schneider (1996), 94–95, pls 99, 107–108; Raven et al. (2011b), 62 [34], fig. on p. 63.

⁸⁵ The name of Isisnofret occurs only on the sarcophagus; the scanty remains of the tomb's superstructure preserve no texts.

⁸⁶ LD, Text, I, 16: "... Alle diese Totenstatuetten sind jetzt in Berlin (i.e. the Berlin Egyptian Museum) nicht mehr sicher nachzuweisen".

81

paving slabs in 1930.⁸⁷ The reuse occurred "in recent times", according Jéquier. It is not known where these stelae, all dated to the Ramesside period, originally stood. The stelae for which a name and title of the owner are preserved include the Sculptor (*tzy bš*, Chisel bearer), Iunu;⁸⁸ the Scribe of the Treasury of the King and Scribe of the House of the King (*sš n.y pr-hd n.y nb tz.wy; sš pr-nsw*), Amenmose;⁸⁹ the Royal Scribe of the King (*sš nsw n.y nb* [*tz.wy*]), Peniuny;⁹⁰ the Chief of Servants (*hr.y sdm.w*), Khonsu;⁹¹ and the Scribe of Accounts of the Cattle of Amun (*sš hsb lħ.w n.w Imn*), Sety.⁹²

3.8.3 Dahshur North

Approximately 2km north of the so-called Red Pyramid of 4th Dynasty King Snefru, the outlines of a New Kingdom cemetery have been unearthed in excavations carried out in the last three decades under the auspices of Waseda University.⁹³ This cemetery developed over a late Middle Kingdom cemetery that possibly should be associated with the pyramid complex of Senwosret III (1837–1819 BCE)—a structure that received renewed attention early in the New Kingdom.94 To date, the remains of two monumental tomb superstructures dated to the late 18th Dynasty have been uncovered, along with numerous pit burials. Their structures were thoroughly plundered for their stone building material, leaving little more than the lower courses of the mud-brick walls and the burial shaft leading to the underground complexes. Scattered reliefdecorated blocks once set against the inner faces of the structures' walls give us the identities of their owners. By far the largest tomb was constructed for the Royal butler, clean of hands (*wb*; *nsw w*^cb ^c.wy), and Steward (*im.y-r pr*), named Ipay, whose name was stamped in the mud bricks with which the tomb was built. This man officiated during the reign of Tutankhamun. The tomb's superstructure measures c. 47 × 17.7 m, oriented east to west. The tomb was built on an elevated platform, accessed via a sloping ramp on its east side-a fea-

⁸⁷ РМ III/2, 675; Jéquier (1935).

⁸⁸ Jéquier (1935), 23 [19], pl. 22.

⁸⁹ Jéquier (1935), 27 [3], pl. 18.

⁹⁰ Jéquier (1935), 30 [12], pl. 20.

⁹¹ Jéquier (1935), 30-31 [13], pl. 20.

⁹² Jéquier (1935), 29 [10], pl. 17.

⁹³ Yoshimura et al. (1998); Yoshimura/Hasegawa (1999); Yoshimura/Hasegawa (2000); Yoshimura et al. (2001); Yoshimura et al. (2005); Yoshimura/Baba (2015).

⁹⁴ See e.g., Navrátolová (2013) on the New Kingdom graffiti left on the stone architectural elements of the pyramid complex., and Navrátilová (2017) on the Thutmoside graffiti in particular, attesting to a deep interest in the Middle Kingdom monument and its king, and the possibility that certain Theban monuments were inspired by those seen at Memphis.

ture also observed in select late 18th to early 19th Dynasty tombs built in the Teti Pyramid Cemetery (see Chapter 5).⁹⁵ The tomb consists of a forecourt, inner courtyard with a tomb shaft giving access to the burial apartments, and three chapels in the west. The mud-brick walls once had a limestone revetment bearing relief decoration. The tomb's excavator, Sakuji Yoshimura, tentatively suggests that Ipay might be the same man as Ipy [372],⁹⁶ the Amarna-age chief steward of Memphis who followed in the footsteps of his father, Amenhotep Huy (141/USC).⁹⁷ The tomb was reused in the Ramesside period, as attested by the sarcophagus and shabti of another steward named Mose. The title Overseer of horses of the king is attested on a canopic jar fragment, which might possibly belong to the same man as well. A hieratic jar docket mentions 'the seventh year of Ramesses-Meryamun', firmly dating the man and his reuse of the tomb to the early reign of Ramesses II.

The scanty remains of the superstructure of a second tomb were found c. 100 m to the west of Ipay's. The limestone-built structure was set on a small mound and displayed a layout consisting of a courtyard with a shaft and chapels in the west. The fragments of relief blocks and funerary objects give the owner as Ta, *wab* priest and lector priest of Ptah (*w*^cb <u>h</u>r.y-<u>h</u>b n.y Pth).

The possibly earliest tomb in this area excavated to date belonged to an Overseer of all priests of the Two Lands (*im.y-r hm.w-ntr nb.w t3.wy*), and High priest of Neith (*hm-ntr tp.y n.y N.t*). His tomb stela was found in a shaft (numbered 17) northwest of the tomb of Ipay. This man is tentatively dated to the reign of Amenhotep III.

⁹⁵ These are 210/TPC (Ahmose), 225/TPC (Neferrenpet), and 229/TPC (Huy). The contemporary tomb of Ipuia, 212/TPC, may have also had this feature.

⁹⁶ Yoshimura et al. (2001), 11.

⁹⁷ The fact that Ipy dedicated a stela which features him sitting vis-à-vis his father, Amenhotep Huy, would rather suggest that he was buried in the Unas South Cemetery, perhaps sharing in his father's tomb. On the other hand, various leads to date the tomb would seem to fit the time in which Ipy lived, including the blocks from which the tomb shaft was constructed, their measurements corresponding to the size of *talatats* ($52 \times 26 \times 22$ cm), a jar label giving a date of year 23 of Amenhotep III, and objects bearing the names of Tutankhamun and Ankhesenamun.

CHAPTER 4

The Unas South Cemetery

4.1 Extent of the Cemetery

The name given to the Unas South Cemetery is a modern one; the ancient Egyptians of the New Kingdom did not employ a specific toponym to refer to this place. A large part of the plateau now referred to as the Unas South Cemetery is unexcavated, which means that we do not know its exact boundaries (Figs 25, 27–28). Today, this area is bound to the north by the causeway of the last king of the 5th Dynasty, Unas.¹ His causeway connects the king's valley temple to his pyramid temple. We do not know whether this causeway was still visible in the New Kingdom, let alone used for accessing the plateau. Yet, the fact that no remains of New Kingdom tombs have been observed due north of the causeway, suggests it marked the northern boundary of the non-royal cemetery more than 800 years after Unas had it constructed.² The natural landscape played a prime role in delimiting the area deemed suitable for building above-ground tomb structures in this area. The desert south of the causeway can be defined as a fairly even plateau, situated at a higher elevation compared to the plateau north of Unas. The steep scarp south of the causeway is further amplified by the so-called dry-moat that formed part of the pyramid complex of Netjerikhet Djoser.³ The cemetery south of Unas is bound to the west by the remains of the unfinished 3rd Dynasty Step Pyramid complex of Sekhemkhet, which itself was built on the edge of the plateau, covering a length of c. 520 m north to south.⁴ The cemetery is further bound to the east by the escarpment—locally referred to as the Ras el-Gisr—and in the south the plateau slopes down into a wadi or dry river bed.

First excavated in 1937–1938 by Selim Hassan (1938). For further work in 1941–1943, see Abdel Salam M. Hussein (1943). For a complete record of the pyramid temple, see: Labrousse et al. (1977).

² A number of monumental Late Period shaft tombs are situated to the south and east of the pyramid of Unas. Those south of the pyramid have been the focus of renewed archaeological investigation since 2016, see Hussein (2020). As far as I am aware, no New Kingdom finds were made in the course of these excavations.

³ For this feature, see e.g., Myśliwiec (2018) and Kuraszkiewicz (2011), with further references.

⁴ Goneim (1957).

This is an open access chapter distributed under the terms of the CC BY-NC-ND 4.0 license.




FIGURE 27 The Unas South Cemetery seen from atop the pyramid of Djoser, facing south PHOTOGRAPH BY THE AUTHOR, 2013

4.2 History of Excavation

The New Kingdom cemetery first became the focus of systematic archaeological work in 1975. It was when Geoffrey T. Martin initiated the joint British Egypt Exploration Society (EES, London) and the Dutch National Museum of Antiquities (RMO, Leiden) expedition, which initially aimed to relocate the tomb of Maya (028/USC).⁵ Some of the Leiden museum's masterpieces derived from that tomb, last seen (or, at least recorded) by the Prussian expedition led by Lepsius, in March 1843.⁶ The joint EES-Leiden expedition continued work until

⁵ The origin story of the mission has been narrated many times before. See e.g., Martin (1991). The first tomb (re-)discovered by the mission was that of Horemheb (046/USC). The first standing column bearing text was unearthed on 14 January 1975, see: Raven (2007), image on p. 44. For a brief overview of the expedition's results, see Raven (2014). A popular overview of the mayor tombs excavated by the (EES-)Leiden mission (1975–2010) is presented in the booklet by Oeters (2012).

⁶ Staring (forthcoming); LD, Text, I, 182–184.



FIGURE 28 The Unas South Cemetery seen from atop the pyramid of Unas, facing west PHOTOGRAPH BY THE AUTHOR, 2019

1998. From 1999 onwards, the expedition was organised by the Leiden museum in collaboration with Leiden University. Since 2015, the Leiden expedition has joined forces with the Italian Museo Egizio, Turin.

On the western extent of the plateau, Zakaria Goneim excavated the 3rd Dynasty pyramid complex of Sekhemkhet, 1951–1955. A small number of burials postdating the 3rd Dynasty were noted, including 19th Dynasty surface burials of individuals enclosed in reed and palm-rib mats.⁷

On the eastern edge of the plateau, Quibell, Saqqara's chief antiquities inspector of the Egyptian Service des Antiquités, in 1906–1907 started exploring the area locally known as the *Ras el-Gisr*.⁸ He was drawn to that area when news arrived of Egyptian farmers, digging for *sebakh*, had unearthed a wall decorated with murals of the former monastery of Apa Jeremias. The *sebakhin* were stopped and Quibell set out to excavate the site for a period of four seasons.⁹ The builders of the monastery had extensively quarried the surrounding (former) New Kingdom cemetery for suitable building material, in particular lime-

⁷ Goneim (1957), 23–28. Perhaps the best-known (mat) burial is that of the lady 'Kanefernefer'. Her funerary mask is now held in the collection of the Saint Louis Art Museum, inv. no. 19:1998.

⁸ Quibell (1908), 63.

⁹ Quibell (1912), (1909), (1908).

stone blocks. An expedition of the German Archaeological Institute (DAIK), led by Peter Grossmann, in 1970 returned to the monastery to reinvestigate select areas through small-scale excavation.¹⁰ The expedition continued until 1981 and unearthed an additional small number of relief-decorated blocks reused from nearby tombs of New Kingdom date.¹¹

Further to the east, near the valley temple of Unas, a number of loose blocks from New Kingdom tombs were found.¹² These items likely derived from the cemetery further west, because no tomb structures of this date have been attested this far east.

On the southern end of the plateau, an expedition of the Supreme Council of Antiquities (SCA) led by Magdi el-Ghandour worked for three seasons (1994, 1996–1997) on a cluster of early Old Kingdom mud-brick mastabas.¹³ These structures proved to be pierced by tomb shafts of New Kingdom date. No remains of superstructures associated with the latter shafts were noted, however. The excavation yielded loose blocks and an anthropoid sarcophagus.¹⁴

The area north of the Leiden-Turin concession area has been under investigation by a team from Cairo University since 1977. The expedition led by Soad Maher started work immediately south of the Unas causeway in search of standing remains of the Coptic monastery of Apa Jeremias, and a cemetery for its monks.¹⁵ In its first year, the expedition also uncovered the foundations of a number of New Kingdom tombs, including that of the Vizier Neferrenpet (034/USC). The expedition resumed with a focus shifted to the New Kingdom. Between 1984 and 1988, a team led by Sayed Tawfik excavated dozens of large and small tombs all around the stone-built mastaba of Minnefer.¹⁶ Work resumed in 2005 when a team led by Ola el-Aguizy continued the excavation in a southward direction, narrowing the gap between the Leiden-Turin and Cairo University concession areas, and thus almost connecting the two 'islands' with clusters of New Kingdom tombs.

From 1973 to 2001, a team of the Freie Universität, Berlin, and the Universität Hannover, led by Peter Munro, excavated a section of the Old Kingdom mastaba cemetery north of the Unas causeway and continued south in an attempt to demarcate the extend of the superstructure of 2nd Dynasty king

¹⁰ Grossmann (1971).

¹¹ Grossmann (2009), with a report on the New Kingdom reliefs by Dietrich Raue. For an overview of work in the monastery, see: Grossmann (2007).

¹² Moussa (1981).

¹³ El-Ghandour (1997a).

¹⁴ For the latter, re-inscribed for Ray (043/USC), see el-Ghandour (1997b).

¹⁵ Leclant (1978), 278.

¹⁶ Tawfik (1991).

Ninetjer; the entrance to its subterranean galleries was found north of the causeway.¹⁷ The excavations south of the causeway yielded various tomb elements of New Kingdom date, such as statues (all apparently in a secondary context),¹⁸ and the remains of at least one monumental tomb, made for Djehutynakht (o6o/USC).¹⁹ The subterranean complex of Ninetjer, further investigated by a team of the DAIK led by Günther Dreyer (2003-2010), included New Kingdom burials.²⁰ The tomb shafts cut through the chambers and corridors of the older complex, and the pre-existing spaces were repurposed for (multiple) burials.

A large section of the Unas South Cemetery has been surveyed using geophysical equipment. The Glasgow Museums Saqqara Geophysical Survey Project (SGSP), led by Ian Mathieson, conducted the survey in 2009.²¹ It covers a roughly rectangular area south of the causeway, between the pyramid complex of Sekhemkhet in the west and the edge of the Cairo University concession area in the east. In the south, the survey includes the slope of the escarpment and a strip of the adjoining *wadi* bed. The survey map clearly highlights structures that can be identified as New Kingdom tombs,²² thus offering an indication of where the western and southern edges of the cemetery lay.

The whole area south of the Unas causeway was thoroughly yet haphazardly excavated in the 19th century.²³ In the 1820s, it were the European consuls and other diplomats and businessmen who hired local agents and gangs of work-

¹⁷ The Old Kingdom tombs have been published by Cooke (2020). See also Slingenberg/Veldmeijer (2021) for further holdings of the Munro archive, which includes unpublished finds of New Kingdom date.

¹⁸ Munro (1988).

¹⁹ Munro (2001).

²⁰ Published by Lacher-Raschdorff (2014). For the history of exploration of the site, see pp. 41–45.

²¹ Over the years, the team has surveyed a huge area of the desert surface on the North Saqqara plateau, in particular in the area north of the pyramid of Djoser. The mission was discontinued after 2009. I am indebted to Campbell Price and John Dittmer for sharing (unpublished) data of this survey with me.

²² The Leiden-Turin expedition planned a similar geophysical survey for the 2020 and 2021 seasons of excavation. This survey should have complemented the area covered by the SGSP. The new survey results would have helped at interpreting the survey map created in 2009. Unfortunately, due to the covid-19-related cancellations of these seasons, the survey is still pending.

²³ The site was also excavated before the 19th century, although not on such a large scale. For example, the pyramidion of the tomb-pyramid of Tia (057/USC) was published as early as 1737–1739 by the Scottish traveller Alexander Gordon. The object left Alexandria in 1722, becoming one of the earliest Egyptian antiquities to arrive in Great Britain. See Martin (1991), 114–115, fig. 76.

ers drawn from the nearby villages to excavate on their behalf in search of items to be included in their private collections. It is impossible here to give a complete overview of all individuals involved. The number of people responsible for the exploration and exploitation of the site is simply too large, and the activities of only a few are (more or less) well documented. This subject surely deserves a study of its own. The names that should be mentioned here, are those of Giovanni d'Anastasi (1765–1860), Giuseppe (Joseph) Passalacqua (1797-1865), Giuseppe di Nizzoli (1792-1858), Solomon Fernandez (fl. 1830-1860), Youssef Massara (c. 1760–1842+), Henry Abbott (1807–1859), and Auguste Mariette (1821–1881).²⁴ Their excavations, or those made on their behalf, yielded the largest numbers of tomb elements, now distributed over public and private collections around the globe. Mariette ended the widespread and largely uncontrolled excavations with the foundation of the Service des Antiquités, in 1858, along with changed legislation regarding Egypt's antiquities.²⁵ He continued work in this area until the 1870s, in search of antiquities to be included in the Bulaq Museum, opened to the public in 1863,²⁶ the forerunner to the current Cairo Egyptian Museum on Midan Tahrir. The period between the 1860s and 1906, when Quibell arrived on the scene, is rather shadowy. Illicit digging likely continued in this period, as objects from the cemetery continued to appear on the art market. The underlying excavations will not have been large-scale, however.

4.3 Notes on the Site before the New Kingdom

The tomb builders of the New Kingdom were not first to use this area of the North Saqqara plateau for burial. The earliest archaeological traces date to the 2nd Dynasty. In the north, the subterranean complexes of two royal tombs have been explored: those of Hetepekhemwy (later partly built-over by the pyramid of Unas),²⁷ and Ninetjer.²⁸ Their superstructures have not survived. The two tombs may have formed part of a royal cemetery that continued further west, in the area now occupied by Ramesside tombs excavated by the Cairo Uni-

²⁴ For an overview, see e.g., Staring (2017b). A biography of Joseph Passalacqua is forthcoming: Moje (in preparation).

^{25 &}lt;u>Kā</u>țir (1960).

²⁶ Lebée (2013).

²⁷ There is no scholarly consensus regarding the identity of the king buried in this gallery tomb. Munro (1993), 95, for example, suggests that the tombs was made for king Raneb.

²⁸ Lacher-Raschdorff (2014).

versity archaeological expedition. To the south of the royal tombs, a number of contemporary non-royal underground complexes have been excavated. Two such complexes are located underneath the New Kingdom tombs of Meryneith ($_{032}/_{\rm USC}$) and Maya ($_{028}/_{\rm USC}$).²⁹

As far as can be judged from the archaeological data, construction at the site resumed in the later Old Kingdom. In conjunction with the building of the Unas pyramid complex, an unknown number of mastaba tombs were constructed in the area. In all areas investigated by modern-day archaeological expeditions, the remains of such tombs have been noted, suggesting that the total surface of the plateau south of the causeway of Unas was utilised for burials at that time. The majority of tombs were built of mud bricks. In addition, the cemetery included at least one monumental mastaba made of solid limestone. It was built for a vizier of Unas, named Minnefer.³⁰ The building still towers high above the standing remains of Ramesside tombs in the Cairo University concession area. The mastaba of another vizier, Ptahhotep, who lived close to the reign of Unas, was seen by Lepsius when he worked at Saqqara in 1843. The Prussian expedition numbered the tomb (LS) 31, and indicated its location on the map of Saqqara.³¹ It is located roughly 50 m northwest of the current Leiden-Turin concession area, where it has been gradually covered by sand since the time of Lepsius. It is rather surprising that the limestone-built mastabas of Minnefer and Ptahhotep are still extant, since many structures of the Old Kingdom (including parts of the royal complexes) were quarried for their fine Tura limestone building material,³² or even pulled down entirely to make way for New Kingdom tombs. For example, the tombs of Horemheb (046/USC) and Maya (028/USC) utilised pre-existing Old Kingdom tomb shafts. The superstructures associated with these shafts were demolished and their (stone) building material reused locally. In total, ten tomb shafts in the Leiden-Turin concession area have been identified as Old Kingdom (Fig. 29).³³ Thus, to a certain extent, the spatial distribution of extant tomb shafts influenced the spatial distribution of New Kingdom tombs.

²⁹ Regulski (2011a); (2011b); Regulski et al. (2010).

³⁰ Tawfik (1991), 404, fig. 1 (opposite p. 408). The granite sarcophagus of Minnefer is today held in the collection of the Rijksmuseum van Oudheden in Leiden, inv. no. AM 6: Holwerda/Boeser (1905), plate 30. It derives from the collection of Giovanni d'Anastasi, 1828.

³¹ PM III/2, 653–654; LD Text, I, 185–186; Staring (2021a), 55–58, figs 3, 17; Cooke (2020), 164– 165.

³² For the Tura and Massara limestone quarries on the east bank of the Nile near Memphis, see e.g., Harrell (2016).

³³ It is not always clear to me on what criteria the excavators dated the shafts to the Old Kingdom.

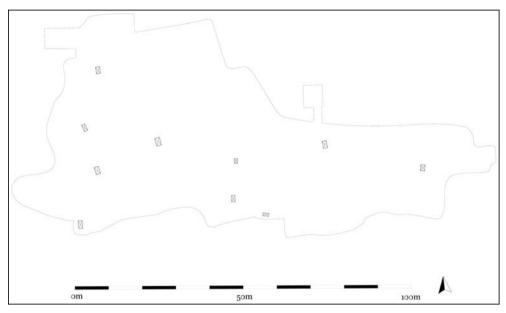


FIGURE 29 Distribution of Old Kingdom tomb shafts in the Unas South Cemetery, Leiden-Turin concession area, reused in the New Kingdom. IMAGE BY THE AUTHOR

4.4 The New Kingdom before the Amarna Period

As far as we can tell from the archaeologically surveyed areas of the cemetery, the site was not utilised for burial in the period between the end of the Old Kingdom and the mid-18th Dynasty. Future excavations might change the image, however. Due south of the Unas South Cemetery, the remains of a late Old Kingdom to First Intermediate Period (FIP) cemetery have been identified in the area today referred to as the Tabbet el-Guesh, situated on the hills flanking the like-named *wadi*.³⁴ As we will discuss further on in this chapter, in the architectural build-up of certain tombs situated in that cemetery (the so-called 'house-mastabas'), we may recognise the forerunners to the earliest New Kingdom tombs in the Unas South Cemetery. The latter were built in the mid-18th Dynasty, and although we have no remains of their actual superstructures, the elements now held in museum collections point in that direction.

³⁴ Dobrev (2017); (2016); (2006).

The areas of the Unas South Cemetery not previously excavated may indeed hold more surprises, and fill gaps in our knowledge regarding the continued use of the plateau for burial. Yet it is presently safe to say that the current state of the archaeological evidence does not allow for a comprehensive assessment of how the cemetery grew in the New Kingdom before the Amarna period. We cannot even claim with certainty whether the site was used as a burial ground from the outset of the 18th Dynasty. Indeed, the earliest New Kingdom tombs excavated to date were built in the mid-18th Dynasty reign of Amenhotep II (Section 4.4.3). By linking the available archaeological evidence (albeit limited) with information gathered from decontextualised tomb elements excavated by early 19th century explorers and antiquities collectors and now housed in collections worldwide, a more complete image of the cemetery may emerge.

4.4.1 A Mud-Brick Structure of Amenhotep 11

The earliest New Kingdom building activity at the site is found c. 40 m south of the Unas causeway. There lies the excavated portion of a mud-brick wall of massive proportions.³⁵ It is c. 2.5 m wide and was excavated over a length of 22 m, oriented roughly east-west (Fig. 30).³⁶ The structure which the wall formed part of is situated partly in the area where the superstructure of the 2nd Dynasty tomb of Ninetjer would have stood. A connection with the former royal tomb seems unlikely, however. The drastic anthropogenic interventions in the built landscape south of the pyramid complex of Djoser in the late Old Kingdom had altered the Early Dynastic landscape to the extent that little, if anything, of the previous buildings was visible on the surface. The Old Kingdom interventions included the construction of the pyramid of Unas on the spot where the 2nd Dynasty tomb of Hetepsekhemwy/Raneb would have stood, the construction of the unas causeway, and the making of a series of stone-built mastaba tombs in the area.

The mud-brick wall of Amenhotep II was built directly on the bedrock. It is not known exactly what sort of structure the wall was part of. What we do know, however, is that it was built in the reign of Amenhotep II, because the bricks used in its construction were stamped with a cartouche and the king's *prenomen*, '*?-hpr:w-R*^{c.37} The combination of the stamped bricks bearing the

^{35 &#}x27;Massive' in comparison with the average thicknesses of walls of New Kingdom tombs at Saqqara.

³⁶ Lacher-Raschdorff (2014), 98, figs 18, 47, pl. 42 f.

³⁷ Lacher-Raschdorff (2014), 98. The excavators initially read the name as *Djeserkhaperure*, the *prenomen* of Horemheb. This reading has been corrected in Weiss (2015), 50. Despite



FIGURE 30 East-west section of the massive wall made with bricks stamped with the name of Amenhotep II. AFTER LACHER-RASCHDORFF, C. (2014), DAS GRAB DES KÖNIGS NINETJER IN SAQQARA: ARCHITEKTONIS-CHE ENTWICKLUNG FRÜHZEITLICHER GRABANLAGEN IN ÄGYPTEN, WIESBADEN: HARRASSOWITZ, PL. 42F. IMAGE © DAI CAIRO / CLAUDIA LACHER-RASCHDORFF

the corrected reading, Sullivan (2020) still dates the wall to the reign of Horemheb. She suggests that the wall formed part of a huge enclosure around the entire New Kingdom necropolis, see https://constructingthesacred.supdigital.org/cts/horemheb-wall, last accessed on 02.11.2021. Sullivan's suggestion probably follows that posed by Raven (2000), 140; Raven et al. (2011b), 28, which is now outdated, however.

name of a king and the monumental dimensions of the wall strongly suggest that it was a building made under royal patronage, most likely a temple. This suggestion can be further corroborated by evidence for this king's building activities elsewhere in the Memphite necropolis.

First of all, and located closest to the Unas South Cemetery, is the foundation of a temple built with mud bricks stamped with the king's *prenomen*, excavated atop the prominent rocky outcrop in the desert between Saggara and Abusir, west of the Serapeum.³⁸ This site offers a terrific panoramic view of the Memphite necropolis and the Nile Valley beyond. It has seen major building activity since at least the 3rd Dynasty, when a layered stone structure was built against the southern slope of the hill.³⁹ Statues of leonine goddesses found ritually buried inside the structure's subterranean chambers suggest the presence of a cult of a leonine goddess.⁴⁰ Saqqara is indeed known for the veneration of two aspects of the same leonine goddesses, Bastet and Sakhmet. The former is closely tied to the Saqqara-Abusir necropolis, and more specifically to Ankhtawy.⁴¹ The veneration of Bastet took monumental shape in the later period of pharaonic history with the construction of the Bubasteion on the eastern escarpment of the North Saggara plateau, east of the pyramid of Teti. In the New Kingdom, Sakhmet was considered the consort of Ptah at Memphis, and in the mid-18th Dynasty she became the recipient of a cult in the pyramid of Sahure at Abusir, known as Sakhmet-of-Sahure.⁴² Whether the structure built by Amenhotep II atop the rocky outcrop was also connected to this or *a* leonine deity is not known at present.

The second possible parallel for the king's structure is found at Giza, where Amenhotep 11 built a mud-brick temple dedicated to the sphinx as Hor-emakhet, 'Horus in the Horizon'.⁴³ The central axis of this temple is oriented on the sphinx (i.e. the entrance looks out to the sphinx), reinforcing the connection between the two structures. The mud-brick temple was fitted with limestone elements, including door jambs, and its centrepiece was a large, round-topped stela dedicated by the king to the sphinx.⁴⁴ It measures 4.25×2.53 m, is made of

³⁸ Takahashi (2017), 613–615; Yoshimura/Takamiya (2000), 171.

³⁹ Kawai (2011).

⁴⁰ Yoshimura/Kawai (2003); Yoshimura/Kawai (2002).

⁴¹ Borrego Gallardo (2018).

⁴² LdÄ 5, 323-324.

⁴³ Der Manuelian (2017), 27–28, fig. 2; (1987), 257; Spencer (1979), 64; Hassan (1953). The remains of another mud-brick structure were found immediately behind (i.e. to the northwest of) the temple of Amenhotep II. Hassan (1953), 67, attributes it to Thutmosis I. It was likewise oriented on the sphinx, and thus probably served the same purpose.

⁴⁴ The stela is popularly best known for the king boasting his athletic abilities.

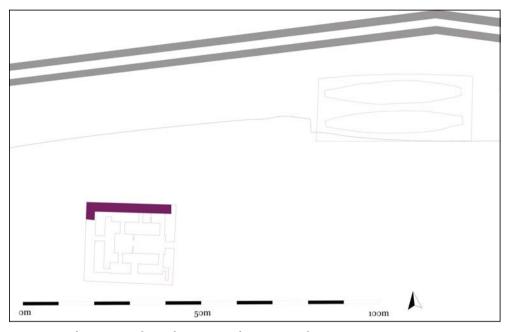


FIGURE 31 The structure of Amenhotep II near the causeway of Unas IMAGE BY THE AUTHOR

limestone, and was found *in situ*. Numerous votive stelae dedicated by private individuals, some specimens embedded in a mud-brick wall, and numerous so-called ear stelae and other *ex voto's* of New Kingdom date, attest to a popular cult for Horemakhet at the site.

The dimensions of the walls of the king's temple at Giza compare very well with those of the Saqqara structure. This leads us to hypothetically reconstruct a similar, modest structure, with the plan of the Giza temple superimposed on the Saqqara wall (Fig. 31).

The two Memphite parallels for the Saqqara-structure of Amenhotep II suggest that the place south of the Unas causeway held special significance, which the king marked by constructing a temple. Precisely what significance this place held is not known. The structure is surrounded by monuments built by the royal ancestors, so perhaps a connection to the deified kings might be a possibility. By building a temple, the king 'inscribed' himself into (the history of) this sacred landscape. One may also think of a possible connection to (Ptah-)Sokar(-Osiris). This god had an important role in the mortuary cults of the New Kingdom tombs built in this cemetery.⁴⁵ Moreover, Saqqara was

⁴⁵ Raue (1995), 257; Van Dijk (1988), 42.

first and foremost the ancient abode of this Memphite deity. Perhaps this structure is connected to this deity, and to the annual procession staged for him. We also know that the Unas South Cemetery lay on the route to the Serapeum, the burial place and centre of veneration of the Apis bull, the living manifestation of the Memphite city god Ptah, which from a religious point of view was the most significant site at New Kingdom Saqqara. The temple of Amenhotep II would have stood on this route, and therefore a connection with this feature cannot be excluded either.

The evidence for Amenhotep II further suggests that he may in fact have constructed more than one temple, because bricks stamped with his *prenomen* have been found at locations scattered all over the Unas South Cemetery, up to c. 400m south of the abovementioned wall found *in situ*. One brick was found north of the exterior west wall of the tomb of Horemheb (046/USC);⁴⁶ four bricks were reused as fill of a low bed or platform for burials dated to the early Ptolemaic period inside the northern lateral magazine (in publication referred to as 'Magazine B') of the tomb of Horemheb;⁴⁷ one brick was found during excavation of the tomb of Tia (057/USC);⁴⁸ one brick found in the area between the tombs of Horemheb (046/USC) and Iniuia (009/USC);⁴⁹ 20 (fragments of) bricks found in the fill (deposited post early 19th Dynasty) of the tomb shaft of Ry (038/USC), at a depth of 3-5m;⁵⁰ and two mud bricks found southeast of New Kingdom shaft no. 5 (112/USC), c. 200m south of the tomb of Ry (038/USC).

Although not entirely impossible, it would seem unlikely that the bricks found at the southern end of the Unas South Cemetery, at the head of the gradual slope towards the inundation, all derive from the monument built on the northern edge of the cemetery. It would be more obvious if the bricks were taken from a standing structure in the direct vicinity. One may also note that the find spot is at the 'entrance' to the cemetery, which means a prominent location for a (hypothetical) temple. On the other hand, the fact that a relief-decorated block from the tomb of Meryneith/re (032/USC) was found reused at the same location, suggests that the mud bricks could derive from further north also. In this case, further north might be close to the cluster of tombs in the Leiden-Turin concession area rather than the king's structure on the northern edge of

⁴⁶ Schneider (1996), 51, cat. 325a, pls 33, 74.

⁴⁷ Schneider (1996), 51, cat. 325b, pl. 33.

⁴⁸ Raven in Martin (1997), cat. 100.

⁴⁹ Raven (2005), 82–83, cat. 115, pl. 107.

⁵⁰ Weiss (2015), 46, figs 1, 3; Raven et al. (2014–2015), 7, fig. 6.

⁵¹ El-Ghandour (1997a), 13, no. 5, pl. 12.

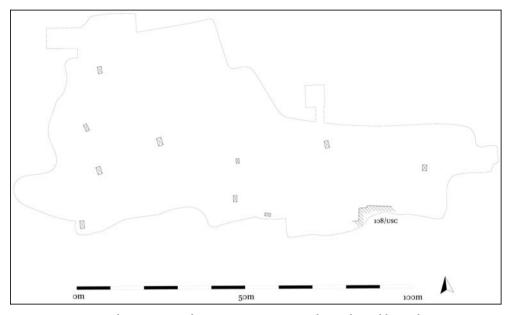


FIGURE 32 Unas South Cemetery, Leiden-Turin concession area, during the mid-late 18th Dynasty, *temp*. Amenhotep II (?) IMAGE BY THE AUTHOR

the cemetery. In the 2015 excavation season, the expedition unearthed a number of unbonded wall segments, one of which numbered 2015/4 (108/USC), in the southern extent of the concession area (Fig. 32–33).⁵² The wall segments have not been excavated further and are unpublished.⁵³ However, the size of the wall suggests that it formed part of a sizeable structure. Perhaps another temple structure of Amenhotep II? The large number of mud bricks stamped with the *prenomen* of Amenhotep II (indeed the largest number of such loose bricks found at the site) were recovered from the fill of the tomb shaft of Ry (038/USC), which is located less than 20 m to the northwest of wall 2015/4.⁵⁴

Evidence for a Memphite temple of Amenhotep II is additionally found in the tomb stela (Leiden AP 9) of the Royal Butler, Ipu [373]. On stylistic grounds, the stela can be dated to the reign of Tutankhamun. Another holder of the same title, royal butler, from the reign of Akhenaten–Tutankhamun, named Ptahemwia (025/USC), built his tomb in the Unas South Cemetery, a little northeast

⁵² Raven et al. (2014–2015), 11, fig. 2; Raven (2020b), 62.

⁵³ No stamped mud bricks were noted as part of the wall, *in situ*.

⁵⁴ Weiss (2015), 49, also floats the suggestion that (a selection of) the wall segments may form part of a monument dating to the reign of Amenhotep II, possibly a tomb.



FIGURE 33 Large mud-brick wall (108/USC) visible in the southern section of the Leiden-Turin concession area PHOTOGRAPH BY THE AUTHOR, 2017

of Ry. The presence of his tomb strongly suggests that Ipu, perhaps Ptahemwia's successor in office, built his tomb in the same general area of the cemetery. Ipu's father, Neferhat, is also depicted on the stela, and he bears the title Lector priest of Aakheperure (the *prenomen* of Amenhotep II). The title likely references the king's temple of Millions of Years. The quarrying of limestone, at the Tura–Massara quarries, destined for this temple is recorded on a stela found at the quarry (Birch no. 2) of the Overseer of works in the temples of the gods of Upper and Lower Egypt, Minmose, dated to year 4 of the king.⁵⁵ The official, Minmose, also served Amenhotep II's father, Thutmosis III.⁵⁶ One of the temples built for Amenhotep II at Saqqara (if indeed two temples were built) might possibly be identified as a temple of Millions of Years. In this respect it is interesting to point out that another official from the reign of Tutankhamun, the General of the Army Amenemone (005/USC) also acted as an *im.y-r pr m t*3 *hw.t Mn-hpr-R^c*, Steward in the temple of Menkheperre (Thutmosis III). His tomb is today lost; however, there are strong indications that the tomb of Ry (038/USC)

⁵⁵ Harrell (2016), table 1; Ullmann (2002), 96–102; Urk. IV, 1448, 4–14.

⁵⁶ Der Manuelian (1987), 164–166; Urk. IV, 1441–1448.

was built against that of Amenemone. If this scenario proves correct, the tomb of Amenemone was built immediately west of the structure 108/USC, which we tentatively identified as a mid-18th Dynasty monument.

In connection to the temple of Amenhotep II at Saggara, we may also briefly turn to a large quartzite stela (2.85 m high) of the same king found at Memphis (Kôm el-Rabî'a).⁵⁷ The 34 lines of text carved on the stela describe one of the Asiatic campaigns of the king, and is dated to year 7 of this king. The stela was found reused as a roofing slab in the tomb of one of the 22nd Dynasty high priests of Ptah, named Sheshong (like the others a descendant of Ososkon II), located just outside the southwestern corner of the perimeter wall of the temple of Ptah.⁵⁸ It is generally assumed that the makers of the tomb removed the stela from a nearby temple structure at Memphis. The suggestion is based on a parallel stela carrying a text of the same nature found in the temple of Amun at Karnak.⁵⁹ The attribution to the temple of Ptah at Memphis is indeed convincing, the more so since the lunette depicts a mirrored image of the king offering to both Amun (on the left) and Ptah (on the right). However, the find context of the stela also opens up the possibility that the stela in fact derived from Saqqara. A number of the tombs of the 22nd Dynasty high priests were made using building materials taken from tombs-most likely tombs from Saqqara. These include the lid and bottom of the red granite sarcophagus of Amenhotep Huy [382], mayor of Memphis in the reign of Ramesses II, found reused in the tomb of Petiese,⁶⁰ an anthropoid sarcophagus of the same man found in the tomb of Harsiese,⁶¹ and four relief-decorated blocks and a lintel inscribed for the 19th Dynasty high priest of Ptah, Iy-iry, from the reign of Seti II, found reused in tomb W.⁶² The tomb of Amenhotep Huy's predecessor in office, Ptahmose (027/USC) is located halfway between the find spot of the 20 stamped mud bricks of Amenhotep II (tomb shaft of Ry, 038/USC) and the king's wall found further north. If the builders of the Third Intermediate Period (TIP) high priestly tombs at Memphis quarried this area of the necropolis for building material, they could have also taken the large stela of Amenhotep II.

⁵⁷ Badawi (1943). The stone from which the stela was made (quartzite; erroneously called *'rötlichen Sandstein'* by Badawi) was quarried at Gebel Ahmar.

⁵⁸ The tombs of the family of high priests was initially excavated, undocumented, by an anonymous inspector of the Department of Antiquities at Saqqara. The cemetery was fully excavated later, in 1940–1942, by Ahmed M. Badawi and Mustafa M. el-Amir. See Gräzer Ohara (2020), 34–35.

⁵⁹ Legrain (1903).

⁶⁰ Mit Rahineh, Mathaf Ramsis мо5, мо8: Gräzer Ohara (2020), 252–255.

⁶¹ Cairo, Egyptian Museum JE 59128: Hamada (1935), 122–131.

⁶² Anthes (1965), 79–85, pls 27a, 28, 29a, figs 7–8.

It is hoped that future archaeological work at Saqqara will further enlighten us on the nature of the structure(s) of Amenhotep II.

4.4.2 A Temple of Thutmosis IV?

Amenhotep II appears not to have been the only king of the mid-18th Dynasty who expressed special interest in the Unas South Cemetery. A limestone architrave fragment, measuring 1.8×0.9 m, bearing the *prenomen* of Thutmosis IV, *Mn-hpr.w-R^c*, was found reused as a trough in the nearby Coptic monastery of Apa Jeremias.⁶³ The trough/architrave stood in the middle of what Quibell terms the Court of Octagons (Fig. 34). Betsy Bryan suggests that the architrave formed part of a shrine dedicated to Ptah, at Memphis, and points out that the size of the preserved fragment befits a building of impressive dimensions.⁶⁴ Although not entirely impossible, a Memphite provenance seems unlikely, however. It is difficult to comprehend why the builders of the monastery would take the trouble of transporting this block all the way from Memphis, c. 3km to the east, whereas stone building materials were abundantly available close to where the monastery stood. It seems more plausible, then, that this architectural element offers the only remaining evidence for a temple built by the king at Saqqara, either on the plateau or at the foot of the escarpment. The former deserves preference, and we may hypothesise that Thutmosis IV built a structure similar to that of Amenhotep II. Like Amenhotep II, Thutmosis IV also expressed an interest in the rocky outcrop between Abusir and Saqqara,⁶⁵ and in the sphinx at Giza, where among other things he had a stela installed between its paws (the so-called dream stela).⁶⁶ That we do not have any additional material remains of this temple⁶⁷ (or any other Saqqara New Kingdom temple, for that matter) should perhaps come as no surprise, given the huge numbert of limestone blocks processed in the construction of the Coptic monastery.⁶⁸ Just the Court of Octagons alone in its ruined state still contains an impressive number of limestone blocks, and it is very unlikely that these were quarried at distant Tura-Massara. In relation to the Saqqara temples, we may also want to point out the stela which was reused as a threshold to its southern entrance (Fig. 34). This quartzite stela derives from the tomb of the

⁶³ Bryan (1991), 157–158; Quibell (1912), 3, 131, pls 1, 4, 5.

⁶⁴ Bryan (1991), 157.

⁶⁵ Yoshimura/Takamiya (2000).

⁶⁶ Brugsch (1876).

⁶⁷ Note that the Giza parallels were largely made of mud bricks, and that select parts of the structures were furnished with limestone elements, including door jambs, *lintels*, and stelae.

⁶⁸ An equally large number of limestone blocks have disappeared in the nearby lime kilns.

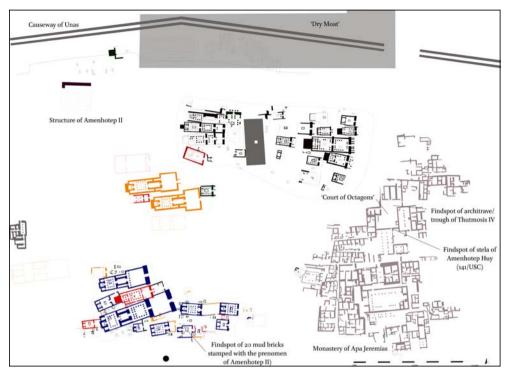


FIGURE 34 The location of the Court of Octagons in the ruins of the monastery of Apa Jeremias in relation to the New Kingdom necropolis south of the Unas causeway IMAGE BY THE AUTHOR

Chief Steward in Memphis, Amenhotep Huy (141/USC), one of Amenhotep III's top-officials in the north of the kingdom. Among a list of other things, he was responsible for the construction of the temple of Millions of Years of the king. There are strong indications that his tomb stood close to the king's memorial temple—perhaps in an area where more royal temples of the New Kingdom once stood (Chapter 6).

4.4.3 A Lost Mid-18th Dynasty Cemetery in the Former Collection of Giuseppe di Nizzoli

The royal structure(s) did not stand alone in this area of the necropolis. Welloff private individuals of the mid-18th Dynasty appear to have built their tombs there also. Yet the problem with assessing the structure and development of the cemetery through the first half of the 18th Dynasty, is that no material remains of tomb structures have been found in controlled archaeological excavations. We mainly have the incidental accounts of early-modern excavators who were exclusively interested in assembling antiquities collections of their own. Now that part of the cemetery has been excavated in modern times, we can deduce in which areas the earlier diggers operated. Museum objects assembled for some of the early 19th century private collectors can be linked to *re*discovered tombs, i.e. tombs that were unearthed in the early 19th century and subsequently lost.

Drawing on the evidence presently available to us, not all early collectors are as reliable a source. For example, the agents and diggers who provided Giovanni d'Anastasi with antiquities excavated in multiple sites across the North Saqqara plateau. Thus it is rather difficult to pinpoint where exactly his diggings were concentrated and, by extension, from whence many of the current museum objects were taken. We are on firmer ground with Giuseppe Passalacqua, whose diggers concentrated their work in the area south of the pyramid of Djoser. Indeed, all the tomb elements unearthed by them, now held in the Berlin Egyptian Museum, that can be linked to more recently excavated tombs are exclusively located in the Unas South Cemetery. The earliest dateable items from Passalacqua's collection are late 18th Dynasty, and therefore not relevant to the present section. For the earlier 18th Dynasty, we need to turn to the former collections of Giuseppe di Nizzoli, chancellor of the Austrian Consulate in Egypt from c. 1818–1827.

Nizzoli amassed three collections that he sold in Europe. The first was bought in 1820 by Ernst August Burghart on behalf of the Emperor Franz I of Austria,⁶⁹ which now forms part of the *Ägyptisch-Orientalische Sammlung* of the Kunsthistorisches Museum, Vienna. The second collection was sold in 1824 to the Grand Duke Leopold II of Tuscany (1824), and now forms part of the Museo Egizio di Firenze in Florence. The third collection was sold to the painter Pelagio Palagi (1831) and, since 1860, constitutes the core of the Egyptian collection of the Museo Civico Archeologico in Bologna.⁷⁰ The excavations carried out in spring 1826 are, for the time, well-documented, because Nizzoli's wife, Amalia Sola, directed work at Saqqara.⁷¹ She wrote in a diary form about her experiences and observation while living in Egypt. Her account was eventually

⁶⁹ Nizzoli (1841), 83–84; Hayes (1938), 12–13.

For the latest information on Nizzoli and his collections (incl. a fourth, which now forms part of the Museo Archeologico in Pavia, not relevant to the present study), see: Rindi Nuzzolo/Guidotti (2017); Rindi Nuzzolo (2016).

⁷¹ For the date, see Rindi Nuzzolo/Guidotti (2017), 356 with n. 153; Rindi Nuzzolo (2016), 287–288. It is important to add that not all objects that entered Nizzoli's collections were excavated on his behalf, however. A second means of acquiring the objects was to buy from or exchange them with other collectors, see Pernigotti (1991), 11.

published in 1841.⁷² The publication offers important information regarding the excavations 'a Saccarah, villagio situate presso l'antica Menfi'.⁷³ At the village of Saqqara she was provided with accommodation replete with house staff, and stayed there for the duration of the work, which lasted 40 days. Objects unearthed in the course of this campaign formed Nizzoli's third collection. These included a column fragment from the tomb of Amenemone (005/USC), a pilaster from the tomb of Ptahemwia (025/USC), five relief-decorated blocks from the tomb of Horemheb (046/USC), and one relief block from the tomb of Hormin (047/USC). All these tombs form part of a relatively small cluster of above-ground monuments in the Unas South Cemetery. With the re-discovery of the tomb of Horemheb in 1975 and Ptahemwia in 2007, the precise provenance of these items is now known. Thus, as far as the New Kingdom necropolis is concerned, Sola directed the excavations not too far from where she resided at Saqqara village.

One of the tombs excavated on behalf of Nizzoli before 1826 was that of Amenhotep Huy (141/USC), the chief steward in Memphis. A number of the items found at the tomb and inside the burial chamber entered the second collection sold to Florence. The items include a granite pyramidion, the limestone stela depicting Huy vis-à-vis his son, Ipy, two calcite jars, a calcite cubit measure, and a calcite model palette.⁷⁴ This important discovery is also referred to in Sola's publication.⁷⁵ Not all items found during excavation were carried off. She narrates that it was impossible to remove the stone sarcophagus of Amemhotep Huy, and that it was left behind in the burial chamber. In Section 4.4.2 we learned that another stela of Amenhotep Huy had been found reused in the monastery of Apa Jeremias, in the so-called Court of Octagons. The find of this heavy stela, repurposed as a threshold, suggests that the tomb from which it was taken, stood close by. This area, on the edge of the plateau, is locally referred to as the Ras el-Gisr, 'head of the embankment', which, in Quibell's words, is "that much-dug area on the desert edge at the end of the dyke leading from Bedrashein".76

⁷² Nizzoli (1841).

⁷³ Nizzoli (1841), 234.

⁷⁴ All these items are conveniently published together in the exhibition catalogue edited by Paola Giovetti and Daniela Picchi, *Egitto: Splendore millenario*, of the Museo Civico Archeologico, Bologna, alongside with those now held in the Rijksmuseum van Oudheden, Leiden (ex-coll. G. d'Anastasi, 1828), nos V.13–21.

⁷⁵ Nizzoli (1841), 244–245.

⁷⁶ Quibell (1908), 63. 'Much-dug' by the *fellahin* (farmers), digging for *sebakh* (soil from ancient sites, used as manure for the fields). Quibell notes that the *fellahin* are not sup-

| Collection sold | Present location | Tomb no. | Date | Name |
|--------------------|---|-------------|--------------------------------------|---------------|
| 1831 | Bologna EG 1885–1889 | 046/USC | D.18, Tutankhamun | Horemheb |
| 1831 | Bologna EG 1893 | [472] | D.18, Tutankhamun | Sobekmose |
| 1831 | Bologna EG 1944 | 047/USC | D.19, Seti 1–Ramesses 11 | Hormin |
| 1831 | Bologna EG 1945 | [419] | D.19 | Ptahhotep |
| 1831 | Bologna EG 1891 | 025/USC | D.18, Akhenaten– Tutankhamun | Ptahemwia |
| 1831 | Bologna EG 1892 | [398] | D.18, late | Paraemheb |
| 1831 | Bologna EG 3136 | [487] | D.18, Thutmosis 111 | Djehuty |
| 1824 | Florence 2610; 2567 | 141/USC | D.18, Amenhotep 111 | Amenhotep Huy |
| 1824 | Florence 2565 | [412]/[491] | D.18, Thutmosis IV– Amenhotep III | Ptahmose |
| 1824 | Florence 2584 | [409] | D.18, Amenhotep III | Ptahmay |
| 1824 | Florence 2588 | [396] | D.18–19 | Panebpahau |
| 1824 | Florence 2589 | [473] | D.18, Amenhotep 111 | Sobekhotep |
| 1824 | Florence 2593 | [454] | D.18, Amenhotep III | Hatiay |
| 1824 | Florence 2207; 2222– 2225; 2929–2937; 2788 | [487] | D.18, Thutmosis III | Djehuty |
| 1824 | Florence 2238–2239 | 141/USC | D.18, Amenhotep 111 | Amenhotep Huy |
| 1821 | Vienna ÄS 123; 178 | [383] | D.19, Seti 1 | Amenhotep Huy |

 TABLE 3
 Items from Saqqara New Kingdom tombs sold by Giuseppe di Nizzoli

The links between the items held in Nizzoli's second and third collections and the tombs re-located by modern archaeology suggest that Nizzoli exploited the same area of the plateau later supervised by his wife before 1826. These observations tentatively offer context to the items of Nizzoli's second collection now held in Florence. This collection includes a small number of items from the tombs of officials who lived before the reign of Amenhotep III (Table 3). These provide indications for the (former) presence of tomb structures built in the mid-18th Dynasty, spanning the reigns of Thutmosis III, Amenhotep II, and

posed to dig at large for *sebakh*, and, in order to control the practice, that certain sites are given over to them. At Saqqara, "the site of Ras el-Gisr has been abandoned for years to the *sebakh* industry", perhaps, Quibell suggests, in order to save the earlier monuments. For a view of the site during the inundation, clearly highlighting the dyke, see Quibell (1909), pl. 2.

Thutmosis IV. The evidence, albeit scanty, strongly suggests that these tombs stood in the Unas South Cemetery.

4.4.4 The Tomb of the Vizier Thutmosis on Saqqara's "Chain of Hills"

One item from the former collection of Nizzoli is of particular interest, because the Italian offers firsthand information about the find context (*in situ*), which is quite remarkable for the time.⁷⁷ The information pertains to the Old Kingdom inspired false-door stela of the Lower Egyptian Vizier Thutmosis [491],⁷⁸ who served under Thutmosis IV–Amenhotep III (Fig. 35):⁷⁹

Il tableau n. 1 rapressentante la porta di un tempío, fu ritrovato durante i miei scavi a Saccarah vicino a Menfi, sulla catena delle colline che dividono la sponda sinistra del Nilo, dalle sabbie dei deserti. La città di Menfi non è distante da questo luogo più d'un quarto d'ora, ed è prossima alla detta sponda del Nilo. Il detto tableau era situato in una parete di prospetto d'un tempietto rovinato, ed era alla superficie del terreno ossia della roccia.⁸⁰

The description suggests that the stela was set in a freestanding, above-ground tomb chapel that was most likely constructed of mud bricks. That Nizzoli mistook the tomb chapel for a "small temple" hints at its size, which must have been larger than the roughly contemporary small chapels known from the Teti Pyramid Cemetery (Chapter 5). The stela likely stood in or against the west wall

⁷⁷ Included at the beginning of his memoirs that, along with the catalogue of his second collection drafted by G.-B. Zannoni (who was commissioned by the Grand Duke of Tuscany Ferdinand III to inspect the antiquities prior to the possible sale), were published in the 1880 volume *Documenti inediti per servire alla storia dei Musei d'Italia*, Vol. 4, pp. 346 ff. ('Museo Nizzoli'): Nizzoli (1880).

Florence inv. no. 2565: Bosticco (1965), 39–41, no. 33. Note the large dimensions of the stela: c. 140 cm in height. The form of the stela is unmistakably Old Kingdom-inspired. The iconography of the central panel is, on the other hand, clearly contemporary New Kingdom. The motif of the priest standing before an offering table, presenting offerings to the seated deceased, is not found in the Old Kingdom.

⁷⁹ Nizzoli (1880), 371. For the stela and the link to Nizzoli's description, see Gessler-Löhr (1995), 146 with n. 82.

⁸⁰ Translation: "The tableau no. 1 representing the door of a temple was found during my excavations at Saqqarah near Memphis, on the chain of hills that divide the left bank of the Nile from the sands of the deserts. The city of Memphis is not more than a quarter of an hour from this place, and is close to the said bank of the Nile. The said tableau was situated in a wall of an elevation of a ruined small temple, and it was at the surface of the ground or of the rock."



FIGURE 35 False-door stela of Thutmosis, vizier during the reigns of Thutmosis IV and Amenhotep III, Florence, Egyptian Museum inv. no. 42565–ME2565 PHOTOHRAPH SU CONCESSIONE DEL MUSEO ARCHE-OLOGICO NAZIONALE DI FIRENZE (DIREZIONE REGIONALE MUSEI DELLA TOSCANA) of the structure. The observation that the structure stood "at the surface of the ground or of the rock" is interesting, because it reminds one of the temple wall of Amenhotep II, which was indeed built on the bedrock (see Section 4.4.1). The question is whether the tomb of the Vizier Thutmosis stood in close proximity to the temple of Amenhotep II, which, in turn, might have seen the nearby construction of a temple of his successor, Thutmosis IV, if indeed the lintel (reused as a trough in the Coptic monastery's Court of Octagons) has been identified correctly (see Section 4.4.2). It is perhaps more likely that the tomb stood further to the southeast, close to the 'head of the embankment' where Nizzoli also found the tomb of Amenhotep Huy. This is also closer to where the large quantities of mud bricks stamped with the *prenomen* of Amenhotep II were found, near structure 108/USC. This site better fits Nizzoli's description of siting the tomb structure "on the chain of hills", which might be a reference to the hills flanking the Wadi Gamal (also known as the Wadi Tabbet el-Guesh).

One of the hills flanking the *wadi* to the west, labelled *kom* Tb sw, has indeed been used as a cemetery. Burials, rock-cut tombs and above-ground superstructures dated to the late Old Kingdom–FIP and the Late Period–Greco-Roman period have been excavated there since 2000.⁸¹ No New Kingdom remains have been found there, however. Tombs dated to that period might perhaps be found on one of the hills flanking the *wadi* to the east, *kom* Tb sE. That is if we base ourselves on the information provided by the map published by Jacques De Morgan in 1897.⁸² On the hill are indicated the locations of two Old Kingdom structures (coloured red) and several structures that De Morgan dates to the New Kingdom (coloured dark green). Could these be the tombs that Nizzoli describes as being located "on the chain of hills that divide the left bank of the Nile from the sands of the deserts"? Today, there is nothing on the surface of the hills east of the *wadi* that would reinforce this suggestion.

It is not just the location of the Tabbet el-Guesh cemetery that fits the description given by Nizzoli; the FIP tomb structures also have false door stelae that might provide an indication for the architectural setting of the mid-18th Dynasty specimens. The characteristic FIP tombs are called 'house mastabas'.⁸³ The tombs' superstructures are built of mud bricks, are white plastered, and

⁸¹ Dobrev (2017); Dobrev et al. (2016); Dobrev (2000). The nomenclature to refer to the hills and *koms* follows that adopted by the French expedition of the IFAO led by Vassil Dobrev, who has been excavating the site since 2000.

⁸² De Morgan (1897). For notes on the high level of accuracy of the map, as regards the location of individual tombs (such as the 3rd Dynasty tomb of Hesi in the north of the North Saqara plateau), see Quibell (1913), 1–2.

⁸³ Parallels for these structures are found at Saqqara South and Dahshur South, see Jéquier (1929), 62, pl. 6; el-Ghandour/Alexanian (2005), 201, pl. 34a–c, respectively.

have a rectangular niche cut in their eastern side in which the false door stela is set—some with a lintel added over the stela and an offering table on the floor in front—, and have a small courtyard to the east of the structure.⁸⁴ The owners of the Tabbet el-Guesh house mastabas were priests serving in the pyramid of Pepi I, which stood nearby to the south, at the mouth of the *wadi*.⁸⁵

The combination of the cemetery location and the architectural layout of the house mastabas at Tabbet el-Guesh flags the hypothesis that the mid-18th Dynasty tomb structures were inspired by structures in the local mortuary landscape.

4.4.5 The Vizier and High Priest of Ptah, Ptahmose: The First Occupant of a New Cemetery?

A predecessor of Thutmosis in the office of northern vizier, a certain Ptahmose [418], in the reign of Thutmosis III simultaneously held office of high priest of Ptah at Memphis. He too is attested by an Old Kingdom-inspired false door stela, made of red granite (Leiden AM 1-a).⁸⁶ The stela derives from the collection of Giovanni d'Anastasi, who, as we know, was not personally involved in excavations, but mostly bought from dealers and local excavators. The exact provenance of the stela is therefore uncertain; yet a setting similar to that of the stela of Thutmosis is to be expected.

To our present knowledge, Ptahmose is the earliest New Kingdom vizier for whom a Memphite tomb can be reconstructed with certainty.⁸⁷ He is attested by a range of funerary items and tomb elements. These include, apart from the

⁸⁴ Dobrev (2017).

⁸⁵ Dobrev suggests that the FIP activities in the cemetery might possibly be connected to the presence locally of the pyramid(s) of the king(s) they served. The pyramids of most these 7th–8th Dynasty kings are as yet 'lost'. The only such pyramid known today is that of Ibi at Saqqara South: Jéquier (1935).

⁸⁶ The dimensions are 166 \times 80 cm (hxw), which is roughly comparable to the dimensions of the stela of Thutmosis.

⁸⁷ Another vizier of the same reign, Neferweben, should probably be placed after Ptahmose chronologically, see Gessler-Löhr (1995), 134–135, pl. 2.d-e. He is attested with some items derived from Memphis. His statue was found in the temple of Ptah, and the original context of the two canopic jars is unknown. For these reasons I am hesitant to include Neferweben in the list of Memphite *tomb* owners, even though the canopic jars were held in the collection of Lord Nugent, who acquired them (along with the stela of the vizier Thutmosis) during a visit to Egypt in 1844. Among the items Lord Nugent acquired in 1844 are also two canopic jars of Wesy [389], *temp.* Amenhotep III, who was a chief of bowmen of the king (*hr.y-pd.t n.y nb t;.wy*). The tombs of a number of individuals bearing the same title in the reign of Tutankhamun, and later, were built in the Unas South Cemetery, so there is a chance that the canopic jars of Neferweben, like Wesy's, were unearthed at Saqqara.

stela, the fragment of a seated statue made of limestone (Brooklyn 37.1512E)—a material one would associate with a tomb context rather than a temple context—, four canopic jars (Louvre N 2986–2989; ex-coll. E.A. Durand, 1825), a cubit measure (Leiden AD 54; ex-coll. G. d'Anastasi, 1828), and a greywacke scribe's palette (Louvre N 3026; ex-coll. Comte d'Hauterive, 1832). All these items entered the private collections at around the same time that Nizzoli excavated at Saqqara.

The central panel of his impressive stela depicts the deceased tomb owner seated at an offering table. The stela is made of granite, a hard stone quarried at Aswan in the south of Egypt. The material suggests that the stela was a gift of the king. After all, quarrying for hard stones such as granite was royal monopoly. The Old Kingdom-inspired stela, in combination with the material it is made of, provides a link to the contemporary Upper Egyptian vizier, Rekhmire. Two false door stelae occupied a central place in his rock-cut tomb (TT 100) at Sheikh Abd el-Gurna in Western Thebes. The two stelae were superimposed in the 8 m high west wall of the tomb's main corridor.⁸⁸ The lower stela, measuring just over 4 m high, is carved from the rock. The second stela was originally placed directly above the rock-cut specimen, and is now housed in the collection of the Musée du Louvre in Paris (inv. no. C 74). It is made of red granite and has approximately the same dimensions as the stela of his colleague in the north, 146×81 cm.⁸⁹ The stelae of Ptahmose and Rekhmire are strikingly similar, although various iconographic details clearly differentiate the two.

In the reign of Thutmosis III, the vizierate became a dual function. The vizier responsible for the administration of the South resided at Thebes, and the vizier of the North resided at Memphis. The fact that the two viziers of Thutmosis III who, for the first time, shared the office availed themselves of nearly identical stelae to be set in their private tombs can hardly be a coincidence. Moreover, the two viziers were not alone in having false door stelae in their houses of eternity. The king, too, had a similar monument made for his temple of Millions of Years, located on the western bank of the Nile at Thebes on the edge of the floodplain opposite the cemetery of Sheikh Abd el-Gurna. The large stela had been removed long ago for reuse elsewhere in Western Thebes, and it has recently (2020) been re-installed against the westernmost wall of the structure.⁹⁰

⁸⁸ Davies (1943).

⁸⁹ Pierret (1878), 11.

⁹⁰ Blog-post of the Thutmosis III Temple Project, 28.12.2020, https://thutmosisiiitempleproje ct.org/2020/12/28/estela-tutmosis-iii/, last accessed on 02.02.2222. The stela had been taken away in antiquity when in the Roman Period it was reused in Medinet Habu.

Unfortunately nothing is known about the architectural context of Ptahmose's stela, nor do we know anything about the spatial context in which the tomb stood. Yet the parallel offered by the tomb of Rekhmire invites us to have a closer look at the location selected for the tomb, and the spatial relationship to the king's temple of Millions of Years. Rekhmire clearly selected a spot that offered a direct visual link to the monument of the king he served. Such spatial relationships are not at all uncommon. To the contrary, the location of the tombs of certain officials were very deliberately selected in order to emphasise their relationship to the king.⁹¹ With a total lack of archaeological evidence for Memphite temples of Millions of Years, it is difficult to ascertain a connection between the royal temples and the private necropolis(es) as observed in Thebes. However, as we will further explore in Chapter 6, all the available information leads us to hypothesise precisely the same landscape setting. Thus, the tomb of Ptahmose, whatever form it may have had, was probably sited at such a place where it created a visual link to the temple of Millions of Years of Thutmosis III. The latter temple is known from textual sources, perhaps most significantly in the present context from the titles held by the army general Amenemone (005/USC). He served in the reigns of Tutankhamun–Horemheb, but held the office of *im.y-r pr m t*; *hw.t Mn-hpr-R*^c, 'steward of the temple of Menkheperre', a royal monument that was already c. 100 years old when he held the title.

4.4.6 The Vizier Thutmosis

The successor of Ptahmose in the office of vizier of the north was yet another man named Thutmosis [492], who is dated to the reign of Amenhotep II.⁹² He is known from a stela held in the collection of Lord Nugent, acquired in Egypt in 1844. The item's present location is unknown. The limestone stela is round-topped and so differs from that of both his immediate predecessor and successor in office. The scene in the upper register of the stela depicts Thutmosis, wearing the two-row Gold of Honour, seated at an offering table, while his son, the *w*'b *n*.*y Pth*, '*Wab* Priest of Ptah', Amenhotep, faces him from across the offering table, raising his arm in a gesture indicating speech.

The form of the stela suggests that its architectural setting differed from that of the viziers before and after him, who both had a rectangular false door stela. The stela may have stood against the west wall of a chapel with a vaulted roof. If indeed the case, the measurements of the stela (c. 70×40 cm) point to a rather modestly sized chapel.

⁹¹ See most recently Jiménez Higueras (2020), 171–210.

⁹² Gessler-Löhr (1995), 143, pl. 5b; Blackman (1917), 40-41, pl. 10.2.

The mid-18th Dynasty owners of tombs in the Unas South Cemetery are listed in table 4.

| Tomb no. | Date | Name | Titles |
|----------------|--|------------------------|--------------------------------------|
| [418] | Thutmosis 111 | Ptahmose | Vizier, High priest of Ptah, etc. |
| [491] [492] | Thutmosis IV–Amenhotep III Amenhotep II | Thutmosis Thutmosis | Vizier Vizier, etc. |

 TABLE 4
 List of tomb owners in the Unas South Cemetery, mid-18th Dynasty

4.5 The Expanding Cemetery in the Reign of Amenhotep 111

The available archaeological evidence for burials in the Unas South Cemetery dated to the reign of Amenhotep III is presently still very limited. Yet there are indications for the erstwhile use of this part of the plateau in the reign of Amenhotep III. In addition to the archaeologically attested burials, two key figures in the 19th century exploration of the North Saqqara plateau concentrated their work on the area south of the pyramid of Djoser: Giuseppe di Nizzoli and Joseph Passalacqua. Objects and tomb elements held in their collections, now housed in museum collections in Florence and Berlin, respectively, include items dated to the reign of Amenhotep III. These items can, with some caution, be ascribed to the Unas South Cemetery.

4.5.1 Pit-Burials Marked by an Above-Ground Structure

The earliest archaeologically attested and well-documented burials are two pit graves dated to the reign of Amenhotep III, excavated south of the tomb of Horemheb (046/USC) (Fig. 36).⁹³ The two pits contained one individual each. The individual interred in pit grave 048/USC lay in a gabled rectangular wooden coffin, and the individual interred in pit grave 083/USC lay in a wooden anthropoid coffin. Both graves were marked above ground by a slab of limestone that stood vertically at the grave's head end. The head stone of burial 048/USC was supported by a platform made of chunks of limestone and mud bricks that was

⁹³ Raven et al. (2011b), 39, 76-81.

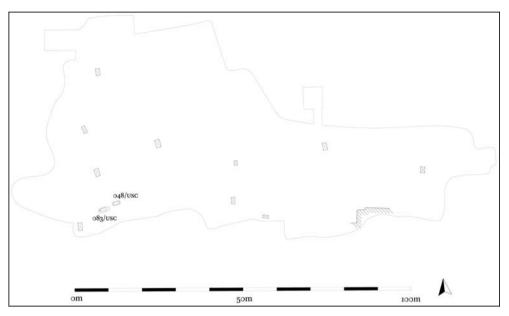


FIGURE 36 Unas South Cemetery, Leiden-Turin concession area: pit-burials, *temp*. Amenhotep III IMAGE BY THE AUTHOR

plastered over (Fig. 37). The headstone stood vertically against the platform's west face to a height of c. 70 cm. The upper surface of the plastered mud-brick platform was shaped so as to serve as a receptacle of offering goods, such as food, libation, or perhaps burning incense.⁹⁴

The title associated with the individual buried in pit grave o83/USC was that of *hr.y sdm-rš*, Chief servant (burial 99/5). This burial was found undisturbed, and the mummy of a 30–40 year-old male was still adorned with various items, including a bronze signet ring and heart scarab with remains of a pectoral, and the individual's head still rested on a wooden headrest. The burial was positioned directly opposite a niche made in the south exterior wall of Horemheb's tomb, replete with limestone threshold.⁹⁵ The recessed niche served to hold a round-topped stela. This stela was not recovered during excavation, however. The excavators tentatively suggest that the niche may have held a stela ded-

⁹⁴ The archaeological report makes no mentions of possible such residues, and discusses the structure only superficially. Additional information pertaining to the 'superstructures' of these pit-burials, including precise measurements and stratigraphic observations, were recorded in the 1999 Field Notebook RMO–UL expedition (New Kingdom Necropolis, Saqqara) of René van Walsem, whom I thank for sharing this information with me.

 $^{95 \}qquad \text{Raven et al. (2011b), 34 and fig. I.15: niche 99/2, measuring 45 \times 37 \times 12 \, \text{cm} \, (h \times w \times th).}$



FIGURE 37 Pit-burial of Hesynebef (048/USC) marked above-ground by a headstone supported by a built platform PHOTOGRAPH COURTESY OF THE RIJKSMUSEUM VAN OUDHEDEN, LEIDEN

icated to the chief servant buried in this pit grave. If such were the case, the stela could have only been mounted in the wall long after the individual had been buried, because Horemheb started construction of his tomb in the very early years of Tutankhamun's reign—in other words, at least 20 years after the pit for o83/USC had been dug. So, if the stela recess is to be associated with a burial predating the building of the tomb of Horemheb, it tells us something about the long-term attention the pit grave received from the living.

It is currently impossible to determine whether the two burials formed part of a larger cemetery composed of relatively modest tombs equipped for the socalled 'lower classes', although it would be remarkable if this were not the case. It would indeed be more exceptional if the two pit burials proved to be isolated cases. It has been suggested that later development of the cemetery, which saw the introduction of more monumental structures, obscured or even completely erased all traces of this earlier phase of use.⁹⁶ It is equally well possible that these pit graves represent the northernmost extent of a more elaborate ceme-

⁹⁶ Even so, it is remarkable that traces of a pre-existing cemetery of pit graves survived underneath the more monumental tomb structures built in the Teti Pyramid Cemetery (Chapter 5). If a comparable situation had indeed existed in the Unas South Cemetery, one would expect that the long-term excavations in this area (since 1975) had found evi-

tery composed of such graves. Whichever of the two scenarios were the case, it is noteworthy that the modest and rather fragile above-ground platform of 048/USC remained intact, in spite of the large-scale construction works on the tomb of Horemheb at a distance of only 53 cm to the north.

4.5.2 Indications for the Architectural Form and Layout of Tomb Chapels: The Stela of Hatiay

With a complete lack of archaeological remains to inform us about the architectural form and layout of more substantial tomb chapels in this cemetery dated to the reign of Amenhotep III, we need to turn to the leads offered in funerary iconography. The single tomb stela to lift the veil somewhat for us is today housed in the collection of the Museo Egizio in Florence (inv. no. 2593) (Fig. 38). It was excavated on behalf of Nizzoli, and sold in 1824. The stela's pedigree suggests that the tomb was located in the Unas South Cemetery, the area extensively explored by Nizzoli. The suggestion is further strengthened by the high-ranking title held by the stela owner. The object was made for Hatiay [454], an overseer of the cattle of Amun (*im.y-r ih.w n.w Imn*). The tombs of at least twelve officials with the same title are known through their tomb elements. These all point to a tomb located in this area of the necropolis, spanning the late 18th Dynasty until the end of the reign of Ramesses 11.97 Hatiay represents the first (known) overseer of cattle of Amun who built a tomb in the Memphite necropolis.⁹⁸ His successor in office would have been Iniuia (009/USC), who is dated to the late Amarna and immediate post-Amarna period. Horemheb (046/USC) built his tomb immediately north of Iniua's. The tomb chapel of Hatiay should probably be sought further to the south.

The stela of Hatiay is round-topped. The protruding frame is inscribed with two offering formulae, and the central panel is divided into two registers, showing scenes carved in sunk relief. The scene in the upper register depicts Hatiay standing in adoration before the gods Re-Horakhty and Osiris, an early expression of the parallelism between Re and Osiris in private tomb iconography.⁹⁹ For the purpose of this study, let us shift focus to the scene in the lower register. It depicts the owner kneeling before a tree goddess. Hatiay's *ba*, depicted

dence for such burials. In the area covered by the monumental tombs, no such evidence has yet been found, however.

⁹⁷ Staring (2014–2015), 55–63.

⁹⁸ The name of the god, *Imn*, is consistently erased where it is mentioned in the title of Hatiay (three times).

⁹⁹ On this topic, and in relation to the Memphite necropolis, see e.g., Weiss (2017); Gessler-Löhr (2012), 166–167; Van Dijk (1996).

CHAPTER 4



FIGURE 38 Round-topped stela of Hatiay, the overseer of cattle of Amun in the reign of Amenhotep III, Florence, Egyptian Museum inv. no. 42593– ME2593 PHOTOGRAPH SU CONCESSIONE DEL MUSEO ARCHEOLOGICO

NAZIONALE DI FIRENZE (DIREZIONE REGIONALE MUSEI DELLA TOSCANA)

as a human-headed bird with arms, is positioned behind him atop a structure that could be identified as the façade of his tomb chapel. It is a rectangular superstructure surmounted by a torus moulding and cavetto cornice. One may argue that the form of the façade is rather generic, and that the representation is not necessarily true to nature. Still, the depiction closely resembles the sort of tomb chapels excavated in the Teti Pyramid Cemetery (Chapter 5).¹⁰⁰ Thus, the structure's façade depicted on the stela of Hatiay presumably represents his tomb, from which his *ba* has just come forth by day in order to receive food and drink from the tree goddess. The form of the stela, roundtopped, suggests that it stood in a chapel with a vaulted roof, set against the west wall. The semi-circular form of the vaulted roof is graphically illustrated in the contemporary stelae of Nebneteru [437] (Leiden AM 8-b; see Fig. 72) and Mahu (218/TPC; Cairo JE 33256), for example. In both cases, the 'lunette' is positioned atop the naos-shaped rectangular stela that is surmounted by a torus moulding and cavetto cornice. The latter stela was found *in situ* by Victor Loret a the mud-brick tomb chapel located in the Teti Pyramid Cemetery. The provenance of the former is unknown, although all indications point to the same cemetery north of Teti's pyramid. The stela depicts the tomb owner flanked by his wife and mother emerging from the chapel, leaving it by day in order to receive offerings. Thus essentially, the stela of Nebneteru illustrates a theme very similar to that illustrated in the lower register of the stela of Hatiay. The form and iconographic layout of the stela of Hatiay-roundtopped with a protruding frame inscribed with two offering formulae, and the central panel divided into two registers, showing scenes carved in sunken relief—finds a parallel in the contemporary stela of Amenma (214/TPC; Berlin ÄM 7320), guardian of the house (palace) of His Majesty, and Sa [464] (Berlin ÄM 7272), scribe of documents of the chief steward.¹⁰¹ Lepsius found the former stela in situ in a small chapel made of mud bricks, located in the Teti Pyramid Cemetery. The provenance of the latter stela is not known. However, given the stela's date, the chief steward mentioned in the title, albeit unnamed, can probably be identified as Amenhotep Huy (141/USC), whose tomb stood in the Unas South Cemetery. The comparisons between the stelae deriving from the Teti Pyramid Cemetery and the Unas South Cemetery (Table 5) indicate that, in the reign of Amenhotep III, the architectural form and layout of tomb

¹⁰⁰ Similar such tomb chapels are also known from early New Kingdom cemeteries elsewhere in Egypt, including Thebes, where early examples are dated to the 17th Dynasty. See e.g., Galán/Jiménez-Higueras (2015); Polz (2007), 231–245.

¹⁰¹ The protruding frame contains no inscriptions.

| TABLE 5 | List of stelae derived from tombs in the Unas South Cemetery and Teti Pyramid Cemetery, late |
|---------|--|
| | 18th Dynasty, <i>temp</i> . Amenhotep 111 |

| Tomb no. | Museum inv. no. | Stela dimensions | Tomb owner | Title(s) |
|--------------|-----------------|------------------|------------|---|
| 214/TPC | Berlin ÄM 7320 | 83×50×15 cm | Amenma | Guardian of the House of the King |
| 218/TPC | Cairo JE 33256 | 112×73 cm | Mahu | Chief Guardian of the Treasury of Memphis |
| [437] (TPC?) | Leiden ам 8-b | 102×63×32 cm | Nebneteru | Scribe of the Treasury |
| [454] (USC?) | Florence 2593 | 81×47 cm | Hatiay | Overseer of Cattle [of Amun] |
| [464] (USC?) | Berlin ÄM 7272 | 93×61.5×11.5cm | Sa | Letter Scribe of the Chief Steward of the King |

superstructures in both cemeteries were to a certain extend comparable. The social standing of the tomb owners differed, however, as is discussed in Chapter 5.

4.5.3 The Burial(s) of an Influential Memphite Family

The evidence for mid-18th Dynasty tombs in the Unas South Cemetery thus far explored in this study, suggests that these clustered in the south end of the cemetery. The few tombs identified for this period were made for viziers and high priests of Ptah, and date to the period between the reigns of Thutmosis III and Amenhotep III. Much of the evidence for the suggested location of the tombs and architectural setting of the stelae revolved around the Lower Egyptian Vizier Thutmosis [491], owner of stela Florence 2565. This vizier offers a link to the ensuing reign of Amenhotep III, because he was the father of Ptahmose [412], high priest of Ptah,¹⁰² and Meryptah [429], steward in the temple of Amenhotep III. The family relations are based on the following two items:

Stela Florence 2565

The central panel depicts the High Priest of Ptah, Ptahmose, standing at an offering table before his seated father, the Vizier Thutmosis. Ptahmose is imme-

¹⁰² Raedler (2011), 138, table 1, refers to him as 'Ptahmose the elder', son of the Vizier Thutmosis, and suggests that he is perhaps to be identified with Ptahmose II of Maystre (1992), i.e. the high priest during the reign of Thutmosis IV.



FIGURE 39 Fragment of the upper part of the stela of Meryptah, Leiden, National Museum of Antiquities AP 11 PHOTOGRAPH COURTESY OF THE RIJKSMUSEUM VAN OUDHEDEN, LEIDEN

diately recognisable as a high priest, as he wears the leopard skin and the characteristic side lock of hair. The column of text below his figure identifies him with the titles *im.y-r hm.w-ntr n.w Šm^r.w Mh.w sm wr-hrp-hmw.w*, Overseer of priests of Upper and Lower Egypt, *Sem* and High priest of Ptah. It thus follows that Ptahmose held the highest priestly office in the temple of the Memphite city god, Ptah, already at a time when his father held office as vizier of the North. The Thutmosis–Ptahmose family must therefore have been among the most influential at Memphis. The next item further reinforces this image.

Stela fragments Leiden AP 11 $(84 \times 95 \times 30 \text{ cm})$ and London, Petrie Museum UC 14463 $(80.3 \times 55 \times 9 \text{ cm})$ (Fig. 39).¹⁰³

¹⁰³ The join between the Leiden and London fragments was first made by Bosse-Griffiths (1955).

This naos-shaped stela is now broken in at least four pieces, one of which is lost. The upper part of the stela came to Leiden as part of the collection of Giovanni d'Anastasi (1828). Presumably, the agent(s) working on behalf of d'Anastasi left the fragments of the lower part of the stela at Saqqara, if indeed seen at the time, and took only the more 'interesting' fragment with the halfsculpted figures for inclusion in the private collection. The London fragments were bought in 1913 by University College, and previously formed part of a teaching collection of William Matthew Flinders Petrie (1853–1942).¹⁰⁴ It is not entirely clear how he came into possession of the fragments. It would seem that Petrie either found them at Saqqara—even though he did not excavate there—,¹⁰⁵ or bought them from dealers. The Leiden and London fragments do not join directly; a strip of c. 12 cm is missing, depicting a mirrored offering scene in sunk relief. The complete stela measured c. 176.3 cm in height, larger than any of the known Memphite tomb elements known to have been made up to that date.

The fragment of the upper part of the stela is of special interest, because it depicts a sort of 'family portrait'. Five individuals carved as half statues are represented as if exiting the naos.¹⁰⁶ The individuals are all identified through short lines or columns of text carved on their garment. They are, from left to right:

mw.t=f nb.t pr T3.wy m3^c.t-hrw nb.t im3h

His mother, Lady of the House Tawy, true of voice, possessor of reverence.

s; im.y-r niw.t tʒ.ty Dhw.ty-ms hm-ntr im.y-r pr n.y tʒ hw.t Nb-m3^c.t-R^c mr.y-Pth [m3^c-hrw]

Son of the Vizier Thutmosis, the Priest and Steward of the Temple of Nebmaatre, Meryptah [true of voice].

¹⁰⁴ Stewart (1976), vii.

A photograph now kept in the Griffith Institute in Oxford shows that Petrie in 1881–1882 found in the sand the naophorous statue of Ptahmose (027/USC), now held in London, British Museum EA 1119: Málek (1987).

¹⁰⁶ Their action of going out in order to receive offerings (note that they are standing positioned on an offering mat) links to the text carved along the top of the cavetto cornice, which is an Appeal to the Living, inciting those passing by the tomb to recite an offering.

s; im.y-r niw.t t3.ty Dhw.ty-ms sm wr-hrp-hmw.w Pth-ms m3'-hrw

Son of the Vizier Thutmosis, High Priest of Ptah, Ptahmose, true of voice.

prr.t nb.t hr wdh.w n.y Wnn-nfr n k3 n.y t3.ty Dhw.ty-ms m3 [-hrw]

All that which comes forth upon the offering table of Wennefer for the *ka* of the Vizier, Thutmosis, true of voice.

wr-hrp-hmw.w Pth-ms s; hm-ntr Mn-hpr

High Priest of Ptah, Ptahmose, son of the Priest Menkheper.

The stela is centred on the two brothers, sons of the Vizier Thutmosis who officiated in the reigns of Thutmosis IV–Amenhotep III. The offering formulae carved on the lintel and jambs are distributed equally between Ptahmose and Meryptah. The Appeal to the Living carved along the top of the cavetto cornice and the text carved over the seven lines in the lower part of the stela, on the other hand, centre solely on Meryptah. This son of Thutmosis served as high priest and steward in the Memphite temple of Millions of Years of Amenhotep III.¹⁰⁷ This temple was constructed under the supervision of the Chief Steward in Memphis, Amenhotep Huy (141/USC), in the third decade of Amenhotep III's reign.¹⁰⁸ It is quite likely that the tomb(s) of the brothers Meryptah and Ptahmose stood in close proximity to that of Amenhotep Huy.

The third high priest represented in the stela, Ptahmose [413] son of the priest Menkheper, likely succeeded Ptahmose, son of Thutmosis, as high priest of Ptah at Memphis. He might be the priest offering to the two seated individuals (also priests, as can be deduced from the tails of their leopard skins) sitting back to back in the scene underneath the 'family portrait', now largely lost. Ptahmose is otherwise known only from a block statue now held in Florence (inv. no. 1790), dedicated by the High Priest of Ptah, Pahemneter, the son of Mahu(y), who held office in the 19th Dynasty. The father of Ptahmose, Menkheper, might be the same man as the owner of stela Leiden AP 53 [423].¹⁰⁹ This stela, which dates to Thutmosis IV–Amenhotep III, identifies him as *im.y-r pr n.y tj.ty*, steward of the vizier. The Lower Egyptian vizier whom he served is not mentioned by name. Yet the date of the stela would strongly suggest that

¹⁰⁷ Pace Stewart (1976), 26–27, who states that it refers to the king's Theban temple.

¹⁰⁸ For the date of the temple's construction, see: Murnane (1998), 213.

¹⁰⁹ Limestone, 72×56×12 cm; ex-coll. G. d'Anastasi, 1828. Boeser (1913), 2, no. 3, pl. 14.

it was Thutmosis [491].¹¹⁰ The scene in the lower register of stela Leiden AP 53 offers support to this identification, because it links Menkheper's social circle to the Memphite temple of Millions of Years of another king, Thutmosis III. The scene depicts two couples seated at a single offering table. They are Thutmosis, the *idnw n.y pr Mn-hpr-R^c*, 'deputy of the temple (*lit.* house) of Menkheperre (Thutmosis III)' and his wife Mahu; and Amunemmeruef, another deputy of the temple of Menkheperre, with his wife Ir. The precise nature of their relationship to Menkheper is unknown.

4.5.4 Development towards Monumental Tomb Architecture

The reign of Amenhotep III witnessed a development towards monumentalising tomb architecture. The evidence mainly revolves around the inscribed and decorated stone elements deriving from the tomb of the High Priest of Ptah, Ptahmose [412], just discussed, and the Chief Steward of Memphis, Amenhotep Huy (141/USC). The latter tomb was excavated in the 1820s, when items entered the collections of various Europeans including d'Anastasi and Nizzoli. Although its exact location has subsequently been lost, the description given by Nizzoli (see Section 4.4.3) combined with the find-spot of a tomb stela reused in the monastery of Apa Jeremias (Fig. 34)¹¹¹ strongly suggests that it must be sought in this part of the necropolis. Whether we should imagine it as a completely freestanding structure or as a rock-cut tomb (which may have had a freestanding part added to it), cannot be ascertained. The fact that no relief-decorated blocks deriving from the tomb are known today,¹¹² provides an indication that it differed somewhat from the so-called temple-tombs so wellknown from the (post-)Amarna period at Saqqara.

4.6 The Amarna Period

The Amarna period refers to events that took place in the reign of king Akhenaten.¹¹³ The first archaeologically attested, substantial tomb structures in this part of the North Saqqara plateau date to the Amarna period, more specifically the early years of the 17-year reign of King Amenhotep IV/Akhenaten (Fig. 40; Table 6). The evidence revolves around the tombs of two Memphite officials, Mery(ty)neith alias Meryre (032/USC) and Ptahemwia (025/USC), located on

¹¹⁰ Giovetti/Picchi (2015), cat. v.12.

¹¹¹ Excavated by Quibell, see Quibell (1912), plate 84. See also Youssef (2017), 70–78, pl. 55.

¹¹² The exception might be the fragment of a relief-decorated block of limestone seen on the art market: Pasquali (2012), 133–138.

¹¹³ Bělohoubková et al. (2021).

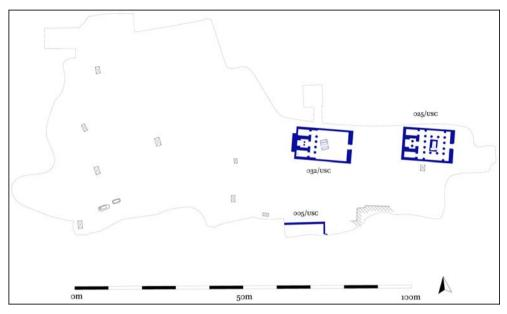


FIGURE 40 The Unas South Cemetery, Leiden-Turin concession area, in the late 18th Dynasty reign of Amenhotep IV/Akhenaten. IMAGE BY THE AUTHOR

| TABLE 6 List of tomb owners in the Unas South Cemete period | | | ry, late 18th Dynasty, Amarna | |
|---|---|--------------|--|--|
| Tomb no. | Date | Name | Titles | |
| 025/USC | Amenhotep IV/Akhenaten– Tutankhamun, early | Ptahemwia | Royal butler, etc. | |
| 032/USC | Amenhotep IV/Akhenaten– Tutankhamun, early | Meryneith/re | Steward of the temple of Aten in Akhetaten (and) Memphis, Greatest of seers of the Aten, etc. | |

the eastern extent of the current Leiden-Turin concession area. To the south, one more structure may date to this period. It has not been indicated on the plan of the Unas South Cemetery, because no trace of its superstructure has yet been observed. Only its substructure was seen through an opening made by (ancient) robbers when the burial complex of *NN* (082/USC; see Fig. 46) was

recorded in 2013.¹¹⁴ The pottery observed (but not closely studied) in the burial chamber of the neighbouring tomb to the south suggests its early date.¹¹⁵

The tombs of Meryneith and Ptahemwia have been fully excavated and published. The two structures share roughly the same plan, although the tomb of Meryneith/re is slightly larger. Its plan was adapted in the immediate post-Amarna period, as is discussed further below. The two tombs represent the earliest archaeologically attested examples of what is often referred to as the 'typical' Memphite temple-tombs. Their architectural lay-out includes a pylonshaped entrance gateway, pillared courtyard and three chapels in the west. The central chapel is divided in two by means of screen walls. A stela was originally set in or against the west wall of the inner chapel, although the stelae of neither of the two has survived.

The lives and careers of the two tomb owners have been extensively covered in publication, so we need not dwell on this subject too long. Meryneith was a senior administrator of the temple of Aten at Memphis. He is the only known bearer of the title steward of the temple of Aten (*im.y-r pr n pr Itn*), an office he attained somewhere between regnal years 5 and 8 of Akhenaten. The period during which he held the office coincided with the establishment of the Memphite Aten temple. Since Meryneith also bore the title of overseer of works, he may have been responsible for managing the construction of the temple. The political situation of the time impacted on the life of both Meryneith and his Memphite tomb. When Amenhotep IV/Akhenaten established a new capital at Akhetaten (Tell- el-Amarna) in Middle Egypt, Meryneith, who changed his name to Meryre (probably a better fit for a high priest of the new state god), moved southwards, too. Thus, between year 9 of Akhenaten and years 1-2 of Tutankhamun, Meryneith additionally held office as the greatest of seers of the Aten in the temple of Aten (wr m3.w n p3 'Itn m pr 'Itn), at Memphis and at Akhetaten. Meryre also took up residence at the newly-founded city in Middle Egypt, possibly soon after its establishment in year 5 of the king. He also started constructing a more permanent house there, namely a new rock-cut tomb, numbered TA 04, known as the tomb of Meryre 1.¹¹⁶ Construction probably started at around year 9–10 of Akhenaten. Despite the 7 or 8 years that could potentially have been spent on its construction, the tomb was never finished. When under Tutankhamun the new capital was abandoned in favour of Mem-

¹¹⁴ For the underground chambers of NN (082/USC), see Raven (2020), 58-61.

¹¹⁵ I should like to thank Barbara Aston for sharing these observations with me. The chamber of the southern tomb was not further explored by the Leiden expedition, and the robbers' hole was bricked up and closed.

¹¹⁶ Davies (1903).

phis, Meryre returned northward.¹¹⁷ He resumed work on his Saqqara tomb, became the high priest in the Memphite temple of Neith, and changed his name back to Meryneith. His return to Saqqara did not simply result in a continuation of the tomb building project according to the original plan. Instead, he took the opportunity to implement some architectural changes. For example, two additional chapels were built in the east part of the tomb, thereby also creating an entrance porch. This phase also saw the creation of a true peristyle courtyard. The north and south walls of the courtyard were provided with a limestone revetment bearing relief decoration. Before the move to Amarna, only the westernmost part of the tomb and the thicknesses of the entrance doorway had been decorated.

The style observed in the decoration programme of the tomb of Ptahemwia, a royal butler (*wb; nsw*), also suggests that work was carried out in both the early years of Amenhotep IV and in the immediate post-Amarna period.¹¹⁸ Much of the relief decoration had been executed before the end of the Amarna period. Only the panels on the eastern doorjambs of the courtyard, depicting the seated tomb owner, were made in the reign of Tutankhamun. The fact that decoration had progressed further in his tomb than in Meryneith's, suggests that work on its construction had started before his peer came to the plateau and selected a plot of land to the west. It suggests that Ptahemwia may have started construction of his tomb before Meryneith did. The advanced stage of carving the relief-decoration may also explain why the tomb's plan was not changed, like observed in the tomb of Meryneith.

4.7 Post-Amarna Period: Reign of Tutankhamun

On present evidence, the reign of King Tutankhamun marked a period of considerable growth of the cemetery (Figs 41, 43–44, 46; Table 7). This development is not only attested archaeologically (i.e. by means of actual excavated tombs), it is also reflected in the number of de-contextualised tomb elements now held

Ipy [372], the son of Amenhotep Huy (141/USC), who succeeded his father as chief steward in Memphis, made the same itinerary as Meryneith/re, see Pasquali/Gessler-Löhr (2011), 287–296. His tomb is today lost, much like his father's.

¹¹⁸ Ptahemwia has not been identified as one of the tomb owners at Amarna, although this does not necessarily imply that that he did not move there, or indeed started construction of a tomb at the city's necropolis. The presently available evidence just does not allow us to identify him there.

| Tomb no. | Date | Name | Titles |
|----------|--|-----------|--|
| 005/USC | Tutankhamun | Amenemone | General of the King, Steward in the tem- ple of Thutmosis 111, etc. |
| 009/USC | Amenhotep IV/Akhenaten, late–Horemheb | Iniuia | Overseer of Cattle of Amun, Steward in/of Memphis, etc. |
| 017/USC | Tutankhamun | Pay | Overseer of Cattle of Amun-Re, Over- seer of the Royal Household of Mem- phis, etc. |
| 028/USC | Tutankhamun–Horemheb | Maya | Overseer of the Royal Treasury, Overseer of Works in All Monuments of the King, etc. |
| 038/USC | Tutankhamun | Ry | Chief of Bowmen, Overseer of Horses, etc. |
| 039/USC | Tutankhamun | Ramose | Deputy of the Army, Chief of Bowmen of the King, etc. |
| 046/USC | Tutankhamun | Horemheb | Commander-in-chief of the Army, Regent, etc. |
| 082/USC | Tutankhamun | NN | ? |

TABLE 7 List of tomb owners in the Unas South Cemetery, late 18th Dynasty, post-Amarna period

in public and private collections around the globe. As a counter argument, one could argue that the early 19th-century excavators mainly happened to work in the areas of the cemetery that held tombs of this very period. However, since elements derived from tombs dated to other periods of the New Kingdom are also represented in museum collections, we may assume that the early excavators covered the cemetery rather evenly. Thus, the museum items can be considered representative of the actual situation at New Kingdom Saqqara.

The increase in the number of tomb elements dated to the late 18th Dynasty more generally also hints at a significant change in the concept and architectural lay-out of the tombs. We have observed that this process started in the second half of the reign of Amenhotep III, and materialised in the archaeolog-ical record in the reign of AmenhotepIV/Akhenaten.

The accelerated growth of the cemetery at this time is intimately linked to the fate of the short-lived capital Akhetaten (Tell el-Amarna) in Middle Egypt. This city entered a process of abandonment early in the reign of Tutankhamun. Among the owners of rock-cut tombs east of the city we encounter some officials who, at some point, had also started to construct tombs in the necropolises of Thebes¹¹⁹ and Memphis. Those officials who moved north to Memphis had to start construction of their tombs all over at Saqqara, as in the case of May(a). He had a tomb under construction at Amarna (TA 14, south group), and upon moving north, he started (and completed) a tomb at Saqqara: (028/USC). Others continued their previously suspended work at Saqqara, such as observed with Meryneith/re (032/USC), who had a nearly-finished a tomb at Amarna (TA 04, north group).

Thus, early in the reign of Tutankhamun, work in the tombs of Meryre (who changed his name back to Meryneith) and Ptahemwia resumed. The latter merely finished decoration in the eastern part of the tomb, while the former made some changes to the architecture.

4.7.1 The Tomb of Iniuia

The first new tomb in this area after Akhenaten appears to be that of Iniuia (009/USC) (Figs 41-42). It looks as if he started construction of his comparably modest tomb late in the Amarna period. The tomb stela set against the west wall of the inner chapel identifies him as a scribe of the treasury of silver and gold of the Lord of the Two Lands (sš pr-hd n.y hd-nbw n.y nb t3.wy). The title of 'scribe' may possibly obscure a more elevated office in the state treasury. The style observed in the relief decoration of the inner chapel certainly 'leans' against the Amarna art. However, since the accompanying inscriptions additionally identify Iniuia as an overseer of cattle of Amun (*im.y-r ih.w n.w Imn*), a date in the second half of the reign of Akhenaten seems out of the question. One of the scenes on the interior walls of the inner chapel forge a link to the tomb of Meryre I at Amarna (TA 04).¹²⁰ The scene depicting Iniuia supervising the unloading of amphorae from boats, on the north wall of the chapel, was inspired by a scene centred on the king (Akhenaten) visiting the Aten temple at Akhetaten as depicted in the Amarna tomb of Meryre. The link opens up the possibility that relief-decoration in both tombs was made by the same conceptual artists or sculptor, although the hypothesis needs further exploration. If such were indeed the case, one could also hypothesise that the same artists continued work in the Memphite tomb of Meryneith. In light of that possible scenario, it warrants noting that on stylistic grounds the reliefs in the tomb of Iniuia would seem to predate those in the tomb of Meryneith, Phase 2.

¹¹⁹ The royal butler and god's father, Parennefer, had a tomb in the Asasif (TT 188), constructed in the early years of King Amenhotep IV/Akhenaten, and a rock-cut tomb at Akhetaten (TA 07). See Kampp (1996), 475–478 and Davies (1908b), respectively.

¹²⁰ Staring (2021a), 58–61, figs 19–20.

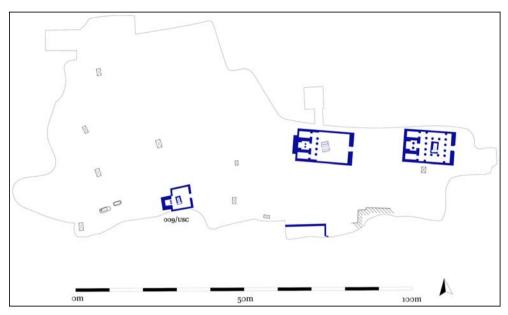


FIGURE 41 The Unas South Cemetery, Leiden-Turin concession area, in the late 18th Dynasty, late Amarna/immediate post-Amarna period IMAGE BY THE AUTHOR



FIGURE 42 Tomb of Iniuia (009/USC) after excavation in 1993, facing north-east photograph courtesy of the egypt exploration society/rijksmuseum van oudheden, leiden

The tomb of Iniuia was also decorated in at least two stages, possibly three. The second phase of decoration coincided with a change in the architectural lay-out of the tomb. The interior walls of a second, vaulted chapel, situated in the northwest courtyard, contains decoration painted on a mud layer.¹²¹ The style of the figures represented on the walls differs from those in the west chapel, and suggest that these were added later in the reign of Tutankhamun. In order to make place for the new chapel, part of the north wall of the court-yard and the north slope of the pyramid enveloping the first, western chapel had to be removed. One wonders why the architect chose to construct this chapel largely within the confines of the existing structure, which necessitated the removal of portions of the mud-brick structure. If we take the tomb out of isolation, and view it in spatial context, it becomes clear this had to do with the presence of the tomb of Horemheb, which, in the meantime, was under construction at less than 2 m to the north.

The style of the relief-decoration in the entrance doorway to the courtyard of Iniuia's tomb also points to a date later in the reign of Tutankhamun or Ay.¹²² Here, Iniuia bears the additional title of (great) steward of/in Memphis (*im.y-r pr m/n.y Mn-nfr*). He likely succeeded Ipy [372] in this office, who was the son of Amenhotep Huy (141/USC). The title of steward is also recorded on the two stelae flanking the entrance of what had become the southwest chapel of Iniuia.

4.7.2 A Cemetery for Tutankhamun's Court Officials

The next stage in the development of the cemetery is marked by the arrival of high-ranking officials of Tutankhamun's court (Figs 43–46). First and foremost among them was the king's regent (*ir.y-p^c.t*), the commander-in-chief of the king's army (*im.y-r im.yw-r mš^c nb t3.wy*), Horemheb (046/USC). As is argued in the next section, his tomb was made in two main phases, 1a–b and 2. The sheer size of the project, especially in terms of making the relief decoration, would

¹²¹ Schneider (2012), 31–38, does not address the tomb construction history in his treatment of the architecture. The way in which the walls are drawn in the tomb plan published as fig. II.2a on p. 32 does seem to imply that the north-western chapel was bonded neither with the north wall of the courtyard nor with the north slope of the pyramid enveloping the western chapel.

¹²² Note that the stone anthropoid sarcophagus is very similar to that made for Senqed, overseer of nurses, late 18th Dynasty, *temp*. Ay: El-Ghandour (1997a, b). Senqed's tomb was located in Awlad Azzaz, see Ockinga (1997). The sarcophagus never left Memphis and was reused in the 19th Dynasty by Ray (043/USC), overseer of the double granary. The sarcophagus is not listed among the parallels for the sarcophagus of Iniuia in Schneider (2012).

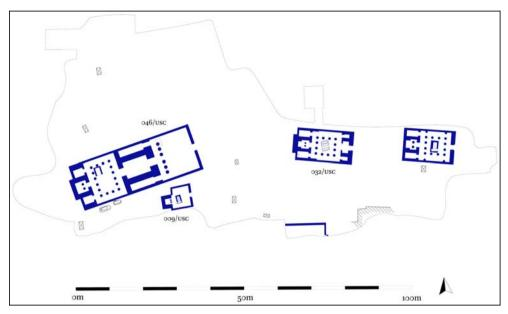


FIGURE 43 The Unas South Cemetery, Leiden-Turin concession area, in the late 18th Dynasty post-Amarna period, *temp*. Tutankhamun, early IMAGE BY THE AUTHOR

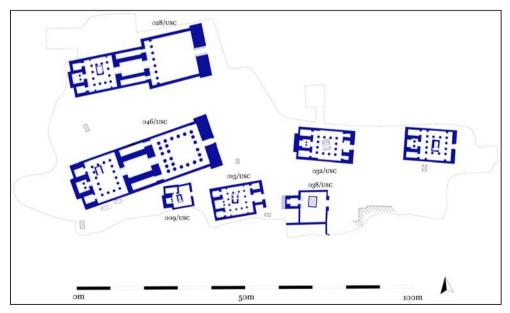


FIGURE 44 The Unas South Cemetery, Leiden-Turin concession area, in the late 18th Dynasty post-Amarna period, *temp*. Tutankhamun IMAGE BY THE AUTHOR



FIGURE 45 Tomb of Maya (028/USC), after excavation by the EES-Leiden expedition in 1986, seen from atop the entrance pylon, facing west PHOTOGRAPH COURTESY OF THE EGYPT EXPLORATION SOCIETY/RIJKS-MUSEUM VAN OUDHEDEN, LEIDEN

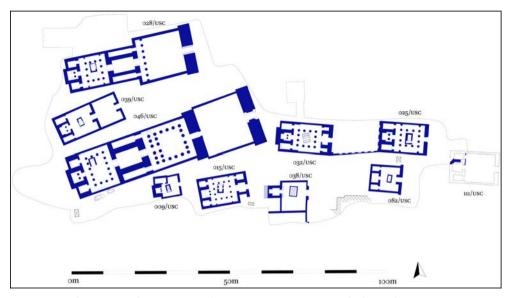


FIGURE 46 The Unas South Cemetery, Leiden-Turin concession area, in the late 18th Dynasty post-Amarna period, *temp*. Tutankhamun–Horemheb IMAGE BY THE AUTHOR

suggest that the expert artistic workforce available at Memphis was occupied with this quasi-royal monument for a while. The location selected for the monument lay at the then northern extent of the New Kingdom cemetery.

At one point, the architect of Horemheb's tomb decided to move the eastern wall of the building further to the east, so that the first court could be transformed into a peristyle courtyard. The entrance was turned into a more substantial pylon gateway. The change of plan must have been realised within the 9-year reign of Tutankhamun, as the relief-decoration on the east end of the newly constructed courtyard walls, still date to his reign.

When work on the tomb of Horemheb was under way, the next truly monumental tomb-building project was started less than 20 m to the north, for Maya (028/USC). Even though the tomb was excavated 35 years ago, the building and decoration processes have not been subject to thorough study. However, one can easily distinguish more than one style in the execution of the relief decoration, which is also present in spaces of the subterranean complex highly unusual. It would seem that the decoration spans from the early reign of Tutankhamun (e.g., reliefs in the inner courtyard) to the reign of Horemheb (e.g., scenes in the subterranean chambers). More detailed study of the reliefs should enable a more precise date of the work in progress. It is likely that much of the work in the tombs of Horemheb and Maya was largely carried out simultaneously. Changes of plan in the one tomb influenced work in the other. The Phase 2 forecourt of Horemheb, for example, was 'modelled' after the pre-existing forecourt of Maya, which is wider than the western part of the tomb, and which includes relief-decoration on the north and south walls of the entrance gateway. Decoration in Maya's gateway was finished, whereas the limestone revetment blocks in Horemheb's entrance gateway were left undecorated. The peculiar orientation of the subterranean complex of Maya may have been modelled after that of Horemheb in Phase 2 (see below).

To the south of the Amarna-period tombs, the party excavated wall numbered 005/USC is tentatively identified as the tomb of Amenemone, an army general. It should be noted that there is no inscriptional evidence to confirm the identification at present. The tomb of the Troop-commander Ry (038/USC), built against the north wall of structure 005/USC, offers a relative date. The fact that Ry built his tomb against a pre-existing building to the south may be indicative of a professional relationship to his neighbour. One candidate would be the General of the Army Amenemone (005/USC), well known from numerous high-quality relief-decorated blocks now spread over many collections worldwide. Whether this really was his tomb cannot be ascertained at this moment, however. Ry built his tomb early in the reign of Tutankhamun, so 005/USC should be earlier. This date fits well with Amenemone, who succeeded Horemheb as commander-in-chief when the latter general became king rather unexpectedly.¹²³ It is possible that Amenemone had already started the construction of his tomb before his promotion.

The tombs of Pay (017/USC), overseer of the royal household, and Ry (038/USC), chief of bowmen and overseer of horses, were also built at this time. A preliminary analysis of the style and iconography of Ry's tomb revealed very close ties with those of Pay, Iniuia, and Horemheb.¹²⁴ Thus the impression is that the number of tombs that were worked on at this time grew as the reign of Tutankhamun progressed. The tombs of Pay and Ry were sited in an open area bound by the tombs built just before the Amarna period and the monumental tomb of Horemheb.

The rather a-symmetrical plan of Ry's tomb was likely due to a desire to make use of an already extant tomb shaft. The peculiar shape was also the result of reckoning with already extant structures and the passageways between them

¹²³ Staring (2020), 46–47, with further references.

¹²⁴ Staring (2020).

used by the living. One of the pre-existing structures to reckon with, was 108/USC, in this study cautiously dated to the reign of Amenhotep II or III. By shifting the entrance to his courtyard as far as possible to the north, Ry created an axial approach to his tomb. Thus, in its current position, it does not 'hide' behind the older structure from people arriving from the east.

Pay started construction of his tomb shortly after Ry had started. The main axis of former's tomb is slightly titled to the north, thereby accommodating Ry's tomb, which at that time was only just under construction. The tomb's builders made use of an existing Old Kingdom shaft, which is not neatly positioned in the centre of the courtyard. The deviating position is worthy of note, given that tomb architecture generally tends to strive for symmetry. The whole structure could easily have shifted north, in order for the shaft to be neatly in the centre of the courtyard. That this was not done has to do with the neighbour to the west, Iniuia. Should Pay have built his tomb somewhat further to the north, Iniuia's much smaller structure would have disappeared from view and practically cut off from its access route. Iniuia was still alive when Pay started construction, so the eventual position may have been arrived at in negotiation.

Towards the end of the reign of Tutankhamun the cemetery became increasingly more densely built. The spaces between the tomb superstructures were reduced by the addition of new structures and the expansion of existing ones. Most strikingly, the tomb of Horemheb was enlarged with about a third of its size by adding a forecourt to the east. In its final form, the south tower of the mud-brick pylon almost touches on the west side of the pyramid of Meryneith's tomb. Still, the spaces all around most tombs allowed the living to easily access the individual structures and to navigate the cemetery freely.

The spaces in between the extant monumental temple-shaped tombs became increasingly built-in with more modest structures—although these were still large compared to the funerary arrangements of the large majority of the population at the time. In the east, a tomb (082/USC) was set in the area between the tomb of Ptahemwia and an earlier tomb, still unexcavated.¹²⁵ The erstwhile owner of 082/USC is not known. The chapel has been stripped off all limestone revetment, perhaps removed by early 19th-century excavators.¹²⁶

¹²⁵ Hays (2011) and Raven (2020), 58–61, studied the tomb in-depth, and proposed a date. However, neither study produces a conclusive date.

¹²⁶ One possible candidate might be Paatenemheb (150/USC), the late 18th-Dynasty royal butler (*temp.* Horemheb, early). Nearly all of the relief-decorated blocks of his tomb chapel and the two papyriform columns are in Leiden (ex-coll. G. d'Anastasi, 1828). The chapel at Saqqara measures 3.14m wide and 2.51m deep, whereas the blocks in Leiden allow for a chapel measuring 318 cm wide and c. 280 cm deep. New measurements could neither be

A noteworthy feature of this tomb are the two returns flanking the entrance between the two 'pylon towers'. The same feature can be observed in the tomb of Ramose (\circ_{39}/usc), built in between the tombs of Horemheb and Maya. Ramose was a deputy of the army (*idn.w n.y p; mš^c*) and chief of bowmen of the army/the king (*hr.y-pd.t n.y p; mš^c/nb t;.wy*).

At around the same time, Meryneith partly closed off the area to the east of his tomb by building a wall between the southeast corner of his monument and the southwest corner of that of his neighbour, Ptahemwia. The wall was built to enable the placement of stelae inside six or seven niches. Four such stela niches were previously also built against the west exterior wall of Ptahemwia.¹²⁷ The forecourt area was not closed off in the north, likely with an eye to accessibility.

4.8 Excursus: The Memphite Tomb of Horemheb

The largest Saqqara New Kingdom tomb excavated to date was made for Horemheb (046/USC), the commander-in-chief of Tutankhamun's army and regent to the young king. The tomb construction was started when Horemheb held both elevated titles. His exceptional position at court translates in the sheer size of the tomb and the quality of craftsmanship, such as illustrated by the relief decoration. Horemheb's remarkable career would eventually see him becoming king of Egypt, succeeding Ay, the successor of Tutankhamun.¹²⁸ Subsequently, he abandoned his Memphite tomb and started construction of a new tomb in the Valley of the Kings at Thebes, KV 57.

The Memphite tomb has been extensively studied and published, with volumes covering the architecture and iconographic programme,¹²⁹ finds,¹³⁰ pottery,¹³¹ and human skeletal remains.¹³² The tomb owner, Horemheb, is also well known from historical sources. These sources mainly derive from outside the Memphite region and mostly pertain to the time when he was king. The combined information base makes him one of the best documented individuals with a tomb at Saqqara. It potentially makes his funerary monument an

taken at Saqqara nor in Leiden, because structure 082/USC has been backfilled with sand in 2015, and the chapel in Leiden is mounted behind a glass structure.

¹²⁷ These niches offer another link to the tomb of Meryre at Amarna: Van Walsem in Raven/ Van Walsem (2014), 51–53.

¹²⁸ For the road to his kingship, see e.g., Kawai (2010); Van Dijk (1993).

¹²⁹ Raven et al. (2011b); Martin (1989), again published (slightly revised) as Martin (2016).

¹³⁰ Schneider (1996).

¹³¹ Bourriau et al. (2005).

¹³² Strouhal (2008).

excellent benchmark against which the later development of the site can be analysed. However, despite the wealth of information available about him, we are still faced with significant lacunae in our knowledge about the life history of his tomb. For example, we do not know precisely when the building project was started, when it was finished, nor in how many stages it was made.¹³³ This study offers a new proposal for the development of the tomb.

4.8.1 A Brief History of Exploration and Excavation

The origin story of the former EES-Leiden expedition to Saqqara has already been addressed at the start of this chapter. The quest for the tomb of Maya (028/USC), Tutankhamun's treasurer, resulted first in the (re-)discovery of the tomb of Horemheb. The spectacular find was made in the first week of field-work, yet it would take the expedition another five seasons of work before the final report could be written, eventually published in 1989. In the 1970s, the structure was not unearthed in its entirety, however. In 2006, the Leiden expedition redirected attention to the sand hill in front of the tomb of Horemheb, cleared it in the course of one season, and revealed a large the forecourt, stretching all the way to Horemheb's neighbour in the east, Meryneith (032/USC).

The modern archaeological exploration merely re-discovered the long-lost tomb of Horemheb. It was previously accessible to antiquities collectors as early as the 1820s. At that time, large numbers of statues and relief-decorated elements were removed and later dispersed to museum collections around the world.¹³⁴ Until recently, it was believed that the last recorded visit to the tomb before it was lost under the sand, was when Emmanuel de Rougé (1811–1872) copied the grand stela with a hymn to the sun god Re, which stood *in situ* against the west wall of the peristyle court.¹³⁵ An unpublished notebook of Auguste Mariette suggests that he stood in the tomb and copied various inscriptions as late as March 1875.¹³⁶ Mariette was certainly not the final visitor to the tomb before it disappeared under the sand, because at some point after his last recorded visit, the stela was smashed to pieces. The fragments were subse-

¹³³ There exists also controversy over who was or were buried in the subterranean complex, and when the(se) burial(s) took place. This study is not the place to address this issue in detail; however, it will be briefly signalled further below.

¹³⁴ Indeed, the catalogue of this study contains the largest number of de-contextualised tomb elements now held in public and private collections.

¹³⁵ Posthumously published by his son Jacques De Rougé (1877), pls 104–108.

¹³⁶ The notebook is held in the collection of the Bibliothèque national de France in Paris, MS NAF 20190 (Folio 68^v, 69^r, 69^v, 70^r). See Staring (in press, b).

quently collected and taken to the Cairo Egyptian Museum.¹³⁷ Soon after the French scholar visited (the accessible part of) the tomb it slowly disappeared under the shifting desert sand. We have no later record of its existence—not until 1975—exactly 100 years later.

4.8.2 Architectural Lay-Out of the Superstructure and Burial Complex

The accessible superstructure of the Memphite tomb of Horemheb measures roughly 65m from east to west. The architectural lay-out mirrors that of contemporary temples made for gods and kings. It is entered through a massive pylon gateway, followed by an open courtyard, a second pylon, peristyle courtyard, a statue room flanked by lateral chapels (in publication casually referred to as 'magazines'), an inner peristyle courtyard and three chapels in the west. The central chapel is divided in two by screen walls, creating an antechapel and inner chapel. A naos-shaped stela would have stood against the chapel's west wall.¹³⁸ The thick mud-brick walls, screen walls, two columns,¹³⁹ lintel, and roofing slabs presumably supported a pyramid structure topped by a pyramidion. No traces of the latter two elements have survived, however. The walls of the tomb are built of mud bricks throughout, and limestone is used for architectural elements such as columns, lintels, and paving stones. The interior walls of the monument west of the forecourt were fitted with a limestone revetment bearing fine relief-decoration. In select areas, such as the inner courtyard, the relief-decorated wall measures up to 3m in height. Making and decorating the tomb must have been a massive operation involving large numbers of specialists such as painters and sculptors.¹⁴⁰

The tomb has two burial shafts that were used in the New Kingdom. The shaft located in the first peristyle courtyard (117/USC) was not used—or rather reused—until the Ramesside period, and did not form part of the initial tomb's design.¹⁴¹ Horemheb's burial apartments are accessed from a 10m deep shaft

¹³⁷ Martin (1989), 5.

¹³⁸ The excavators initially suggested that a dyad statue representing Horemheb seated alongside his wife (both anonymous due to the lack of inscriptions), found inside the fill of the chapel area, stood against its west wall: Martin (1977), fig. 1, pl. 2.4.

¹³⁹ Note that the excavators initially reconstructed four columns inside the central cult chapel: Martin (1989), pl. 5, even though the bases of only two columns were found *in situ*: Martin (1977), 17, fig. 1. The presence of screen walls, bearing relief-decoration on two sides, separating the inner chapel from the antechapel leave too little space for a second set of columns, however.

¹⁴⁰ For this subject, see Staring (2021), 29–33.

¹⁴¹ Martin (1989), 132–137, shaft i. The subterranean apartments accessed from this shaft were constructed by elaborating from a pre-existing one of Old Kingdom date. Not all avail-

situated in the inner courtyard (shaft no. iv). The builders reused a shaft that had previously belonged to an Old Kingdom mastaba tomb. No trace of the former superstructure survived, while the subterranean structure was adapted to facilitate the burial of the new user. The newly created complex was made in two stages, and reaches a depth of c. 28 m beneath the tomb's pavement.

4.8.3 The Subterranean Complex

The subterranean complex accessed from shaft iv in the inner courtyard consists of a series of shafts, corridors, stairways and rooms. The complex can be divided in two levels. The upper level complex constitutes the original design, and the lower level signals a change of design. The precise date of when this happened is subject to discussion.

The tomb shaft (iv) leads to what used to be the Old Kingdom burial complex (M, L). This part of the complex was adapted by the New Kingdom builders, who enlarged the complex further south. The corridor between the shaft (iv) and room L was closed off with limestone blocks and sealed, following a burial. The south end of the room L has a side chamber (B) in the east and a descending corridor (A) opening to the west. This corridor leads to a second shaft (C), c. 6 m deep. At the bottom of the shaft, a corridor (E) leads west to a burial chamber (F) with barrel-vaulted ceiling and a rock-cut false door on the two short walls. A rectangular pit sunk in the floor was intended for depositing the nested wooden coffins, of which only the decayed remains were found upon excavation. The east end of the corridor (E) was closed off with limestone blocks and subsequently sealed, following a burial in chamber (F). An opening high up in the north wall of the shaft (C) gives access to a corridor leading further north. At the end of this corridor a third shaft (D) opens. A corridor (G) at the bottom of the shaft leads west towards a rectangular room (H), originally intended as the main burial chamber, and situated metres underneath the central west-chapel of the superstructure. The west and east long walls are carved with a panelled 'palace façade', and the rock of the north and south short walls are carved to represent naos-shaped stelae. A doorway and stairs in the northeast corner of the 'sarcophagus' chamber lead to a stairway (I) descending east to a chamber (J) followed by another short passage (K) that opens into a large, square pillared hall (N), the ceiling supported by four large pillars hewn from the rock.

able spaces were reappropriated in later times, as witnessed by the stone sarcophagus of an Old Kingdom official named Khuywer, left undisturbed in its original burial chamber. Interestingly, the roofing over Khuywer's sarcophagus pit had been constructed with relief-decorated blocks, which were previously used in the construction of an unidentified Old Kingdom royal monument.

This room was still filled with limestone chips from the unfinished chamber (P). Also diorite pounders used by the workmen to bruise the rock were found when entered in the 1970s. The ancient workmen had started creating a passage in the east wall of the hall, but it was never finished. A fourth shaft (O) descends from between the two pillars on the south side of the hall, accessing the unfinished rectangular burial chamber.

4.8.4 A New Proposal for the Development of Horemheb's Tomb

Geoffrey Martin and Kenneth Frazer, the EES-Leiden expedition surveyor, concluded that the tomb was made in three phases.¹⁴² In their interpretation, they were heavily influenced by what was already known about the historical persona of Horemheb from textual sources. Thus, the stages of his career are linked to phases of construction. There is a discrepancy between the description offered by Martin and the figures drawn by Frazer to illustrate the construction phases. Jacobus van Dijk already signalled the discrepancies, and proposed a somewhat different development of the structure.¹⁴³ When both Martin and Van Dijk published their observations on the development of the Memphite tomb of Horemheb, the eastern forecourt with entrance pylon had not yet been excavated.¹⁴⁴ Thus, both scholars based their reconstruction on two-thirds of the above-ground architecture. Today, we also have to our advantage access to a substantial number of archaeologically surveyed tombs in the Unas South Cemetery and elsewhere on the North Saggara plateau. Martin had to make do with less than a handful of parallels from Saqqara. The currently available parallels can also be analysed in their spatial context. The life histories of individual tombs are all closely tangled, and architects and patrons had to reckon with what had been built before. Thus, certain choices made with regards to the architectural lay-out can only be comprehended when taking the wider spatial context into consideration. This study takes into account the wider spatial and temporal setting of Horemheb's tomb, and arrives at a slightly different interpretation of the building phases. Newly identified scenes of Horemheb's iconographic programme help to adjust the image even further. The relief decoration, albeit not nearly preserved intact, offers a sound chronological framework for the tomb construction project. The present study identifies two main stages in construction: Phase 1a and 1b, and Phase 2, and proposes that in Horemheb's life, the tomb was used once for burial of his wife, queen (Amenia-)Mutnodjmet.

¹⁴² Martin (1989), 9–10 (summarised), 10–15, figs 2–4.

¹⁴³ Van Dijk (1993), 24–28.

¹⁴⁴ For the excavation of the forecourt, and its interpretation, see: Raven et al. (2011b), 33-34.

We know little with certainty about Horemheb before he became Tutankhamun's regent.¹⁴⁵ Yet in light of the exceptional position he held at court (as regent), it seems reasonable to assume that he had occupied an elevated position at the court of Akhenaten. It means that he would have resided at Akhetaten, where he may have had a tomb under construction in the cliffs east of the town. One of the tombs in the southern group at Amarna, TA 24, may have been made for him.¹⁴⁶ Construction of this rock-cut tomb was only at an early stage. The project was abandoned when the court moved from Akhetaten back to Memphis, where various high-ranking officials started to construct a tomb in the Memphite necropolis. It is very likely that his necropolis neighbour at Saqqara, May(a) (028/USC), did the same. He had started a tomb construction project in the same southern tomb group at Aketaten (TA 14), and after moving to Memphis he had to start all over again. Others, such as Meryneith alias Meryre (032/USC), resumed work on their funerary monuments, which they had started earlier in the reign of then-king Amenhotep IV.

The monumental dimensions of the spaces in the Phase 1 structure of Horemheb at Saqqara suggest that it was designed from the beginning as the funerary monument of the regent. The tomb's size excludes the possibility that its construction had started before Tutankhamun became king. Thus, when Horemheb arrived at Saqqara, the tombs of Iniuia (009/USC), Ptahemwia (025/USC), and Meryneith (032/USC) were already under construction. Horemheb selected a plot of land not far from the standing monuments of his peers, officials that had made a career in the reign of Akhenaten.

Phase 1a (Fig. 43)

One of the first works carried out at the construction site of Horemheb's tomb would have been adapting the Old Kingdom burial chamber and further excavating the subterranean complex.¹⁴⁷ This complex included two spaces that were destined to be used as burial chambers: F and H. The material excavated from the subterranean spaces was deposited on the surface where the tomb was

¹⁴⁵ See the discussion in Van Dijk (1993), 10–64; updated in Martin (2016), 143–146.

¹⁴⁶ Davies (1908a), 15, pl. 13. The few preserved inscriptions identify its intended deceased inhabitant as Paatenemheb, perhaps the name Horemheb took in the course of Akhenaten's reign. In the tomb inscriptions, Paatenemheb bears the titles of royal scribe (sš nsw), general of the Lord of the Two Lands (*im.y-r mš^c n.y nb t*;.wy), steward in the house of the Lord of the Two Lands (*im.y-r pr n.y nb t*;.wy), and overseer of works in Akhetaten (*im.y-r k*;.t m 3*h*.t-*i*Itn).

¹⁴⁷ That is, after preparing the surface above-ground, which may have included demolishing one or two (mud-brick?) mastaba tombs.

to be built. The stratigraphic sequence observed in a test trench set against the exterior south wall of the Phase 1 superstructure demonstrates that the foot of the wall is located at a depth of about 1.5 m below pavement level inside the tomb (Fig. 47).¹⁴⁸ The tomb's flagstones were positioned at a level c. 80 cm higher than the contemporary desert surface outside the tomb. Thus, the material excavated from the subterranean complex was used to raise the surface level upon which the tomb stood.

Phase 1 of the tomb's superstructure covers the structure from the chapels in the west to the comparatively thin east wall. At a certain moment during construction, the latter wall was removed. Its remains are still visible underneath the pavement of the first peristyle courtyard, and in the brickwork of the adjoining perimeter walls. The Phase 1a structure measures c. 40 m from east to west. Construction was started in or soon after year 1 of Tutankhamun, although the precise date cannot be pinned down based on present evidence.

The sculptors probably started work on the limestone revetment soon after the mud-brick walls had been set in place. They started work in the eastern part of the tomb: first the central west-chapel (the focus of the cult for the deceased and thus the most important part of the structure) and the walls of the inner courtyard.

Phase 1b (Fig. 44)

Phase 1b merely represents a change in design of the original tomb layout. We must remember that at this time, the 'typical' Memphite temple-tomb was conceptually very much in development. It means that there were few pre-existing examples that the architect could draw on, while at the same time measures would have been taken to differentiate Horemheb's monument from those of his peers. The tomb built for Tutankhamun's regent had to stand out from those made for all the other high officials and courtiers.

At this stage, the thin east wall was demolished and rebuilt further east as a massive entrance pylon. The change of design created a peristyle courtyard. When exactly the change was implemented cannot be known. What we do know is that it happened within the 9-year reign of Tutankhamun. The clue lies in a fragmentarily preserved portion of the south wall of Horemheb's peri-

¹⁴⁸ Raven et al. (2011b), 34–35, figs 1.13–14. This corresponds with the observations at tomb 120/USC, east of Horemheb. In this area a test trench was excavated in order to locate the entrance to the 2nd-Dynasty burial complex underneath Meryneith, and cut through the stratigraphic sequence from the rim of 120/USC's tomb shaft to the bed rock (personal observation).

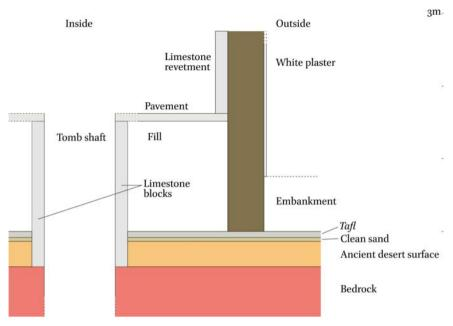


FIGURE 47 Schematic cross section of the tomb of Horemheb (046/USC). IMAGE BY THE AUTHOR, ADAPTED FROM RAVEN, M.J., VERSCHOOR, V., VUGTS, M., VAN WALSEM, R. (2011B), THE MEMPHITE TOMB OF HOREMHEB COMMANDER IN CHIEF OF TUTANKHAMUN, V: THE FORECOURT AND THE AREA SOUTH OF THE TOMB WITH SOME NOTES ON THE TOMB OF TIA, PALMA 6, TURNHOUT: BREPOLS, FIG. 1.14.

style courtyard.¹⁴⁹ At its east end it includes a scene executed in raised relief, depicting a Window of Appearances and the adjoining walls of the king's Memphite palace wall decoration.¹⁵⁰ To the right-hand side of the window, there is a scene depicting the king, Tutankhamun, identified with a cartouche, wearing the *khepresh* (or blue) crown. He is seated on a cushioned stool while he shoots a bow and arrow, taking aim at an ingot target. The depiction of Tutankhamun's Memphite palace strongly suggests that the scene was carved in his reign. It is unlikely that Tutankhamun's palace would have been included in the iconographic programme of a tomb post-dating his reign, not only due to the later *damnatio memoriae* campaign which targeted the Amarna rulers, but also because it would simply lack relevance. After all, officials wished to underline their close proximity to the *reigning* king. The proposed date of this

¹⁴⁹ Martin (1989), 24–28 [2], pls 18–19.

¹⁵⁰ Johnson/Hawass (2016), 24–29; Martin (2016), 24–29, scene [2], fig. 13, pls 11, 94.

scene also sheds new light on the identities of the individuals depicted on the opposite north wall of the peristyle courtyard. This wall contained the much-contested depiction of a non-royal individual presenting the Gold of Honour to another official. If the decoration in this part of the tomb was made during the reign of Tutankhamun, the individual awarding the Gold of Honour can only be Horemheb in his role as regent; the individual receiving the honour is not known by name.¹⁵¹

For dating of the construction phases, the important conclusion can be drawn that all decoration in the superstructure of the tomb was produced within the 9-year reign of the King Tutankhamun—spanning the time when Horemheb acted as regent. The fact that the scene with Tutankhamun's palace was left unfinished, suggests that work on the decoration stopped when the king died. The event marked the end of Horemheb's role as regent, which may have meant that the sculptors assigned to work on his monument were (temporarily) put to work elsewhere.¹⁵² The fact that the scene was not finished in the course of the 14-year reign of Horemheb suggests that no work was carried out at all during his time on the throne. The reason is obvious: Horemheb was no longer a private individual, and as king, he would have had no reason to continue work there. He redirected attention to his royal tomb in the Valley of the Kings at Thebes.

Phase 2 (Fig. 46)

For the same reasons it is equally unlikely that the Phase 2 grand forecourt was created when Horemheb was king.¹⁵³ The limestone revetment of the entrance gateway contains no finished decoration; only roughly scratched outlines of scenes. If this addition to the tomb was created under royal patron-

¹⁵¹ See most recently Martin (2017).

¹⁵² Various scholars posit that a rivalry existed between Ay and Horemheb, and that when the former became king (and pushed his son Nakhtmin forward as crown prince), the role of the latter was completely played out: e.g., Kawai (2010); Van Dijk (1993). This is not the place to engage in this discussion; however, one option might be that the artists who worked in Horemheb's tomb were redirected to work on the tomb of the deceased king, Tutankhamun, and were subsequently assigned to work on the tomb of his successor, Ay. The royal tomb construction project fell under the responsibility of Maya (028/USC), and it has been suggested that Userhat Hatiay [493] was involved in its making. Hatiay was also involved in the making of Maya's tomb, and may have worked on Horemheb's before that.

¹⁵³ *Pace* my earlier conviction that the forecourt was created at that time, and that Horemheb sought to transform the private tomb into a royal tomb: Staring (2019–2020), 85–86.

age of Horemheb, one would perhaps have expected that the decoration had advanced further. It rather suggests that the forecourt was also created during the reign of Tutankhamun, left unfinished like the decoration in the first peristyle courtyard.

The Phase 2 forecourt was made in conjunction with the enlargement of the subterranean complex (Fig. 48). The enlargement of the underground structure clearly represented a change in design, and the same can be argued for the superstructure. The initial entrance pylon was cased in limestone, and the mud-brick walls of the new forecourt were simply built against the east face of the façade. The material excavated from the underground complex was deposited in front of the phase 1 eastern pylon entrance, raising the level of the surface to match that of the rest of the tomb.

The change of design of the subterranean complex affected the burial chamber H, which was likely where Horemheb was supposed to be buried had he not become king. It is unclear when the underground complex was changed, and precisely why this happened. Perhaps the whole tomb project was nearing completion only a few years into the reign of Tutankhamun. It opened up the possibility to amplify the monument, both above ground and underground. The untimely death of the king terminated the project rather suddenly.

The project was abandoned when Tutankhamun died. It was never finished because Horemheb's ascension to the throne made the burial complex obsolete.¹⁵⁴ The king started a new project in the Valley of the King at Thebes (κv 57), like his predecessors in office before him. The Memphite tomb of Horemheb would ultimately be used to receive the burial of Horemheb's wife, the queen Mutnodjmet.¹⁵⁵ She was buried in burial chamber (F), which was intended for

¹⁵⁴ Van Dijk (1993), 44, observes that the extension of the burial complex is royal in character, being similar in plan to the royal tombs immediately before the Amarna period. However, note that all tombs of that period include a 90 degrees turn. Horemheb's extension does not have this. The straight axis rather reminds one of the royal tomb at Amarna: Martin/Lehner (1989), pls 11–12. The extension also appears to be a forebear to the plan of Horemheb's royal tomb, KV 57, from room (F) onwards, see: Hornung (1971), folding plate after pl. 66. The architect of the Memphite tomb may have intended a further eastward extension of the pillared hall (N). However, work was halted prematurely.

¹⁵⁵ Martin (1989), Schneider (1996), and Van Dijk (1993) suggest that the burial in room (F) was that of Amenia, generally accepted to be the first wife of Horemheb, and the burial in room (P)—the remains of which were later deposited in room (N)—was intended for queen Mutnodjmet, Horemheb's second wife. The identification of the human remains recovered from the lower level complex as Mutnodjmet (Strouhal 2008; Martin 1982), however, is problematic for various reasons, not the least its radiocarbon date.

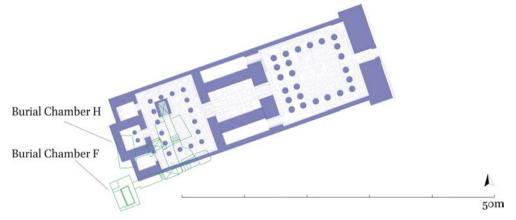


FIGURE 48A Superstructure and subterranean complex of the tomb of Horemheb (046/USC), Phase 1 IMAGE BY THE AUTHOR

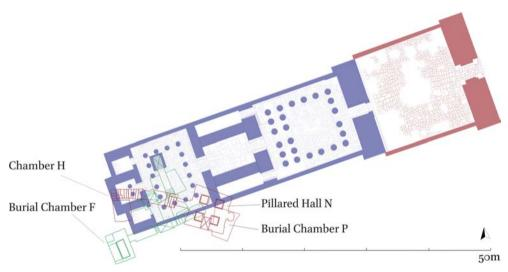


FIGURE 48B Superstructure and subterranean complex of the tomb of Horemheb (046/USC), Phase 2 IMAGE BY THE AUTHOR

her use from the start. $^{\rm 156}$ The funeral is dated by the hieratic dockets mentioning year 13 of King Horemheb.

¹⁵⁶ The Valley of the Queens was first used for the actual burial of queens only in the reign of Ramesses I, Horemheb's successor. The tomb of Ramesses I's consort, Satre (QV 38) is generally regarded as the earliest queen's tomb in this valley.

4.8.5 Burial and Later Life of the Tomb

The pottery recovered from the spaces in the upper level subterranean complex include mainly small vessels.¹⁵⁷ These in all likelihood contained valuables such as fine unguents and perfumes. The pottery also includes a series of bluepainted wares and a number of plain and polychrome amphorae which contained wine, some of which bear hieratic dockets. Very few storage vessels were found.

The pottery found in the lower level, more specifically shaft (O) and room (P), consists overwhelmingly of large storage vessels (total n=32). These vessels likely contained dry foodstuffs such as cereals, grain, and flour. The plates and dishes recovered from the same contexts were probably used as the lids of the storage vessels. room (P) also held miniature dishes, which were not found in the upper level.¹⁵⁸ By contrast, room (P) contained neither blue-painted tableware nor small vessels, and included only three wine amphorae.

According to the pottery experts, the neat distribution between the upper and lower levels shows that the two pottery groups complement one another, and that these formed part of a single assemblage. This suggests that all material should be assigned to a single burial. The fine wares and containers that once held expensive commodities were placed closest to the burial in room (F), either inside the burial chamber or in close proximity to it, such as the corridor (E). The larger storage jars that held bulk material were deposited farther away. Janine Bourriau and David Aston point out that a very similar distribution pattern of pottery types can be observed in the contemporary tomb of Maya (028/USC).¹⁵⁹ There the large storage jars (n=12) were deposited in a room (labelled 'L') situated off a corridor leading towards the burial chambers.¹⁶⁰ Outside of the Memphite necropolis, in the tomb of Tutankhamun in the Valley of the Kings, KV 62, a similar distribution of objects has been observed, which allows for a division of tomb space in a 'funerary sphere' and a 'quotidian sphere'.¹⁶¹

Bourriau and Aston argue that the two pottery groups belonged to a single tomb group associated with a single burial. The only material evidence for

¹⁵⁷ The observations in this paragraph and the next are taken from Aston/Bourriau in Bourriau et al. (2005).

¹⁵⁸ The authors note that miniature dishes (n=72) were also associated with large storage vessels in the embalmers' cache of Tutankhamun, KV 54, see Winlock (1941), 14.

¹⁵⁹ The volume on the pottery material from the tomb of Maya, written by Barbara Aston and David Aston, is in press.

¹⁶⁰ Aston (1988), 10, mentions eleven large storage jars that were found in situ.

¹⁶¹ Phelps (2020).

a burial was found in room (F). The most likely candidate for the individual interred there is Mutnodjmet, because fragments of a calcite vase inscribed with her name were found in that room.¹⁶² Bourriau and Aston also point to the fact that room (P) was evidently intended as the main burial chamber, but that its unfinished state may have influenced the choice for burial in room (F). It is in the latter room that the fine painted pottery, furniture, and other fine objects were stored, and perhaps more items were placed in the adjacent rooms. The burial chamber (F) did not provide enough space for the inclusion of the large storage jars, which were instead placed down in room (P). That room would no longer have been required for a burial since Horemheb had become king.¹⁶³

In my view, the wife of Horemheb mentioned and depicted in the iconographic programme of the superstructure, Amenia, is the same individual as Horemheb's queen, Mutnodjmet, who first enters our sources the moment her husband ascends the throne.¹⁶⁴ Amenia adopted a new name on the occasion of her husband ascending the throne of Egypt, because the career jump of her husband also affected her status. Her example is not unique in Egyptian history. In fact, there is strong evidence to suggest that her example was followed very soon afterwards—c. 15 years later, to be precise. The wife of Horemheb's immediate successor on the throne, Ramesses I, did exactly the same. Tia changed her name to Satre when her husband, the military official Ramessu, became king.¹⁶⁵ Seti I, son of Ramesses I, named his daughter after his mother, Tia. The name of one of the daughters of Ramesses II, grandson of Ramesses I, lends further support to the hypothesis, as she bears the compound name Tia-Satre.¹⁶⁶

Following the burial of Amenia-Mutnodjmet and the death of Horemheb soon after, the Memphite tomb was turned in a sort of memorial temple. The images of Horemheb are changed to royal images by the addition of a uraeus

¹⁶² Schneider (1996), cat. 261.

¹⁶³ Those scholars in favour of the scenario of two burials that took place at two different moments in time would need to argue that the person buried in the upper level was equipped exclusively with fine wares and no large storage vessels, and that the person buried in the lower level had access to no fewer than 32 food containers, but no fine wares.

¹⁶⁴ Dyad statue Turin, Museo Egizio acc. no. 1379. See: Van Dijk (1993), 14–19; Gardiner (1953).

¹⁶⁵ First suggested by Bietak (1975), 185 n. 786, and followed by Dodson (2002), 271. The argument draws on the identification of individuals mentioned on the so-called 400-year stela: Stadelmann (1986), cols 1039–1043. Stadelmann does not accept the identification of the viziers (Ramessu, Seti) with the homonymous kings (Ramesses I, Seti I).

¹⁶⁶ Dodson (2002), 271.

to his brow. The tomb's offering cult was cared for by a family of priests, who erected two limestone plinths supporting recumbent statues of the jackal-god Anubis in the west-end of the so-called statue room for the sake of their own memorial. Pottery evidence further suggests that the cult remained operational well into the 19th Dynasty.¹⁶⁷ Large numbers of graffiti scratched in the limestone revetment of the entrance doorway and elsewhere in the tomb testify to the ancient visitors to the tomb-turned-memorial temple of this deified king.¹⁶⁸

4.9 Transition of the 18th to the 19th Dynasty

On present evidence it is difficult to tell precisely how the cemetery grew further to the north after Horemheb (Fig. 49; Table 8). There is very little archaeological evidence for tombs dated to this king's reign-a reign which lasted longer than Tutankhamun's. Much of the cemetery of this period might still be hidden under the sand in the area between the present Leiden-Turin concession area and that of Cairo University. Indeed, the northernmost tomb in the former area is that of Maya (028/USC), who died in year 9 of Horemheb (the terminus ante quem for the end to his tomb construction project), and the southernmost tomb in the latter area is that of Ptahmose (027/USC), the chief steward in the temple of Ptah (*im.y-r pr wr m pr Pth*) and great mayor of Memphis (*hz.ty-*^{*c*} *wr m Inb.w-hd*), who began constructing and decorating his tomb only a few years after Maya, in the reign of Seti 1.169 Given Ptahmose's elevated titles held early in the reign of Seti I, he must have been a prominent citizen of Memphis already in the previous reigns of Ramesses I and Horemheb. The same goes for Ptahmose's necropolis neighbour to the north, Urkhiya (004/USC), general of the army (*im.y-r mš^cwr*), and Hormin (047/USC), overseer of the royal household at Memphis (*im.y-r ip.t nsw n.yt Mn-nfr*), whose lost tomb must be sought a little to the northwest of Maya's.

Further work in this part of the cemetery in the late 18th Dynasty consisted mainly of small-scale construction works, including the amplification of existing structures. At the moment of writing this chapter, the Leiden-Turin expedition is excavating a tomb (090/USC) situated immediately north of the north

¹⁶⁷ Aston in Raven et al. (2011b), 226.

¹⁶⁸ Staring/Perfetti (2020), 73–80; Van Pelt/Staring (2019); Staring (2018).

¹⁶⁹ For the proposed date of the tomb of Ptahmose, and the comparisons to Maya, see Staring (2014).

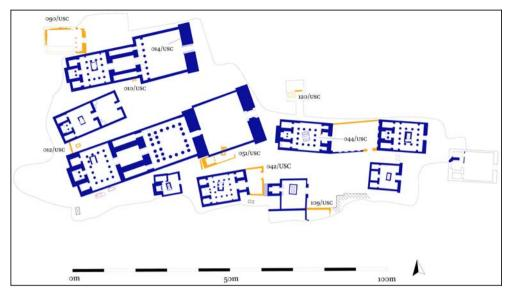


FIGURE 49 The Unas South Cemetery, Leiden-Turin concession area, in the late 18th to early 19th Dynasty IMAGE BY THE AUTHOR

| TABLE 8 | List of tomb owners in the Unas South Cemetery, late 18th to early 19th Dynasty |
|---------|---|
|---------|---|

| Tomb no. | Date | Name | Titles |
|----------|------------------------------|---------|--|
| 010/USC | Late 18th/early 19th Dynasty | Yamen | Lector Priest |
| 012/USC | Early 19th Dynasty | Irdjedi | ? |
| 042/USC | Late 18th/early 19th Dynasty | Raia | Overseer of the Royal Household in Memphis, etc. |
| 044/USC | Late 18th/early 19th Dynasty | Hatiay | High Priest of Iah, Chief Lector Priest, etc. |
| 051/USC | Early 19th Dynasty | Khay | <i>Wab</i> Priest of the Front of Ptah |
| 090/USC | Early 19th Dynasty | NN | ? |
| 109//USC | Early 19th Dynasty (?) | NN | ? |
| 120/USC | Early 19th Dynasty (?) | NN | ? |

exterior wall of the inner courtyard of Maya (Fig. 50).¹⁷⁰ The new tomb is not yet fully excavated: only parts of the mud-brick walls have been unearthed, and no relief-decoration has been found, rendering the monument anonymous. The

¹⁷⁰ Del Vesco et al. (2020), 67-71.



FIGURE 50 The entrance doorway to tomb 090/USC, facing west, during excavation by the Leiden-Turin expedition in 2019 PHOTOGRAPH BY PAOLO DEL VESCO/LEIDEN-TURIN EXPEDITION TO SAQQARA, 2019

fact that the tomb was built against the north exterior wall of Maya proves that it was built later than its famous neighbour to the south, i.e. during the reign of Horemheb, or, perhaps more likely, during the early 19th Dynasty. A small sondage in the southeast corner of the courtyard of 090/USC reveals that its pavement level is c. 80 cm above that of Maya. Further excavation should reveal what caused the difference in elevation. One option would be that the tomb was built on an artificial deposit of sand and rubble (also observed elsewhere in the cemetery).

The same uncertainty in date applies to 120/USC, situated north of Meryneith (032/USC). The tomb shaft and part of what is presumably the north wall were recorded in a test trench, cut in order to locate the entrance to the 2nd Dynasty burial largely situated underneath the tomb of Meryneith (032/USC).¹⁷¹ The fact that the tomb, as reconstructed, is positioned rather close to the north exterior wall of Meryneith suggests that it is not contemporary to that tomb (the late 18th Dynasty monuments were generally built at a small distance to their neighbours). A date in the reign of Tutankhamun also

¹⁷¹ Raven (forthcoming).

seems unlikely, because in that case it would have been built right in front of Horemheb's monumental gateway. It is unlikely Horemheb would have allowed someone to block the entrance to his tomb. Therefore, it seems more likely that is was built a while after Horemheb abandoned his tomb upon ascending the throne.

The adaptation of the above-ground architecture of Meryneith's tomb may offer a further clue to the date of 120/USC. Late in the 18th Dynasty, or possibly early in the ensuing 19th Dynasty, an official named Hatiay (044/USC), a high priest of Iah (the moon god) (*hm-ntr tp.y n.y ith*), added to the tomb's iconographic programme, hinting at a case of diachronous dual occupancy of a funerary monument.¹⁷² He added relief decoration to the previously undecorated east wall (north section) of Meryneith, and placed one round-topped stela against the eastern façade. The base of a second stela might point to a possible second stela of Hatiay. The wall connecting the tombs of Meryneith and Ptahemwia (025/USC) in the north can also be credited to Hatiay. This adaptation turned the area between the two structures into a closed courtyard. At the same time, a new doorway was made in the courtyard's existing southern wall. It meant that the tomb was no longer accessed from the north, but from the south. The change of access may have to do with a changed situation in the north. Although the area to the north is largely unexcavated, rendering much unclear, the construction of 120/USC could have effected these changes. At this time, the former tomb of Horemheb, which saw the funeral of queen Mutnodjmet late in his reign, was turned into a quasi-memorial temple, replete with its own priesthood. Such a prominent building may have seen a considerable number of visitors on various occasions throughout the year-as exemplified by the large number of visitors' graffiti scratched on the walls.¹⁷³ The nowanonymous owner of tomb 120/USC may have anticipated the visitors to the cemetery and built precisely on the access route leading up the king's 'memorial temple'. He may not have been the only one to do so. The building activity east of Horemheb may have led to a situation in which his monument, along with that of Meryneith, became increasingly more difficult to access from this direction. The southern access route towards Horemheb led along the southern exterior of Meryneith's tomb, thus necessitating the creation of an opening in the south wall of its courtyard.

None of the inscriptions added by Hatiay to the tomb of Meryneith betray the nature of his relationship to Meryneith—if indeed a relationship existed

¹⁷² Staring (in press, a).

¹⁷³ Staring (in press, c); Staring in Del Vesco (2020); Van Pelt/Staring (2019); Staring (2018).

at all. Since none of the representations of Meryneith—as far as preserved were damaged by the second occupant of the tomb (if indeed the additions were meant to mark a burial, which is not indisputably the case), it seems that it was not a matter of flat-out usurpation.¹⁷⁴ Instead, I have suggested elsewhere that this example presents a case of diachronic dual occupancy along the lines of professional affiliation.¹⁷⁵ Both men had officiated as high priests: Meryneith was a greatest of seers of the Aten, the sun god; and Hatiay was a first prophet of the moon, or the nocturnal sun. One may also point to the fact that Hatiay additionally bore the title of chief lector priest (*hr.y-hb hr.y-tp*), which may give an indication that he was involved in the organisation of the funeral of Meryneith and members of his family, and the later maintenance of his offering cult. A parallel for the practice of a priest materially associating himself with the tomb of his patron can be found at the tomb of Maya. The priest responsible for the high official's offering cult was a lector priest named Yamen (010/USC). He built a small memorial structure against the south exterior wall of the tomb of Maya (Fig. 51). The modest mud-brick chapel accommodated a small stela (h: 72 cm), commemorating his relationship to Maya. In the upper register of the stela, Yamen is depicted offering to Osiris enthroned, and the lower register depicts Yamen in office, offering to the deceased couple Maya and Meryt. It is unclear whether the chapel marked a burial. No shaft has been found associated with the chapel.

Yamen was not the only individual who built a small chapel against the south exterior wall of the tomb of Maya. A second chapel is situated wedged between that of Yamen and the protruding corner of Maya's outer courtyard, and the remains of a third structure were noted west of Yamen's. The former chapel has tentatively been attributed to Peraaerneheh, a lector priest of the overseer of the treasury Maiay (*hr.y-hb n.y im.y-r pr M'iy*), attested by a small round-topped stela now held in the Warsaw National Museum.¹⁷⁶ Interestingly, the wife of the stela owner, Medjeria, who was a servant (*sdm-'š*), along with her daughter, Ankh, are depicted presenting offerings to a seated lady of the house (*nb.t pr*) named Tya. This lady might possibly be identified as the sister of Ramesses II, who married a man named Tia (057/USC). The two Tia's were buried in their tomb wedged between those of Maya and Horemheb. That Tia was mentioned on the stela of a priest of Maya implies a relationship between the cults for Maya and Tia, and points to the continued maintenance of the former's cult well into the reign of Ramesses II.

¹⁷⁴ As characterised by the excavators, Raven/Van Walsem (2014), 55–56.

¹⁷⁵ Staring (in press, a).

¹⁷⁶ Warsaw, Muzeum Narodwe 142294 (h: 54.5 cm): Raven (1997).



FIGURE 51 The memorial chapel of the priest Yamen (010/USC) built against the south exterior wall of the tomb of Maya (028/USC) PHOTOGRAPH COURTESY OF THE EGYPT EXPLORATION SOCIETY/RIJKSMU-SEUM VAN OUDHEDEN, LEIDEN

In the late 18th to early 19th Dynasty, a number of pre-existing passageways between the monumental structures were blocked for the first time by newly built tombs.¹⁷⁷ One example is situated in the space between the north exterior wall of Horemheb, at its west end, and the neighbour to the north, Ramose (039/USC). The thin wall of mud bricks served to demarcate the location of the burial of a man named Irdjedy (012/USC), accessed from a burial shaft due east of the wall. At this stage, the burial space appears not to have been demarcated on the east, although possible remains may have disappeared below the later (20th Dynasty) additions in this area.

Further to the south, the open area between the tombs of Pay (017/USC) and Ry (038/USC) was utilised by Raia (042/USC), a son of Pay who succeeded his father as overseer of the royal household (*ip.t nsw*). He lived to see the early Ramesside period, probably well into the reign of Seti I. Raia adapted the tomb of his father both underground and above ground to accommodate his own

¹⁷⁷ Figure 49 also dates wall 109/USC to this period, although this is not at all certain, see Raven et al. (forthcoming). The wall has not been fully excavated and its relationship to the adjacent walls, belonging to structures 005/USC and 108/USC, needs further study.

burial—another case of diachronous dual occupancy of a tomb. In front of the entrance to his father's tomb, he built a new forecourt with walls in mud bricks. The limestone doorjambs of the entrance to the forecourt are inscribed for Raia, as are the two stelae positioned on either side of the original entrance to Pay's tomb. The asymmetric shape of the newly added courtyard, with its entrance off the centre to the north, indicates that Raia had to reckon with a pre-existing structure to the east, namely the tomb of Ry (038/USC), like Raia a military official. Both men held the office of overseer of horses. The creation of the new forecourt meant that the tomb entrance could no longer be accessed from the south. Perhaps a southern approach was already impossible due to the presence of tomb 005/USC in that area. We do not presently know how far 005/USC extended to the west, however it is not improbable that its west wall was south of Pay's superstructure. From now on, the only means of accessing the tomb of father and son, Pay and Raia, was from the east.

The shape of the superstructure of the burial of Khay (051/USC), a *wab* priest of the front of Ptah (*w*^{*b*} *n.y h*^{*j*}*.t n.y Pth*) and chief gardener of the king (*'*^{*j*} *n.y š n.y p*; *š n.y pr-′*; *'.w.s.*) is clearly adapted to the particular spatial configurations of this section of the cemetery. Khay made use of what appears to be an Old Kingdom tomb shaft located under the south wall of Horemheb's Phase 2 forecourt. The shaft was made accessible by cutting an arched niche of c. 2.2 m high, 1.6 m wide, and 0.52 m deep in the exterior face of the south wall of Horemheb's forecourt.¹⁷⁸ The difference in height between the surface level of Khay's tomb and the rim of the Old Kingdom shaft was bridged by inserting a number of limestone blocks acting as steps. The tomb's rather narrow forecourt lay east of a single chapel, divided in two by means of screen walls. The chapel area was built against the pylon of Horemheb's monument. The narrow forecourt may have lent its peculiar shape to the tomb of Iniuia (009/USC) further to the east. Had Khay extended his courtyard south, connecting it to the north exterior wall of Pay (017/USC), he would have cut off the route leading up to Iniuia's tomb. The alignment of Khay's superstructure suggests that this path was not to be obstructed, in turn suggesting that the offering cult of Iniuia was very actively maintained at this time. Indeed, the relief-decorated block depicting the grandchildren of Iniuia, dating to the early 19th Dynasty, lends support to this hypothesis.¹⁷⁹ One of the individuals depicted, labelled as the 'son of his son', was clearly named after his grandfather, Iniuia, and bears the title first

¹⁷⁸ Raven et al. (forthcoming).

¹⁷⁹ Cairo, Egyptian Museum TN 31.5.25.11: limestone block with decoration in raised relief. See Schneider (2012), 121, fig. V.2. A female is described as the 'daughter of the son of I[u]y'; Iuy was the wife of Iniuia. The block was found at Saqqara, but the find context is unknown.

| Tomb no. | Date | Name | Titles |
|----------|--------------------------|----------|---------------------------------|
| 004/USC | Early 19th Dynasty, | Urkhiya | Chief Steward in the Ramesseum, |
| | Seti 1–early Ramesses 11 | · | General, etc. |
| 027/USC | Early 19th Dynasty, | Ptahmose | Mayor of Memphis, Chief Steward |
| | Seti 1–early Ramesses 11 | | in the Temple of Ptah, etc. |
| 047/USC | Early 19th Dynasty, | Hormin | Overseer of the Royal Household |
| | Seti 1–early Ramesses 11 | | of Memphis, etc. |
| 085/USC | Early 19th Dynasty | NN | ? |

TABLE 9 List of tomb owners in the Unas South Cemetery, early 19th Dynasty

prophet in the temple of Djeserkhaperure-Setepenre son-of-Ptah-who-lovesthe-inundation (*hm-ntr tp.y n.y tş hw.t hpr-dsr(.w)-R^c-stp.n-R^c sş Pth mr.y-b^ch*). He was, in other words, high priest in the Memphite temple of Millions of Years of Horemheb.¹⁸⁰ The king's temple probably stood on the edge of the cultivated land, at the foot of the escarpment, although there are no archaeological remains of the actual building. It is not the same institution as the former private tomb of Horemheb, which also had an active cult celebrated for the deified king. In the Ramesside period, the priesthood turned the tomb *de facto* into a memorial temple. The fact that the tomb of the grandfather of the high priest of the king's memorial temple stood so close to the former private tomb-turnedmemorial-temple strongly suggests that access to the tomb was secured for a while into the Ramesside period.

4.10 The Cemetery's Lateral Growth in the Early 19th Dynasty

The early 19th Dynasty includes the reigns of Ramesses I, Seti I, and the first two decades of Ramesses II. This time period includes the tombs built for officials who had their roots in the late 18th Dynasty and who started constructing their tombs in the reign of Seti I. Some of these officials continued work on their funerary monuments into the reign of Ramesses II.

For this stage in the development of the cemetery, we need to zoom out and shift our focus further to the north (Fig. 52; Table 9). As already noted in the previous section, a large part of the cemetery covered by this period represents

¹⁸⁰ Staring (2019), 214, table 13.1.

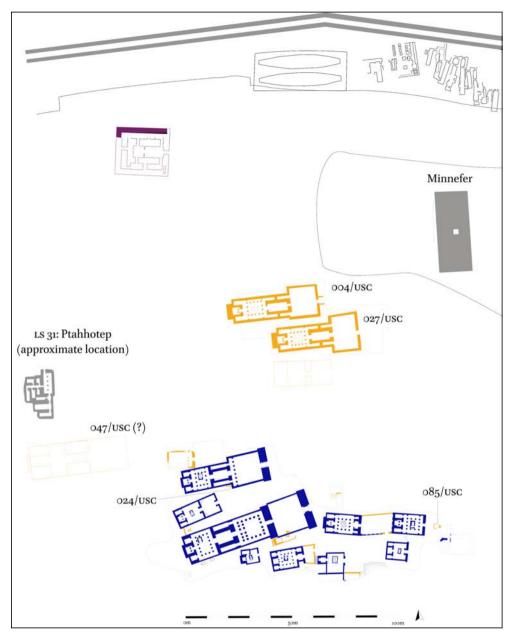


FIGURE 52 The Unas South Cemetery in the early 19th Dynasty, *temp*. Seti 1–early Ramesses II IMAGE BY THE AUTHOR

a blind spot on our map, because this area has not been covered by modern archaeological work. Excavations in this area carried out in the 19th century were largely undocumented, which means that all finds from tombs potentially located in this area are now of unknown provenance. A number of the tombs excavated by Auguste Mariette in 1859 and photographed by his assistant Théodule Devéria (1831–1871) are probably located in precisely this area.¹⁸¹ Two of these tombs have been re-discovered in more recent years by the Cairo University archaeological expedition led by Ola el-Aguizy. These include the tombs of Ptahmose (027/USC), re-discovered in 2010, and Ptahemwia (026/USC), located in 2018 and still under excavation at the moment of writing. The latter tomb dates somewhat later in the reign of Ramesses II, and will be discussed in the next section. The early 19th Dynasty part of the cemetery includes three monumental tomb structures: the already mentioned monument of Ptahmose (027/USC), Urkhiya (004/USC), and Hormin (047/USC).

4.10.1 The 'Lost' Tomb of Hormin

The tomb of Hormin (047/USC), overseer of the royal household of Memphis (*im.y-r ip.t nsw n.yt Mn-nfr*), now lost, was accessible from the early 1820s until the late 1850s, when it was gradually stripped off much of its relief-decorated blocks, statues, and stelae. These elements are now housed in museums in Europe and Egypt. The relief block now held in the Musée du Louvre is perhaps best known, because it depicts the king, Seti I, standing at the Window of Appearances of his palace as he awards Hormin with the Gold of Honour.¹⁸² The only indication for the tomb's location is offered by Lepsius. The Prussian expedition noted an 'inner door' (*innere Thüre*), which was given tomb (LS) 29.¹⁸³ On the map of Saggara, the tomb's location is indicated to the northwest of LS 27, the tomb of Maya (028/USC),¹⁸⁴ rediscovered by the EES-Leiden expedition in 1986.185 By reckoning with the known location of the tomb of Maya, it is possible to identify the structure of Hormin's tomb on the magnetometric survey map of the area west of Maya, produced by the Glasgow Museums Saqqara Geophysical Survey Project (SGSP) in 2009.¹⁸⁶ The survey map shows distortions in the local, subsurface magnetic field. These distortions are caused by the presence of mud bricks (limestone blocks do not show

¹⁸¹ Pasquali (2017); Staring (2016a); (2014).

¹⁸² Paris, Musée du Louvre C 213 = E 3337 = IM 6166. See e.g., Barbotin (2005), 170–171, no. 92.

¹⁸³ LD, Text, I, 185.

¹⁸⁴ LD, pl. 31.

¹⁸⁵ Martin (1987b).

¹⁸⁶ I am indebted to Campbell Price and John Dittmer for sharing the data of this survey.

up when using this method). Thus, the shapes defined by the black contour lines can be identified as the mud-brick walls of structures (presumably tombs) covered by the desert sand. The survey map covers an area to the west and north of the current Leiden-Turin concession area and partly overlaps with what is now the south extent of the Cairo University concession area. One of the largest structures recognizable in the latter area has been excavated in 2010: the tomb of Ptahmose (027/USC). The shape of the structure detected beneath the sand, matches the actually excavated structure seamlessly, underlining the value of the survey technique. By overlaying the survey map onto the plan of the cemetery (showing the actually excavated tombs), and adding the locations of tombs given by Lepsius, it is possible to identify the lost tomb of Hormin (Fig. 53). Lepsius marked the locations of a few tombs on his map of what is now referred to as the Unas South Cemetery, including that of Maya (LS 27). We know that Lepsius's location of this tomb is not correct; the actual tomb was found c. 20m north of the spot marked by the Prussian expedition. If we assume that all tombs were mapped with the same margin of error,¹⁸⁷ all LSnumbers should be shifted northwards accordingly. If we project the corrected LS-numbers on the geophysical survey map, the dot indicating LS 29, Hormin, coincides precisely with the black-lined contour of a large mud-brick structure. Even when we allow for a larger margin of error, this structure would come closest to where Lepsius indicated its location. From what we can gather from the survey image, the tomb of Hormin displays an architectural lay-out and size comparable to the tombs of Maya (028/USC), Ptahmose (027/USC), and Urkhiya (004/USC). From east to west, we can recognize an open forecourt,¹⁸⁸ a space usually referred to as the statue room, flanked by lateral chapels, an inner courtyard, and three chapels in the west. The northern lateral chapel is densely coloured black, which may indicate that it is either well-preserved, including its (presumably) vaulted roof, or the space is filled with the mud-bricks of the collapsed roof. Lepsius's dot to mark the tomb's location is placed on the west end of the southern lateral chapel, which may indicate that the 'inner door' seen by him can be identified as the southern doorjamb of the doorway between the inner courtyard and the statue room.¹⁸⁹

¹⁸⁷ Note that LS 28, the 'tomb of Raia' is incorrectly placed on Lepsius's map: the location probably indicates where the expedition found the stelae (now Berlin $\ddot{A}M$ 7270–7271), taken from their original position.

¹⁸⁸ Its entrance is not visible on the survey map, which indicates it is located under the metres-thick sand dump on the western edge of the Leiden-Turin concession area.

¹⁸⁹ The dot marking the location of LS 28, the tomb of Raia, is situated immediately north of the north exterior wall of Hormin. It may suggest that the stelae of Raia were deposited

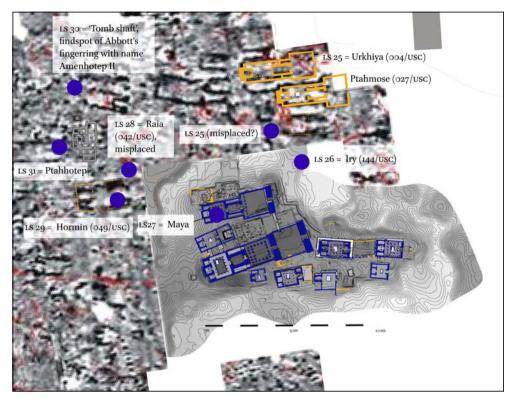


FIGURE 53 The long-lost tomb of Hormin (047/USC) identified on the SGSP geophysical survey map IMAGE BY THE AUTHOR, ADAPTED FROM THE MAP PRODUCED BY THE GLASGOW MUSE-UMS SAQQARA GEOPHYSICAL SURVEY PROJECT, 2009, REPRODUCED WITH KIND PER-MISSION BY JOHN DITTMER, AND THE ELEVATION MAP PRODUCED BY THE 3D SURVEY GROUP, POLITECNICO DI MILANO/LEIDEN-TURIN EXPEDITION TO SAQQARA, 2019

4.10.2 Funerary Monuments of Urkhiya and Ptahmose

Urkhiya (004/USC) and Ptahmose (027/USC), two prominent officials during the reigns of Seti I and Ramesses II, built their tombs c. 50 m north of the tomb of Maya, on a slight elevation of the plateau (Fig. 54).¹⁹⁰ Both men held close ties to the king. Urkhiya served as the first steward in the Theban temple of Millions of Years of Ramesses II (*im.y-r pr m hw.t Wsr-m3^c.t-R^c-stp.n-R^c* [*m*] *pr Tmn*), better known as the Ramesseum, and Ptahmose held the same office in

⁽by early 1820s antiquities diggers?) alongside Hormin following their removal from his courtyard.

¹⁹⁰ In the north, the natural desert surface is c. 2 m higher than in the south.



FIGURE 54 The tomb of Ptahmose (027/USC) during excavation by the Cairo University expedition in 2013 PHOTOGRAPH BY OLA EL-AGUIZY, REPRODUCED WITH KIND PERMISSION

the king's Memphite temple (*im.y-r pr wr m t; hw.t R^c-ms-s*(*w*) *mr.y-Imn m pr Pth*). Ptahmose in addition held senior offices that can be connected to largescale building activities at Memphis. For example, he served as steward in the temple 'Beneficial is Seti-Merenptah' in the house of Ptah (*im.y-r pr m hw.t ntr sh-Sthy-mr-n-Pth m pr Pth*). The temple can be identified as the great hypostyle hall that Seti I built in the temple of Ptah at Memphis, quite comparable to what he did in the temple of Amun at Karnak.¹⁹¹ His son, Ramesses II, probably continued work in that part of the temple, and further extended it in an eastward direction, which was made possible due to the eastward migration of the Nile.

¹⁹¹ Staring (2015a), 177–178. In this respect, it is perhaps not insignificant that a block deriving from Ptahmose's neighbour to the north, Urkhuya (004/USC), a contemporary who officiated *inter alia* as steward of the (Theban) Ramesseum, depicts a scene that strongly evokes the reliefs of the so-called Shasu campaign of Seti I as depicted on the outer north wall of the great hypostyle hall at Karnak. See El-Aguizy (2018). It is quite possible that scenes depicting the same campaign of Seti I was were also used to decorate the outer walls of the hypostyle hall of the Memphite temple of Ptah.

The two tombs of Urkhiya and Ptahmose are nearly identical in their architectural lay-out and size. They are both built of mud bricks and present a variation to the plan of Maya's tomb.¹⁹² Both tombs measure c. 40 m in length, have three chapels in the west (the central one topped by a pyramid), a peristyle inner court, a 'statue chamber' with four lateral chapels, and a forecourt that is wider than the eastern part of the tomb. Two of the lateral chapels are accessed from the forecourt and two are accessed from the inner courtyard. The tomb shaft is accessed from the latter space.

Like the tomb of Hormin, the tomb of Urkhiya, also known as Hatiay,¹⁹³ a military official, who bore the titles of troop commander (*hr.y-pd.t n.y nb t₂.wy*) and general (*imy-r mš^r wr*), has been visited by the Prussian expedition led by Lepsius, numbered (LS) 25.¹⁹⁴ A brief description is provided in the text volume of his *Denkmaeler*:

... Es waren hier 5 Säulen, sie sind bis auf eine weggeschleppt worden, eine ist in Sakkara, 3 sind in Tura. Die zurückgebliebene ist zerbrochen.

The *djed* pillar seen in the village of Saqqara stood in front of the house of the mayor. It was taken for the Cairo Egyptian Museum in 1935 and entered the collection as JE 65061.¹⁹⁵ The tomb itself has been re-discovered by the Cairo University expedition in 2018, and awaits full publication.¹⁹⁶ It contains textual and decorative evidence for use over two generations. The son of Urkhuya/Hatiay, named Hatiay, further embellished the tomb. It is not certain whether the better-known son, Yupa (O11/USC), also known as Ramessesnakht, was also buried in the tomb of his father, however. His long and successful career, spanning most of the reign of Ramesses II, can be traced in the objects and inscriptional documents that bear his name. Thus, in the so-called 'Louvre Leather Roll', dated to Ramesses II's fifth year in office, Yupa is mentioned as one of 40 members of the great stable of Ramesses-Mery-Amun (lhw '*; n.y R*^c*-ms-sw-mr.y-'Imn*).¹⁹⁷ Towards the end of his life, Yupa is attested by an

¹⁹² For a detailed treatment of the tomb of Ptahmose, see Staring (2016b); (2014). Some of the observation are repeated in Raven (2018).

¹⁹³ El-Aguizy (2020a), 51.

¹⁹⁴ LD Text, I, 182. In the hieroglyphic rendering of the official's name, Lepsius erroneously mistakes the *w* for the *m*. For Urkhiya, see e.g., Staring (2014–2015), 74–76; Ruffle/Kitchen (1979), 55–74, pls 1–8. The reference to the tomb in LD is not included in the list of Ruffle and Kitchen.

¹⁹⁵ Gauthier (1935).

¹⁹⁶ El-Aguizy (2020a); (2019); (2018).

¹⁹⁷ Charged with the production of mud bricks: Virey (1887), 494; Ruffle/Kitchen (1979), 72–73; KRI II, 790.12–13 (= col. II.6), 791.1–2 (= col. II.9).

inscription at Armant, near Thebes, as he proclaims the ninth Sed festival of Ramesses II, in year 54.198 Yupa further succeeded his father as steward of the Ramesseum. Bearing that title, he is depicted on the stela of the Troop commander (*hr.y-pd.t*), Pahemneter from Sedment.¹⁹⁹ Even though Yupa is featured in the tomb of his father, the iconographic programme is very much focused on Urkhiya as tomb owner, and the pyramidion, the capstone of the tomb's pyramid, only bears his name and title.²⁰⁰ This suggests that Yupa may have built his own funerary monument elsewhere in the same cemetery. A statue of Yupa seen at Saggara may lend support to this hypothesis. The dyad statue of Yupa seated alongside his wife, Nashaia, was seen in 1983, sticking out of the desert sand in a shallow depression marking the open courtyard of a sanded-in tomb, roughly halfway between the tomb of Tia (057/USC) and the boat pits along the causeway of Unas.²⁰¹ The dyad statue seen in 1983 has not been found during excavation of Urkhiya's tomb, which is a further indication that it stood in another structure. The SGSP survey map reveals the contour lines of a somewhat smaller tomb alongside Urkhiya's to the north, which is precisely halfway between Tia and the boat pits. If Yupa's tomb was built somewhat later in the reign of Ramesses II, a location north of Urkhiya fits well with the general northward expansion of the cemetery through time.

4.10.3 Continued Transformation of the 18th Dynasty Cemetery

At the time when the cemetery grew laterally to the north, the 'old', 18th Dynasty cemetery continued to be transformed also. Spaces in between the large superstructures were further filled with more modest funerary buildings. The lack of inscriptional evidence paired with the fact that very few of these later structures were fully excavated and only minimally published, makes it difficult to pinpoint them chronologically. Thus, some of the developments observed in Section 4.9 may in fact be dated slightly later, in the early 19th Dynasty.

The memorial chapel of Peraaerneheh (024/USC), a priest of Maya, was added to the south exterior wall of his (deceased) patron. The fact that multiple such chapels were built against the south exterior wall of this tomb, may be suggestive of considerable 'traffic' crossing the cemetery at this point, because

¹⁹⁸ Mond/Myers (1940), 163, pls 7.1, 87.1, 93.1; KRI II, 396.10–11.

¹⁹⁹ As [chief steward of the] temple of Usermaatre-Setepenre in the domain of Amun: Petrie/Brunton (1924), 11, pl. 68; κ_{RI} 111, 244.8.

²⁰⁰ El-Aguizy (2020a), 51.

²⁰¹ Van Dijk (2016). The statue was not removed from the site and subsequently was covered again by the drifting desert sand.

| TABLE 10 | List of tomb owners in the Unas South Cemetery, 19th Dynasty, temp. Ramesses II, |
|----------|--|
| | first half |

| Tomb no. | Date | Name | Titles |
|----------|-------------------------|-----------------------|---|
| 003/USC | Ramesses 11, first half | Iurudef | Scribe of the Treasury, etc. |
| 013/USC | Ramesses 11, first half | Wadjmose | Chief of Medjay of the King |
| 021/USC | Ramesses 11, first half | Paser | Overseer of Builders of the King |
| 024/USC | Early 19th Dynasty | Peraaerneheh | Lector Priest of the Overseer of the Treasury Maiay |
| 026/USC | Ramesses 11, first half | Ptahemwia | Overseer of Cattle of the The- ban Ramesseum, Overseer of the Treasury of Silver and Gold of the Theban Ramesseum, etc. |
| 053/USC | Ramesses 11 | Suherawyamun | ? |
| 056/USC | Ramesses 11, first half | Tatia | Chief of Goldworkers of Ptah, <i>Wab</i> Priest of the Front of Ptah, etc. |
| 057/USC | Ramesses 11, first half | Tia | Great Overseer of Cattle, Over- seer of the Treasury of the king, Overseer of the Treasury of the Theban Ramesseum, etc. |
| 084/USC | Ramesses 11, first half | NN | ? |
| 116/USC | Ramesses II, first half | Amenemheb Pakharu? | ? |

these small buildings were meant to attract the attention of the living and receive offerings.

In the east end of the Leiden-Turin concession area, a freestanding chapel (085/USC), situated west of a burial shaft, was built right in front of the tomb of Ptahemwia. The position was likewise strategically chosen, 'forcing' visitors to the tomb of Ptahemwia, arriving from the east, to walk past the new chapel, to see it, and eventually leave offerings in it.

4.11 Reign of Ramesses 11, First Half

The first three decades of the reign of Ramesses II witnessed a further growth of the cemetery in a northward direction (Fig. 55; Table 10). The monumental

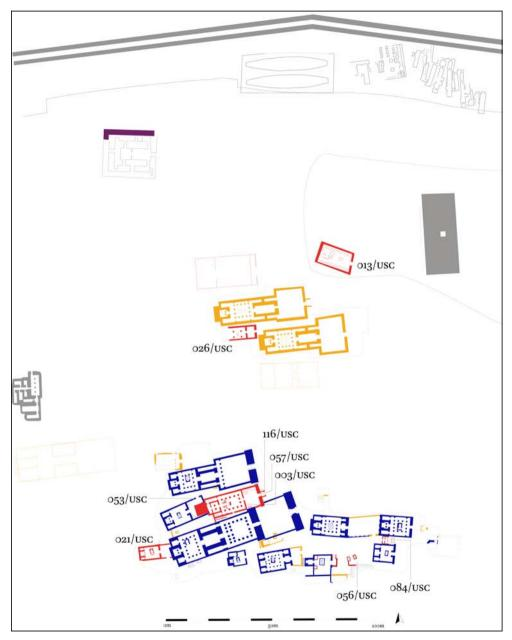


FIGURE 55 The Unas South Cemetery in the 19th Dynasty, first three decades of Ramesses II IMAGE BY THE AUTHOR

tombs built in this period are thus far only visible on the southern edge of the current Cairo University concession area. Their owners started construction in the early 19th Dynasty, if not slightly earlier. Ptahmose ($_{027}/_{USC}$) continued work on his funerary monument until the third decade of the reign of Ramesses II, as can be witnessed in the changing style of the tomb decoration. In the style of the reliefs, we can observe the passage of time from the late 18th Dynasty into the early Ramesside period.²⁰² The same is true for the funerary monument of Urkhiya ($_{004}/_{USC}$), which may have been worked on for two or even three generations, and which displays the same passage of time in its relief decoration.²⁰³

The area between the southern extent of the Cairo University concession area and the northern extent of the Leiden-Turin concession, should hold comparably large structures built at this time. The area has not been archaeologically surveyed in modern times, however, so we cannot be certain at this point.

The tomb of Yupa, son of Urkhiya, might possibly be situated alongside his father's, to the north, in this study labelled on/usc.

4.11.1 A Cemetery Increasingly Crowded in the North

Two more tombs excavated in the Cairo University concession area can also be dated to the first half of Ramesses II's reign. The monument of Ptahemwia, great overseer of cattle of Amun in the Ramesseum (*im.y-r ih.w wr m t; hw.t Wsr-m;^c.t-R^c-stp.n-R^c m pr Imn*), is built very close to the tombs of Urkhiya and Ptahmose. The eastern part of the building was excavated in 1859 by Auguste Mariette, and photographed by his assistant Théodule Devéria.²⁰⁴ The doorway was relocated in 2018 by the Cairo University expedition led by Ola el-Aguizy.²⁰⁵ The excavation of the building west of the doorway is currently in progress, so

²⁰² Staring (2014), 494.

See photographs published in el-Aguizy (2020), and the discussion on the family's genealogy. Especially compelling is the difference in style between the relief Florence, Museo Egizio 5412 (Wreszinski 1914–1942), I, pl. 395), which joins Strasbourg, Institut d'Égyptologie de l'Université de Strasbourg 2540A (Roccati/Vittozzi, 137–138, cat. nos IV.22–23), and the stela found in the peristyle courtyard (El-Aguizy 2020a, fig. 3). The former can be easily confused for Amarna art, whereas the latter displays all characteristics of the advanced Ramesside art style.

Staring (2016a). It appears that Mariette did not remove any of the inscribed or relief decorated stone elements from the tomb. The pyramidion was found a year later, in March 1860 (Cairo JE 8371 = CG 17109 = TN 7.11.24.3).

²⁰⁵ I am indebted to professor Ola el-Aguizy who very generously shared with me the latest news from the field, and showed me the tomb of Ptahemwia in course of excavation.

we do not yet know its full architectural lay-out.²⁰⁶ Even so, it is obvious that the building is considerably smaller than its northern and eastern neighbours. The tomb was clearly aligned with those of Ptahemwia's illustrious predecessors, who may have still been alive when he started building it. From a landscape phenomenological point of view, it is interesting to note that visitors could only enter the tomb through the narrow passage between the monuments of Urkhiya and Ptahmose. It is practically hidden behind their eastern pylon façades. One wonders if the unknowing, contemporary visitor to the site would have been able to locate the tomb of Ptahemwia at all when standing in front of the two larger buildings to the east. Judging from the present-day situation, it would seem that only those who knew about the tomb's existence were able to reach it—if not by sheer accidence. The siting of the structure at this hidden location also suggests that the 'blind spot' between the Leiden-Turin and Cairo University concession areas, as well as the area to the north, were already tightly packed with tombs at this time. This situation led 'late-comers' to the cemetery to select less advantageous locations for their burials-at least with regards to visibility and accessibility. Association by proximity may have been just as important, as witnessed by the example of Ptahemwia.

Northeast of Urkhiya we find the tomb of Wadjmose (013/USC), chief of Medjay of the king (*wr n.y mdʒy.w n.w nb tʒ.wy*). It was excavated in 2007 and awaits publication.²⁰⁷ It is notable that its main axis is tilted south in comparison to the earlier Ramesside tombs in this part of the cemetery, both to the north and the south. The reason for its divergent orientation is unknown.

4.11.2 Tia Wedged between Maya and Horemheb

The development of the cemetery in the south is further characterised by filling of spaces between the pre-existing monumental superstructures. The most eye-catching addition at this time concerns the tomb of Tia (057/USC), who married the daughter of Seti I, also named Tia. He held a range of titles, including great overseer of cattle (*im.y-r ih.w wr*), overseer of the treasury (*im.y-r pr-hd*), and overseer of the treasury of the Ramesseum (*im.y-r pr-hd m t; hw.t Wsr-m;^c.t-R^c-stp.n-R^c m pr Imn-R^c*). He attained these offices in the reign of his brother-in-law, Ramesses II. A mud brick stamped with Tia's name was found not far from the Ramesseum,²⁰⁸ and a relief-decorated block depicting him has

²⁰⁶ The excavation work in progress was filmed for the National Geographic show 'Lost Treasures of Egypt', 2021.

²⁰⁷ Preliminary notes in El-Aguizy (2007a), 41–50; (2007b), 1–4.

²⁰⁸ Compton et al. (1908), 40, fig. 34; Martin (1997), no. 334; PM II/2, 424; K*RI* III, 371, no. 8. His titles were: *iry*-*p't hzty*-*r sš nsw im.y*-*r pr*-*hd*.

been excavated in the chapel of the memorial temple of Hatshepsut at Deir el-Bahri, where it had been reused during the Coptic period.²⁰⁹ On the relief block, Tia bears the titles overseer of the treasury of the Ramesseum and fan bearer on the right of the king. He is positioned standing behind the larger-scale representation of Ramesses II. The king's *nomen* is written as $[R^c-m]s-s(w)$, which points to a date early in the reign of that king. Tia also held office as *im.y-* $r pr-hd n.y nb t_3.wy$, overseer of the treasury of the Lord of the Two Lands, i.e. the chief treasurer of the country's central administration.²¹⁰ In that office, he succeeded Suty, who had made a career in the army, somewhere after year 16,²¹¹ and he himself was succeeded by Panehsy, who was in office in year 24,²¹² a date that serves as a *terminus a quo* for Tia's death. Panehsy did not hold office as overseer of the treasury of the Ramesseum. Instead, that office was transferred to Ptahemwia (026/USC).

The tomb of Tia presents the earliest available example of a New Kingdom private tomb on the North Saqqara plateau built throughout of limestone blocks. Until that time, all structures had mud-brick walls, with relief decoration on a limestone revetment. The funerary monument of Tia is wedged between the pre-existing monuments of Maya (o28/USC) and Horemheb (o46/ USC). Its construction had consequences for the extant structures in this part of the cemetery, where space was becoming increasingly limited. The new structure also altered paths crossing the cemetery, as we will see below. As to the choice of location, it is noteworthy that the tomb was built against the north exterior wall of Horemheb, thereby forging an association with the former private monument of the founder of the Ramesside dynasty. The wished-for association to Horemheb is neither emphasized further in the iconographic programme, nor in the inscriptional evidence, however. Instead, one inscription reveals that the king, Ramesses II, had the tomb made as "his monument for his father Osiris".²¹³

²⁰⁹ Barwik (2007), 67-70, pls 7-8. The fragment probably formed part of a stela.

²¹⁰ Van Dijk (1997), 54.

<sup>Staring (2014–2015), 68–69; Yoyotte (1954), 224–228; KRI III, 140–147; Gnirs (1996), 181–185;
Van Dijk (1997), 54 n. 7. His titles were:</sup> *tʒy-fw hr wnm.y n.y nsw, sš nsw, im.y-r mš^c wr n.y hm=f, im.y-r pr n.y nb t;.wy, im.y-r pr-hd hw.t-ntr ;h Sthy-mr(i).n-Pth m [pr] Imn.* His tomb is located at El-Khawaled, Asyut: Châban (1901), 137–140; Brunton (1937), 135–136. See also KRI III, 140–147; Kamal El-Din (2010), 131–142. Bohleke (2002), 158 n. 10; (1991), 321, places Suty after Tia and succeeding Panehsy.

Van Dijk (1993), 106: O. Gardiner, 86; Černy/Gardiner (1957), I, 22, pls 81–82; KRI III, 138–140.
 A flask with docket in two lines of hieratic (wine jar label) found in the tomb of Tia mentions year 31, which might indicate the date of a burial: Raven et al. (2011b), 188, cat. 329.

²¹³ Martin (1997), 39 [123], pl. 66; see also Van Dijk (1993), 95.



FIGURE 56 The freestanding pyramid of Tia (057/USC) built in the courtyard of the tomb of Ramose (039/USC) PHOTOGRAPH BY THE AUTHOR, 2017

In building the tomb, part of the north wall of Horemheb's forecourt was taken down and replaced by a stone wall to demarcate Tia's forecourt. The tomb does not touch on the northern neighbour, Maya, even though the stela of the priest Peraaerneheh (024/USC) hints at a relationship between the cults performed in the tombs of Tia and Maya. A very narrow passage was left between the pylon façades of Tia and Maya, allowing people to still reach the small memorial chapels built against the south wall of Maya, and navigate the cemetery further to the west. Tia's construction project most drastically affected the tomb of Ramose (039/USC), built in the reign of Tutankhamun. Tia situated his freestanding pyramid in the forecourt of Ramose (Fig. 56). In the process, much of the latter's east wall and part of the south wall of the forecourt were demolished. Even so, the cult for the deceased (Ramose) appears to have continued after the radical changes made to its superstructure. A newly created entrance doorway, replete with limestone doorjambs, in the north wall of the forecourt makes clear that the tomb continued to receive visitors. A number of figural graffiti incised in these doorjambs are the silent witnesses of some of its former visitors.²¹⁴ In the same north wall, on its exterior, a little to the west of the

²¹⁴ Staring (in press, c), fig. 7; Martin (2001a).

new entrance, a niche was created for embedding a stela. It was inscribed for a man named Suherawyamun (o_{53}/usc) .²¹⁵ The stela records no titles of this man, so the exact nature of his relationship to Ramose remains unknown. It is possible, however, that he was a priest in service of the offering cult of one of the tombs in this area, like Yamen and Peraaerneheh, who built their memorial chapels on the opposite north side of the same narrow 'street' from which the tomb of Ramose could now be accessed.

Paser (021/USC) offers a second case of association by proximity to the tomb of Horemheb. He built the north and south walls of his forecourt against the exterior west wall of the latter's northwest and central chapels, respectively. The west wall of Horemheb thus served as the east wall of Paser's forecourt. The forecourt is accessed from the south.²¹⁶

Paser was an overseer of builders of the king (*im.y-r kd.w n nb t3.wy*), a member of a rather well-known Memphite family: his brother was Tjunery (201/USC), overseer of works on all monuments of the king (*im.y-r k3.t m mn.w nb n.y nb t3.wy*).²¹⁷ He also had a tomb at Saqqara, which is now lost. It is where Mariette found the celebrated Saqqara king-list,²¹⁸ featuring (nearly) all kings up to and including Ramesses II. As a Chief Lector Priest, Tjunery was responsible for the cult of the deified kings from the past. This may explain why his brother (and likely Tjunery also) selected their burial place in close proximity to Horemheb, the 'founder' of the Ramesside dynasty.

4.11.3 Redirecting Routes in the (Former) 18th Dynasty Cemetery

At the 'core' of the 18th Dynasty cemetery, more precisely the area built in the reign of Tutankhamun, the walking surface was gradually raised in the spaces between the larger monuments. It was the result of the accumulation of windblown sand, refuse thrown out of the interiors of tombs that were still maintained, and *tafl* (marl) from the excavation of underground burial spaces of the various chapels of Ramesside date that increasingly start to dot the map.²¹⁹ One such chapel was built roughly halfway the east wall of Ry ($_{038}/_{\rm USC}$) and the west wall of NN ($_{082}/_{\rm USC}$). It belonged to Tatia ($_{056}/_{\rm USC}$), a chief of gold-

²¹⁵ The stela may possibly date later in the reign of Ramesses II.

At a later date, a doorway was cut in the north wall of the courtyard. It is not clear when this happened precisely. The north entrance is 1.20 m wide, the south entrance 1.63 m.

²¹⁷ The two brothers are depicted alongside each other in the lunette of Paser's tomb stela (London, British Museum EA 165), standing in adoration before Osiris, Isis, and the Hathor cow emerging from a mountainside.

²¹⁸ Cairo, Egyptian Museum JE 11335 = CG 34516.

²¹⁹ See e.g., Del Vesco et al. (2019), 12–13.



FIGURE 57 The anonymous chapel 084/USC built in the passageway between the tombs of Ptahemwia (025/USC) and an anonymous official (082/USC) PHOTOGRAPH BY THE AUTHOR, 2017

smiths of the gold house in the temple of Ptah (*hr.y nby.w n.w hw.t-nbw m pr Pth*) and *wab* priest of the front of Ptah (*wcb n.y h3.t n.yt Pth*).²²⁰ His two-room chapel was built against the north wall of the unexcavated structure, probably dated to the reign of Amenotep III or earlier.

Further east, and probably sometime after the chapel of Tatia had been built, a now anonymous individual ordered the construction of a chapel (084/USC) right in the passageway between the tombs of *NN* (082/USC) and Ptahemwia (025/USC) (Fig. 57). The construction of this chapel had far-reaching consequences for the area further west, because it had become almost impossible to reach it. Thus, the entrance to the tomb of Ry would have been hidden from view. It would have become increasingly more difficult for casual visitors to the cemetery to find the tomb. Perhaps as a reaction to this development, a north-south porch was added to the exterior of the north tower. The new construction 'funnelled' visitors from the north towards the south, and fenced off the tomb entrance from the rubble and *tafl* accumulating outside (Fig. 4.58–59). Those responsible for making this new entrance porch may have also made the low



FIGURE 58 The newly added 'porch' built in front of the entrance to the tomb of Ry (038/USC) PHOTOGRAPH BY THE LEIDEN-TURIN EXPEDITION TO SAQQARA, 2015



FIGURE 59 Anonymous chapel 105/USC PHOTOGRAPH BY THE AUTHOR, 2017

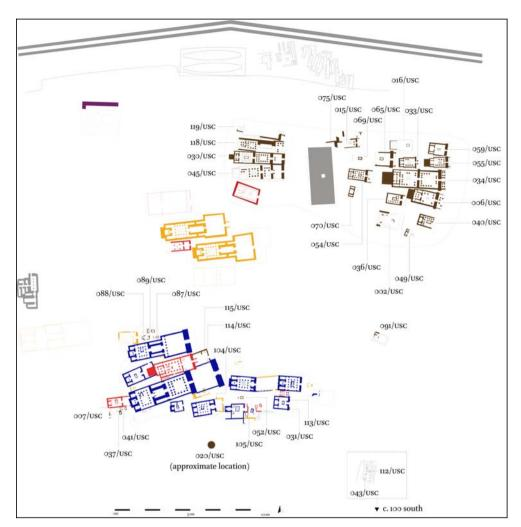


FIGURE 60 The Unas South Cemetery in the 19th Dynasty, *temp*. Ramesses II, second half IMAGE BY THE AUTHOR

platforms in the west end of Ry's courtyard, on either side of the doorway into the chapel. These platforms were used to store offering pottery no longer used in the service of the cult of the deceased.

4.12 Reign of Ramesses 11, Second Half

The Unas South Cemetery witnessed many changes in the second half of the reign of Ramesses II (Fig. 60; Table 11). The cemetery grew further north, where

monumental tomb superstructures were built, all entirely made of limestone. A substantial number of these tombs were badly preserved when excavated, which in many cases renders it impossible to identify their original owners. We also lack additional clues for dating the structures more precisely than labelling them as 'Ramesside'. This is also true for the tomb chapels and shaft burials marked by stelae built in the former 18th Dynasty section of the cemetery. These structures are nearly all anonymous, and since the tomb shafts of but a few chapels have been excavated, we also lack supporting archaeological and ceramic evidence to date them more precisely. Thus, quite possibly, some of the chapels discussed in Section 4.13, covering the late 19th to 20th Dynasty, were built earlier, during the reign of Ramesses II.

| Tomb no. | Date | Name | Titles |
|----------|--------------------------------|----------------------|---|
| 002/USC | Ramesses 11 | Ianefer | Royal Butler |
| 006/USC | Ramesses 11, year 24–53 | Amenemone | Overseer of the Treasury of the King, etc. |
| 007/USC | 19th Dynasty | Amenmose | Head of Guardians of the Documents of the King |
| 015/USC | Ramesses 11 | Usermaatre- nakht | Overseer of Silver and Gold |
| 016/USC | Ramesses 11 | Baketwerner (?) | Chantress of Wadjet |
| 020/USC | Ramesses 11, second half | (Pa-)Rahotep | Vizier, etc. |
| 030/USC | Ramesses 11 | Nebnefer & Mahu | Chief Stewards of Ptah, etc. |
| 031/USC | Ramesses 11, after year 30 | Merymaat | Controller of the Divine Offerings |
| 033/USC | Ramesses 11 | Nebmehyt | General |
| 034/USC | Ramesses 11, end 6th decade | Neferrenpet | Vizier, High Priest of Ptah, etc. |
| 036/USC | Ramesses 11 | Neferhotep | Chamberlain of the King, etc. |
| 037/USC | 19th Dynasty | Nennaemdia- mun | Head of Sandal Makers |
| 040/USC | 19th Dynasty | Ramessesnakht | Royal Scribe |
| 041/USC | 19th Dynasty | Raia | Chief Singer of Ptah, etc. |

 TABLE 11
 List of tomb owners in the Unas South Cemetery, 19th Dynasty, temp. Ramesses II, second half

| Tomb no. | Date | Name | Titles |
|----------|-----------------------------|--------------|-----------------------------------|
| 043/USC | 19th Dynasty | Ray | Great Steward of the King, |
| | | | etc. |
| 045/USC | 19th Dynasty | Huynefer | Overseer of the <i>htm</i> of the |
| | | | <i>w<u>3</u>d-wr</i> , etc. |
| 049/USC | Ramesses 11 | Khayemipet | Royal Scribe |
| 052/USC | Ramesses 11 | Samut | Stone Mason |
| 054/USC | Ramesses 11 | Suner | Royal Butler |
| 055/USC | Ramesses 11 | Tasahuy | Royal Butler |
| 059/USC | Ramesses 11 | Djehutuemheb | 'Priest' |
| o65/usc | Ramesside | NN | ? |
| o69/usc | Ramesside | NN | ? |
| o70/USC | Ramesside | NN | ? |
| 075/USC | Ramesside | NN | ? |
| 087/USC | Ramesses 11, second half? | NN | ? |
| o88/usc | Ramesses 11, second half? | NN | ? |
| o89/usc | Ramesses 11, second half? | NN | ? |
| 091/USC | Ramesside (?) | NN | ? |
| 104/USC | Late 19th Dynasty | NN | ? |
| 105/USC | Ramesside | NN | ? |
| 113/USC | Late 19th Dynasty, or later | NN | ? |
| 114/USC | Ramesses 11, or later | NN | ? |
| 15/USC | Ramesses 11, or later | NN | ? |
| 18/USC | Ramesses 11, late | NN | ? |
| 119/USC | Ramesses 11, late | NN | ? |

 TABLE 11
 List of tomb owners in the Unas South Cemetery, 19th Dynasty (cont.)

4.12.1 A Cemetery of Ramesses 11's Senior Officials

The area north of the tomb of Wadjmose (O13/USC) saw the establishment of a row of tombs, which continued as far north as where the plateau slopes down to the causeway of Unas. These tombs are sited c. 15 m west of the extant stone-built mastaba of Minnefer, a vizier from the late 5th Dynasty reign of Unas, which towers high above the Ramesside cemetery (Fig. 61). The choice of location so close to this mastaba is remarkable, because the Old Kingdom monument obstructs the Ramesside tombs from the view of visitors arriving from the east. Possibly, these tombs were not so much oriented towards a fixed point in the landscape (e.g., a monument), but rather reckoned with the pre-



FIGURE 61 The stone-built mastaba of Minnefer photograph by the author, 2019. Reproduced with kind permission by ola el-aguizy/cairo university

dominant point of access to, or perhaps rather exit from the cemetery. If thus interpreted correctly, the space between the façades of these tombs and the west wall of the mastaba of Minnefer served as a main route crossing the cemetery. This street later moved further east, c. 75m east of the mastaba of Minnefer—a move prompted by the construction of the highest office-holders of that time. The presence of their tombs shifted the cemetery's 'centre of gravity' eastward. The street west of Minnefer thus became of secondary importance, and was subsequently filled up by tombs of 20th Dynasty officials (see Section 4.13).

4.12.2 Ramesside Tombs Fronted by a 'Main Street'

A total of four tombs have been excavated along the main street (a processional way?) east of the mastaba of Minnefer. Two of these tombs, 118/USC of unknown ownership, and 045/USC of Huynefer, partly lean against 030/USC, the tomb of Nebnefer and his son Mahu.²²¹ It leads to the conclusion that the former two tombs were built later than those of Nebnefer and Mahu. Thus, the

²²¹ Gohary (2009).

Nebnefer and Mahu both held a range of titles pertaining to the administration of the temple of the Memphite city god Ptah and the king, including that of chief steward of Ptah (*im.y-r pr wr n.y Pth*), steward of the Memphite Ramesseum (*im.y-r pr m t*; *hw.t R^c-ms-sw mr.y-Imn m pr Pth*), and a royal messenger (*wpw.ty nsw* [*hr h3s.wt nb.wt*]). A number of the Memphite titles held by Nebnefer were previously held by Ptahmose, whom he succeeded in these offices.²²² Mahu subsequently followed in the footsteps of his father. The iconographic programme identifies Nebnefer and Mahu both as 'main' owners, which makes 030/USC an example of synchronous dual occupancy.²²³ The status of the two high-profile tomb owners is mirrored in the architectural lay-out, which includes three courtyards: until then only seen in the tomb of Horemheb (046/USC). The tombs later built to the north and south adopted the same architecture.

Huynefer, owner of 045/USC, has been considered another son of Nebnefer.²²⁴ He held office as overseer of the *htm* of the *w3d-wr* (*im.y-r htm n p3 w3d-wr*), a title he has in common with Nebnefer.²²⁵ According to Said Gohary, who published the tomb, Huynefer usurped the tomb of his father, as he supposedly erased the name of Nebnefer from the tomb stela, and replaced it with his own name.²²⁶ In a more recent re-analysis of the tomb's inscriptional evidence, focusing on the genealogical information, Ola el-Aguizy arrived at a slightly different reconstruction.²²⁷ She argues that Huynefer and Nebnefer were brothers, and that Mahu was a grandson of the original owner of tomb 045/USC (ST 217). It would suggest that 045/USC predates 030/USC, which is impossible in view of the stratigraphic sequence described above. A further indication that 045/USC was built later than 030/USC can be found in a palaeographic peculiarity. The name of Huynefer is followed by the so-called cloaked man determinative. This sign originated from Memphis, and is first observed in inscriptions of Khaemwaset, fourth son of Ramesses II, and his circle, around this king's

²²² Staring (2015a).

²²³ Staring (in press, a).

²²⁴ Gohary (2010); (2009).

²²⁵ For a discussion of the title, see: Vandersleyen (2010), who translates it as overseer of the civil administration of the Delta. Gohary (2009) translates it as fortress commander of the Great Green.

²²⁶ Gohary (2010).

²²⁷ El-Aguizy (2015a, b).

year 30.²²⁸ The cloaked man determinative is absent from the inscriptions in the tomb of Nebnefer and Mahu. So, whatever the nature of the relationship might have been between the owners of tombs 030/USC and 045/USC (if indeed any), the former predates the latter. The cloaked man determinative additionally offer a clue as to when this 'street of tombs' was completed, namely after year 30 of Ramesses II.

4.12.3 The Cemetery Fanning Out

The cluster of Ramesside tombs east of the mastaba of Minnefer is more difficult to unravel. The large majority of these structures is of unknown ownership, because the structures were heavily quarried for their stone blocks. Moreover, the relief decoration and inscriptions preserved on the walls is usually damaged. The whole cemetery was covered in a 7-page article by Sayed Tawfik, who, due to his untimely death, never had the possibility to publish the tombs in full.

At a first glance, the spatial distribution and positioning of the funerary monuments may present us with some leads. For example, the entrances of the six tombs on the far east are all neatly aligned, as if they were built along an existing path crossing the cemetery. However, if we take the elevation of the plateau into consideration, it becomes clear that these tombs are situated with the entrances at the edge of an escarpment. The plateau drops c. 8m to the depression where the later Coptic monastery of Jeremias was built.²²⁹ At approximately 70 m south of the southernmost tomb located in the Cairo University concession area (049/USC), Quibell recovered the remains of possibly a Ramesside chapel (091/USC) more than a century ago (in 1908–1910; Fig. 62). This chapel was probably partly demolished to make way for the half underground tomb-church that was part of the monastery of Apa Jeremias. The elevation of the plateau drops further on the east side of the church, which is suggestive of a natural slope in this area. It probably indicates that this area marked the easternmost extend of the cemetery in the New Kingdom. Tomb 059/USC built for a 'priest' named Djehutyemheb, dated to Ramesses II, stands at the northeast corner of the plateau. A few metres to the north, the terrain drops c. 11 m towards the causeway of Unas.²³⁰ Since the edge of the escarpment

²²⁸ Van Dijk (2017a), 333.

The elevation of the plateau on which the tombs are situated, measures 58 m ASL, and the pavement level of the monastery is at 50 m ASL. These measurements are taken from Google Earth Pro, and require verification on site.

²³⁰ The elevation of the terrain surrounding 065/USC measures 58 m ASL, and the pavement of the causeway of Unas is situated at 57 m ASL. These measurements are taken from Google Earth Pro, and require verification on site.



FIGURE 62The excavation of the half underground tomb-church of the monastery of Apa
Jeremias by James Quibell, 1908–1910AFTER QUIBELL, J.E. (1912), EXCAVATIONS AT SAQQARA (1908–9, 1909–10):
THE MONASTERY OF APA JEREMIAS, CAIRO: IFAO, PL. 18.2

was not selected for the burials of earlier tombs—these are all sited further to the west—it is clear that the ridge with its view over the valley was not necessarily prime necropolis real estate. It rather seems that the cemetery in this area followed the general northward expansion also observed in the south. The row of tombs 'started' by Horemheb and Maya in the late 18th Dynasty continued further north, while at the same time the cemetery fans out towards the east/northeast, eventually bound by the edge of the escarpment. Two tombs in the cluster of at least 16 sizeable superstructures can be dated with more precision. Their owners are identified by the inscriptions, and they are also known from other sources.

The first is Amenemone, who was the royal scribe of letters of the king (*sš nsw š^c.t n.y nb t*₂.wy), the king's private secretary.²³¹ He also held a number of titles associated with the state treasury, including those of overseer of the treasury of the king (*im.y-r pr-hd n.y nb t*₂.wy) and overseer of the treasury of Upper and Lower Egypt (*im.y-r pr-hd Šm*₃.w T₃-mh.w). In that office, he probably succeeded Panehsy (the successor of Tia), who was attested in year 24 of Ramesses II. Paytenheb is attested as the treasury overseer in year

This title is attested on his statue now in St. Petersburg, State Hermitage Museum 738. See KRI 111, 211.2–3; Gohary (1991), 204–205, pls 51-54, 56-60.

53, and he may have been Amenemone's successor.²³² Since no inscription pertaining to Amenemone contains a date, those of Panehsy and Paytenheb provide the earliest and latest possible limits for Amenemone, who probably served during Ramesses II's fourth and fifth decades on the throne. He additionally served in the administration of the Theban Ramesseum.²³³ He was overseer of the treasury of the Ramesseum (*im.y-r pr-hd p; /// pr R^c-ms-sw mr.y-Imn hr.y-ib w?.t imn.tyt W^cs.t*), also in the king's fourth to fifth decade. In this office, he succeeded Khay (194/USC), whose tomb is now lost, and preceded Khnumhotep, buried at Thebes (TT 26). Amenemone additionally served as the Ramesseum's chief steward (*im.y-r pr (wr)* [*m*] *t*; *hw.t Wsr-m?^c.t-R^c-stp.n-R^c m pr Imn*) in the sixth decade of Ramesses II's reign. In this office, he succeeded Yupa (011/USC), and preceded a man named Neferrenpet, of whom no tomb is yet known. The dates known for this official suggest that the eastern edge of the plateau this far north was reached at around the early sixth decade of Ramesses II.

The second tomb owner for whom we have fixed dates, is Neferrenpet. He served as high priest of Ptah (*sm wr-hrp-hmw.w*) and vizier of the north (*im.y-r niw.t t3.ty*). He first attained the latter office at around year 50 of Ramesses II. He held the high priestly title in the sixth²³⁴ or seventh²³⁵ decade of the king's reign. In both offices he succeeded (Pa-)Rahotep (020/USC), who was buried at Sedment, and who is known to have built a *ka* chapel in the Unas South Cemetery, somewhat south of the tombs of Pay (017/USC) / Raia (042/USC) and Ry (038/USC). The dates available for Neferrenpet suggest that he started construction of his tomb somewhere in the sixth decade of Ramesses II, at a time when he had attained the first of these high offices.

One statue derived from his Memphite tomb, now in Leiden (AST 16), was usurped by Neferrenpet's namesake (035/USC), the vizier from the 20th Dynasty reign of Ramesses IV.²³⁶ It suggests that the later Neferrenpet embellished the tomb of his predecessor for his own use. Jacobus van Dijk even suggests that the 20th Dynasty Neferrenpet added a forecourt to the former's tomb, because from this court, a tomb shaft gives access to the burial chamber.²³⁷ A tomb shaft situated in the forecourt is indeed unusual, and its presence there

²³² KRI III, 147: O. Louvre 2261.

²³³ Staring (2014–2015), 70–71, 76.

²³⁴ According to Nouh (2010), Neferrenpet became high priest of Ptah in year 55 of Ramesses II.

²³⁵ Raedler (2011), 129, table 1.

²³⁶ Raedler (2004), 394 n. 470.

²³⁷ Van Dijk (2018).

may point to the fact that it concerns a secondary burial—i.e., a burial following that of the main tomb owner, and not concerning his immediate family members, who would normally have been buried in the subterranean complex accessed from the same tomb shaft. The tomb shaft in the forecourt was therefore likely introduced at a later stage. The suggestion of a forecourt added later seems highly unlikely, however, because tombs 055/USC, of the royal butler (*wb*; *nsw*) Tasahui, which dates to the reign of Ramesses II, and 006/USC of Amenemone, reckon with the tomb of Neferrenpet as a whole. The northwest part of the tomb of Amenemone appears to be built against the south exterior wall of the inner and outer courtyard of Neferrenpet—although, alternatively, Neferrenpet might possible have built over part of Amenemone's tomb; either way, the two tombs were built close in date. The fact that Tasahui built his tomb north of the area occupied by the forecourt of Neferrenpet, and not further south, in front of the supposed Phase 1 structure of the vizier, suggests that the forecourt was already there when Tasahui started building his tomb.

In conclusion, the order of appearance of tombs in this Ramesside cemetery is difficult to ascertain. The cemetery grew in a northward direction, as well as from west to east. Thus, in those instances where multiple tombs are built in front of one another, it is most likely that the westernmost tomb was built first and the one to the east later. This is clear from the example of Amenemone, where the southwest corner of the tomb pyramid is built on the entrance porch of \circ_{36}/usc of Neferhotep, a chamberlain of the king (*im.y-r funt n.y nb t3.wy*). The order of appearance of the three tombs north of Neferrenpet would thus logically be \circ_{65}/usc (anonymous), followed by \circ_{33}/usc (Nebmehyt, general), followed by \circ_{55}/usc (Tasahui, royal butler).

4.12.4 Amplification of Tomb Space: The Example of Tia and His Household

The amplification of funerary architecture is best exemplified with the tomb of Tia (057/USC), the brother-in-law of the king (see also Section 4.11.2). The initial forecourt contained two burial shafts each associated with a stone-built chapel. The shaft and chapel in the south were built for Iurudef (003/USC), a scribe of the treasury ($s\check{s} n.y pr-hd$). He was a subordinate to Tia in the state treasury. Further monuments of the Tia's from Kafr el-Gebel also feature Iurudef,²³⁸ bearing the title of overseer of works of His Lord in Rosetau ($im.y-rk_3t.n.y nb=fmr-st_5.w$), attesting his close personal relationship to his superior. This rela-

²³⁸ Bács (2019); Abdel-Aal (2000).

tionship was further materialised when Iurudef was given burial space in Tia's tomb, replete with a memorial chapel. Iurudef also features on a stela along with Amenemheb Pakharu, the main dedicator, together adoring their superior, Tia.²³⁹ This stela might originate from the destroyed chapel opposite that of Iurudef in the north of the forecourt (116/USC),²⁴⁰ or it may derive from the Kafr el-Gebel monument. It is not known when the funerals of Iurudef and Amenemheb took place. Their respective tomb shafts received multiple burials. The burial spaces accessed from the chapel of Iurudef accommodated at least nine members of his family.²⁴¹ Another two burial complexes were accessed from shafts located in the forecourt of the tomb. The newly added forecourt was made of mud bricks and likely dates to the second half of the reign of Ramesses II. Since the forecourt did not form an integral part of the original tomb plan, the superstructure was expanded to create additional burial space not foreseen upon initial construction. The extant north wall of the forecourt of Horemheb served as the new court's south wall, while little more than a doorjamb was added to the north face of Horemheb's north pylon tower to make the south end of the east wall. Two burial shafts were cut in the northeast (115/USC) and southeast (114/USC) corners of the courtyard. The lower half of a stela associated with the northern shaft depicts various individuals who, according to the text labels, were members of a single family.²⁴² The half stela does not offer information regarding their relationship to Tia. Perhaps these individuals served in Tia's household, like Iurudef did, or, given the rather late date of the creation of their burial space, they serviced the offering cult of their patron and took care of the general upkeep of the building. The example shows that in the course of the Ramesside period, various burial spaces and cult places within a single tomb complex could serve to accommodate the extended household²⁴³ of a single high-status main owner.²⁴⁴ The available evidence indicates that the household included not just the family members of the high-status main tomb owner, but also his subordinates in office and their respective family mem-

bers.

²³⁹ Durham, Oriental Museum N. 1965.

²⁴⁰ Raven (1991), 4 n. 4.

²⁴¹ Raven (1991).

²⁴² Raven et al. (2011b), 156–158, 160–161.

²⁴³ Cf. Moreno Garcia (2012).

²⁴⁴ The custom is of course not limited to Saqqara: similar patterns have also been observed, for example, in the New Kingdom necropolis at Sedment, in particular in relation to the large, multi-roomed Ramesside tombs. See e.g., Franzmeier (2017), 362–369.

4.12.5 Segmentation of Space in the 'Old' 18th Dynasty Cemetery

In the second half of Ramesses II's reign, the segmentation of available cemetery space in between the existing tombs continues further. The difficulty with evaluating the development, is that most structures antedating the larger monumental superstructures cannot be dated with any precision. In publication, these are usually considered 'Ramesside', 'late 19th Dynasty', or '19th–20th Dynasty'. It is possible, therefore, that some of the structures discussed in the next section, covering the late 19th Dynasty to the end of the New Kingdom, were actually built earlier, in the second half of Ramesses II's reign.

In the area immediately north of the tomb of Maya (028/USC), a small cluster of three modest tomb chapels are being excavated at the moment of writing this book. These structures are founded on a surface that is 1.60 m higher than the floor level of Maya's forecourt, which goes to show that the landscape outside the large tombs changed drastically in the course of almost one century. The smallest of the three chapels, 087/USC, is built at the outer corner of the northern lateral chapel and the forecourt. This corner may have served as a sort of courtyard for the burial of the anonymous owner of 087/USC. The chapel measures only 1.05×1 m, with an inner space of no more than 80×80 cm.²⁴⁵ The relief-decorated slabs of limestone served as the chapel's north, west, and south walls, preserved to a height of less than a metre. A tomb shaft east of the chapel gives access to the subterranean burial chamber.

The owners of the two other Ramesside chapels in this area, o88/USC and o89/USC, are also anonymous to us. Their chapels are fragmentarily preserved, and their tomb shafts have not been excavated at the moment of writing. Chapel o88/USC is divided in two by screen walls, and has a north-south oriented rectangular shaft to the east. Chapel o89/USC has one room, with the bases of pillars preserved at the east side, which results in a very narrow opening into the chapel area. Little remains of the iconographic programme; however, the lower part of the stela in the west wall preserves half statues of (presumably) the tomb owner with his wife and child (two mirrored groups), with a row of seated deities represented as half-sculptures above.²⁴⁶ One of the two sculptures of the male individual represent him with shaven head, which suggests that he served as a priest. The sculpture as a whole is reminiscent of Old Kingdom wall statues found in mastaba tombs. One may also think of the stela depicting the Ptahmose–Meryptah family portrait from the reign of

²⁴⁵ Raven et al. (2019), 139-141, figs 12, 14.

²⁴⁶ Del Vesco et al. (2019), 9-11.

Amenhotep III (see Section 4.3.3). An east-west oriented rectangular shaft lies to the east of the chapel.

The three chapels in this area were all built on the approach to the nowanonymous early 19th Dynasty tomb 090/USC. Chapel 088/USC is even situated right in front of its entrance doorway, a mere 2m to the east. Visitors on their way to the larger tomb, undoubtedly built for a high-status patron, were required to pass the Ramesside chapel, thus maximising its visibility and exposure to possible visitors and bringers of offerings.²⁴⁷ The location right in front of the entrance doorway may have been prime choice, suggesting that o88/USC was built first, followed by 089/USC and finally 087/USC, set up in the remaining nook of the formerly open space around the tomb of Maya. The possible identification of the male individual buried in 089/USC as a priest might perhaps suggest that the owners of these chapels were priests, including those in service of the offering cults of one or more of the nearby monumental tombs. Indeed, one of the few chapels for which we have a known owner, 056/USC, was built for a priest (of Ptah), Tatia. Another individual associated with the temple of Ptah, Raia (041/USC), a chief singer of Ptah Lord of Maat (hr.y hsw.w Pth nb M_{3} , built his comparably-sized, single-room chapel against the south wall of the tomb of Paser (021/USC). The rim of the burial shaft east of the chapel lies alongside the entrance doorway to Paser's forecourt. The positioning suggests that Raia reckoned with future visitors (foremost of whom priests) to Paser's tomb to walk past (and potentially see and visit) his.²⁴⁸

Not only priests or other staff of the temple of Ptah were in a position to build funerary chapels in this part of the cemetery. The large tomb shaft south of Raia's chapel belongs to a man named Nennaemdiamun ($_{037}/_{USC}$), who was a head of sandal-makers (*hr.y tb.w*). The stela identifying this man was found on the pavement of the destroyed chapel west of the shaft.

Further to the west, also partly touching on the tomb of Paser, the remains of a larger tomb structure were noted (007/USC), but not fully excavated. *Djed*

²⁴⁷ That tomb 090/USC was still accessible (and accessed) in the Ramesside period is confirmed by the stratigraphic sequence of archaeological deposits: a thick layer of rubble, marl, and pottery sherds of the Ramesside period connect the exterior surface of the tomb with the interior. This layer partly covers the column bases inside the courtyard. See Del Vesco et al. (2020), 67–71.

A small number of votive stelae found inside the antechapel of Paser give us a sense of their identities. See Martin (1985), 20, 22–23, cat. 7–9, pls 12, 30. One of the stelae (cat. 8) gives the name and title of the priest who dedicated the votive stela as: chief of the offering table of Ptah (*hr.y wdh.w n.y Pth*) Tenerdipara. He is depicted standing before an offering table, censing and libating, with another male figure and a female in his following, presumably his spouse and son.

pillars likely deriving from this tomb identify the owner as Amenmose, head of guardians of the documents of the king (*hr.y szw.ty* [*n.y*] *sš.w n.w nb tz.wy*). Only a corner of the superstructure was unearthed in excavation, and the surrounding area has not been further investigated. Yet, the fact that this tomb was built so close the pre-existing building of Paser suggests that available space was becoming scarce in this area also.

In the cemetery further east, in between the monumental late 18th Dynasty tombs, the surface level was raised by natural and anthropogenic actions, on average 60 to 90 cm. A variety of funerary structures were built in this area later in the New Kingdom. Thus, a man named Amennakht (008/USC) set his stela against the east face of the north wing of Horemheb's entrance pylon. His stela was founded on a rubble floor level. The tomb shaft likely associated with the stela may be located in the unexcavated area further to the east.

The late 19th Dynasty stela of an anonymous individual (104/USC) was similarly set against the north exterior wall of Raia's forecourt (Fig. 63).

The custom of building a chapel against the walls of an extant funerary monument is rather widespread at this time. The eastern façade of the tomb of *NN* (082/USC) saw the construction of two chapels, one against the east side of the north wing of the entrance pylon, and another to the south. Only the base once supporting a stela remained of the northern chapel, and a small, anepigraphic fragment survived *in situ*. The associated tomb shaft lies immediately to the east. The southern chapel was found better preserved. It was built of limestone blocks, and preserved the limestone pavement supporting a stela, found *in situ*. It identifies the owner of this small chapel as Merymaat (031/USC), controller of the divine offerings (*sš hrp htp.w n.w ntr*). The tomb shaft belonging to this chapel has not yet been located.

A better preserved chapel (105/USC), albeit anepigraphic in its present state, was built against the east side of the south wing of Ry's (038/USC) pylon façade (see Figs 57-58). This chapel was fitted in the space between the annex built in front of Ry's entrance and the wall belonging to a yet unidentified tomb in the south. The rims of two tomb shafts were found to the east, although it is unlikely that either of the two belonged to the chapel originally. The larger tomb shaft appears to predate it (and perhaps even predate the tomb of Ry), whereas the smaller shaft could possibly be dated to the Late Period.

Roughly halfway between the tombs of Ry (038/USC) and Meryneith (032/USC) stood a four-sided stela, measuring $82 \times 45 \times 45$ cm. There are few parallels for stelae inscribed and decorated on all four sides. The stela of Samut apparently stood there not associated with a built superstructure, its rectangular tomb shaft situated to the east. Such a remarkable monument would have stood out in this part of the cemetery, which became increasingly crowded with



FIGURE 63 The stela of an anonymous individual (104/USC) set against the north wall of the forecourt of Raia (042/USC) PHOTOGRAPH COURTESY OF THE RIJKSMUSEUM VAN OUDHEDEN, LEIDEN

chapels. The uniqueness of the monument, and the fact that it could be seen and read from four sides, may have increased its efficiency in attracting future visitors. The monument is inscribed for Samut ($_{52}/_{USC}$), a stone mason ($\underline{h}r.ty$ $n\underline{t}r$). Such a craftsman was in a pre-eminent position to produce such a unique monument. Note that Tia ($_{57}/_{USC}$) had two near-identical (albeit larger) foursided stelae made for his monument at Kafr el-Gebel (ancient Rosetau) near Giza,²⁴⁹ one of which is now in the Cairo Egyptian Museum (JE 89624).²⁵⁰ It is hypothetically possible that Samut was involved in making the stelae for Tia.

4.12.6 A 'Temple of Eternity' for the Vizier and High Priest of Ptah, (Pa-)Rahotep

A number of monuments of unknown provenance point to the existence of a memorial chapel at Saqqara built for the Vizier and High Priest of Ptah, (Pa-)Rahotep (020/USC), who held office in the second half of the reign of Ramesses 11.²⁵¹ This high official is well known for his tomb at Sedment, located c. 90 km south of Memphis near the entrance to the Fayum.²⁵² One of the monuments include a stela, now in Cairo.²⁵³ The rectangular stela is made of red granite, measures $157 \times 83 \times 34$ cm, and is inscribed on all four sides. The two broad sides contain text and image, and the two narrow sides are each inscribed with an additional three columns of text.²⁵⁴ It includes an Appeal to the Living,

²⁴⁹ The floodplain site of Kafr el-Gebel is located roughly halfway between Saqqara and Giza, and held a sanctuary associated with the cult of Sokar. The site is today covered by a modern settlement.

See Bács (2019), for the Kafr el-Gebel monument of Tia, and the context of the four-sided stelae, an "uncommon and special type belonging primarily within the context of temples". The stela is published in Martin (1997), 46–47, pls 96–97. See also: Pasquali (2021). The iconographic programme of the four-sided stela now in Cairo is paralleled on the pyramidion (Cairo TN 7.11.24.1) of Amenhotep Huy [382], mayor of Memphis (*hz.ty-^c wr m Mn-nfr*), *temp*. Ramesses II, whose tomb is now lost. See: Myśliwiec (1978). Amenhotep Huy held a number of the titles previously held by Ptahmose (027/USC), which situates him in the third decade of the king at the earliest, and which makes him a contemporary of Tia and possibly also Samut. See Staring (2015a).

²⁵¹ See e.g., Raedler (2011), 135–154; (2004), 277–416. The viziers Rahotep and Parahotep have long been considered to be two different individuals. For the identification of the two men as the same individual, see Raue (1998).

²⁵² Sedment, Cemetery B, Tomb 201, first published by Petrie/Brunton (1924), 28–31, pls 71–76. See also Franzmeier (2017), I, 220–229; II, 776–813, (2013), 63–64.

²⁵³ Cairo, Egyptian Museum JE 48845 = SR 13494 = TN 14.4.24.4: Moursi (1981).

²⁵⁴ KRI, 111, 53–55; Moursi (1981), 321–329.

and reveals that the vizier and high priest had a 'temple of eternity' (*hw.t n.t* nhh) at Saqqara. The text is discussed in more detail in Chapter 6. The present section explores the provenance of (Pa-)Rahotep's monument.

The Memphite provenance of the stela is recorded in the *Journal d'Entrée* of the Cairo Egyptian Museum. To the entry was added that the object had been in the museum since the time of Mariette.²⁵⁵ Many years after Mariette, additional inscribed stone elements bearing the name and titles of (Pa-)Rahotep were unearthed, likely deriving from the very same monument. These finds can help us narrow down the area where the monument might have stood. The first indication is given by a find made in 1955. Zakaria Goneim, who excavated the step pyramid of Horus Sekhemkhet to the west of the New Kingdom cemetery, found a red granite naophorous statue (with an image of Ptah) near the site of the monastery of Apa Jeremias.²⁵⁶ Jean-Philippe Lauer reported the find in the following year:²⁵⁷

Cette statue fut probablement érigé en l'honneur de Rahotep dans un petit sanctuaire de Ptah édifié en ce point. Quelques blocs de calcaire des murs de ce temple ont, en effet, été trouvés près de la statue.

Goneim did not move the statue from where it was found. It was only in 1972 that the Saqqara inspectorate returned to the find spot, removed the statue, and transferred it to the open air museum at Mit Rahineh, where it has been on display since 1972.²⁵⁸ According to their report, the statue was found 275 m south of the Unas causeway and 130 m southwest of the ruins of the Jeremias monastery,²⁵⁹ which allows us to suggest that the statue was found c. 30 m south of the tomb of Pay (017/USC). The siting of (Pa-)Rahotep's monument in this general area of the cemetery is further corroborated by the finds of additional stone elements inscribed for the vizier. The former (EES-)Leiden expedition

²⁵⁵ It was registered as late as 26.11.1924, around 65 years after it had entered the museum collection: Moursi (1981), 321–329. See also Pasquali (2017), 575.

²⁵⁶ Leclant (1956), 256; Lauer (1956), 62-63; Altenmüller/Moussa (1974), 1-14.

²⁵⁷ Lauer (1956), 63.

²⁵⁸ The statue has inv. no. MO2: Gräzer Ohara (2020), 50 (with figs 47–48), 268–271. According to Altenmüller/Moussa (1974), the statue was set up near the Saqqara ticket office.

Altenmüller/Moussa (1974). Leclant (1956), 256, reported that the statue was found some 50 m south-west of the monastery's ruins. The different distances can be easily explained, because the site of the Jeremias monastery is large and in 1955/56 more would have been visible than in 1972. It also makes a difference from where exactly the measurements were taken.

found a red granite fragment, probably part of a pyramidion, in the surface debris near the south wall of the tomb of Horemheb,²⁶⁰ and a limestone column fragment in the fill of the Late Period shaft 99/I, situated immediately south of the tomb of Horemheb.²⁶¹

The reconstructed location of (Pa-)Rahotep's chapel is somewhat remarkable, because near the end of the reign of Ramesses II, the 'centre of gravity' of the cemetery had moved northward. It is there that we find the tombs of the country's highest administrators. The southern end of the cemetery contained the century-old monuments of long-dead officials. Increasingly fewer people would have known who these officials were, and it is likely that some structures located in this area started to fall into disrepair. The cemetery also transformed into a quasi-labyrinth which became more and more difficult to navigate. That (Pa-)Rahotep built his chapel in this part of the cemetery suggests that it still saw many passers-by, arriving either from the south or from the east (see further in Chapter 6).

4.13 The 'Labyrinth' at Its Most Complex: Towards the End of the New Kingdom

Towards the end of the 19th Dynasty, the Unas South Cemetery had grown to its farthest possible eastern and northern limits. The escarpment beyond the edges of the plateau prevented the cemetery from extending any further. The same situation will have existed in the south, because this is where the earliest New Kingdom tombs are expected to be located. It is not presently known what the situation was like in the west. This part of the plateau has not been systematically excavated and documented by archaeologists in modern times. A part of this 'unexplored' area is covered by the geophysical survey map produced by a Scottish mission in 2009 (see Section 4.14). Its value is limited, however, because the technique used in the survey exclusively detects subsurface structures made of mud brick. Those made of limestone remain invisible on the map, which creates a considerable lacuna in our knowledge, since the later New Kingdom tombs are made of stone material. Thus, while these tombs are expected to have dotted the map, they do not show up in the survey map.

²⁶⁰ Schneider (1996), 93, NK 11. The fragment is inscribed with a selection of the most distinctive titles of this official, but does not include his name.

²⁶¹ Raven et al. (2011b), 58, no. 28 (Sak. 2003-R92).

4.13.1 The North Extent of the Cemetery in the 20th Dynasty

The cemetery extended as far north as the causeway of Unas, just west of the complex's boat-shaped pits (Fig. 64; Table 12). The cemetery appears not to have extended north of the causeway, as none of the excavations carried out in that part of the cemetery recorded architectural remains of tombs dated to the New Kingdom. The area between the south enclosure wall of Djoser and the causeway of Unas was extensively used for tomb building in the Old Kingdom. In one of the mastaba's in this area, that of Niankhba, located immediately north of the causeway of Unas, the tomb construction dossier of a scribe named Buqentuf was found by Quibell.²⁶² The dossier records the first stages of the tomb construction project for a royal scribe (sš nsw) and general (*im.y-r mš^r*) named May (168/USC), dated to year 15 of Ramesses III (20th Dynasty). It is the only such document known from the Memphite New Kingdom necropolis. Unfortunately, it is not known where the tomb of May stood, and this individual is not otherwise known to us. The find spot of the dossier, on the northern extent of the New Kingdom cemetery, suggests that the tomb of May stood close by. This suggestion is corroborated by the fact that the cluster of Ramesside tombs east of the mastaba of Minnefer includes a tomb built for an official bearing the same office title (i.e., Nebmehyt, 033/USC),²⁶³ and that no more than c. 20 m south of the mastaba of Niankhba stood the tomb of another official of the 20th Dynasty.

The western part of the limestone superstructure of the royal scribe (*šs nsw*), chief steward of the king (*im.y-r pr wr n.y nb t3.wy*), and overseer of works (*im.yr k3.t*) named Djehutynakht was excavated by the Freie Universität Berlin/Universität Hannover expedition in 2000–2001.²⁶⁴ The tomb was situated right on the edge of the rocky ridge cut in the time of Unas in conjunction with the construction of his causeway.²⁶⁵ The excavated western part of the tomb consists of a freestanding limestone pyramid, a tripartite chapel area, and a tomb shaft accessed from the courtyard. The burial chamber still contains the red granite sarcophagus. Only the foundations of the south and west wall

²⁶² Quibell/Olver (1926). The dossier includes the following papyri: P. Cairo 52002, 52003, P. MMA 3569 + Vienna 3934+3937+9352. See: Olsen (2018), 31–65; Soliman (2019–2020); (2017); Posener-Kriéger (1996); (1981).

²⁶³ It cannot be entirely ruled out that one of the anonymous tombs excavated in this area of the cemetery was in fact the tomb of May.

²⁶⁴ Youssef (2017), 276–281; Lacher-Raschdorff (2014), 98, fig. 18; Munro (2001). I thank Claudia Lacher-Raschdorff for kindly sending me a digital copy of the latter unpublished report.

²⁶⁵ The excavators initially identified this feature as the north wall of the tumulus of 2nd Dynasty King Ninetjer: Munro (2001).

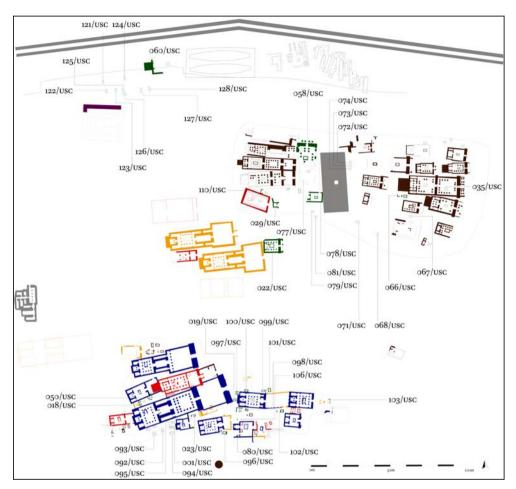


FIGURE 64 The Unas South Cemetery at the end of the New Kingdom IMAGE BY THE AUTHOR

TABLE 12
 List of tomb owners in the Unas South Cemetery, late 19th to 20th Dynasty

| Tomb no. | Date | Name | Titles |
|----------|--------------------------------|---------------|------------------------------|
| 001/USC | 19th / 20th Dynasty | NN | ? |
| 018/USC | Late 19th / early 20th | Pabes | Troop commander of mer- |
| | Dynasty | | chants, etc. |
| 019/USC | Late 19th to 20th Dynasty | [Pen]dua | ? |
| 022/USC | Ramesses II, after year 30, to | Paser | Chief of guardians of |
| | 20th Dynasty | | records of the army, etc. |
| 023/USC | Late 19th Dyansty, after | Penaa / | Priest of the carrying-chair |
| | Merenptah, to 20th Dynasty | Sementawy (?) | |

| Tomb no. | Date | Name | Titles |
|----------|-----------------------------|--------------|--------------------------------------|
| 029/USC | Ramesside | May | ? |
| 035/USC | 20th Dynasty, <i>temp</i> . | Neferrenpet | Vizier, High priest of Ptah |
| | Ramesses IV | | etc. |
| 050/USC | Late 19th to 20th Dynasty | Khay | Merchant of the treasury of the king |
| 058/USC | 20th Dynasty, Sethnakht– | Tjairy | Chief overseer of the roya |
| - | Ramesses III | · · | household |
| o6o/usc | 20th Dynasty | Djehutynakht | Chief steward of the King |
| o66/usc | Ramesside | NN | ? |
| 067/USC | Ramesside | NN | ? |
| o68/usc | Ramesside | NN | ? |
| 071/USC | Ramesside | NN | ? |
| 072/USC | Ramesside | NN | ? |
| 073/USC | Ramesside | NN | ? |
| 074/USC | Ramesside | NN | ? |
| 077/USC | Ramesside | NN | ? |
| 078/USC | Ramesside | NN | ? |
| 079/USC | Ramesside | NN | ? |
| 080/USC | Ramesside | NN | ? |
| 081/USC | Ramesside | NN | ? |
| 092/USC | Late 19th / 20th Dynasty | NN | ? |
| 093/USC | Late 19th / 20th Dynasty | NN | ? |
| 094/USC | Late 19th / 20th Dynasty | NN | ? |
| 095/USC | Late 19th / 20th Dynasty | NN | ? |
| 096/usc | Late 19th / 20th Dynasty | NN | ? |
| 097/USC | Ramesside | NN | ? |
| 098/usc | Ramesside | NN | ? |
| 099/usc | Ramesside | NN | ? |
| 100/USC | Ramesside | NN | ? |
| 101/USC | Ramesside | NN | ? |
| 102/USC | Ramesside | NN | ? |
| 103/USC | Ramesside | NN | ? |
| 106/USC | Ramesside | NN | ? |
| 110/USC | Late 19th / 20th Dynasty | NN | ? |

 TABLE 12
 List of tomb owners in the Unas South Cemetery, late 19th to 20th Dynasty (cont.)

of the tomb, and part of the foundation blocks delineating the three chapels were preserved; the rest had been disassembled long ago. Various fragments of relief-decorated blocks and other items were recovered in excavation.

The tomb of Djehutynakht is surrounded by late New Kingdom tomb shafts, dotting the map between the tomb's remains and the monument of Amenhotep II, c. 27 m to the southwest. The shafts penetrate the subterranean galleries of the 2nd Dynasty tomb of King Ninetjer, adapting the existing spaces and turning them into burial chambers facilitating multiple burials.²⁶⁶

The 19th Dynasty cemetery lies c. 65 m southeast of the west end of Djehutynakht's tomb superstructure. In this section of the cemetery, spaces between the large tombs made by high-ranking administrators of Ramesses II started to be filled in with new structures. Most notably, the 'street' west of the mastaba of Minnefer became locked in. Three tombs were located in the limited space available. The available space, or rather the lack thereof, influenced the orientation and architectural lay-out of the tombs. Thus, the tomb blocking the north end of the street, made for Tjairy, also known as Ramessesnakht (058/USC), the 20th Dynasty (*temp*. Sethnakht–Ramesses III) overseer of the royal household of Memphis (*im.y-r ip.t nsw wr n.yt Mn-nfr*), has a main axis oriented north to south instead of the usual east-west. The entrance is facing north, perhaps built along a much-trodden path accessing the cemetery from this direction. One may perhaps imagine something similar to the situation today, where a foot path leads up against the face of the slope from the causeway of Unas c. 11 m below.

The positioning of the tomb of Tjairy (058/USC) in the street to the west of the mastaba of Minnefer affected the accessibility of the anonymous tomb (118/USC), which, given its dimensions, will have belonged to a high-profile official of Ramesses II's reign. The tomb of Tjairy is built right in front of its entrance doorway (Fig. 65). Yet, judging from the published plan of the tomb by Tawfik,²⁶⁷ as included in the total map of the concession area, 118/USC remained accessible—albeit via the tomb of Tjairy, through an opening in the west wall of the pillared courtyard.

The two tombs south of 118/USC are of unknown ownership. Very little remains of 077/USC, situated in the middle. The southern tomb, 078/USC, is somewhat better preserved. The structure is built right against the west wall of the mastaba of Minnefer, which meant that it could not be entered from the east. It is interesting to note that the entrance to the tomb's single courtyard is

²⁶⁶ Lacher-Raschdorff (2014), 97-99, fig. 18; (2011), 545-547.

²⁶⁷ Tawfik (1991), 406, fig. 1.



FIGURE 65 The ruinous remains of the tomb of Tjairy (058/USC) PHOTOGRAPH BY THE AUTHOR, 2017. REPRODUCED WITH KIND PERMISSION BY OLA EL-AGUIZY/CAIRO UNIVERSITY

not in the south, opening towards the cluster of tombs made for high-profile officials of Seti I-Ramesses II, but to the north. Here, a very narrow alley offers access to 078/USC. Ancient visitors would have passed the east exterior walls of 058/USC and 077/USC on their way south. This alley did not continue further south, because the positioning of the east wall of 078/USC leaves no space to the adjoining mastaba of Minnefer. The tomb's position did not turn the alley into a dead-end road, however, because it would have made a 90 degrees turn west, opening towards the tomb of Wadjmose (013/USC). A number of limestone chapels were made in the area between 078/USC and 023/USC. These all date to the later New Kingdom.²⁶⁸ In their choice of location, the owners of the chapels took the living visitors to the extant structures in this area into consideration. Thus, chapel 110/USC (the name of the owner not preserved) was built in the space between the north wall of the tomb of Wadjmose and the south wall of the tomb of Huynefer (045/USC), thereby closing the street between the two.²⁶⁹ The chapel possibly built for a man named May (029/USC) is built right in front of the entrance to the tomb of Wadjmose. The extension of the west wall to the north, which has the appearance of a sort of annex, may have been

²⁶⁸ El-Aguizy (2007a), 44, fig. 14; Tawfik (1991), fig. 1.

²⁶⁹ Note, however, that the west ends of both tombs nearly touch, which raises the question in how far the street could be used as a thoroughfare.

built so shield off the space between the chapel and the larger tomb to the west, thereby 'forcing' people to walk past the entrance of 029/USC on their way to 013/USC.

The rims of at least five tomb shafts were recorded in this area of the cemetery, three of which are dated to the New Kingdom. In their present state of preservation, these are not associated with remains marking the burial above ground. Given the date late in the New Kingdom, their possible superstructures would have been made of limestone blocks, removed from their original positions long ago. No information is available about the two shafts situated west of o78/USC. If the eastern one of the two proves to be of New Kingdom date, its location is noteworthy, because an associated chapel or freestanding stela would have stood in the middle of the alley leading from the corner of o78/USC and the mastaba of Minnefer in the east to the tomb of Wadjmose in the west: a further example of a tomb owner 'laying claim' to a highly visible and muchfrequented spot in the cemetery.

More tomb shafts are located in the part of the cemetery east of the mastaba of Minnefer. There is not much information available about these features. Two burials were set in between the larger, extant superstructures. The first, 067/USC, lies in the space between 002/USC of the Royal Butler (*wb; nsw*) Ianefer and 036/USC of the Chamberlain of the King (*im.y-r hnt n.y nb t3.wy*), Neferhotep. No remains of a possible superstructure associated with the shaft were noted in the preliminary excavation report.²⁷⁰ A possible chapel would have 'blocked' the street between the two larger structures. The second burial in this part of the cemetery, o66/USC, lies between the west ends of o36/USC and 034/USC, the tomb of the Vizier and High Priest Neferrenpet. The location is rather curious, because it could not have been accessed from the east at its time of construction, since the 'street' is closed by the skewed position of the tomb of Amenemone, 006/USC. This would suggest that the chapel was accessed from the south. The choice of location in close proximity to the tomb of Neferrenpet may have been of greater concern than a wish for optimum accessibility or visibility from the point of view of the living.

4.13.2 The Old 18th Dynasty Cemetery in the 20th Dynasty

The patterning of burials in the southern extent of the Unas South Cemetery attained the form of an increasingly complex labyrinth. At this stage of the cemetery's life, no more large tombs were added; instead, the increasingly scarce available spaces in between the larger 18th Dynasty and more modest

²⁷⁰ Tawfik (1991), 405, fig. 1, pl. 57c, 59b.

19th Dynasty tombs are claimed by individuals of lower rank. The majority of burials recorded in excavation are anonymous, because in general very little remains of the structures that marked them above ground.

In Section 4.11.2 we saw that Tia (057/USC) built his tomb against the north wall of Horemheb's tomb (046/USC), and in the process partly disassembled the east part of the superstructure of Ramose (039/USC). The arrival of Tia's tomb created an open 'square' bound by the tombs of Ramose, Tia, and Horemheb, and the wall built by Irdjedy (012/USC) in the west. This largely locked-in space could only be accessed from the north, via the new doorway in the north wall of Ramose's forecourt and the now-demolished south wall. In the 20th Dynasty, this space was used to construct a small family burial complex, consisting of the tripartite chapel of Pabes, troop commander of merchants of the house of Ptah (*hr.y-pd.t šw.ty n.y pr Pth*), and the two-room chapel of Khay, gold-washer of the king/the treasury (*i'w nbw n.y nb t3.wy/pr-hd*) and merchant of the treasury of the king (*šw.ty n.y pr-hd n.y nb t3.wy*). Pabes identifies himself as son of Khay.²⁷¹ The genealogy would normally suggest that Khay built his chapel before Pabes.²⁷² The former chapel is indeed situated at the most prominent spot, right across the entrance into the forecourt of Ramose. Khay positioned himself next to Ramose, thereby extending the forecourt. The chapel was built on a deposit of *tafl*, raising it above the forecourt, thereby adding to its visibility from the entrance area in the north-and possibly even beyond, from the street between Maya and Ramose. Khay did not build his chapel against the north exterior wall of Horemheb's inner courtyard. In not doing this, he may have reckoned with the chapel of Irdjedy (012/USC) further to the west, which could only be accessed by passing through the space left between Khay and Horemheb. Pabes, son of Khay, later used the open space to the west to create his chapel, thereby blocking Irdjedy off from any possible future visitors. The space in between Pabes and Khay, bound by the exterior north and south walls of Ramose and Horemheb, respectively, turned into a forecourt.

The titles given to publications of many a monumental elite tomb (such as 'The Tomb of N') suggest that they were built to accommodate only the tomb owner—and his wife. The tomb decoration often paints a rather different picture, as it depicts the owner alongside his family and/or those otherwise related

²⁷¹ Martin (2001a). For the suggestion that Pabes should be an adopted son of Khay, see Weiss (2019a), 68–70.

²⁷² The example of the tomb of Nebnefer and Mahu (030/USC) indicates that father and son could have also started building a tomb in concert.

to him.²⁷³ Their presence would suggest that they too were buried in the same complexes.²⁷⁴ The skeletal material often found in the tombs' subterranean spaces appears to confirm the suggestion that multiple individuals were buried there. Yet it is often impossible to match the physical remains with the individuals mentioned in tomb decoration—also noting that it is often very difficult to tell which skeletal remains were associated with the tomb owner and his family, since almost without exception all shafts in the cemetery were accessed in later periods for (mass) burial, and by robbers.²⁷⁵ Nevertheless, in the skeletal remains uncovered from the burial chambers of the chapels of Khay (43 individuals) and his son Pabes (15 individuals), family relations have been suggested. A more detailed morphometric study that could reveal features of blood relationship is pending, however.²⁷⁶ Despite the inconclusive state of the evidence, there is scholarly consensus that family commemoration was indeed a vital part of tomb complexes.²⁷⁷

Elsewhere in the former 18th Dynasty cemetery the decreasing available space was used for the installation of above-ground burial markers. These take the form of small chapels-of which often very little remains today-or stelae set against the exterior walls of the extant larger tombs. Since generally so little survives of these structures, the archaeological reports often mention little more than their approximate dimensions and indicate their location on a plan of the excavation site.²⁷⁸ The tomb shafts are usually not fully excavated, which means that we do not have access to possible information from the funerary material (e.g., shabtis) to tell us something about the identity or social background of the deceased. The chapels are certainly in need of a more thorough study, and it is indeed rather contradictory that we know so little about the most commonly attested tomb types in the cemetery. After all, there are more small chapels of later New Kingdom date than monumental 18th Dynasty tombs. Part of the problem is the state of preservation, while another part are the priorities and main interest of the excavators. It suffices here to note that there existed a large variety of chapel forms and sizes, suggesting a wide social

- 276 Strouhal/Horáčková (2001), 65–66.
- 277 Dorman (2003), 30–41.

²⁷³ Cf. e.g., the Saqqara tomb of Thutmosis (363/Bub), chief of outline draughtsmen in the Place of Truth (*hr.y sš kdw.t m S.t-Mʒ^c.t*), late 18th Dynasty, *temp*. Amenhotep ا

²⁷⁴ Staring (in press, a).

²⁷⁵ Dorman (2003), 39; Seyfried (1995), 219–231.

²⁷⁸ E.g., Raven/Van Walsem (2014), 30–33; in some cases, no measurements were taken and no precise location given (e.g., shaft 2003/17, located somewhere north of the forecourt's north wall).

demographic range in the group of individuals who were able to have their burials marked above ground in this part of the cemetery at this time. The spatial patterning of the shafts (once associated with a chapel or stela) allows us to make statements about the use of space, both with regards to the placement of burials as well as the (ever-changing) movement of people through the cemetery.

All around the tomb of Meryneith (032/USC), to the north, west, and south, the rims of tomb shafts are visible, sometimes with the remains of their associated chapels. 100/USC is noted above in connection with the construction phases of Horemheb's tomb (046/USC). The shaft and its appertaining chapel were presumably wedged between the north wall of Meryneith's chapel area and the south wall of the largely unexcavated tomb 120/USC. The chapel's position would have closed one of the eastern approaches towards the tomb of Horemheb—a strategic choice in view of attracting the attention of visitors. Until the end of the New Kingdom, the tomb of Horemheb featured a cult for the deified king, and graffiti scratched into the wall surfaces on the interior and exterior indicate that people indeed visited the monument.²⁷⁹ Building a memorial chapel or tomb structure along one of the routes leading up to the former private tomb which turned into a memorial temple would have been in high demand.

The scanty remains of more chapels with associated tomb shafts were found further to the east, along the north walls of the tomb and fenced-off forecourt of Meryneith. The position of 101/USC is noteworthy, because at some stage, a c. 1m wide opening was created by cutting through the mud-brick wall of the forecourt. The resulting opening was not further furnished with door jambs as was the case in the opposite south wall of the forecourt, created at an earlier stage. If the creation of the opening proves to date to the late New Kingdom, it may be related to the increasing level of difficulty the visitor to the tomb of Meryneith would have faced in attempting to reach it.

At least two stelae were set up against the exterior east side of the pylon towers of Horemheb's tomb. The 19th Dynasty stela of Amennakht (008/USC) was set against the east side of the north tower, and the stela of [Pen]dua (019/USC) and his family stood against the southern tip of the south towers' east side (Fig. 66a–b). The associated tomb shaft, which lay to the east, occupied the available space between the western slope of Meryneith's tomb pyramid and the pylon wall of Horemheb. At the time when [Pen]dua selected this spot for burial and commemoration, the narrow space between the two extant late 18th

²⁷⁹ Staring/Perfetti (2020), 73-80, with further references.



FIGURE 66A The late 19th to 20th Dynasty stela of Pendua (019/USC) PHOTOGRAPH COURTESY OF THE RIJKSMUSEUM VAN OUDHEDEN, LEI-DEN

Dynasty structures would have served as one of the few means to reach the cluster of tombs to the south. It means that people who wished to visit the tombs built for Pay and Raia (017/USC; 042/USC), Ry (038/USC), Meryneith (032/USC), and Hatiay (044/USC)—and their families, households, and descendants—as well as the numerous more modest chapels and stelae (106/USC and 102/USC were built at this time), were required to pass the stela of [Pen]dua. In so doing, curiously people also had to step over his tomb shaft, which was covered by stone slabs.

At this time, the only remaining possibility to access the above-listed cluster of tombs, was via the space between the east wall of Iniuia (009/USC) and the west wall of Pay (017/USC). All other approaches from the south and east had been closed by extensions of existing tomb superstructures and tombs built in the remaining spaces between them. It is in the area east of Iniuia, that (a) priest(s) named Penaa and/or Sementawy excavated a burial shaft.²⁸⁰ The shaft

²⁸⁰ It is not absolutely certain whether the tomb elements mentioning Penaa (nine wooden shabtis and a shabti box) and Sementawy (three shabtis) originally belonged with the burial associated with shaft 96/1. The relationship between Penaa and Sementawy is also unclear. The title held by Penaa is unknown; Sementawy was a priest of the carrying-chair (*w^cb* kny.t).



FIGURE 66B Stela of Pendua (019/USC), excavation no. SAK 2003—R083 Photograph courtesy of the rijksmuseum van oudheden, leiden was associated with a *tafl* platform supporting the two remaining slabs of limestone that formed the pavement of a small chapel. One slab was found to have a shallow rectangular recess, indicating the position of a stela. This stela, unfinished and anepigraphic, was found in the vicinity. To the west of this shaft, The area was fenced off by erecting a mud-brick wall between the northeast corner of Iniuia's tomb and the south wall of Horemheb. Another wall was built against the eastern façade of Iniuia, extending its south wall to the east, in the direction of the neighbouring tomb of Pay. The new wall appears not to have extended to the west wall of Pay—at least not in its present state; the wall may have been cut at a later state in order to create a passage between the largely closed-off area to the east and the hitherto unexcavated area to the south.

The cutting through of standing walls has been observed before, when due to the pyramid of Tia (057/USC) a new entrance needed to be made in the north wall of Ramose's (039/USC) forecourt. Something similar can be observed further south, where the western side mass of the tomb pyramid of Ry (038/USC) was cut away in order to create a narrow passage between this tomb and its western neighbour, Raia (042/USC) (Fig. 67). It opened the largely closed-off area from the south, and allowed people to access the tomb of Horemheb further north—on their way stepping over the tomb shaft of [Pen]dua, as we have just seen.

Another passage was created by cutting a doorway in the south-western wall of the courtyard of Ry's tomb ($_{038}/$ Usc; Fig. 67). The creation of a doorway could possibly be linked to the foundation of a modest chapel ($_{080}/$ Usc),²⁸¹ built against the north face of the wall of tomb $_{005}/$ Usc, in this study tentatively identified as the late 18th Dynasty tomb of Amenemone.

Along the passageway created by cutting through the pyramid of Ry stood a late 19th to 20th Dynasty chapel. It was built against the southeast corner of the tomb of Pay. This space used to be practically locked off, being surrounded by the superstructures of Pay (017/USC), Raia (042/USC), Ry (038/USC), and 005/USC (Amenemone?), all built one against the other.

Finally, the area south of Horemheb's inner courtyard saw much activity later in the New Kingdom. This is also where the earliest burials excavated thus far are located: the pit graves 048/USC and 083/USC from the reign of Amenhotep 111. The area continued to be used to bury individuals belonging to the lower strata of society (at least in comparison to the country's highest-ranking officials buried in monumental temple-shaped tombs). In this area were found

²⁸¹ Raven (forthcoming), chapter 4. Raven suggests that the stela of Akhpet (133/USC; excavation no. SAK 2013 R-50), found reused in a drystone wall built around the shaft of the tomb of Ry by antiquities diggers, stood in this chapel, see Raven (forthcoming), cat. 18.



FIGURE 67 In the 20th Dynasty, the mud-brick pyramid of Ry (038/USC) was cut away in order to create a passage between this tomb (bottom) and its eastern neighbour, Raia (042/USC) (top) PHOTOGRAPH COURTESY OF THE RIJKSMUSEUM VAN OUDHEDEN, LEIDEN

the remains of chapels set on raised platforms (made from the material excavated from the burial shafts), and shallow burials in reed mats, laid along the south exterior wall of Horemheb's tomb.

4.13.3 The Beginning of a New Chapter in the Life of a Tomb: Reuse for Mass Burial

Towards the end of the 19th Dynasty and the 20th Dynasty, the general upkeep of the fabric of some of the monumental tombs of the former 18th Dynasty cemetery was no longer being taken care of. This could have had various causes. For example, the line of descendants may have died out, or they no longer had funds to maintain the tombs and their offering cults. If the tombs, with their gradually deteriorating conditions, were also increasingly difficult to access, the buildings could potentially be repurposed. This is what has been observed in the tomb of Ptahemwia (025/USC). Towards the end of the 19th Dynasty, roughly 150 years after its construction, the now-abandoned tomb of the royal butler of kings Akhenaten and Tutankhamun was used for mass burial.²⁸²

²⁸² See also Staring (in press, a).

Select spaces in the superstructure were reappropriated to accommodate the burials of dozens of individuals. They are all anonymous to us, because they were not found with texts associated with them. Judging from the simple means of burial—wrapped in mats made of palm ribs and reed—they were of low social standing. The remains of 23 individuals were identified in the tomb's northwest chapel, three in the central chapel, and 56 in the southwest. The pottery associated with the burials suggests a date for the secondary burials in the late 19th and 20th Dynasties, and perhaps even continuing into the TIP (c. 1076–723 BCE).²⁸³ It is noteworthy that about 60% of the individuals laid to rest in the chapels were children, mostly babies and juveniles.²⁸⁴ The lowermost course of burials consisted exclusively of juveniles who were mummified and placed in yellow-painted wooden coffins.

²⁸³ Raven (2020), 46–49, 145–150, 268–279, 325–368.

²⁸⁴ Raven (2020), 325-368.

The Teti Pyramid Cemetery and the Cliff of Ankhtawy

5.1 Setting the Scene

The New Kingdom cemetery in the northern part of the North Saqqara plateau developed in an area well-known for its Old Kingdom funerary monuments. Two Old Kingdom pyramids dominate this part of the landscape, and the popular cults of its respective deified kings, Teti and Menkauhor, continued in the New Kingdom.¹Whether the large numbers of burials that clustered in this area were the result of the existing popular cults, thereby acting as a sort of magnets for tomb construction, or whether the kings' revived popularity was the result of the growing cemetery, is difficult to tell.² From a landscape phenomenology perspective, the pyramids and adjoining New Kingdom cemetery were ideally located at the entrance of the elevated desert plateau, along the route leading up to the Serapeum—the burial place of the sacred Apis bulls, the earthly manifestations of the Memphite city god Ptah.³ The presence of multiple religiously significant places added to the sacredness of the place, which will have made it a highly sought after place for burial. This included the area southeast of the aforementioned pyramids, which from the Late Period to the Greco-Roman period was the centre of the cult for the leonine goddess Bastet/Sakhmet, better known as the Bubasteion, which may have had a New Kingdom precursor. Sakhmet was the consort of Ptah, and together with Nefertem formed the Memphite triad of gods. It is in the southern limestone cliff, known as the Cliff (*dhn.t*) of Ankhtawy, that a number of rock-cut tombs were made during the New Kingdom for high-ranking individuals. This place, with its prominent cliff

¹ Morales (2006); Málek (2000).

² See Málek (2000) for the Old Kingdom kings as local saints in the Middle Kingdom.

³ One of the names for the Serapeum in ancient Egypt was Kemet: Gauthier (1928), 199–200. The Serapeum is not considered in detail in the present study, which focuses primarily on the Saqqara private tombs. Note that a not insignificant number of the high-ranking individuals buried at Saqqara (mainly in the Unas South Cemetery), are attested through e.g. shabtis and stelae with the burials of individuals Apis bulls. For a study of these individuals from the Ramesside period, see Frood (2016). The Serapeum was excavated by Auguste Mariette in the early 1850s, published as Mariette (1857). The Musée du Louvre has resumed research in the so-called Lesser Vaults, created during the reign of Ramesses II.

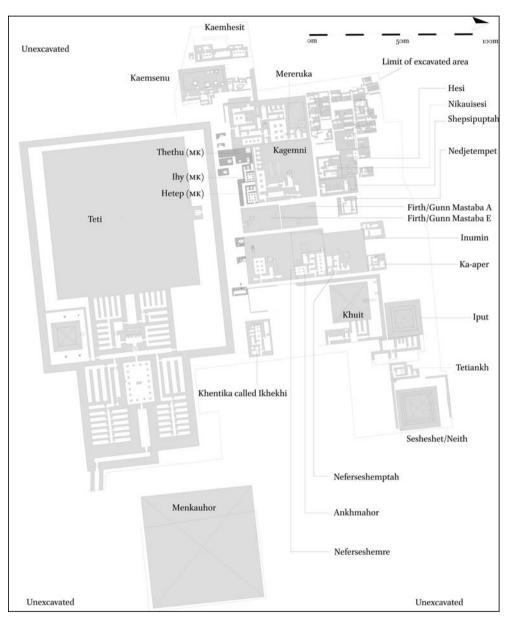


FIGURE 68 Old Kingdom and Middle Kingdom monuments in the Teti Pyramid Cemetery IMAGE BY THE AUTHOR

of bright limestone which peaked over the surrounding landscape, may have been situated along the procession route which connected Memphis and its temple of Ptah to the Serapeum.⁴

5.2 A New Kingdom Cemetery Founded on the Remains of the Old Kingdom

North of the pyramid of 6th Dynasty King Teti lay a closely-knit cemetery of mastaba tombs built for his courtiers, including the multi-room superstructures of viziers Kagemni⁵ and Mereruka (Fig. 68).⁶ These were first fully unearthed in 1893 by Jacques de Morgan (1857–1924) on behalf of the Egyptian Service des Antiquités.⁷ The mastaba tombs were laid down on a sort of grid forming various streets, including the so-called Rue de Tombeaux,8 first excavated by Victor Loret on behalf of the Service des Antiquités (Fig. 69).9 Burials continued to be introduced north and east of Teti's pyramid, well into the Greco-Roman period. This long-lived cemetery grew not only laterally, spreading over an increasingly larger area, but also vertically. As a result of the continuous accumulation of sand and rubble in between the tomb structures, by the time of the early New Kingdom, roughly 800 years later, the streets between the mastaba tombs had completely filled in, and largely covered the structures to their roofs. Little if anything would have remained visible of the celebrated Old Kingdom mastabas. Ancient visitors to the site would have seen not much more than the pyramids of kings Teti and Menkauhor-both no longer in pristine condition—as well as the upper parts of the eroded queens' pyramids.10

⁴ See e.g., Marković (2018); (2017); Jurman (2010), for the Apis cult and burial in relation to the wider sacred landscape of Memphis in the Late Period.

⁵ Harpur/Scremin (2006); Von Bissing (1905–1911).

⁶ Kanawati et al. (2011); Duell (1938).

⁷ The northeast corner of the mastaba of Kagemni had already been located by the Prussian expedition led by Lepsius half a century before, in 1843: LD, Text, I, 145–146 (LS 10: 'Grosses Psametichgrab mit Brunnen'). The same expedition had also seen the tomb of Mereruka, as indicated by the production of squeezes (Abklatschen) of select reliefs: Pieke (2013).

⁸ Capart (1907).

⁹ Loret (1899).

¹⁰ This situation is not reflected in the reconstructions offered by Sullivan (2020). She situates the New Kingdom chapels on the same elevation as the Old Kingdom mastabas, not taking into account the thick deposit of sand and rubble that had accumulated since the Old Kingdom. This reconstruction creates the false impression that the landscape had not



FIGURE 69 A view down the *Rue de tombeaux*, facing south PHOTOGRAPH BY THE AUTHOR, 2019. REPRODUCED WITH KIND PERMIS-SION BY MOHAMMAD M. YOUSSEF/MINISTRY OF TOURISM AND ANTIQUI-TIES, SAQQARA

The area covered by (pre-)modern archaeological excavations since the mid-19th century is roughly rectangular in shape and measures approximately 100 m north to south, and 230 m east to west. The area further to the north remains largely unexcavated, although early to mid-19th century diggers thoroughly worked this area over in search of collectable objects. A surface survey carried out by a Japanese-Egyptian mission to North Saqqara in 2016–2017 yielded finds pertaining to New Kingdom burials from the mid-18th Dynasty reign of Thutmosis III until the Ramesside period—the latter period yielding the largest quantity of remains.¹¹ The spatial distribution of the surface finds suggests that the cemetery grew laterally in a northward direction, with the core of the cemetery being closest to the pyramid of Teti.

changed, whereas in reality, it had changes considerably; the New Kingdom chapels were built in a landscape that was very different from that seen and experienced in the Old Kingdom.

¹¹ Kawai (2021a); (2021b), 331; (2020).

5.3 Methodological Problems with Virtually Recreating a Largely Lost Cemetery

The main problem with assessing the growth of the Teti Pyramid Cemetery is that a comparatively small amount of material remains have been preserved in situ. This problem is closely tied to the early exploration of the site. A large part of the cemetery was excavated in the (early) 19th century. The excavators generally made no records of their finds. The decontextualised objects and tomb elements subsequently entered the private collections of (initially) wealthy Europeans, and with the later sales of their collections, the elements of single tombs became dispersed over many public and private collections around the word. Subsequent early modern and later excavators shifted their focus to the much better preserved Old Kingdom cemetery that existed below that of the New Kingdom. It meant that the later tombs, built on a thick deposit of sand and rubble, were removed in their entirety to fully uncover the underlying mastaba field. The early excavators recorded and documented the later tombs and simpler burials in a rather haphazard way. The sheer number of archaeological teams involved in the excavation of this relatively small area in the last 150 years presents another complicating factor.¹² The concentration of so many different expeditions in this small area over so many years has led to a considerable fragmentation of data, both published and (importantly) unpublished. The quality and completeness of documentation also differs considerably from one publication to the other. Bearing these problems in mind, the first step towards analysing the growth of the cemetery is to produce the first complete map of the New Kingdom cemetery.¹³ This involves mainly overlaying and matching all available maps and plans pertaining to the study area.¹⁴ Not all documentation proves to be equally precise. For example, the distance between certain features

¹² Duell (1938) offers a succinct overview of archaeological work in this area of the necropolis until the mid-1930s.

¹³ Gessler-Löhr (2007a) laid the groundwork for a reconstruction of the New Kingdom necropolis north/northeast of the pyramid of Teti, focusing on the tombs dated to the pre-Amarna period.

<sup>Abd el-Raziq/Krekeler (1987), fig. 1; De Morgan (1897); El-Khouli/Kanawati (1988), pl. 1;
Firth/Gunn (1926), pl. 51; Giddy (1992), pl. 5; Giddy (1992), pls 1–4, Hawass (2000), fig. 8;
(2010), fig. 1, 2; (2011), figs 4, 6; James (1953), pl. 4; Kanawati/Abd el-Raziq (2001), 35;
Kanawati et al. (2006), pl. 2; Kanawati/Hassan (1996), pl. 1, Kanawati et al. (1984), pl. 1;
Lauer/Leclant (1972), pl. 35; LD, Text, I, fig. on pp. 145, 146; Loret (1899), pl. 1; McFarlane (2003), pl. 1; Ockinga (2012), fig. 1; (2011), fig. 2; (2004), pl. 51; Quibell (1909), fig. 4;
Quibell/Hayter (1927), pls 1–2; Sowada et al. (1999), pl. 2; Università di Pisa (2003); Youssef (2017), pl. 12.</sup>

(e.g., tomb structures) differs from one published map to the other. The actual locations of numerous structures can no longer be confirmed on site, because a large part of the former New Kingdom necropolis has long been removed. Moreover, the research project underlying the present work did not allow for a survey of the area, which ideally would geo-reference all structures still *in situ*. To overcome this problem, this study uses Google Earth satellite images and the information published in *The North Saqqara Archaeological Site: Handbook for the Environmental Risk Analysis* (2003), to rectify the available maps and plans. For all reasons just mentioned, it should be stressed that the reconstruction map of the Teti Pyramid Cemetery presented in this study claims no absolute accuracy. It serves the purpose of digitally recreating the lost New Kingdom cemetery in order to assess its structure and development.

5.4 Notes on the Extent of the Cemetery

The New Kingdom cemetery extended beyond the roughly rectangular area more or less systematically excavated north and east of the pyramid of Teti. It likely continues further to the north and west. A number of chance finds further afield corroborate this hypothesis. In 1843, Lepsius's expedition recorded the location of a seemingly isolated tomb superstructure (LS 8), c. 300 m northwest of the spot where they excavated near the northeast corner of the mastaba of Kagemni.¹⁵ The tomb belonged to a 19th Dynasty head of guardians (*hr.y s;w.ty*), named Meryre (221/TPC) (see below, Fig. 84). The area of the cemetery where the tomb of Meryre lies, according to Lepsius, has been subjected to the SGSP geophysical survey.¹⁶ The survey map highlights the subsurface structures of an extensive Old Kingdom necropolis. Possible tombs of the New Kingdom cannot be identified with certainty. The 'typical' Memphite temple-shaped tomb cannot be recognised in the structures detected below the surface. Simpler burials (i.e. those without a structure to mark their location above ground) are with certainty spread over a much larger area of the North Saqqara plateau. Early New Kingdom burials and material remains pointing to burials of Ramesside date have also been excavated further north of the pyramid of Teti, covering

¹⁵ LD, Text, I, 144. Lepsius notes that this tomb had been excavated by Solomon Fernandez, and that only a few blocks had remained in spring 1843. Lepsius copied two of the blocks found *in situ* in the tomb. The blocks were not taken back to Berlin, and may still lie at the site.

¹⁶ Mathieson/Dittmer (2007).

the area of the Early Dynastic cemetery.¹⁷ Numerous individuals were buried in pit graves cut into the interior spaces of Old Kingdom mastaba tombs, such as that of Khentika, called Ikheki, east of the pyramid of Teti.¹⁸ Such burials stretched over a large area, all the way to the Serapeum, located c. 1km west of the Teti Pyramid Cemetery. Located roughly halfway to that landmark, immediately north of the enclosure wall of the Djoser pyramid complex, the Old Kingdom mastaba of Rashepses (LS 16) proved to contain a number of simple burials of New Kingdom date.¹⁹ Further afield, closer to the Serapeum, a number of shaft tombs were recorded in excavation more than 80 years ago today,²⁰ and these may have formed part of a larger cemetery with similar burials clustered in that area. In conclusion, it is safe to say that the area of the Teti Pyramid Cemetery under study in this chapter forms just a small part of a much more extensive burial field. Therefore, the conclusions drawn from the material excavated in this spatially restricted section of the plateau, accessible through largely summary publications, may not be entirely representative for the cemetery as a whole.

5.5 A Cemetery of Pit-Burials

The earliest available New Kingdom evidence for burials in the Teti Pyramid Cemetery are pit graves (Fig. 70).²¹ These are attested from the very beginning of the 18th Dynasty, and as such represent a continuation of burial practices from the preceding Second Intermediate Period (c. 1759–1630 BCE).²² Individuals buried in shallow pits (e.g., laid in wooden coffins or wrapped in reed mats) cover practically the entire surface later occupied by New Kingdom tomb superstructures.²³ The pits were dug into the thick deposit of sand and rub-

¹⁷ Kawai (2021a); (2021b), 331; (2020); Ayers (2020); Bourriau (1991).

¹⁸ James (1953).

¹⁹ Al-Tayeb (2015); Höflmayer et al. (2013); Quibell (1909), 23; LD, Text, I, 165–170.

²⁰ Macramallah (1940), 71–76.

²¹ Parker (2017); Ockinga (2012), fig. 1; Ockinga (2011), figs 1–2; (2004), 124, pl. 52; Sowada et al. (1999); El-Khouli/Kanawati (1988), 42–48, pls 1, 41–49; Kanawati et al. (1984), 59–80, pls 1, 39–47; Quibell/Hayter (1927), 6–10, pl. 1; Firth/Gunn (1926); 66–83, pls 42–46.

Sowada et al. (1999), in the area northeast of the mastaba of Nedjetempet. For 'burial 21', cut into the exterior west wall of the mastaba of Tjetji, a date range of late Second Intermediate Period to early 18th Dynasty has been proposed: Kanawati et al. (1984), 65, pl. 41. The practice of interring the deceased in shallow pits has been observed in this area as early as the late Old Kingdom.

²³ See, for example, the telling photograph of Quibell's excavation in progress: Quibell/ Hayter (1927), pl. 6.1. It illustrates the incredible density of individuals once interred in shallow pits in this area of the necropolis (mainly of the Late Period and later).



FIGURE 70 Spatial distribution of New Kingdom pit-burials in the Teti Pyramid Cemetery, projected on the earlier Old Kingdom cemetery IMAGE BY THE AUTHOR

ble covering the earlier mastaba tombs, and the deceased are usually found at a level flush with the roofs of these earlier structures. The three clusters of pit graves visible in figure 70 do not necessarily represent the historic reality, because not nearly all archaeological expeditions that have worked in this area published data pertaining to the post-Old Kingdom strata. The spatial distribution of pit graves suggests that the New Kingdom surface covering the large mastabas such as Mereruka, Kagemni, etc., was not used for interring individuals in shallow pits. This may not have been the case, however. It is perhaps more likely that the 'gaps' in the map are the result of gaps in the published record.

From an economic and organisational point of view, pit graves offer the lowbudget end of the spectrum of burial customs. The graves are easily dug and do not necessarily require the involvement of specialists.²⁴

The individuals interred in the pit graves north of the pyramid of Teti were variously laid in wooden coffins-either rectangular or anthropoid-or wrapped in palm-rib and/or reed mats. The number of objects associated with the burials is generally rather low and the graves are typically dated on account of the ceramic evidence or by objects bearing a king's name, such as scarab amulets. The majority of burials are single burials, dug to bury the body of one individual. There are also cases of multiple burials, with coffins containing the bodies of up to six individuals.²⁵ The multiple burials are perhaps suggestive of some form of above-ground markers, because if the individuals were not interred together at the same time, the pits needed to be re-excavated at a later time, perhaps years after the first or previous burials had taken place. Relocating the precise burial spot would have been easiest if it were marked above the ground. In the contemporary non-elite cemeteries at Akhetaten (Tell el-Amarna), indications have been found for burials marked with a cairn of limestone boulders, and scattered pieces of mud brick may be all that is left of possible built superstructures.²⁶ Similar customs may have existed at Saqqara

²⁴ Compare to the early 20th century account by Winifred Blackman (2000), 115, of burial customs in rural Egypt. The pits cut along the low desert were not usually prepared beforehand, but only dug at the moment the funerary procession arrived at the grave site.

²⁵ E.g., Parker (2017): wooden coffin containing three individuals. In the 1984 excavation season, the Macquarie University archaeological expedition found seven cases of multiple burials in the area north of the mastaba of Mereruka. In some cases, multiple individuals were laid in a single wooden coffin. One grave contained six individuals; four graves had two individuals; and two graves included three individuals.

²⁶ South Tombs Cemetery: Stevens (2018), 106–109, fig. 6. For the mud-brick platforms marking pit burials in the Unas South Cemetery, see Section 4.5.1. Also note that a number of the late 19th to 20th Dynasty infant burials in the western chapels of the late 18th Dynasty tomb of Ptahemwia (025/USC) were lined and covered with loose mud bricks, or cov-

also. Frequent visits to the cemetery, in order to tend to the graves and present offerings, for example, would also have safeguarded that the locations of the burials were remembered.

The earliest securely dated pit burials of the New Kingdom are of the mid-18th Dynasty reign of Thutmosis 111.²⁷ The sample of burials excavated so far indicates that the majority of such burials date to the period before the late 18th Dynasty.²⁸ Burials of the late 18th Dynasty until the 20th Dynasty are fewer in number.²⁹ The picture appears to be slightly different further afield, as far as 500 m north of the pyramid of Teti. The surface finds made in this area are suggestive of greater numbers of burials of the Ramesside period in comparison to those of the 18th Dynasty.³⁰ These observations, albeit limited in scope, suggest that the core of the New Kingdom cemetery lay in the area immediately north/northeast of the pyramid of Teti. Over time, this cemetery grew laterally to the north, west, and southeast, while at the same time spaces in between the earlier graves were filled with later burials. Interestingly, there are very few cases of burials that were accidentally cut when new pits were dug. It suggests that some form of above-ground grave markers existed, because if the precise locations of the burials were not marked, one would expect to see more disturbed burials. On the other hand, there are also examples of pit burials later built-over by more monumental superstructures.³¹

5.6 Evidence for Above-Ground Markers of Pit-Burials

5.6.1 Grave Markers of Non-durable Material

The material remains associated with one pit-burial excavated in the Teti Pyramid Cemetery suggests that such graves were (sometimes) equipped with simple above-ground markers. Burial number 9, excavated during the 1988 archae-

ered by rubble and chunks of limestone: personal observation; Raven (2020), 20, figs. I.10, VIII.11. For the mud-brick structures, see also parallels in the Theban necropolis: Kampp (1996), I, 107, fig. 81.

²⁷ E.g., Parker (2017).

²⁸ See n. 21 for the references.

²⁹ It should be noted that the 'simple' burials have never been comprehensively studied collectively, and that many of the burials excavated by early archaeologists such as Quibell still await proper study and publication.

³⁰ Kawai (2021a); (2021b), 331; (2020).

³¹ See the example of a gabled coffin under the floor of the tomb of Ipuia (212/TPC): Quibell/ Hayter (1927), 9, no. 2746. See also the stratigraphic observations in relation to the tomb of Amenemone (213/TPC) by Karin Sowada in Ockinga (2004), 122–125.

ological fieldwork season by Macquarie University, was found c. 3m above, and 7 m northwest of the Old Kingdom mud-brick tomb of Tjetetu, which corresponds to a location c. 30 m north of the northwest corner of Mereruka's mastaba.³² This location is consistent with the westernmost extent of the rectangular strip excavated by archaeologists since the mid-19th century. The burial is described as containing a well-preserved skeleton, in supine position, with the head to the southeast, laying with the head and shoulders elevated on a small mound of sand and rubble. No remains of a coffin or matting were recorded. However, the remains of the individual did contain pieces of woven wrapping material still attached to various parts of the body. Most strikingly, the excavators also found a wooden stick positioned upright behind the head of the deceased. In its preserved condition, the stick projected to a height of 27 cm above the skull, which suggests that it may have served as a grave marker. At the base of the stick was found the broken base of a conical pot, measuring 18 cm in height, and containing traces of organic material. It is likely that grave markers of non-durable materials such as wood did not generally remain on the surface for long, unless the graves were regularly attended and kept free of the shifting sand. One could also imagine that animals such as dogs and jackals were fond of such grave markers. The chances of survival of such markers in the archaeological record are therefore rather slim. Burials marked by sticks might be the low-cost version of burials marked by stelae.

5.6.2 Burials Marked by Stelae

The above-ground markers of pit burials discussed thus far—including the mud-brick platforms in the Unas South Cemetery dated to the time of Amenhotep III (see Section 4.5.1)—would have required little if any specialised work-manship in their production. More expertise of skilled artists would have been required in the production of headstones decorated in paint or relief, with or without inscriptions. In the Teti Pyramid Cemetery, the Macquarie University archaeological expedition found at least one example of a stela that served as a headstone to mark a pit burial (303/TPC).³³ It was excavated in the vicinity of the tomb of Amenemone (213/TPC), the overseer of craftsmen and chief of goldsmiths of the king (*im.y-r ḥmw.t n.t nb tʒ.wy; ḥr.y nbw.w n.w nb tʒ.wy*), and was marked by a round-topped stela crowned by a pyramidion, measuring 54.6 cm in height.³⁴ The ensemble was also associated with "two or three pots",

³² El-Khouli/Kanawati (1988), 44, pl. 48. The find spot has not been marked on the published map, and neither has a date been proposed for this burial.

³³ Ockinga (2004), 110–111, pls 38a, 80a. The grave's precise location is not indicated.

³⁴ The object is published as no. TNE 95: F109, found during the 1995 season of fieldwork.

although it is not clear where these were placed. The stela's pyramidion bears an image of Anubis recumbent on a shrine, and the apotropaic *wedjat* eye. The surface of the stela below the pyramidion contains two scenes arranged in two registers. The upper register depicts a certain Penamun, shown offering to the seated god Osiris,³⁵ and the scene in the lower register depicts three females and two young boys standing with one hand raised in adoration. The wigs, garments, and proportions of the bodies of all the individuals depicted in the stela point to a date in the post-Amarna period. The stela was associated with a pit burial containing just one individual, who—we may assume—was Penamun, the individual most prominently featured on the stela. The other individuals were not identified by text labels, so we can only guess what their relationships to Penamun may have been, although most likely members of his family (e.g., wife, sister, mother, children). Since the stela marked the burial of only one individual, we may ask where the others depicted on the stela were eventually buried. One possibility would be that they were interred in pit graves dug in the direct vicinity of Penamun's burial marked by a stela. If such were the case, the one burial marker may have served as the focal point for the offering cult of a complete family.36

A second stela (316/TPC) may have stood in a similar context close by.³⁷ It was recovered from the fill of the shaft of Amenemone's tomb. The round-topped stela measures 56 cm in height and contains scenes divided in two registers. In the top register, three males and a female are depicted standing in adoration before the god Osiris, who is seated. The first male individual holds a censer over the offering table. In the lower register, a female, seated on a high-backed chair, receives offerings from another female, while a third, a girl, and four boys stand behind her. All individuals are provided with text labels containing their names. The main characters, the male censing to Osiris and the seated female receiving offerings, are named Mahuy and Bay, respectively. No titles are included. The find spot of the stela and the style and quality of its relief decoration might suggest that title-less owners of this stela, and of burial 303/TPC, had been (professionally) affiliated in life with Amenemone (213/TPC), or any of the other officials buried in this cemetery who held similar offices.

Unfortunately, the precise archaeological context has not been documented. For stelae crowned by a pyramid(ion), see Tawfik (2015).

³⁵ The inscription associated with the man reads: 'made for the one greatly favoured of Osiris, Pa(en)Amun'.

³⁶ Compare Polz (2007), 231–245; (1995), for observations on early 18th Dynasty tomb chapels and surrounding pit burials in the Theban necropolis.

³⁷ Ockinga (2004), 111–112, pls 38b, 80b: TNE 96: 121.

5.7 The Earliest Evidence for Tomb Chapels: Reign of Amenhotep 111

The earliest evidence for built superstructures marking a burial in the Teti Pyramid Cemetery dates to the reign of Amenhotep III (Fig. 71; Table 13).³⁸ These tomb chapels are all made of mud bricks, and display some variation in their architectural lay-out. The chapels for which their owners can be identified, were made for the Guardian of the house of His Majesty (*s*;*w.ty n.y pr hm=f*), Amenma (214/TPC),³⁹ the Guardian of *"Itn-thn"* (*s*;*w.ty n.y 'Itn-thn"*), Nebansu (223/TPC),⁴⁰ the Guardian of the treasury of Memphis (*hr.y s*;*w.ty pr-hd n.y Mnnfr*) and Miller of incense of Amun-Re, of All the Gods of White Walls (i.e. Memphis), of the Ennead, and of the Palace (*nd sntr n.y 'Imn-R' n.y ntr.w nb.w Inb.w-hd n.y psd.t n.y pr nsw*), Mahu (218/TPC),⁴¹ and a man named Neferher (224/TPC), for whom no titles are recorded.⁴² The son of Neferher, Hatiay, bears the title of guardian (*s*;*w.ty*).

Three of the four chapel owners dated to the reign of Amenhotep III, all bearing the title of guardian (*sqw.ty*), were professionally affiliated with the king's palace at Memphis, which, given the title held by Nebansu (223/TPC), may have been named 'Dazzling Aten' (*'Itn-thn*).⁴³ This king's Theban palace at Malkata bore the same name.⁴⁴ The clustering of tombs built for middle man-

³⁸ Gessler-Löhr (2007a). The lost chapel of Tjay (237/TPC), overseer of horses of the king (*im.y-r ssm.t n.yt nb t*; *wy*), was probably situated between Loret shaft no. 9 and the west wall of the pyramid of Iput, i.e. one of the shafts numbered 8–11: Gessler-Löhr (2007a), 73–74. PM III/553 erroneously assigs the statue of Tjay (Cairo JE 33255) to tomb Loret no. 4, which actually belongs to a homonymous official (235/TPC).

³⁹ LD, Text, I, 154, 156. According to Gessler-Löhr (2007a), 71 and n. 44, the 'house' in the title must refer to the Memphite estate of the reigning king, either Thutmosis IV or Amenhotep III. Pasquali (2011), 7–8 (A.14), suggests it refers to the palace of Thutmosis I, known from a range of sources, including the restoration stela of Tutankhamun (Karnak; now Cairo CG 34183), situating the king in 'in his palace that is in the *pr* of Thutmosis I (Aakheperkare)'.

⁴⁰ Loret (1899) does not signal the remains of a tomb superstructure, only a tomb shaft (no. 6).

⁴¹ The identification of tomb Loret no. 6 as that of Mahu follows the suggestion by Gessler-Löhr (2007a), 76–81.

⁴² Youssef (2017), 43–59, pls 44–51.

⁴³ *Itn-thn* was also an epithet of Amenhotep III: Johnson (1990), 38; Bickel (2002), 68.

Gessler-Löhr (2007a), 73, also notes that the name is reminiscent of the Theban palace, yet suggests that in this case, it refers either to the military company stationed in the north, or to the royal barque. She argues that if *Itn-thn* in the title of Nebansu referred to the palace, one would have expected the man's tomb to be located in Thebes rather than Memphis. Alternatively, according to Gessler-Löhr, it may suggest that Nebansu originated from Memphis and spent at least part of his career in Thebes.

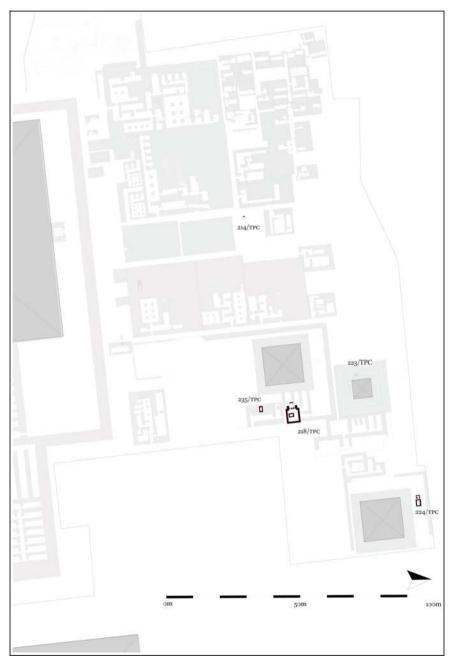


FIGURE 71 The Teti Pyramid Cemetery (north) in the late 18th Dynasty reign of Amenhotep III IMAGE BY THE AUTHOR

| Tomb no. | Date | Name | Titles |
|----------|----------------------------|----------|--|
| 214/TPC | Thutmosis IV–Amenhotep III | Amenma | Guardian of the House of His Majesty |
| 218/TPC | | Mahu | Chief Guardian of the Trea- sury of Memphis, etc. |
| 223/TPC | Amenhotep 111, second half | Nebansu | Guardian of the 'Splendour of the Aten' |
| 224/TPC | Amenhotep 111 | Neferher | ? |
| 235/TPC | Amenhotep III | Tjay | ? |

TABLE 13 List of tomb owners in the Teti Pyramid Cemetery, mid-late 18th Dynasty

agement palace officials in this part of the North Saqqara plateau may perhaps suggest that the king's palace stood nearby. The Memphite palace may have had an associated settlement where palace craftsmen worked and lived, as observed in Thebes.⁴⁵ This may explain why, in the late 18th Dynasty, so many individuals involved in 'the arts' (craftsmen, goldsmiths, sculptors, etc.) built their tombs in the Teti Pyramid Cemetery. This hypothesis is explored further in Chapter 6.

Not all tomb chapels built in the reign of Amenhotep III are accessible for research today, which hampers any study of their form and architectural layout. The chapels of Amenma (124/TPC) and Mahu (218/TPC) were removed by their excavators, Lepsius and Loret, respectively. Their documentation, however summary, is still informative.

Lepsius recorded the stela of Amenma (now Berlin ÄM 7320)⁴⁶ at a level c. 1.6 m (*etwa 5 fuss*)⁴⁷ higher than the Old Kingdom stela of a man named Gemankh, situated northeast of what Lepsius initially designated as "*Grosses Psammetichgrab mit Brunnen*" (LS 10),⁴⁸ later identified as the mastaba of Teti's

⁴⁵ The settlement associated with the Malkata palace at Thebes, in the media popularly referred to as the 'Lost Golden City', has recently been re-excavated in 2020–2021, see: Hawass (2021a, b).

⁴⁶ Limestone, 83×50×15 cm. LD., Text, I, 146, 154, 156; Gessler-Löhr (2007a), 71–75, no. 4.

⁴⁷ The unit of measurements in the *Denkmäler* are given in pre-1872 Prussian feet, which is problematic, because no definite Prussian standard is known. Following Cardarelli (1997), the Prussian foot measures 31.3857 cm.

⁴⁸ LD, Text, I, 145–161.

vizier, Kagemni. The stela was found standing in "einer aus Nilziegeln verbauten Kammer", in other words, a chapel made of mud bricks. The shape of the stela, round-topped (h. 83cm), suggests that the chapel had a vaulted ceiling. The stela would have stood against the chapel's west wall. Similarly shaped chapels have indeed been uncovered in the same general area of the necropolis, dating to the late 18th Dynasty.49 Lepsius also noted a wooden, anthropoid coffin containing the mummified bodies of two individuals, one placed on top of the other, found in loose sand in front of Amenma's stela.⁵⁰ Underneath the head of the lower mummy a bronze mirror⁵¹ and a calcite dish, shaped as a pomegranate, were placed.⁵² Also loose in the sand and possibly associated with the coffin were a wooden container which included various scarabs bearing the names of Thutmosis III and Amenhotep III,⁵³ and a glass vessel.⁵⁴ If indeed the coffin and objects are to be associated with the chapel of Amenma, its position is remarkable. It is more common for chapels to have a burial shaft situated to its east. The shaft, usually a couple of metres deep, provided access to the subterranean burial chamber. No such shaft was noted by Lepsius, neither in the sketch map nor in the text report.

The tomb of Mahu was excavated by Victor Loret in 1898–1899, working on behalf of the Egyptian Service des Antiquités. He described this tomb as "*la plus élégante de toutes*", yet dedicated few words to this find in his report.⁵⁵ The tomb plan published by Loret, albeit not sufficiently detailed, suggests that the chapel area was divided in two, forming an inner chapel and a somewhat wider antechapel, fronted by two columns. The columns may have supported a lintel. A burial shaft is indicated east of the chapel, and the area

⁴⁹ Youssef (2017); Hawass (2003).

⁵⁰ Labelled f in the sketch of plan 1, LD, Text, 145 = Erbkam, Skizzenbuch I 102 (11/12 March 1843).

⁵¹ Berlin, Egyptian Museum Äм 39.

⁵² LD, Text, I, 155 fig. 2 and 1, respectively (Berlin Äм 1267).

⁵³ LD, Text, I, 155 figs. 5, 7, 8 (Berlin ÄM 1935, 5097, 7991). The wooden container has no inv. no., which suggests it was left behind in Saqqara. It is noted that a headrest was found loose in the sand, also: LD Text, I, 155 figs. 11, 12 (Berlin ÄM 4704). Its provenance is indicated with a question mark, so it remains unknown whether it should be associated with the coffin and container.

⁵⁴ LD Text, I, 155 fig. 3; Nolte (1971), 171 (with fig. 4), dates the vessel to Amenhotep III– Amenhotep IV/Akhenaten, and suggests it was produced in the palace area of Amenhotep III at Malkata or by the same manufacturers as those active at Amarna.

⁵⁵ Loret (1899). The tomb and its individual stone-made elements are treated by Gessler-Löhr (2007a), 76–81.

is walled-off, forming a proper open forecourt, entered from the east. In the tomb, Loret found several limestone elements, which were transferred to the Cairo Egyptian Museum: a stela (Cairo JE 33256), an offering table (Cairo JE 33257), a doorjamb (Cairo JE 33259), and a relief-decorated panel (Cairo JE 33260). The stela is naos-shaped and surmounted by a torus moulding and cavetto corniche, and further topped by a lunette. The measurements of the stela are 112×73 cm, which may correspond to the height and width of the inner cult chapel.⁵⁶ The offering table likely lay in front of the stela to the east, and the doorjamb—of which there would have been two specimens furnished the chapel doorway. These were placed perpendicular to the revetment blocks set against the chapel north and south walls. The relief-decorated block, depicting in the upper register the tomb owner and his wife as they enter the tomb while being libated, must have decorated the chapel north wall. Its pendant from the opposite south wall is missing. This single revetment block is preserved to its full height, and measures 121×45 cm. The scenes in the upper and lower register are not fully preserved on the left side, suggesting the north wall contained two limestone revetment blocks positioned side by side.

The chapel of Mahu offers the earliest material evidence for a Memphite tomb structure with mud-brick walls bearing a relief-decorated limestone revetment—so characteristic of the later 18th Dynasty and early 19th Dynasty tombs at Saqqara.⁵⁷ The chapel of Neferher (224/TPC), excavated in the mid-1990s by the Supreme Council of Antiquities (SCA) expedition, had the exact same disposition of stone-made elements.⁵⁸ Yet curiously, the chapel appears not to have had walls made of mud bricks.⁵⁹ The relief-decorated limestone slabs formed the chapel's north, west, and south walls.

The Teti Pyramid Cemetery may have seen more chapels built for Amenhotep III's treasury officials.⁶⁰ The Scribe of the Treasury (*sš pr-ḥd*), Nebneteru

⁵⁶ Unless the stela was positioned atop a base, which is not unlikely. If it were placed on a raised platform, the roof would have been somewhat higher also.

⁵⁷ Merymery [431] was a contemporary bearer of the title guardian of the treasury of Memphis (s3w.ty pr.w-hd n.y Mn-nfr) in the reign of Amenhotep III. He likely had a tomb chapel comparable to, and sited not far from, that of Mahu. Merymery is well-known for two relief-decorated limestone panels now held in the Leiden Museum of Antiquities (AP 6-a, 6-b). These must have decorated the south and north walls of his mud-brick chapel, which was somewhat larger than Mahu's, as the panels measure 160/161×90 cm.

⁵⁸ Youssef (2017), 43–59, pls 44–51.

⁵⁹ The set-up is reminiscent of certain late Old Kingdom chapels found in the Teti Pyramid Cemetery. Compare, e.g., the 6th Dynasty chapel of Mesi (*temp.* Pepi I): El-Khouli/ Kanawati (1988), pl. 20.

⁶⁰ There are even more candidates in addition to the ones discussed in this paragraph. One

[437], had a stela (of quartzite) comparable in shape to that of Mahu: naosshaped, surmounted by a torus moulding and cavetto corniche, and topped by a lunette (Fig. 72).⁶¹ The iconography is different, however. Three half-statues representing Nebneteru, his wife Merytnub (on his right), and his mother, Tiry (left), are positioned standing on a plinth just outside the naos, which represents the façade of the tomb chapel. As such, the three individuals are seen leaving the tomb during the day in order to receive offerings. Interestingly, the stela of Nebneteru has one direct parallel, namely the quartzite stela made for the Chief royal sculptor (*hr.y s'nh.w*), Bak, who was the son of the Chief royal sculptor, Men. Bak spent a significant part of his working career in Akhetaten, where there was galore for sculptors.⁶² His stela, now held in the Berlin Egyptian Museum, is of unknown provenance. Information regarding the genealogical and professional backgrounds of the two sculptors suggests that they may have had a tomb in the Memphite necropolis.⁶³ First, the mother of Bak, Ry, came from Heliopolis. Second, his father, Men, was involved in the making of the colossal seated statues of Amenhotep III, destined for the king's Theban temple of Millions of Years. These so-called 'Memnon colossi' are made of quartzite quarried at Gebel Ahmar near present-day Heliopolis. As will become clear in the next section, the Teti Pyramid Cemetery was the place of choice for burials of those involved in 'the arts'.

Nebneteru, Men, and Bak, probably worked under the supervision of Amenhotep Huy (141/USC), the chief steward in Memphis and overseer of works on the Memphite temple of Millions of Years of Amenhotep III.⁶⁴ Amenhotep Huy was also in charge of work in the stone quarries, as suggested by his title Overseer of the desert areas in the entire land (*im.y-r h3s.wt m t3 r dr=f*). The possible relationships between the individuals buried in the two cemeteries of the North Saqqara plateau are touched upon further in the next chapter.

of them would have been the Overseer of the treasury Sapair [467], known from a nowlost epigraphic document which derived from his now-lost tomb at Saqqara. See: Staring (2021), 39–40; Málek (1989).

⁶¹ Leiden AM 8-b, ex-coll. G. d'Anastasi, 1828. Measurements: 102×63.5 cm. Staring (2021a), 28; Giovetti/Picchi (2015), cat. v.32.

⁶² Berlin Äм 31009. See e.g., Krauss (1986).

⁶³ Staring (2021a), 28.

⁶⁴ Staring (2021a), 27–28.



FIGURE 72 The round-topped stela of Nebneteru [437], late 18th Dynasty, *temp*. Amenhotep III, Leiden ам 8-b рнотодгарн соигтезу оf the Rijksmuseum van oudheden, leiden

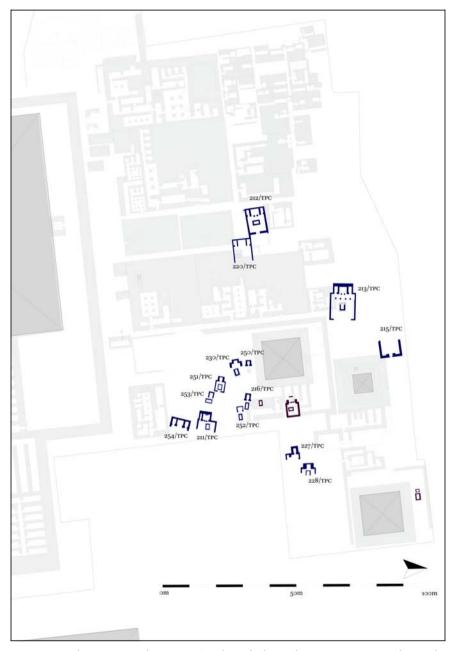


FIGURE 73 The Teti Pyramid Cemetery (north) in the late 18th Dynasty, Amarna and immediate post-Amarna period, *temp*. Amenhotep IV/Akhenaten–Tutankhamun IMAGE BY THE AUTHOR

| Tomb no. | Date | Name | Titles |
|----------|------------------|-----------------|-----------------------------------|
| 211/TPC | Tutankhamun | Іру | Overseer of Honey Production of |
| | | | the Temple of Amun |
| 212/TPC | Tutankhamun | Ipuia | Overseer of Craftsmen, Chief of |
| | | | Goldsmiths of the King |
| 213/TPC | Tutankhamun | Amenemone | Overseer of Craftsmen of the |
| | | | King, Chief of Goldsmiths of the |
| | | | King |
| 215/TPC | Tutankhamun | Penamun | Royal scribe, Overseer of crafts- |
| | | | men |
| 216/TPC | Tutankhamun | Pakharu | Chief of Goldworkers |
| 220/TPC | Tutankhamun | Merya (Meryhor) | Merchant |
| 227/TPC | Tutankhamun– | Hatiay | Maker / Chief of Makers of Lapis |
| | Horemheb (?) | | Lazuli |
| 228/TPC | Tutankhamun | Hatiay | Chief of Craftsmen of Ptah |
| 230/TPC | Akhenaten, late– | Huy | Head of Merchants of the Temple |
| | Tutankhamun, | | of the Aten, etc. |
| | early | | |
| 250/TPC | Tutankhamun (?) | NN | ? |
| 251/TPC | Tutankhamun (?) | NN | ? |
| 252/TPC | Tutankhamun (?) | NN | ? |
| 253/TPC | Tutankhamun (?) | NN | ? |
| 254/TPC | Tutankhamun (?) | NN | ? |

 TABLE 14
 List of tomb owners in the Teti Pyramid Cemetery, late 18th Dynasty, Amarna and post-Amarna period

5.8 Late 18th Dynasty: Amarna and Post-Amarna Period

During and immediately after the Amarna period, the Teti Pyramid Cemetery became increasingly crowded with individuals engaged in 'the arts' (Fig. 73; Table 14). They include, among others, overseers (*im.y-r*) of craftsmen (*hmw.w*) and chiefs (*hr.y*) of gold workers (*nby.w*). The officials were affiliated with workshops serving the crown (*nb t*₃.*wy*) and the local temples of the Aten (*pr Itn, hw.t p*₃ *Itn*) and Ptah (*pr Pth*).⁶⁵

⁶⁵ In reality, the crown and the temple were two sides of the same coin, which made that, in effect, all artists in some way or another operated under the charge of the king.

A number of the earliest datable tomb chapels in this area of the necropolis were excavated in the 1990s by Egypt's SCA under the direction of Saqqara's respective Chief Inspectors Holeil Ghaly and Zahi Hawass.⁶⁶ These excavations were resumed in 2020.⁶⁷ The New Kingdom finds in this area are the subject of the PhD thesis by Mohammad M. Youssef, which is as yet unpublished.⁶⁸ This material promises to shed much new light on the architectural development of tombs at Saqqara, and the continuously changing use of space in the cemetery.

The cluster of anonymous, modest chapels made of mud bricks (250-254/ TPC), located directly south of the tomb of Mahu (218/TPC), is tentatively dated to the reign of Tutankhamun.⁶⁹ One of the tombs in that cluster, 230/TPC, dates very early in the reign of that king, and may have been started in the late Amarna period. It was built for Huy, head of merchants of the temple of the Aten (*hr.y šw.tyw n.w t; hw.t p; 'Itn*). Auguste Mariette first recorded the stela of Huy in April 1860.⁷⁰ In the 1990s, the sCA expedition re-discovered the mud-brick chapel from which the stela had been taken 130 years before. The structure also included two inscribed door jambs and two relief-decorated slabs of limestone.⁷¹ The latter decorated the chapel's north and south walls. As for the date, the orthography of the Aten's name, inscribed on the right-hand jamb of the stela, points to year 9 of Akhenaten, or later.⁷²

Two more chapels in this closely-knit section of the cemetery date to the reign of Tutankhamun. Ipy (211/TPC) was an overseer of honey production of the temple of Amun (*hr.y bl.tyw n.y pr 'Imn*), and Pakharu (216/TPC) a chief of gold workers (*hr.y nby.w*). The latter chapel was found replete with its cult

⁶⁶ See e.g. Hawass (2003), 154–155.

⁶⁷ Hawass et al. (2021); press report: 'Egypt to announce huge archaeological discovery in Luxor this March: Zahi Hawass', in: Daily News Egypt, 28.02.2021 https://dailynewsegypt .com/2021/02/28/egypt-to-announce-huge-archaeological-discovery-in-luxor-this-march -zahi-hawas/, last accessed on 17.12.2021. The press report includes the photograph of the stela of Khaptah (349/TPC), chief of guardians of the king's chariots (*hr.y syw.ty wrr.yt n.y nb tz.wy*). On stylistic grounds, the stela can be dated to the post-Amarna period, *temp*. Tutankhamun.

⁶⁸ Youssef (2017). I am grateful to Mohammad Youssef for sharing his thesis with me, and for allowing me to cite from it. Four stelae discussed in his thesis are now published, see: Youssef (2021); (2020).

⁶⁹ It is possible that, upon closer study of the material, some of these chapels may prove to be slightly earlier in date.

⁷⁰ Cairo, Egyptian Museum Cairo JE 10174 = CG 34182.

⁷¹ Pasquali (2017), 269; Youssef (2017), 83–105, pls 56–64; Ockinga/Binder (2013), 506–509; Lacau (1909–1916), 222–224, pl. 69; Mariette (1872), 18, pl. 56b.

⁷² Cf. Raven/Van Walsem (2014), 50.

stela.⁷³ The stela not only mentions Pakharu and his wife, the Lady of the House (*nb.t pr*), Amenemopet, but also a man named Pakana, and his wife Maia. In the lower register of the stela, the mummy of Pakana, standing upright, is the recipient of offerings and rituals performed by an anonymous individual. It is unclear what the relationship between Pakana and Pakharu might have been. The chapel of Pakharu had been accessible in the time of Lepsius's expedition, in 1843, because in his *Denkmäler* he makes note of Pakharu's stela in the antiquities dealership Youssef Massara in Cairo.⁷⁴ Since the interior space of the chapel offers room for only one stela, it is possible that the specimen seen by Lepsius was in fact part a doorjamb or revetment block, not a stela.

The catalogue at the end of this study lists a number of contemporary 'lost' tombs that might be sited in this area of the necropolis. These include, for example, Ptahmay (309/TPC), head of makers of gold foil of the temple of Aten (*hr.y ir.w nbw p3k n.y pr 'Itn*),⁷⁵ and Khaemwaset (334/TPC), chief of wood workers/carpenters of the king (*hr.y mdh.w nsw*).⁷⁶ It has long been thought that their tombs were located in a now-lost New Kingdom cemetery at Giza, further to the north.⁷⁷ The suggestion was made at a time when practically nothing was known about the structure of the Saqqara New Kingdom necropolis. Taking into account what we now know about the diachronic development of the cemetery, and the social-demographic make-up of its deceased inhabitants, it is much more likely that these individuals made their chapels in the Teti Pyramid Cemetery, sited amongst their peers.

All these modest sized chapels are located in the area south and southeast of the pyramid of 6th Dynasty queen Khuit, still partly visible in the New Kingdom. The larger tombs built in the reign of Tutankhamun are located to the north of the pyramids of Iput and Khuit. These include the monuments built for Ipuia (212/TPC) and Amenemone (213/TPC), who both held office as overseer of craftsmen (of the king) (*im.y-r hmw.w n.y nb t*;*.wy*) and chief of goldsmiths of the king (*hr.y nbw.w n.y nb t*;*.wy*). The latter official is also attested in the tomb of Maya (028/USC),⁷⁸ who, as overseer of works and overseer of the treasury, acted as his superior in office. There might possibly be more cases of professional affiliation between an official buried in the Teti Pyramid Cemetery and his superior in rank buried in the Unas South Cemetery. Userhat Hatiay [493]

⁷³ Youssef (2017), pls 110–113.

⁷⁴ LD, Text, I, 17.

⁷⁵ Zivie (1975).

⁷⁶ Zivie-Coche (1976).

For a detailed discussion of the leads and arguments, see Staring (2021a), 37–43.

⁷⁸ LD III, 241b; Ockinga (2004), 19–20; Berlandini-Grenier (1976), 312.

represents one such example. He held office as chief sculptor of the king (*hr.y tʒy-mdʒ.t n.y nb tʒ.wy*), and in that capacity worked on a number of high-profile construction projects throughout Egypt. The sites of his documented activities include the capital-under-construction, Akhetaten (Tell el-Amarna), and the Valley of the Kings in Thebes. He may also have been responsible for making the relief-decoration in the tomb of Maya,⁷⁹ who was his superior for whom he worked at the various sites across the kingdom.⁸⁰ The brother of Userhat Hatiay, named Sa (350/TPC), who held the same title, chief sculptor of the king, had a tomb chapel in the Teti Pyramid Cemetery. In 1862, Auguste Mariette recorded Sa's stela along with three fragments of a door jamb.⁸¹ Mariette also recorded the find of a wooden socle of a statue, inscribed for a man named Userhat, who bore the title 'one with access to the Lords of Thinis/Abydos' (*k*(*.w*) *n nb.w Tȝ-wr*).⁸² The combination of the title and name strongly suggest that this man is to be identified as Userhat-Hatiay, who may have had a tomb in the Teti Pyramid Cemetery, likely close to that of his brother, Sa.

Two more chapels built in the reign of Tutankhamun are situated at a short distance from the closely-knit cluster of chapels, east of the tomb of Mahu (218/TPC). Both tombs were excavated by the sCA expedition in the 1990s. The titles held by their owners link them to the individuals buried further to the southwest. Tomb 227/TPC was built for Hatiay, chief of makers of lapis lazuli (*hr.y ir.w hsbd*), and 228/TPC belongs to the Chief of Craftsmen of Ptah (*hr.y hmw.w n.y Pth*), Hatiay. The two tombs are situated immediately north of the area hitherto unexcavated. It suggests that more tombs built for contemporary officials who were professionally affiliated with the arts can be expected in the area along the later perimeter walls of the Anubieion.

The three 'late 18th Dynasty' tombs (Table 14) located north of Amenemone (213/TPC) may in fact date to the reign of Tutankhamun. These tombs, excavated by the Macquarie University expedition, were thoroughly dismantled in the (ancient) past. Not much more than the foundations and lowest courses of the walls' mud bricks were preserved, and it is unknown who their owners were. The size and lay-out of tombs 243/TPC and 244/TPC are comparable to 213/TPC (Amenemone), which hints at them being roughly contemporary.

⁷⁹ He is depicted and named in the tomb of Maya: LD III, pl. 242b (scene now lost).

⁸⁰ For an overview, also with references to previous publications on the topic, see Staring (forthcoming).

⁸¹ Cairo, Egyptian Museum JE 21772 and JE 18927. See Pasquali (2017), 571–572; Gaballa (1979).

⁸² Compare the epithet to those attested for him on the stela and door frame now held in Leiden, National Museum of Antiquities AP 12 and AP 14: Willems (1998).

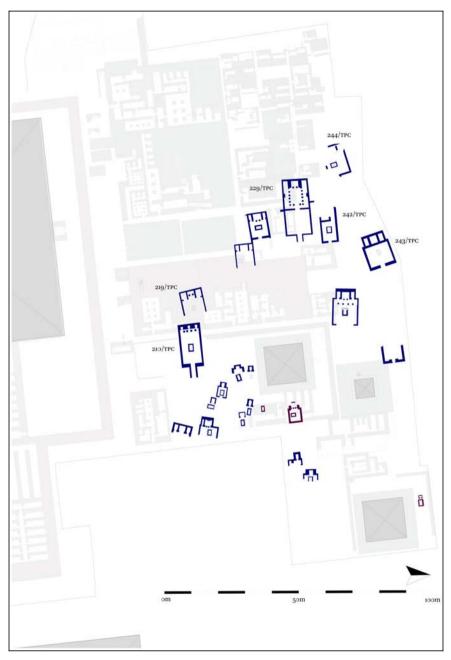


FIGURE 74 The Teti Pyramid Cemetery (north) in the late 18th Dynasty, *temp*. Tutankhamun– Horemheb IMAGE BY THE AUTHOR

| Tomb no. | Date | Name | Titles |
|----------|------------------------------|----------|--------------------------------|
| 210/TPC | Late 18th Dynasty, temp. | Ahmose | Scribe of the Army of the King |
| | (Tutamkhamun–)Horemheb | | |
| 219/TPC | Late 18th/early 19th Dynasty | Mernakht | ? |
| 229/TPC | (Tutankhamun–) | Huy | Scribe of the Army of the King |
| | Horemheb | | etc. |
| 242/TPC | Late 18th Dynasty | NN | ? |
| 243/TPC | Late 18th Dynasty | NN | ? |
| 244/TPC | Late 18th Dynasty | NN | ? |

TABLE 15List of tomb owners in the Teti Pyramid Cemetery, late 18th Dynasty, temp.Tutankhamun–Horemheb

The late 18th Dynasty after the reign of Tutankhamun is not widely represented in the archaeological record (Fig. 74; Table 15). Three tombs can be (partly?) dated to the reign of Horemheb.

The tomb of Ahmose (210/TPC), a scribe of the king's army ($s\check{s} m\check{s}^c n.y nb$ t;.wy) is situated immediately west of the closely-knit cemetery of modest chapels dated to the (post-)Amarna period. Its architecture differs significantly from the tombs built until that point in time. It is built on an elevated platform, which is accessed by an ascending ramp.⁸³ The western extent of the rectangular courtyard is built on a thick deposit of sand and rubble which filled the 'street' between the west perimeter wall of the complex of Khuit's pyramid, and the east wall of the mastaba of Neferseshemre.⁸⁴ The tomb was first recorded by Victor Loret, 1898–1899 (tomb Loret no. 1), and was further excavated and documented by the SCA expedition led by Zahi Hawass.

The tomb of Mernakht (219/TPC) was recorded by Quibell (tomb S 2720), who excavated the area immediately west of Loret's former concession area in 1912–1914. The tomb lies directly west of Ahmose's. Its entrance in the east was apparently not seen by Quibell—it was at least not drawn on the map. Part of the eastern façade may have almost touched on the west wall of Ahmose. The chapel still contained stone revetment bearing relief decoration. Quibell

⁸³ Youssef (2017), 269–275, pls 150–154; Hawass (2000), fig. 8; Loret (1899), 11. Various reliefdecorated blocks were found *in situ* by the sCA expedition. The ascending ramp was first noted in the tomb of Ipay, the royal butler and steward of Tutankhamun, who built his tomb, measuring c. c. 50 m in length, at Dahshur North (see Section 3.8.3).

⁸⁴ For the mastaba, see: Kanawati et al. (1998).

noted that these included the "feet of figures dressed in XVIIIth and XIXth dynasty style". Moreover, a doorpost (*in situ*?) and another "big block" (found loose) contained an inscription which according to the excavator mentioned the name of the tomb owner, Mernakht, not associated with any titles. Quibell only noted that four loose blocks were found here, including "a pleasant picture of a goat about to browse on a bush". The relief has not been illustrated with a photograph or drawing, and it is not known where the blocks, of "no great importance", are at present. Another interesting observation is that the blocks apparently included modern notes in Arabic, which points to the fact that this structure, and possibly numerous others in the same general area of the cemetery, had been unearthed before Quibell, as he himself suggests. The possibility of earlier diggers involved in the excavation of this tomb leads Quibell to doubt whether the limestone statue of a crocodile (representing the god Sobek; 1.12 m in length) found there originally belonged to this structure. It bore a hieroglyphic inscription mentioning the Chief of Bowmen (*hr.y-pd.t*), Amenemvia.

The tomb of Huy (229/TPC), like Ahmose, scribe of the king's army (*sš mš^c n.y nb t*₃.*wy*), was partly built on the deposit covering the Old Kingdom mastabas of Nedjetempet and Ptahshepses, north of the tomb of Ipuia (212/TPC). Like its neighbour, the tomb of Huy is no longer extant. It was removed in order to access the Old Kingdom levels below.⁸⁵ Another complicating factor in reviewing the structure, is that parts of it were recorded by various expedition in the past. The tomb has not been published in its entirety. Lepsius was the first to make record of (part of) the tomb (LS 12), and published a relief block found at the site.⁸⁶ Quibell further excavated the tomb in 1912–1914 (tomb S 2735), and published an incomplete plan, suggesting he saw only part of the tomb.⁸⁷ He also found additional relief-decorated blocks. In 1986, the Egyptian expedition led by Mahmud Abd el-Raziq recorded part of what was probably the western extent of the tomb, including the second courtyard and tripartite chapel.⁸⁸ The

⁸⁵ Photographs of the excavation in progress, taken by Mahmud Abd el-Raziq, now held at the Saqqara inspectorate, and were incorporated in the thesis of Mohammad M. Youssef (2017), pls 100–109. Additional photographs of the excavation led by Ali el-Khouli and Ali Hassan were taken by Elizabeth Thompson in 1994, now held at the Australian Centre for Egyptology, Macquarie University, Sydney (shown to me by Boyo Ockinga).

⁸⁶ LD, Text, I, 161. The block is now held in the Berlin Egyptian Museum, ÄM 2087. See the study by Wenig (1974).

⁸⁷ Quibell/Hayter (1927), 20–21, pl. 2.

⁸⁸ Abd el-Raziq/Krekeler (1986), fig. 1. The chapel area is visible in the unpublished photographs of Abd el-Raziq. The New Kingdom tomb shaft cut through the superstructure of Hesi, labelled on the plan of Abd el-Raziq and Krekeler as 'Huy-a?', cannot be part of Huy's tomb. It lies too far west, and thus goes with another, yet anonymous tomb (267/TPC).

eastern part of the tomb was excavated in 1994–1995 by the Egyptian expedition led by Ali el-Khouli and Ali Hassan. The Old Kingdom mastaba of Nedjetempet, lying partly under the forecourt of Huy, was later published by Naguib Kanawati.⁸⁹ The area east and north of the tomb were subsequently excavated by the Australian expedition of Macquarie University. Thus, more blocks deriving from Huy's tomb were found in 1994–1995, published in preliminary form by Boyo Ockinga.⁹⁰

The plan of Huy's tomb in figure 74 attempts to include all scattered information about the tomb.⁹¹ The architectural lay-out of the tomb displays similarities to Ahmose (210/TPC), who was also an army scribe in the late 18th Dynasty. Most notably, a ramp with a low balustrade gives access to the entrance doorway of the courtyard.

5.9 Ramesside Period

The development of the Teti Pyramid Cemetery after the 18th Dynasty is reviewed in one section as the number of archaeologically attested tombs dated to the 19th and 20th Dynasties is comparatively low. At this time, the spaces available between the extant late 18th Dynasty chapels are further filled by constructing new tombs and digging new pit burials. At the same time, the cemetery appears to have grown laterally to the north, west and south. It was noted in Section 5.4 that the 19th Dynasty tomb of Meryre (221/TPC) was recorded by Lepsius c. 300 m northwest of the mastaba tomb of Kagemni. It is unlikely that it stood there in isolation. A number of the now-lost Ramesside tombs listed in the catalogue may have stood in this northern section of the cemetery. A glimpse of the Ramesside cemetery can be caught from the Teti pyramid temple area, indicating that the whole area between the pyramids of Teti and Menkauhor had been used for building tombs by that time.

5.9.1 Cluster North of the Pyramid of Teti

The former 18th Dynasty cemetery north of the pyramid of Teti continued to be used for constructing tombs in the Ramesside period (Figs 75–76; Table 16). The later additions are all situated towards the edges of the area excavated to date, suggesting that the cemetery expanded laterally.

⁸⁹ Kanawati/Hassan (1996).

⁹⁰ Ockinga (2012), 374–377, figs 1–3; (2004), 110, pls 37b, 81g.

⁹¹ Note that no tomb shaft is indicated; it has not been mentioned by any of its excavators.

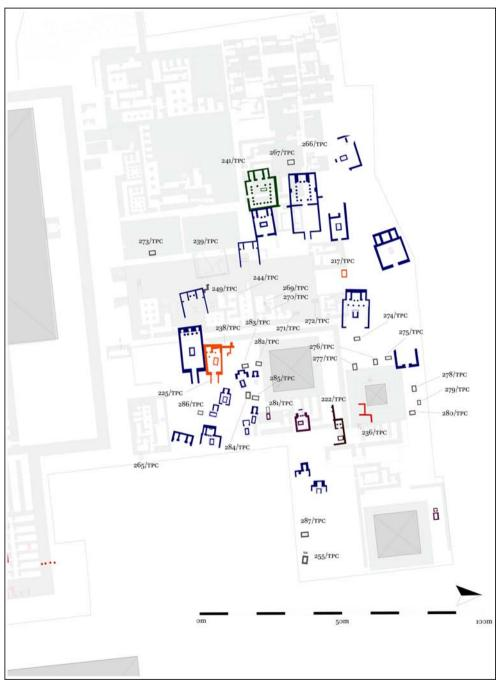


FIGURE 75 The Teti Pyramid Cemetery (north) at the end of the New Kingdom IMAGE BY THE AUTHOR



- FIGURE 76 A view of the Teti Pyramid Cemetery (north) Photograph by the Author, 2019, reproduced with kind permission by mohammad m. youssef/ministry of tourism and antiquities, saqqara
- TABLE 16 List of tomb owners in the Teti Pyramid Cemetery, north, Ramesside period

| Tomb no. | Date | Name | Titles |
|----------|-----------------------------|--------------|---------------------------------|
| 217/TPC | Early 19th Dynasty | Ptahmay | Wab Priest of the Heret of the |
| | | | Lord of Truth, etc. |
| 222/TPC | 19th Dynasty, <i>temp</i> . | Mose | Scribe of the Treasury of Ptah, |
| | Ramesses 11, late | | etc. |
| 225/TPC | 19th Dynasty, early | Neferrenpet | ? |
| 236/TPC | 19th Dynasty, first half | Тјау | Scribe of the Store-room |
| 238/TPC | 19th Dynasty, early | Djehutyemheb | Royal Scribe, etc. |
| 239/TPC | New Kingdom | NN | ? |
| 241/TPC | New Kingdom | NN | ? |
| 249/TPC | New Kingdom | NN | ? |
| 265/TPC | New Kingdom | NN | ? |
| 266/tpc | New Kingdom | NN | ? |
| 267/TPC | New Kingdom | NN | ? |

| Tomb no. | Date | Name | Titles | |
|----------|-------------|------|--------|--|
| 269/трс | New Kingdom | NN | ? | |
| 270/TPC | New Kingdom | NN | ? | |
| 271/TPC | New Kingdom | NN | ? | |
| 272/TPC | New Kingdom | NN | ? | |
| 273/TPC | New Kingdom | NN | ? | |
| 274/TPC | New Kingdom | NN | ? | |
| 275/трс | New Kingdom | NN | ? | |
| 276/трс | New Kingdom | NN | ? | |
| 277/TPC | New Kingdom | NN | ? | |
| 278/tpc | New Kingdom | NN | ? | |
| 279/трс | New Kingdom | NN | ? | |
| 280/TPC | New Kingdom | NN | ? | |
| 281/TPC | New Kingdom | NN | ? | |
| 282/TPC | New Kingdom | NN | ? | |
| 283/трс | New Kingdom | NN | ? | |
| 284/tpc | New Kingdom | NN | ? | |
| 285/трс | New Kingdom | NN | ? | |
| 286/tpc | New Kingdom | NN | ? | |
| 287/TPC | New Kingdom | NN | ? | |

 TABLE 16
 List of tomb owners in the Teti Pyramid Cemetery (cont.)

Amongst Egyptologists, the tomb of Mose (222/TPC), scribe of the treasury of Ptah ($s\check{s} pr-hd$ n.y Pth), is best known because of its lengthy legal text, carved on one of its tomb walls.⁹² The structure was first recorded in 1898–1899 by Loret (tomb no. 5). The tomb plan he published is rather puzzling, and perhaps suggests that extant mud-brick walls of multiple tombs were mixed up and integrated into the plan of Mose. It is also clear that Loret did not draw the complete structure, because the tomb elements now held in the Cairo Egyptian Museum and elsewhere do not fit in the spaces indicated. Thus, it is likely that the southern half of the tomb structure is missing from the drawing.⁹³ This is

⁹² Gaballa (1977a).

⁹³ Multiple reconstructions of the tomb have been proposed: Gaballa (1977a), pl. 1; Málek (1981), fig. 2; Pieke (2016), fig. 7. None of these plans are realistic, however. Most importantly, the authors make the tomb too large, and as a result the reconstructions do not fit in the actual space available to the south, towards the extant late 18th Dynasty tomb of Mahu (218/TPC).

perhaps the result of earlier digging activity. Note for example, that in 1862, Sir Charles Nicholson (1808–1903) acquired seven *djed* pillar fragments from the tomb, which he subsequently took with him to Sydney, Australia.⁹⁴ The tomb was relocated in the 1990s by the SCA expedition led by Hawass, and eleven additional relief-decorated blocks were found.⁹⁵ Mose may have been a relative of Tatia (056/USC), a chief of goldsmiths of Ptah and priest of the front of Ptah.⁹⁶

Directly north of the tomb of Mose stood the tomb of Tjay (236/TPC), scribe of the store-room (*sš n.y '.t ḥnķ.t*), also recorded by Loret (tomb no. 4). The plan of the tomb published by Loret is incomplete. The structure did contain a stela, which was taken to the Cairo Egyptian Museum.⁹⁷ The object can be dated to the 19th Dynasty.

On the southern extent of the cemetery, two tombs were built against the exterior north wall of the late 18th Dynasty structure of Ahmose (210/TPC). The tomb of Neferrenpet (225/TPC) represents a smaller version of the former. It was also built on a raised platform and is accessed by a ramp with balustrade. Probably not long after, the tomb of Djehutyemheb (238/TPC) was built against the north wall of Neferrenpet. Djehutyemheb was a royal scribe ($s\check{s}$ nsw).

Further to the north are the remains of three anonymous structures that were incompletely excavated. 249/TPC was built against the north exterior wall of Mernakht (219/TPC). In 1912–1914, Quibell recorded the remains of a mud-brick structure, which appear to include the south half of a chapel and antechapel.⁹⁸ This structure should probably be associated with the rectangular tomb shaft no. 71 recorded by Loret in 1998–1999.⁹⁹

239/TPC was also recorded by Quibell in 1912–1914. He saw nothing more than what must be interpreted as the mud floor of a courtyard, with scanty

⁹⁴ Sydney, Chau Chak Wing Museum, The University of Sydney (Nicholson Collection) NMR 1131–1133; 1134.1, 4; 1135, 1137 (formerly the Nicholson Museum of the University of Sydney). Sowada (2006), 1–13; Nicholson (1891), 93–112, pls 1–4. Nicholson visited Egypt again in 1862. At that visit, he bought antiquities from Hanna Massara, a dragoman for the British Consulate who ran an antiquities dealership in Cairo. Hanna Massara was a relative of Youssef Massara, perhaps his brother; see Málek (1986).

⁹⁵ Hawass (2003), 154–155. The results of the excavation are yet to be published; perhaps the new finds allow for a more accurate reconstruction of the tomb's superstructure. Note that more elements entered public and private collections in the time between the excavations of Loret and Hawass: see catalogue entries.

⁹⁶ Oeters (2017); (2012).

⁹⁷ Assem (2012b); Gessler-Löhr (2007a), 74, pl. 9.

⁹⁸ Quibell/Hayter (1927), pl. 2.

⁹⁹ Loret (1899), pl. 1.

remains of the mud-brick walls. It stood in the area between 219/TPC and 249/TPC, and Merya (220/TPC). The presence of 249/TPC indicates that the missing part of 239/TPC lay to the west, which is where the chapels are to be expected. This is in the area later, in the early 1920s, excavated by Cecil Mallaby Firth (1878–1931) who, like Quibell, worked on behalf of the Egyptian antiquities service.¹⁰⁰ There, he found the badly preserved remains of the Old Kingdom 'Mastaba A'. No remains of New Kingdom date that could possibly linked to 239/TPC were recorded in this area.¹⁰¹

The anonymous tomb 241/TPC is situated directly west of Ipuia (212/TPC) and Amenma (214/TPC), largely built over the area covered by the Old Kingdom tomb of Ptahshepses. The mud brick walls lined with limestone blocks on their interior were first noted by Lepsius, in 1843, who describes it as a "Stein Grabkammer".¹⁰² The tomb was numbered LS 11, but not further excavated. Lepsius observed that the tomb stood at a slightly higher elevation than the stela of Amenma, which may suggest that 241/TPC stood on a raised platform, as observed with the tombs of Huy (229/TPC), Ahmose (210/TPC), and Neferrenpet (225/TPC). Quibell later recorded additional walls of the tomb as well as pillars bases.¹⁰³ One of the shafts recorded by Abd el-Raziq in 1986 can probably be associated with 241/TPC.¹⁰⁴ Perhaps most interestingly about this tomb is the fact that it cannot have been accessed from the east. In the reconstruction in figure 75, the entrance has been tentatively situated in the south wall.¹⁰⁵ The position selected for the tomb may be indicative of the fact that the cemetery in this area had already become rather crowded. Similar deviating orientations of tomb entrances have also been observed in the Unas South Cemetery during the 20th Dynasty (see Section 4.13).

The open space at the centre of the cemetery is noteworthy. One wonders whether the apparent absence of tombs reflects the actual situation in the New Kingdom, or whether this is the result of variations in the preservation

¹⁰⁰ Firth/Gunn (1926), 11, pl. 51.

¹⁰¹ The tomb shaft no. 109 in Firth/Gunn (1926), II, pl. 51, is situated below what is the centre of the New Kingdom floor. However, the publication makes no mention of any possible link between the two features, and the shaft's shape (square) is not indicative of a New Kingdom date (such shafts are usually rectangular).

¹⁰² LD, Text, I, 145, 161.

¹⁰³ Quibell/Hayter (1927), 11, pl. 2.

¹⁰⁴ Shaft SPP-a: Abd el-Raziq/Krekeler (1986), fig. 1. Note that the excavators also recorded a mud brick stamped with the *prenomen* of King Seti I along with early 19th Dynasty pottery (Id., 219, pl. 31b) in one of the nearby shafts (PB-b).

¹⁰⁵ Following Kitchen (1979), fig. on p. 283.

of tombs throughout the cemetery. The tomb shafts across the centre of the open space, excavated by Loret (268/TPC-272/TPC) may be suggestive of the latter scenario. Nothing of their above-ground structures had been preserved in situ. The same goes for shaft 217/TPC, excavated in 2008 by the Macquarie University expedition, which Boyo Ockinga tentatively links to loose tomb fragments found in the vicinity, and a statue group now held in the Berlin Egyptian Museum (ÄM 2297), made for the early 19th Dynasty Wab Priest of the Heret of the Lord of Truth (i.e. Ptah) (*w^cb hr.t n.vt nb m^z*.*t*), Ptahmay (217/TPC). The tomb's superstructure had been completely dismantled, possibly in antiquity. Some stone elements of tombs located in this area were found reused in the Serapeum, c. 1km to the west. This happened, for example, with the reliefdecorated block from the tomb of Amenemone (213/TPC) bearing the representation of King Menkauhor (Louvre B48; see Fig. 7).¹⁰⁶ The thoroughness of the despoliation of the tomb in this area, where in some cases even the upper 3m of blocks that formed the walls of the tomb shafts were removed, has been connected to the redevelopment of the Serapeum and its stone-paved processional way in the 4th century BCE (reigns of kings Nectanebo I and II).¹⁰⁷ The later amplification of the Serapeum sacred landscape in the Ptolemaic period, with its monumental infrastructure, may have contributed further to the dismantling of extant tomb structures, all quarried for their stone building material

5.9.2 Cluster between the Pyramids of Teti and Menkauhor

The remains of New Kingdom tombs east of the pyramid of Teti were found in conjunction with the excavation of the king's temple, which occupies much of the space towards the neighbouring (and earlier) pyramid of Menkauhor to the east (Fig. 77–79; Table 17). The earliest documented explorations of the pyramid, by John Perring (1813–1869) in 1839¹⁰⁸ and Lepsius's expedition in 1843, were rather superficial and did not engage much with the area east of the pyramid. The first archaeological exploration of this area can be credited to Gaston Maspero (1846–1916), in his capacity of Director General of the Egyptian Antiquities Service. Maspero previously worked at the site of the pyramid of Unas, where he found the king's burial chamber with its walls covered in Pyramid Texts. He subsequently instructed the Italian Alexandre Barsanti (1858–1917) to clear the area east of the pyramid of Unas, where he uncovered the asso-

¹⁰⁶ PM III/2, 820; Ockinga (2004), 73-74.

¹⁰⁷ Ockinga (2011), 137–138.

¹⁰⁸ Perring (1842), pl. 7.



FIGURE 77 A view of the pyramid and temple of Teti, facing south PHOTOGRAPH BY THE AUTHOR, 2017

ciated temple. Maspero suspected the pyramid temple of Teti should still be hidden under the sand also. Thus, he ordered Barsanti to excavate this area and locate the pyramid temple.¹⁰⁹ The excavations also yielded New Kingdom material, including the large, naos-shaped stela of Meryptah (late 18th Dynasty, *temp*. Amenhotep 111), found in the area of the cult chapel, pointing to the deified king's cult at the time of the late 18th Dynasty reign of Amenhotep 111.¹¹⁰

In April 1905, Quibell arrived at Saqqara as chief inspector of antiquities and continued Barsanti's work in this area.¹¹¹ He started his exploration of the site near the edge of the plateau, east of the pyramid, so as to make sure that no archaeological remains of importance would later be covered by the detritus of the planned large-scale excavation of the pyramid temple. His excavations recorded the remains of various superstructures, shafts, and simpler burials of New Kingdom date, all located immediately east of the pyramid of Teti, on a deposit covering the satellite pyramid (which Quibell refers to as the "Nefer-

¹⁰⁹ For a concise summary of archaeological work on the site, see: Lauer/Leclant (1972), 1–7.

¹¹⁰ Cairo, Egyptian Museum JE 34188: Barsanti (1914); Lacau (1909–1916), pl. 71.

¹¹¹ Quibell (1908); (1907).

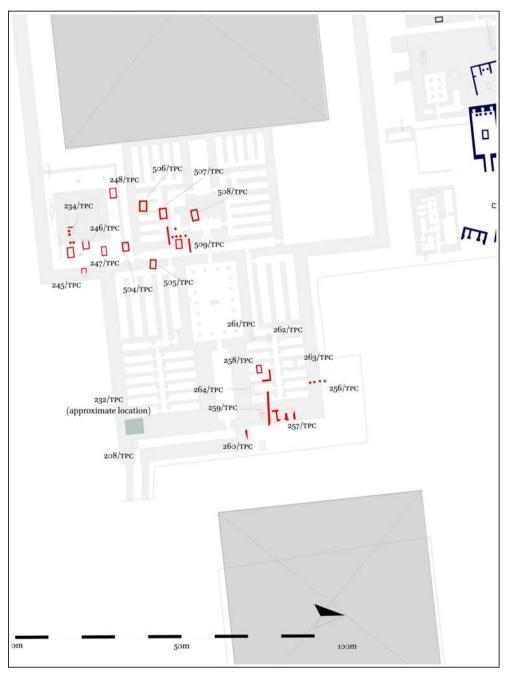


FIGURE 78 The Teti Pyramid Cemetery (south) in the Ramesside period IMAGE BY THE AUTHOR

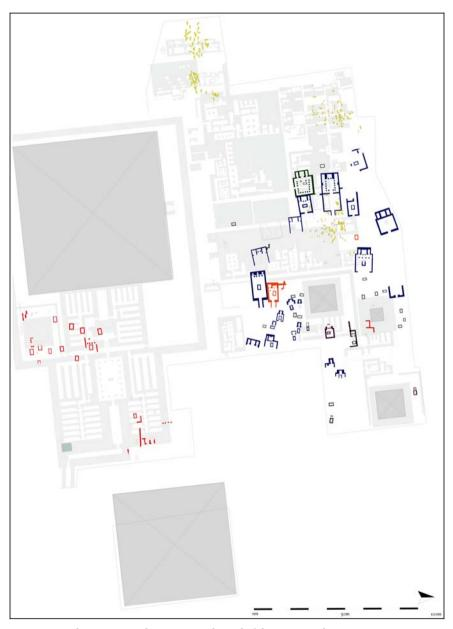


FIGURE 79 The Teti Pyramid Cemetery at the end of the New Kingdom IMAGE BY THE AUTHOR

| Tomb no. | Date | Name | Titles |
|----------|-----------------------------------|----------------|--------------------------|
| 208 | Early 19th Dynasty, <i>temp</i> . | Akhpet | Overseer of embalmers, |
| | Seti I–Ramesses II | • | etc. |
| 232 | 20th Dynasty | Hekamaatrene- | Royal butler of the king |
| | | heh | |
| 234 | Ramesside | Qenherkhepshef | (Royal) butler |
| 245 | Ramesside | NN | ? |
| 246 | Ramesside | NN | ? |
| 247 | Ramesside | NN | ? |
| 248 | Ramesside | NN | ? |
| 256 | Ramesside | NN | ? |
| 257 | Ramesside | NN | ? |
| 258 | Ramesside | NN | ? |
| 259 | Ramesside | NN | ? |
| 260 | Ramesside | NN | ? |
| 261 | Ramesside | NN | ? |
| 262 | Ramesside | NN | ? |
| 263 | Ramesside | NN | ? |
| 264 | New Kingdom | NN | ? |
| 504 | Ramesside | NN | ? |
| 505 | Ramesside | NN | ? |
| 506 | Ramesside | NN | ? |
| 507 | Ramesside (Ramesses 11?) | Paser | ? |
| 508 | Ramesside | NN | ? |
| 509 | Ramesside | NN | ? |

TABLE 17List of tomb owners in the Teti Pyramid Cemetery, between the pyramids of Teti
and Menkauhor, Ramesside period

kare pyramid") and inner temple area. One of the chapels was built for a royal butler (*wbş*), named Qenherkhepshef (234/TPC), identified by the lower fragment of a stela.¹¹² The information about the tomb's superstructure is given as follows:

In front of it were the bases of several pillars in two rows and before these, on the same level, a large stone-lined shaft, the mouth of which had only

112 Quibell (1908), 4.

The latter tomb is numbered in this study as 226/TPC. Quibell makes note of "a considerable number of pieces of inscription". It is not known where these blocks are currently located.

Excavation of the area east of Teti's pyramid was later continued by Quibell's successor at Saqqara, Firth, whose work in this part of the cemetery (1924–1927) is still largely unpublished. The papers of Batiscombe Gunn (1883–1950) held in the Griffith Institute of the University of Oxford make record of finds dated to the New Kingdom, including stone-built tomb superstructures. The name of the tomb owner Hekamaatreneheh (232/TPC), a royal butler (*wb; nsw n.y nb t3.wy*), points to a date in the 20th Dynasty (the official was named after King Ramesses IV).¹¹⁴ The structure was disassembled after excavation, and its precise location is not known at present. It probably stood in the south-east corner of Teti's pyramid temple, directly west of the 19th Dynasty tomb of Akhpet (208/TPC), overseer of embalmers of the king (*im.y-r wt.w n.w nb t3.wy*), also now lost. The tomb's rectangular burial shaft was found situated at the south end of the north-south oriented entrance hall of Teti's pyramid temple, just beyond the entrance doorway connecting the temple with its causeway. The red granite anthropoid sarcophagus of Akhpet, inscribed with scenes and texts, was found *in situ* inside the burial chamber at a depth of 5–6 m, and was left there by the excavators.¹¹⁵ Above ground, the excavators recorded the scanty remains of the tomb's superstructure-consisting of limestone paving slabs,

¹¹³ Quibell (1908), 4.

¹¹⁴ Málek (1985). The tomb of another 20th Dynasty Royal Butler, Hori (231/TPC) stood in the same general area of the necropolis, also excavated and later disassembled by Firth: Málek (1988).

¹¹⁵ Leclant (1966), 15: "granit rose". A good photograph of the burial shaft, that has the appearance of a 'chimney' of loosely stacked limestone blocks, is published in Lauer (1966), pl. 4.

wall blocks bearing relief decoration, and a column base.¹¹⁶ The pavement slabs of Akhpet's tomb were situated c. 1.90 m above the Old Kingdom pavement.¹¹⁷ This observation gives us important information about the way in which the plateau was accessed at this time. The information regarding the stratigraphy indicates that the causeway at its western end was obscured from view by a thick deposit of sand and rubble in the New Kingdom. This structure raises the question in how far the Old Kingdom infrastructure to access the plateau was still in use in the New Kingdom. This point is explored further in Chapter 6.

The pyramid temple of Teti became the focus of renewed archaeological interest in the 1960s by a French expedition led by Jean-Philippe Lauer and Jean Leclant (1920–2011). The results of their work were published in a monograph which focused exclusively on the architectural remains dated to the Old Kingdom.¹¹⁸ The introduction to this publication makes note of a future second volume, which will focus on the remains of periods post-dating the Old Kingdom.¹¹⁹ This would include the New Kingdom tomb of Akhpet (208/TPC), thus far only mentioned in various brief preliminary notes.¹²⁰

The northeast corner of the pyramid temple was excavated in the 1980s by an archaeological expedition of the EES led by David Jeffreys and Lisa Giddy. Their work concentrated on the post-New Kingdom Anubieion temple and associated settlement.¹²¹ Its massive, mud-brick perimeter wall was built partly over the New Kingdom cemetery, which in turn was built on a deposit covering the remains of the Old Kingdom temple. The EES expedition excavated the scanty remains of nine New Kingdom tombs (256/TPC—264/TPC), all much denuded of their stone elements.¹²² All tombs in this area were dated to the Ramesside period, and were found to be made of stone taken from the Teti pyramid complex.¹²³

- 118 Lauer/Leclant (1972).
- 119 Lauer/Leclant (1972), v. This second volume has not been published yet.
- Lauer (1976), 178–179, with n. 180, pl. 153; (1966), 32–34, pl. 4; Leclant (1968), 105, pls. 18–19; (1967), 189, pls. 26–28; (1966), 15, pl. 3. See also: PM III/2, 558–559; Giddy (1992), 4, pls. 2, 4; Málek (1985), 43–60, fig. 10.
- 121 Jeffreys/Smith (1988).
- 122 Giddy (1992).
- 123 Giddy (1992), 4.

¹¹⁶ Lauer/Leclant (1972), pl. 4.

¹¹⁷ Lauer (1966), 32.

5.10 Rock-Cut Tombs in the Cliff of Ankhtawy

5.10.1 Notes on the State of Excavation and Publication, and Dating

The southern cliff has been used for making rock-cut tombs since the Old Kingdom (Fig. 80).¹²⁴ At the time, these tombs were sited along a section of the causeway connecting the valley temple of Userkaf (2435–2429 BCE), first king of the 5th Dynasty, to his pyramid, located on the plateau, within the northeast corner of the pyramid complex of Netjerikhet Djoser. The 2018 discovery of the well-preserved and elaborately decorated rock-cut tomb of Wahty, a Royal *wab* priest (*w*^{*c*}*b nzw.t*), dated to the 5th Dynasty reign of Neferirkare (2415–2405 BCE),¹²⁵ globally made headlines in the news.¹²⁶

Most tombs situated in the southern cliff of the Bubasteion, excavated by the Mission Archéologique Française du Bubasteion (MAFB) since 1986, still await full publication. The plans and precise locations of a few excavated rock-cut tombs are not published at all. Thus, the location of 356/Bub (Meryre/Sennefer), 357/Bub (Merysakhmet), 358/Bub (Nehesy), 361/Bub (Resh), and 364/Bub (*NN*) are only approximately indicated in dashed lines. The tomb of Ptahmose (354/Bub) is partly cut by the tomb of Netjerwymes (359/Bub); however, its precise location is not indicated on any published map, and is therefore missing on the map used in this study.¹²⁷ The state of publication makes it difficult to assess the tombs' precise dating.

The SCA opened excavations in the southern cliff in 2018, working westwards from the cliffside excavated by the MAFB. A stela found reused in a secondary, dry-stone wall in front of one of the rock-cut tombs can be dated, on stylistic grounds, to the early reign of Amenhotep III, or earlier.¹²⁸ This stela may have belonged to one of the rock-cut tombs located in this cliff side, although it cannot be excluded that it derived from atop the plateau, from the nearby Teti Pyramid Cemetery.

The earliest New Kingdom tombs cut in the southern cliff of the Bubasteion, excavated until now, date to the reign of Amenhotep III, or perhaps slightly earlier (Fig. 81; Table 18).¹²⁹ The tomb of Nehesy (358/Bub) is an outlier with its

¹²⁴ Waziri/Youssef (2019).

¹²⁵ Waziri/Youssef (2019) 84–86, tomb no. 7 = SWB18/VII. At the moment of writing, the tomb of Wahty represents the westernmost structure excavated in the southern cliff.

¹²⁶ It also led to the 2020 Netflix documentary 'Secrets of the Saqqara Tomb', featuring the archaeological expedition's 2019 season of work.

¹²⁷ A glimpse of the tomb of Ptahmose can be caught from a breakthrough in one of the walls of the tomb of Netjerwymes, showing that the former was cut at a lower level of the cliff.

¹²⁸ Waziri/Youssef (2018). On stylistic grounds, the stela could perhaps be dated to the reign of Amenhotep II: Beatrix Gessler-Löhr, personal communication.

¹²⁹ Zivie (2012).

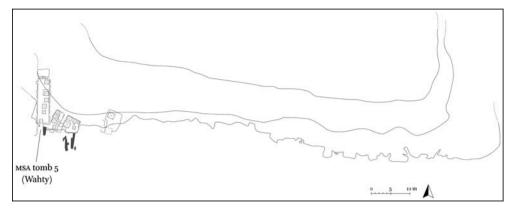


FIGURE 80 The Cliff of Ankhtawy in the Old Kingdom IMAGE BY THE AUTHOR

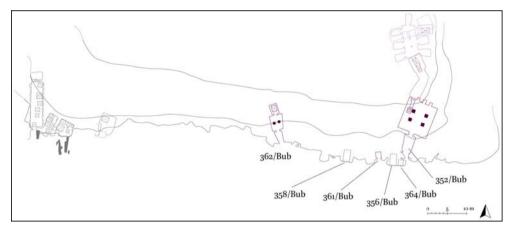


FIGURE 81 The Cliff of Ankhtawy in the late 18th Dynasty, *temp*. Amenhotep 111 IMAGE BY THE AUTHOR

suggested date in the mid-18th Dynasty reign of Hatshepsut–Thutmosis III,¹³⁰ which is roughly 70–100 years older than the earliest, archaeologically attested tomb chapels on the North Saqqara plateau. Alain-Pierre Zivie argues that Nehesy is, "in all likelihood", the homonymous official who led the Punt-expedition of Hatshepsut, as described and illustrated on the walls of the queen's temple at Deir el-Bahri, on the west bank of the Nile at Thebes.¹³¹ Neither

¹³⁰ Zivie (2007), 140.

¹³¹ Zivie (1984), 247. The official named Nehesy in the Hatshepsut temple reliefs (dated to regnal year 9) bears the title *im.y-r htm*, overseer of the seal.

Tomb no. Date

Amenhotep III

Amenhotep III

Hatshepsut–Thutmosis III (?),

Thutmosis IV-Amenhotep III

or later 18th Dynasty, temp.

352/Bub

354/Bub

356/Bub

358/Bub

361/Bub

| List of tomb owners in the Cliff of Ankhtawy (Bubasteion), mid-late 18th Dynasty | | | | |
|--|----------|------------------------|--|--|
| Date | Name | Titles | | |
| Amenhotep III–Amenhotep IV/ Akhenaten | Aper-El | Vizier, etc. | | |
| Amenhotep III | Ptahmose | Scribe of the Cadaster | | |

etc.

Mervre/

Sennefer

Nehesy

Resh

-1.00 0 . 11 . . . List of tomb or TABLE 18

Amenhotep III–Amenhotep IV/ Seth/Setesh Roval Butler, etc. 362/Bub Akhenaten the extant texts and decoration inside the tomb, as far as accessible in publication, nor the titles held by Nehesy support such an identification, however.¹³² A date in, or close to, the reign of Amenhotep III would be more in line with the general development of the cemetery in the cliff side. Indeed, the majority of tombs in this area (seven out of twelve tombs of which the owner is known to us) date to this king's reign. The careers of three tomb owners started in the reign of Amenhotep III and continued in that of his son, Amenhotep IV/Akhenaten. They are the Vizier, Aper-El (352/Bub), whose son, Huy, general of the army (*im.y-r mš^c wr n.y hm=f*) shared in the tomb of his father; the Chief Outline Draughtsman in the Place of Truth, Thutmosis (363/Bub); and the Royal Butler, Seth/Setesh (362/Bub). Given the date, the latter official, Seth, would have been the predecessor in office to Ptahemwia (025/USC), who, in the early years of Amenhotep IV/Akhenaten, started building his temple-shaped freestanding tomb structure in the Unas South Cemetery.

The decoration on the interior walls of the rock-cut tombs constituted either relief-decorated blocks positioned against the unworked rock, carved directly from the living rock, or decoration and texts were painted on a layer of mud plaster. Interestingly, the practice of positioning relief-decorated blocks against

Steward of His Majesty,

Chamberlain; Child of the Nursery, etc.

Chancellor, etc.

Note that the tomb, excavated in 1993, has not yet been published. 132

the interior walls of rock-cut tombs begins at around the same time when the relief-decorated revetment blocks start to appear in the freestanding tomb chapels located on top of the North Saqqara plateau. In the cliff side, this practice is perhaps best observed in the tomb of Meryre (356/Bub), also known as Sennefer. The reign of Amenhotep III thus clearly marked a change in burial customs for the elite. Before this king's reign, stelae (albeit low in quantity) represent the single stone-made elements associated with tombs. It is uncertain whether other means of decoration existed in the mid-18th Dynasty tombs if indeed there were built superstructures so early in the New Kingdom at Saqqara. One possibility would be that the hypothesised chapels had painted decoration on a layer of mud plaster. This type of decoration is known from a select number of freestanding Saqqara tomb chapels of the Amarna and post-Amarna period.¹³³

5.10.2 A Cemetery of Amenhotep 111's Senior Palace Officials

The rock-cut tombs in the southern cliff of the Bubasteion were made for senior palace officials and high-ranking state administrators. They were the superiors in rank to the individuals who built freestanding tomb chapels on the plateau north of the pyramid of Teti. The spatial distribution of tombs, with a cluster of 'middle management' administrators on the plateau and the top administrators in the cliff side, suggests that the latter location was held in higher esteem than the former. In terms of landscape phenomenology (e.g., visibility, accessibility), and from the perspective of the living who accessed the plateau on their way from Memphis, the (partly) rock-cut tombs occupied the most prominent burial spots available in this area. The east-end of the southern cliff presented the most prominent location. This is where the earliest tombs are found, all dated to the reign of Amenhotep III. The highest ranking official to have made a tomb in the *dhn.t* of Ankhtawy was Aper-El, and he selected the spot furthest to the east, likely closest to the existing route(s) ascending the plateau. The bright limestone cliffs must have stood out as a landmark in the wider landscape, visible from afar. Moreover, the steep cliffs lay at the foot of what was referred to in the Ptolemaic period as the Peak of Ankhtawy (*Thny n.y* '*nh-tz.wy*), which was the site of a temple of Bastet.¹³⁴ That the area may have had an association with Bastet/Sakhmet as early as the late 18th Dynasty is perhaps suggested by the name of one of the tomb owners in the immedi-

¹³³ For an overview (by now incomplete, due to newly excavated examples), see Martin (2001b).

¹³⁴ Martin (2009), 49–50; Text 5a, line 11: P. Malcolm = P. BM EA 10384 (Ptolemaic period); Jeffreys/Smith (1988), fig. 1.

ate post-Amarna period, Merysakhmet (357/Bub).¹³⁵ By the time he built his rock-cut tomb, the centre of gravity had shifted to the Unas South Cemetery, where his peers built their freestanding funerary temples. The association of this area with Bastet/Sakhmet can also be deduced from one of the sacerdo-tal titles held by Meryre/Sennefer (356/Bub), who was an overseer of priests of Sakhmet (*im.y-r hm.w-ntr n.y Shm.t*).¹³⁶

Two owners of tombs in the southern cliff of the Bubasteion were engaged with the upbringing of the king's children. Meryre, also known as Sennefer (356/Bub), held the title of overseer of the royal nurses (*im.y-r mn^c.t*), var. 'of the king' (*n.t ntr nfr*). He was the foster father or tutor of prince Sa-atum, a brother of Amenhotep III or Amenhotep IV.¹³⁷ The fragment of a stela from the tomb of Meryre, now held in Vienna (Äs 5814), depicts him alongside his wife, seated on a chair, as he holds the prince, seated on his lap.

In the immediate post-Amarna period, the Royal Nurse $(mn^{\cdot}t nsw.t)$, Maia (355/Bub), had a tomb built in the southern cliff. She is the only female who is known, with certainty, to have had a tomb built exclusively for her own use. Maia was the nurse of Tutankhamun.

The tomb of the Royal Nurse, Senetruiu [496], from which the false door stela Cairo JE 20221 derives, may possibly be located in the cliff side also. If so, her case presents a second example of a tomb built exclusively for a female. The stela is dated to the time just before the reign of Amenhotep III.¹³⁸ It depicts Senetruiu breast-feeding a prince named Amenemope, who sits on her lap. According to Betsy Bryan, the prince was most likely a son of Amenhotep II.¹³⁹ This individual is also known from a stela (C) set up at Amenhotep II's temple facing the sphinx at Giza.¹⁴⁰ Bryan suggests that the stela should antedate the time when Senetruiu breast-fed the prince, which results in a date of the stela (and tomb) in the reign of Thutmosis IV.¹⁴¹

¹³⁵ Note that the tomb is as yet unpublished, which means that the list of titles given in the catalogue may not be complete.

¹³⁶ On the other hand, note that Amenhotep Huy (141/USC), Amenhotep III's chief steward in Memphis, also held the title of overseer of the priests of the temple of Sakhmet (*im.y-r hm.w-ntr m hw.t Shm.t*). This study suggests that his tomb was located not in the *dhn.t* of Ankhtawy, but in the Unas South Cemetery.

¹³⁷ Zivie (2007), 141.

¹³⁸The stela was found by Auguste Mariette in November 1862: Pasquali (2017), 573. Unfortu-
nately, we do not know where at Saqqara it was unearthed.

¹³⁹ Bryan (1991), 65–66, pl. 2 (figs 6a–b). Alternatively, Amenemopet could have been a son of Thutmosis IV.

¹⁴⁰ Hassan (1953), 187–192, fig. 41.

¹⁴¹ Bryan (1991), 65–66.

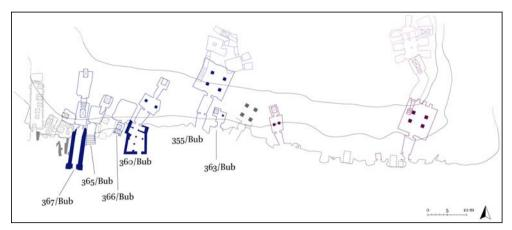


FIGURE 82 The Cliff of Ankhtawy in the late 18th Dynasty, immediate post-Amarna period, *temp*. Tutankhamun IMAGE BY THE AUTHOR

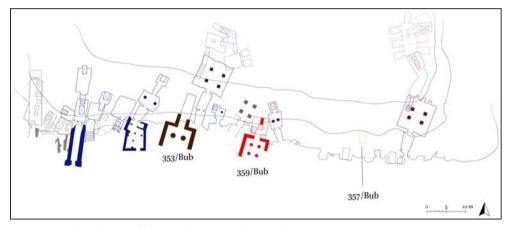


FIGURE 83 The Cliff of Ankhtawy in the Ramesside period IMAGE BY THE AUTHOR

5.10.3 The Cliff of Ankhtawy in the (Post-)Amarna Period

Based on the currently available data, the reign of Amenhotep III marked a peak in the appropriation of the *dhn.t* of Ankhtawy for making rock-cut tombs (Fig. 5.82). These tombs occupy the eastern half of the southern cliff. The cliff side further to the west, up to the Old Kingdom tomb of Wahty, was used for making tombs in the late 18th and 19th Dynasties (Table 5.7; Table 19). Eight tombs can be dated to this extended period of time, which is low compared to the seven tombs dated to the immediate pre-Amarna period, built in a smaller number of years. It may perhaps suggest that the *dhn.t* of Ankhtawy lost its

| Tomb no. | Date | Name | Titles |
|----------|---|----------------------------|--|
| 353/Bub | Late 19th Dynasty, <i>temp</i> . Merenptah | Penrennutet | (First) Royal Butler |
| 355/Bub | Late 18th Dynasty, <i>temp</i> . Tutankhamun | Maia | Royal Nurse, etc. |
| 357/Bub | Late 18th/early 19th Dynasty | Merysakhmet | Overseer of the Double Granary of the King, etc. |
| 359/Bub | 19th Dynasty, <i>temp</i> . Ramesses 11, 2nd/3rd decade | Netjerwymes/ Parakhnawa | Chief Steward of Mem- phis, Royal Messenger |
| 360/Bub | Late 18th Dynasty, <i>temp</i> . Amenhotep 1v/Akhenaten (2nd half), and immediate post-Amarna | Raia/Hatiay | Scribe of the Treasury of the Temple of the Aten in Akhetaten (and) Memphis |
| 363/Bub | Amenhotep 111–Amenhotep 1v/ Akhenaten | Thutmosis | Chief Outline Draughtsman in the Place of Truth, etc. |
| 365/Bub | 18th Dynasty | NN | ? |
| 366/Bub | 18th Dynasty | NN | ? |
| 367 | 18th Dynasty | NN | ? |

TABLE 19 List of tomb owners in the Cliff of Ankhtawy (Bubasteion), late 18th Dynasty, post-Amarna, and 19th Dynasty

attraction amongst the high-ranking officials residing in Memphis, who, from the Amarna/immediate post-Amarna period onwards, built their tombs in the Unas South Cemetery.

Construction and decoration of three tombs was started in the late reign of Amenhotep III and continued in the reign of Amenhotep IV/Akhenaten (Table 18). Huy, the general of the king's army (im.y-r ms^{c} wr n.y hm=f), shared the tomb of his father, the Vizier Aper-El (352/Bub).¹⁴²

Construction and decoration of the tomb of the treasury scribe of the Memphite temple of the Aten, Raia/Hatiay (360/Bub), was started in the second half of Akhenaten's reign and continued in the immediate post-Amarna period.

¹⁴² Zivie (2014b).

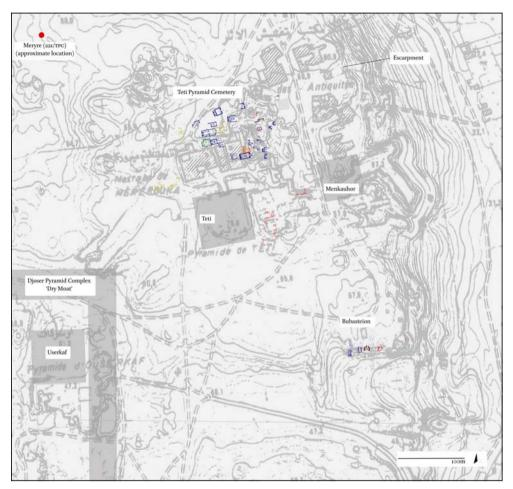


FIGURE 84 The North Saqqara plateau north: Teti Pyramid Cemetery and Cliff of Ankhtawy in the New Kingdom

IMAGE BY THE AUTHOR, PROJECTED ON THE MAP PRODUCED BY THE MINISTÈRE DE L'HABITAT ET DE LA RECONSTRUCTION (MHR) SHEET H 22, LE CAIRE

The single tomb firmly dated to the reign of Tutankhamun, was made for Maia (355/Bub), who had acted as his nurse (see previous section). The tomb of Merysakhmet (357/Bub), overseer of the double granary of the king (*im.y-r šnw.ty n.y nb t*;*.wy*), probably dates to the end of the 18th Dynasty or perhaps the early 19th Dynasty. One tomb scene was clearly inspired by a scene from the tomb of Maya (028/USC),¹⁴³ which indicates that the tomb cannot predate

¹⁴³ Staring (2014), esp. figs 6–7.

the reign of Horemheb. The tomb of the Chief Steward of Memphis (*im.y-r pr wr n.y Mn-nfr*) and Royal Messenger to all Foreign Lands (*wpw.ty nsw r h3s.t nb.t*), Netjerwymes (359/Bub), also known as Parakhnawa, also includes relief-decoration inspired by scenes from the tomb of Maya (Fig. 83).¹⁴⁴ This official is more easily dated, because he is known from the peace treaty Ramesses II signed with the Hittites in year 21 ('Karnak peace-treaty').¹⁴⁵ Thus, the tomb was probably built in the second or third decade of Ramesses II's reign.

The last New Kingdom tomb built in the southern cliff was made for Penrennutet, a first royal butler (*wb; nsw tp.y*) of Merenptah, dated to the late 19th Dynasty.

¹⁴⁴ Staring (2014), 494; Zivie (2003), 120–121.

¹⁴⁵ Zivie (2005).

The Dead and the Living in the Memphite Cultural Landscape

6.1 The Place of the Tomb in the Memphite Cultural Landscape

Chapters 4 and 5 explored the development of the two main clusters of New Kingdom tombs on the North Saqqara plateau (Fig. 85). In this chapter, the two clusters will be taken out of isolation and studied in their broader environmental setting.¹

Memphis was shaped to a great extent by the presence of its prime local deities. Egypt's foremost temple complex of Ptah dominated the cityscape, and the elevated desert necropolis—commonly referred to as West of Memphis or Ankhtawy—was considered the ancient, sacred abode of the Memphite deities, primarily Sokar.² Ptah and Sokar played important parts in the religious life and afterlife of the local residents. Since the Old Kingdom (c. 2543–2120 BCE), the chief deity of Memphis, Ptah, was connected to the chthonic deity Sokar,³ a god of death, and the syncretic connection Ptah-Sokar-Osiris has been well attested since the Middle Kingdom.⁴ Ptah-Sokar-Osiris gained further significance during the reign of Amenhotep III, a rise to prominence which coincided with grand construction works initiated by the king in the temple of Ptah at Memphis, and with construction works at the site of the temple(s) and burials of the Apis bulls, located in the Wadi of Abusir, c. 1200 m south of its mouth. This complex is today better known by the name given in the Ptolemaic period, namely Serapeum: the tombs made for the successive sacred Apis bulls,

¹ The recent work by Sullivan (2020) also aimed at recontextualising built spaces at Saqqara within the larger ancient landscape. The temporal scope adopted in her study is much broader, ranging from the 1st Dynasty until the Late Period. This broad scope results in a much less detailed study, however. For example, her treatment of the New Kingdom activity at Saqqara includes only a fraction of the tombs that were built during that period. As such, the present study does not overlap, but rather complements Sullivan's study.

² See also Staring (2019), 209–210.

³ Statue Florence 1790 of the 18th Dynasty (*temp*. Amenhotep III) High Priest of Ptah, Ptahmose [413], mentions a *hw.t Pth-Skr*, 'temple of Ptah-Sokar'. In the statue inscription, Ptahmose addresses "... all future High Priests in the temple of Ptah-Sokar".

⁴ Te Velde (1982), col. 1179.

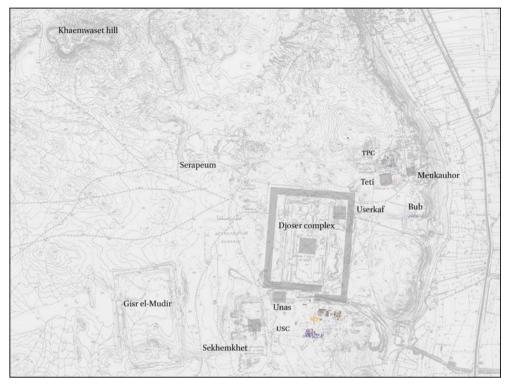


FIGURE 85 The North Saqqara plateau with the main clusters of New Kingdom tombs (TPC, Bub, USC) IMAGE BY THE AUTHOR, PROJECTED ON THE MAP PRODUCED BY THE MINISTÈRE DE L'HABITAT ET DE LA RECONSTRUCTION (MHR) SHEET H 22, LE CAIRE

the living earthly manifestations of the god Ptah.⁵ In the 18th Dynasty, the latter consisted of individual underground Apis tombs each marked by a chapel above the ground. In the second half of the reign of Ramesses II, the individual tombs made way for a large communal underground vault accommodating the

⁵ First explored by Auguste Mariette on behalf of the Musée du Louvre, 1850–1854: Mariette (1857). For an overview, see e.g., Vercoutter (1984); Malinine et al. (1968). The Louvre has just returned to the Serapeum to further investigate the so-called '*petits souterrains*', the underground burial complex constructed during the reign of Ramesses II: Guichard et al. (2021). For work conducted on behalf of the Egyptian Antiquities Organisation in the 1980s, see: Ibrahim Aly Sayed (1991). For blocks taken, in antiquity, from New Kingdom tombs and reused in the Serapeum, see: Ibrahim Aly (2000). Every deceased Apis bull was assimilated with the god-king of the underworld, Osiris, becoming Apis-Osiris and Osiris-Apis respectively. This practice followed the ancient Egyptian tradition that every justified being was identified with Osiris after death. See e.g., Marković (2016), 58, with further references to relevant literature.

individual burials.⁶ The collection of buildings that made up the Serapeum was of the foremost sites of religious significance at Saqqara. It was even considered the entrance to the netherworld and, by extension, every tomb shaft or cavern accessed from the elevated desert plateau at Saggara could be designated as *r-st*;,*w*, 'mouth of subterranean passages'.⁷ Rosetau is also where the so-called *štyt* shrine and *hnw* bark sanctuary of Sokar were located, supposedly in the desert between Saggara and Giza.⁸ It is very likely that other sites associated with the cults of Ptah, Apis, Sokar, and other Memphite deities, still lie undiscovered under the desert sands of Saggara. All these sacred sites were visited at set times during annual festivals,⁹ or—as in the case of the Serapeum at irregular intervals, connected to the funerals of the successive Apis bulls.¹⁰ Their funerals were major social events, in particular for Memphis's elite,¹¹ and the carefully laid out necropolis infrastructure facilitated easy access for all who participated. The impact of the event on the landscape can still be recognised in the local toponymy today. For example, the name Mit Rahineh, the town built on the site of the ruin fields of northern ancient Memphis, derives from the ancient Egyptian words *mi.t* (way, road) and *rhni* (sacred ram). The place names Tarig Al-'Ijl, 'road of the bull', and Mijar Al-'Ijl, 'tug-way of the bull', are mentioned in a Medieval Arabic 'manual of treasure hunters'; according to Okasha el-Daly, these names suggest possible knowledge of the ancient

⁶ For the Serapeum in the Ramesside period, see e.g., Thijs (2018). The first two Apis bulls that died in the reign of Ramesses II were buried in what would prove to be the last isolated tomb (chamber G). These burials are dated to the king's 16th and 30th regnal years. The first dateable burial in the lesser vaults took place in year 55 of Ramesses II (chamber I, Apis x).

⁷ Schneider (1977), 1, 277.

⁸ Abd el-Aal (2009), 5 and pl. 3b, suggests that this is the place where some New Kingdom chapels were dedicated in the New Kingdom, at modern-day Kafr el-Gebel or Nazlet el-Batran, to the south of the Giza plateau. See also Abdel-Aal/Bács (forthcoming); Bács (2019); (2008); Pasquali (2008). Edwards (1986), 36, considers the Shetayet shrine at Rosetau as the Lower Egyptian counterpart of the Abydene tomb of Osiris.

⁹ The hieroglyphic inscriptions carved on the façades of Old Kingdom tombs at Saqqara (and elsewhere) commonly mention a whole list of festivals. See, for example, the text carved on the lintel over the entrance doorway to the tomb of Hetepherakhty (Leiden, F 1904/3.1-b), which includes the day of the opening of the year, the Thoth festival, the *Wag* festival, the Sokar festival, the Great festival, the Flame festival, and the procession of Min. For notes on the Apis processional ways in relation to the Apis funeral at the Serapeum, and the Sokar festival, largely during the New Kingdom, see Sullivan (2020), 'Ritual Movement'.

¹⁰ Thijs (2018), with further references.

¹¹ Frood (2016).

Egyptian sacred way that was used in relation to the Memphite cults and/or funerals of the sacred Apis bull.¹² During the Sokar festival (see Section 6.2), high officials had the honour of 'following Sokar', and even expressed the wish to bear the god's *mefekh* sledge along with the 'perfect god' (i.e. the king) to the necropolis (*imh.t*) on the desert plateau (w^{r} *t*).¹³ Tomb owners reckoned with the (future) living visitors to the plateau, for example by strategically positioning their publicly accessible cult chapels in 'streets' crossing the cemetery, hoping to catch their attention. More generally, a tomb presented an ideal place for the self-representation of its owner,¹⁴ and it enabled the individual to make their name endure among the living.¹⁵ The tomb owners availed themselves of several visual¹⁶ and textual¹⁷ strategies to attract prospective visitors.¹⁸ In texts inscribed on tomb walls and stelae, wishes are expressed for one's "soul to become divine among the living" and that one may "mingle with the virtuous spirits and walk with Osiris in Rosetau on the day of the feast of Sokar".¹⁹ Other tomb inscriptions express the wish for the gods to grant the deceased's *ba*'s or statues to continue following Sokar after they had passed away. Thus, an inscription carved in the pyramid panel of the tomb of Maya (028/USC) expresses the wish: "may my *ba* leave the Sacred Land (i.e. necropolis) in order to follow my lord at [his] festival".²⁰ Such texts indicate that the deceased tomb owners were not simply expected to passively wait for visitors, they also continued to actively participate in social life (e.g., religious festivities). The connection between the prime Memphite deities and the tombs for the elite is also made explicit in a text inscribed in the tomb of Huynefer (045/USC), from the 19th Dynasty reign of Ramesses II, which reads:

Be pleased with the food and provisions of Ptah in the tomb of the necropolis of the revered one before Sokar.²¹

¹² El-Daly (2005), 39. The manuscript (MS Arabe 2764, folio 16b) situates the *Țariq Al-Ijl* nearby Deir Abu Hermes, i.e. the monastery of Apa Jeremias, which is where the Unas South Cemetery is located.

¹³ Gaballa/Kitchen (1969), 68.

¹⁴ A tomb's "communicative character": Assmann (1987).

¹⁵ A tomb's "memory function": Assmann (2005), 41–56 ('Gedächtniskultur').

¹⁶ Den Doncker (2012), 23.

¹⁷ For example Appeals to the Living, see e.g., Salvador (2014).

¹⁸ Staring (2018), 88–90.

¹⁹ pAnastasi IV, 4,5.

²⁰ Leiden, Rijksmuseum van Oudheden AP 55: Martin (2012), [70b], 40, 69, pls. 37, 93.2.

Gohary (2010), 161 (inscribed on the funerary stela).

A lengthier text which firmly grounds the tomb in its landscape setting (real and imagined), is found in the tomb of Pay (017/USC), from the late 18th Dynasty reign of Tutankhamun. The deceased tomb owner is situated

in the presence of the Lord of Truth, Ptah the Great, Who is south of his wall, and of all the gods of the Great Hall (*hw.t wr.t*), the Osiris, the royal scribe, Pay. May he (i.e. Ptah) grant that you may rest in the Land of the Righteous (*t*; *n.y m*; *tyw*, i.e. the necropolis) together with those who are in his following, that your *ba* may prosper in the following of his lord, Osiris, Lord of Rosetau, that your provisions (*df*; *w*) may daily be in your hand from the offering table of the Lords of Perpetuity (*nb.w nhh*), that you may see the sun disk at its rising and that you may behold Re at its setting, that you may walk about as you please in every transformation that you may wish, that one may say "Welcome!" to you, that you may not be set apart from the possessors of offerings, that you may follow Sokar when the Henu bark is being dragged, [...] Horus that he may throw (?) all your enemies to the ground, that you may pass perpetuity in happiness and in the favour of the god who is in you, that you may receive provision in the Field [of Rushes]²²

The text contains a number of points of interest. The Memphite city god, Ptah, is addressed at the start of the formula. It mentions Osiris, here referred to as the Lord of Rosetau (the Serapeum was also regarded as his burial place), in whose following the souls (*ba*) of the deceased will forever remain. The topic of the diversion of offerings from temple to tomb hints at the link between cities of the living (where the temples stood) and the dead. The text then references the rising and setting sun, upon whose daily course the main axis of every tomb was (ideally) built. The perpetual participation of the dad in the annual festival staged for the god Sokar is referenced in the dragging of his bark. The god's festival itinerary included the crossing of the necropolis on the desert plateau (see also further below).

A fair number of inscriptions on the walls of New Kingdom elite tombs at Saqqara express the tomb owner's wish to 'rest in Ankhtawy'. This is true for the tomb of the Ptahmose, the early 19th Dynasty mayor of Memphis (027/USC). An inscription in his tomb reads:²³

<sup>Inscribed on the stela now in Florence, Museo Egizio 1606 (2601), see: Raven (2005), 28 [20], pls 32–33. The relief was probably set in the inner courtyard, south wall, east end.
Staring (2014), 469 (text L13).</sup>

Welcome to the West (i.e. necropolis), may you unite with your house/ temple of eternity (*hw.t=k n.t nhh*), your tomb of everlastingness (*is.t=k n.t d.t*), may you be buried in it after an old age, you being in royal favour to rest in Ankhtawy (*iw=k m hs.wt nsw.t r htp m nh-t3.wy*).

Having a tomb in Ankhtawy (which, given the actual location of the tomb, here means the Unas South Cemetery) is apparently linked to royal favour. The favour may relate to the location (an area reserved for the privileged few?), or it may relate to the ability to build a monumental tomb, which was dependent on access to material and human resources (made available as royal favour?). The two possible interpretations of this passage are not mutually exclusive. The detailed analysis of this cemetery's development in Chapter 4 indicated that with the lateral expension of the burial field, the first tombs to be built beyond the previously existing 'boundaries' were those of the high elite. One of the things that differentiates them from the lower-ranking tomb owners are their (long lists of) honorific titles. These titles emphasise and boast a close relationship with the king.

In the following, the spatial patterning of tombs in relation to the Sokar festival and possible routes to religiously significant sites in the Memphite cultural landscape are explored further.

6.2 The Sokar Festival at Memphis

The Memphite deities did not dwell exclusively in their sanctuaries built for the purpose of their veneration; rather, they would leave regularly in processions staged at multiple annual festivals in order to visit locations in the surrounding area. Although we are rather ill-informed about the Sokar festival and its particulars, it must have been one of the highlights on the Memphite temple calendar. We are fortunately much better informed about the Theban Sokar festival, which was modelled after the old Memphite tradition. At Thebes, the festival took place between days 21 and 30 of the fourth month of the Akhet season, which corresponds to the end of the annual Nile flooding. These dates also correspond to the Khoiak festival, celebrated in honour of Osiris, Egypt's prime netherworld deity.²⁴ Khoiak was performed to promote the successful rebirth of Osiris. At the god's prime centre of worship, Abydos, Osiris was led in procession from his temple, via a sacred route, to his desert tomb at *pkr* (Peqer,

²⁴ Eaton (2006); Gaballa/Kitchen (1969).

modern-day Umm el-Qaab).²⁵ There, his mummified image produced in the previous year was buried. On the way to Peger, various royal memorial temples and other local shrines were visited by the god and his entourage.²⁶ Non-royal individuals set up stelae and statues in chapels along this sacred route so as to remain present at the processions forever.²⁷ Like Khoiak, the Sokar festival had a funerary role, agricultural significance, and connections with kingship. Memphis was considered the place where kingship 'resided',²⁸ and Sokar's Memphite rituals and festivals were very likely influenced by the rites, mythology, and festival usages of Osiris.²⁹ These facts make the festivals at Thebes and Abydos excellent material for comparison to the Memphite tradition. Much of the Sokar festival took place behind closed temple doors-except for day 26. That day marked the zenith of public celebrations. From Theban sources, we know that the day was considered a 'public holiday'.³⁰ This suggests that the visit of the god's bark to the necropolis was a sort of public event, which may have attracted scores of people to watch the god make his way to and through the cemetery.³¹ What exactly happened on day 26? From early times onwards, the festival on that day included what is referred to as phr h3 inb.w, the 'circumam-

- 27 Richards (2005), 125–172; O'Connor (1985).
- 28 Redford (1986), 298.
- 29 Gaballa/Kitchen (1969), 23.

31 In stela Paris, Musée du Louvre C 226 the day is referred to as: hrw n(.y) phr inb.w r m3 hb '3 m 'Inb(.w)-hd, 'day of going around the walls to see the great festival in Memphis': Pierret (1878), 34.

²⁵ Pouls Wegner (2020); Budka (2019a); Effland/Effland (2010); Effland et al. 2010; Eaton (2007).

²⁶ The temple of Seti I at Abydos contained a chapel dedicated to Sokar (*hw.t Skr*), and we know of various priests of the Ramesside period connected to the *hw.t Skr* in the Theban temple of Millions of Years of Amenhotep III: Gaballa/Kitchen (1969), 29. The Saqqara tomb of Ptahmose, mayor and chief steward in Memphis, records an offering formula expressing the wish to 'partake in the offerings in the *hw.t Skry*': Staring (2014), 471, text I.17 [2].

³⁰ For textual references to inactivity on day 26, see Jauhiainen (2009), 166–167; Helck (1964), 157 (no. 10), 160, as documented in hieratic ostraca from Deir el-Medina, dated to the Ramesside period. The references pertain to the highly specialised community of royal workmen at Deir el-Medina, c. 600 km south of Memphis. The question whether the work-free days could be extrapolated to the rest of Egypt and Egyptian society remains open to debate. One could argue, however, that if the community of workmen at distant Deir el-Medina were allotted a day off during the Sokar festival, a similar situation would have certainly existed at the centre of Sokar's veneration, at Memphis. For a discussion of the ancient Egyptian concept of 'public holidays' (and the dissimilarities to the common national festivals of today), see also: Kemp (2018), 262–270 (references to the Opet festival and the Beautiful Festival of the Valley); Spalinger (1998), 245, 250–251 (references to the Opet festival).

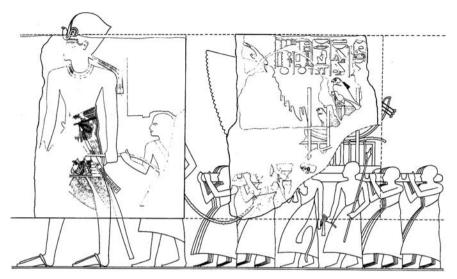


FIGURE 86 Representation of the Sokar procession as depicted on relief-decorated blocks from the chapel of Ptah-Sokar at Memphis, dated to the time of Amenhotep III and reused in another temple structure dated to the time of Ramesses II DRAWINGS BY WILL SCHENCK, RECONSTRUCTION BY W. RAYMOND JOHN-SON, REPRODUCED WITH KIND PERMISSION

bulation of the walls'. This is when the god's image was placed in his so-called *Henu* bark and dragged (*sts*) on a *mfh* sledge or shouldered by priests (Fig. 86). Prominent officials had the honour of 'following Sokar' on the occasion, and they even expressed the wish to bear Sokar's sledge along with the king around the temple walls and up to the necropolis.³² For example, an inscription on the back-pillar of a statue of Ray (043/USC), great steward of the king (*im.y-r pr wr n.y nsw.t*), found in the temple of Ptah at Memphis,³³ reads:

may you follow Sokar and unite with the Lord of the *Henu* bark. May you lay your hands upon the draw-ropes (...) when [he] encircles the walls of Ptah.

This privilege was not the prerogative of living officials. The deceased, too, wished to participate, in perpetuity. This is what we gather from certain offering formulae carved in tomb walls, statues, and stelae. A text inscribed on the doorjamb of Pay (017/USC), for example, expresses the wish to "make the circuit

³² For example, in the Theban tomb of Neferhotep (TT 50), god's father of Amun: Hari (1985), pl. 35.

³³ Petrie (1909), pl. 19, right.

around the walls" as he dwells in "the sacred land (i.e. the necropolis) together with those who are in the following of the Lord of Perpetuity, Osiris, the Ruler of the Silent Land/Realm of the Dead (hks igr.t)".³⁴

The stela from one of the owners of a tomb in the Unas South Cemetery, Ptahmose (167/USC), an overseer of the royal household in the late 18th Dynasty (*temp*. Tutankhamun–Horemheb), presents a rare source for the spatial arrangements of the Sokar festival as celebrated on day 26 at Memphis. The stela text will be used as a point of departure to further discuss the Memphite cultural landscape in the New Kingdom.

6.3 From Object to Landscape: The Sokar Festival and the Stela of Ptahmose (MMA 67.3)

The tomb stela of the senior palace official named Ptahmose (167/USC) is now held in the collection of the Metropolitan Museum of Art (MMA), New York, (inv. no. 67.3; Fig. 87). The lengthy hieroglyphic text carved in sunk relief offers a rare and (comparatively) detailed insight into how the sacred landscape at Memphis was conceptualised and used during the annual Sokar festival. The stela will be used as a point of departure for discussing various aspects of the Memphite cultural geography, even though the tomb of Ptahmose is today lost.

6.3.1 A Few Notes on the Modern History of the Stela

The most recent episodes in the stela's biography are rather eventful. The stela was first published in 1905 by Ahmad Kamal (1849–1923).³⁵ His brief communication included a copy of the hieroglyphic text, which he copied from a photograph given to him by a certain M. Fournier, a French mechanic in the Egyptian navy, who had the stela in his possession. Kamal was told that the stela was found at Thebes before 1873, and that the present whereabouts were unknown. A few years later, in 1912, the stela resurfaced in North America, in a private collection in the region of New England.³⁶ It was taken from Egypt to the US by the Lieutenant-Commander Henry Honychurch Gorringe (1879–1881),³⁷ in Egyptology best-known as the naval officer who was granted a contract to remove the obelisk of Thutmosis 111 from Alexandria (originally from Heliopolis),³⁸ and

³⁴ Florence, Museo Egizio inv. no. 1605 = 2600: Raven (2005), 31 [27], pls 36, 38.

³⁵ Kamal (1905).

³⁶ Mercer (1914), 176–178.

³⁷ Bierbrier (2019), 186.

³⁸ The obelisk was given to the US by the Khedive Ismail (1830–1895), ruler of Egypt 1863– 1879.

-* 1. -

FIGURE 87 Stela of Ptahmose, Metropolitan Museum of Art 67.3 PHOTO-GRAPH © THE METROPOLI-TAN MUSEUM OF ART, HAR-RIS BRIS-BANE FUND, 1967. PUBLIC DOMAIN ship it to New York, where it was erected in Central Park in 1881 opposite the Metropolitan Museum of Art.³⁹ The obelisk is now popularly known as 'Cleopatra's Needle'. Gorringe spent two years in Egypt (1879–1881), and during that time he amassed a respectable collection of antiquities, which he also shipped to New York. He kept his private collection inaccessible at his residential home where, as time passed, the presence of Egyptian objects gradually disappeared from public memory. Gorringe bequeathed the collection to his daughter, and it subsequently changed hands more than once until the MMA purchased Ptahmose's stela from the heirs of Gorringe's daughter in 1967.⁴⁰

It is not known exactly how Gorringe came into possession of the stela, and neither is there any information about how Fournier acquired it before him. The Theban provenance mentioned to Kamal can be ruled out, however. 'Ptahmose of Memphis' (*Pth-ms(.w) n.y Mn-nfr*), as the stela owner is sometimes named, was a Memphite citizen,⁴¹ and the scattered tomb elements and texts carved on them all point unambiguously to a funerary monument in the Memphite necropolis at Saqqara, more specifically in the Unas South Cemetery.⁴² Interestingly, Judge Elbert E. Farman (1831–1911), the US consul general in Egypt who secured with Khedive Ismail the Alexandria obelisk of Thutmosis III in 1877, also possessed Egyptian antiquities, including a stela fragment of Pay (017/USC), overseer of the royal household.⁴³ Pay was a predecessor in the office also held by Ptahmose. Pay's stela derived from Saggara with certainty, because his tomb was excavated in the Unas South Cemetery in 1994.⁴⁴ Given the observed clustering of tombs according to the titles held by their owners, it is likely that the monuments of Pay and Ptahmose stood in close proximity. It is not unthinkable that the stelae of Pay and Ptahmose came from the same source on the antiquities market.

³⁹ Gorringe (1885).

⁴⁰ Fischer (1967), 62, fig. on p. 63.

For the designation n(y) *Mn-nfr* as a signifier of geographical origin, see Auenmüller (2013), 365. Ptahmose's father was named Iuny, 'the Heliopolite', likewise a local, Memphite name. Iuny was a *s*₃*b* ('official') and scribe of the army of the Lord of the Two Lands.

⁴² See catalogue entries for 167/USC. For a lengthier discussion of the tomb's location, see Staring (2014–2015), 58 n. 53. Note that the fragment held in the Vatican, Museo Gregoriano Egizio 251, informs us that Ptahmose renewed the tomb of his mother, Ruy, 'for the future' (*sm3wy ml*h*.t n(.t) mw.t=f (n) m-ht rnp.wt*), perhaps hinting at a family sepulchre.

⁴³ Stela fragment (left-hand part of the lunette) New York, MMA 04.2.527, donated to the MMA by Darius Ogden Mills in 1904. See Raven (2005), 42–45 [70], pls 72–73. Additional fragments of the stela were found during excavation of the tomb.

⁴⁴ Precisely where the stela was positioned within the tomb's superstructure cannot be established with certainty.

6.3.2 Iconography and Texts

The rectangular stela of Ptahmose is carved from limestone and measures 142.2 cm in height. It sits on a low base and is framed by a torus moulding and cavetto cornice. The stela's protruding lintel and jambs framing a central recessed panel bear decoration and text. The scene in the upper part depicts the tomb owner standing with his hands raised in adoration before Osiris, 'great god, ruler of eternity', enthroned before an offering table. Ptahmose wears a layered wig, elaborate and near ankle-length garment, the two-row *shebyu* collar,⁴⁵ also known as the Gold of Honour,⁴⁶ and sandals.

The contents of the offering formulae inscribed on the lintel and raised jambs are not uncommon, yet give a good indication of what tomb owners wished for after death.

Left-hand side text:

htp di nsw Pth-Skr-Wsir hr(.y)-ib šty.t di=f ^ck pr(i) m r-st3.w htp m 3bdw ir(i).t hpr.w nb mr(i)=k wnm t hnp mw t3w drp.tw hr hw.t=i r^c nb n Wsir sš nsw im.y-r ip.t-nsw pr-hnr.w Pth-ms(i.w) m3^c-hrw ir(i).n s3b sš mš^c iwn.y m3^c-hrw An offering which the king gives to Ptah-Sokar-Osiris who is in the Shetyt, that he may cause to enter and leave in Rosetau and to rest in Abydos, to change into anything you wish, to eat bread and take in water and air, and being offered to in my (tomb) chapel every day, for the Osiris, the Royal Scribe and Overseer of the Royal Household, Ptahmose, true of voice, created by the *s3b* ('official') and Scribe of the Army Iuny, true of voice.

Right-hand side text:

htp di nsw Wsir hk3 d.t di=f pr(i) b3(=i) m hr.t-ntr m3(=i) itn tp-dw3.yt m hr.t-hrw n.t r^c nb ssp(=i) snw pr(i.w) m-b3h-hr wdh.w n(y) nb m3^c.t ssn.t t^cw m ^cntyw sntr m ib n(y) h.t-ntr n Wsir sš nsw im.y-r An offering which the king gives to Osiris, ruler of eternity, that he may cause my *ba* to leave the necropolis, that I see the sun disk at dawn every day, that I receive offerings that are presented before the offering table of

⁴⁵ Usually worn over a plain *wesekh* collar, which is here absent in relief, but which might have originally been indicated in paint.

⁴⁶ Binder (2008).

| ip.t-nsw pr-hnr.w Pth-ms(i.w) n(y) | |
|------------------------------------|--|
| Mn-nfr | |

the Lord of Truth (i.e. Ptah), to breath air out of myrrh and incense from the god's offerings, for the Osiris, the Royal Scribe and Overseer of the Royal Household, Ptahmose of Memphis.

The main text covers the lower two thirds of the stela's recessed panel and is divided over 17 lines:

| 1 | ḥtp dỉ nsw Ptḥ-Skr-Wsỉr ḥr(.y)- ỉb štȝ.yt bȝ ʿnḥ nb r-sṯȝ.w ḥʿʿ sšm(.w)=k | An offering that the king gives to Ptah- Sokar-Osiris, who is in (the) Shetyt (shrine), the living ram, Lord of Rose- |
|---|---|--|
| 2 | m Ḥw.t-kȝ-Ptḥ Inb-ḥḏ.t nb.t ḏfȝ.w ḥᲚ.tw m ḥnw šps(.y) | tau. When your cult image appears in Hut-ka-Ptah (and) Ineb-Hedet, ⁴⁷ lady of provision, ⁴⁸ there is jubilation in the noble Henu bark. |
| 3 | nn nṯr ʿķ ḥr ỉm.y=k ḥpr.w=k ṯnỉ(.w) m ḥr ȝḥ.w psḏ.t ḥr ʿpr.w | No god has access to your inner (place?). Your appearance is distinc- tive in the face of the blessed souls (of the deceased), (and) the Ennead is |
| 4 | sḥr.w=k kȝ(ỉ) ʿb.wy nb ȝtf.w sḥm- ỉb ḥʿ(ỉ) m sḥm.ty wr bȝ.w=f | preparing your plans (saying): "High of horns, lord of the Atef(-crown). One power- ful of heart who appears in the double crown, whose power is great |

⁴⁷ The juxtaposition of the two toponyms can be understood as conjunction or coordination (Hutkaptah and Inebuhedj), or as possession as expressed by a direct genitive (Hutkaptah of Inebuhedj, in which case the latter is a reference to the nome or town, and the first a reference to the temple).

The designation Lady of Provision is here used in apposition of Inebhedet. Interestingly the toponym usually takes a male form, as either Inebhedj or Inebuhedj, 'White Wall(s)'. In the Middle Kingdom, the so-called votive zone at Abydos was also known as the w'r.t nb.t df;.w, 'district of Nebet-Djefau'. See, e.g., stela Cairo, Egyptian Museum GG 20153: Simpson (1974), 11. The stela owner narrates how he made his offering chapel at the staircase of the great god (i.e. Osiris) hr w'r.t nb.t htp.t hr w'r.t nb.t df;.w, 'in the district of Nebet-Djefau'. Pouls Wegner (2020), 80, observes that these place names invoke anthropomorphised female entities associated with the provision of food offerings (namely Hetepet and Djefau). She argues that "the identification of the site with these goddesses was integrally related to the function of the m'h'.t chapels as places where the dedicator would continue to receive the offerings that sustained him or her after death".

- 5 m-ḥr.w t3.wy hmhm.t=f p<u>h</u>r.w m m3nw smn R^c r m3(w) nfr.w=k m ḥb=k n(y) sšm
- 6 dw3.t wn.w=k hr nty m igr.t imn.tyw hr (<u>d</u>d) il.wy il.wy sh<u>d</u>=k p.t
- 7 idb.wy m hnw.w=k stwt=k hr <u>t</u>s(i) ib.w hbs(.w)w kf3.y
- 8 =sn h^c .w=sn hnm=sn \underline{t} 3w=k n(y) "nh sdm.w hrw=k phr(.w) m
- 9 in.t wr.t n.w Hw.t-k3-Pth iw=tw hr st3=k m hb=k ntr nb hr rdi.t n=k
- 10 $i_{\mathcal{W}} \circ wy = sn m h t t/htt n h r = k$ $i_{\mathcal{W}} \langle = sn \rangle h^{\circ} \{ \circ \} w i_{\mathcal{U}} (w) = sn$
- 11 ndm(.w) m3=sn h3w.ty=k n Wsir sš nsw im.y-r ip.t-nsw Pthms(i.w) m3^c-hrw n(y) Mn-nfr
- 12 <u>d</u>d=f ink m3^c(.w) m šms.w=k hrw pn n(y) s<u>t</u>3.t=k iw=i gr h3.t=k mi hs.yw=k
- 13 dỉ.w.n šb.t sšd dỉ=k htp=ỉ ⟨m⟩ s.t n.t nhh hr imn.tt n⟨.t⟩ nỉw.t=ỉ Hw.t-kȝ-Pth
- 14 pḥ.y=ỉ ỉt=ỉ ỉt.w=ỉ šm.w m ḥtp ỉw ḥ^c.w(=ỉ) ḏd.wy m

in the sight of the Two Lands, one whose clamour circulates (echoes) in Manu." Re stops in the sight of your beauty in your festival of leading the Duat (Netherworld) (-procession). You will open the sight of those who are in the Silent Land (i.e. necropolis), and the Westerners (incl. the deceased) will (say): "Welcome! Welcome!" When you brighten the sky, the Two Banks praise you. When your rays lift up the hearts of those who are covered, uncovered are their limbs so that they may breathe your breath of life. When one hears your voice going around in the Great Wadi ('desert feature', necropolis?) of Hut-ka-Ptah (Memphis) (and) one is pulling you in your festival, every god is giving to you praise, both their hands in adoration of your face, (while/and) they are rejoiced, their hearts are happy when they see your face; for the Osiris, Royal Scribe and Overseer of the Royal Household, Ptahmose, true of voice, of Memphis, he says: "I am a true one in your following (on) this day of pulling you, because I am in front of you (i.e. 'your processional image') like your praised ones (the ones whom you praise), to whom food offerings and (ritual) fillet are given. May you cause that I occupy/rest in a place of eternity (i.e. tomb) on the west of my city, Hut-ka-Ptah, (and) that I reach my father and fore-

(and) that I reach my father and forefathers who have gone in peace, my limbs enduring in

- 15 hs.wt nsw.t di=f n=i isw nfr ph=i imsh nn dw.t nb.t (i)r(.y) h.w=i šms.w=f
- 16 nb m-s; wỉ hr st; wỉ r ỉmn.tt w;d.wy hs.y ỉr(ỉ).tw n=f nn
- 17 htp di nsw m h.t nb.t nfr.t w b.t tsw ndm n(y) mh.yt n k; n(y) hs.y pr(i)(.w) m h.t hs(.w) sš nsw im.y-r ip.t nsw Pth-ms(.w) m3^c-hrw

royal favour, that he gives to me a good old age, that I reach the state of veneration, without any evil in my limbs; al his followers behind me while pulling me to the west. How fortunate is the praised one for whom these things are done." An offer that the king gives of all good and pure things and the sweet breeze of the north wind to the *ka* of the praised one who came forth praised

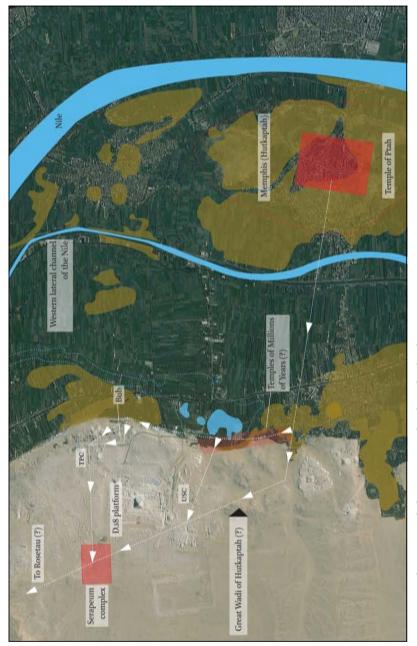
from the womb, the Royal Scribe, Overseer of the Royal Household, Ptahmose, true of voice.

6.3.3 Attempting to Contextualise the Sokar-Festival Proceedings in the Landscape

The stela text starts with an offering formula addressing Ptah-Sokar-Osiris, followed by references to the start of the Sokar festival at Memphis. From line 6 onwards the text makes reference to the god's cult image visiting the necropolis, variously described as Manu and the Great Wadi of Hutkaptah. The text concludes with Ptahmose expressing the wish to continue to participate in the festival forever, which requires the living to pull him (his image) to the west, much the same way he pulled the god's image during his lifetime. The course of event described in the stela text in combination with the places mentioned and the most likely location of the tomb of Ptahmose are graphically illustrated in figure 88. The festival celebrated for the god Sokar starts in the city, Memphis, where the cult image makes the circumambulation of the walls of the temple of Ptah (Hutkaptah). The cult image then makes a journey through the wider Memphite landscape, the precise itinerary of which escapes us presently. In my reconstruction, the cult image leaves the temple of Ptah⁴⁹ in procession in a straight line,⁵⁰ which may or may not have been possible at the

⁴⁹ The location of the temple of Ptah is based on the temple's West Gate, built in the early 19th Dynasty, reigns of Seti I and Ramesses II, likely under the supervision of another man named Ptahmose (027/USC): see Staring (2015a), with further references to the archaeological evidence for the West Gate, excavated by the Survey of Memphis expedition. See also Staring (2019), with fig. 13.2.

⁵⁰ Procession routes in e.g., Thebes (e.g., Rummel 2018; Ulmann 2007), Abydos (e.g., Cahail 2022; Pouls-Wegner 2020), and Deir el-Bersha (Willems 2020), for which we are well informed through written sources and archaeological remains, indeed show a predilection for crossing the landscape in straight lines.





time, for example due to the presence of the largely dried-up western channel of the Nile, and/or the presence of (seasonal) lakes close to the desert escarpment. The procession party departs the temple of Ptah for the city of the dead on the west of Memphis, where the god's voice (or rather the voices of those attending the god's procession) circulates (echoes) in Manu.

Since the 18th Dynasty, Manu was regarded as the place where the sun set, the Western Mountain.⁵¹ References to Manu are found in multiple religious compositions, for example in BD 15B,⁵² essentially a collection of sun hymns. Fittingly, it is also mentioned in sun hymns carved in pyramidions, the capstones of tomb-pyramids,⁵³ such as that from the late 18th Dynasty tomb of Amenemone (213/TPC), the overseer of craftsmen:

O Re, you have arisen renewed, $\langle \text{until} \rangle$ you go to rest [in life] in your field, which is in Manu, the gods of the Netherworld praising you, the *ba*-souls of the Westerners kissing the earth for you, they saying at the approach of your majesty: "Welcome, welcome!", you having gone forth that you may rest in Manu! You have appointed me as an honoured one before Osiris.⁵⁴

Related to Manu was the toponym Per-Manu (*pr-M3nw*), a reference to the Memphite necropolis.⁵⁵ Khaemwaset, the fourth son of Ramesses II and High priest of Ptah at Memphis, held the title of Iunmutef (priest) of Per-Manu (*iwn-mw.t=f n.y pr-M3nw*) inscribed on a statue base excavated from the ruins of the monastery of Apa Jeremias at Saqqara.⁵⁶

Precisely opposite the entrance pylon to the temple of Ptah, which processions such as that of the Sokar festival left in a straight line, lay the prominent Wadi Meryre—perhaps the Great Wadi (*in.t wr.t*),⁵⁷ mentioned in Ptahmose's

- 53 Rammant-Peeters (1983), 143–144.
- 54 Ockinga (2004), 101.
- 55 Gomaà (1973), 24–25.

⁵¹ The counterpart of Bakhu, the Eastern Mountain. It was also the place where the moon set, see pyramid panel Berlin ÄM 1632 from the tomb of Ptahmose (027/USC): Staring (2016b), 355–361.

⁵² Lapp (2015), 2, 18–19; Assmann (1969), 139. See also examples cited in Ockinga (2004), 102 [c].

⁵⁶ Egyptian Museum Cairo JE 40016 = TN 17.11.24.2: Quibell (1909), 4–5. See also Maystre (1992), 315–316, no. 117. Gomaà (1973) 24–25, 81, cat. 36.

⁵⁷ Note that Hathor was also associated with the necropolis valley, as can be gleaned from her epithets Lady of the Valley, She who resides in the West, Lady of the Two Lands in the Sacred Land (*nb.t in.t hr.yt-ib imn.tyt nb.t t.wy m t. dsr*), inscribed on a limestone socle Cairo, Egyptian Museum JE 14126 of Amenemone/Iny (late 18th/ early 19th Dynasty, probably Saqqara), dedicated to Hathor: Berlandini (1981), 10 [1], pl. 5. At Memphis, Hathor was



FIGURE 89 Approaching the Unas South Cemetery through the Wadi Gamal from the south, facing north PHOTOGRAPH BY THE AUTHOR, 2019

stela text. The (remains of) the pyramid of Pepi I stood high on the southern 'bank' of the *wadi*, serving as a landmark in the landscape. The very gentle slope of the *wadi* lent the procession easy access to the southern edge of the Unas South Cemetery (Fig. 89–91).

The southern wadi 'entrance' to the New Kingdom necropolis may not only have had practical advantages. It may also have had religious connotations, possibly linked to the locality named Naref, which, according to a gloss of BD 17 was considered as the 'southern gate' of the necropolis of Memphis:⁵⁸

also known as Lady of the Sycamore, Mistress of the Western necropolis (*nb.t nh.t lnw.t sml.t lnn.tyt*): Zivie (2000), fig. 5 (rock-cut tomb of Meryre/Sennefer, 356/Bub, late 18th Dynasty, *temp*. Amenhotep III).

⁵⁸ E.g., Naville (1886), 17: 24. Also Urk. v, 26, 8–14. For a comprehensive study of Naref, see now Díaz Iglesias-Llanos (2017). Note that Naref cannot be tied to any single, fixed place in the historical geography; instead, as Díaz Iglesias-Llanos (2017), 570, argues, it should be regarded as a toponym of the mythological and cultic topography, it being meaningful at a cultic level as a stage for the enactment of rites. Naref was used as a toponym in the Underworld, and it was associated with necropolises throughout Egypt, not just at Memphis.



FIGURE 90 The Wadi Gamal seen from the southernmost part of the Unas South Cemetery, facing south PHOTOGRAPH BY THE AUTHOR, 2019



FIGURE 91 The mouth of the Wadi Gamal marked by palm groves, facing east PHOTOGRAPH BY THE AUTHOR, 2019

I set out on the road that I have come to know towards the Lake/Island (\check{s} var. $\dot{c}w$) of the Righteous;

What does it mean?

As regards Rosetau, it is the southern gate at Naref, it is the northern gate at the mound of Osiris.

A reference to Naref occurs, for example, in the tomb of Horemheb (046/USC), a contemporary of Ptahmose. The text in question, a hymn to Osiris, carved on the *south* wall of the doorway to the inner courtyard, states that the god is seated upon his throne in Naref. Jacobus van Dijk observes that whoever recited the hymn (Horemheb or anyone else) was actually facing Osiris himself,⁵⁹ thus forging a relationship between the contents of the hymn inscribed on the tomb wall, and the wider landscape in which the tomb was embedded.

The Lake of the Righteous may similarly have been linked to a feature in the Memphite landscape. It is mentioned on a relief-decorated block deriving from the tomb of a high priest of Ptah (Berlin ÄM 12410; Fig. 92), which probably dates to the early Ramesside period.⁶⁰ The block was found in a secondary context, reused as building material in a farmer's house in the village of Saqqara,⁶¹ located at the mouth of the Wadi Merire, in this study tentatively identified as the Great Wadi of Hutkaptah. The name of the main figure depicted on the block, supposedly the tomb owner, is not preserved. Two of his sons, Pahemneter and Ptahemwia, both *wab* priests of Ptah, feature as offering bearers. The six framed columns of text carved behind the main figure are of particular interest, reading:

(1) receive me in the Island of (2) the Righteous (*iw n.y ms^c.tyw*), the necropolis (*hr.t*)⁶² of Ankhtawy (3) I have come in peace (4) upon the sand (where) I have been equipped (5) with the collar. (6) I have approached

⁵⁹ Van Dijk in Martin (2016), p. 59. Naref is mentioned in line 6 of the incompletely preserved text.

⁶⁰ Limestone, 58×94×12 cm. The name of the tomb owner is not preserved on the block. It was acquired in 1894 for the Berlin Egyptian Museum by Karl Reinhardt (1856–1903), dragoman/translator of the Imperial German Consulate General in Cairo. The block was apparently found as part of a group, together with ÄM 12411 and ÄM 12412: Erman (1895). ÄM 12411 is better known as the 'Berlin Trauerrelief', from the tomb of the High Priest of Ptah, Ptahemhat Ty [408].

⁶¹ Erman (1895), 18: "in den letzten Jahren scheint irgend ein abgebrochenes Fellachenhaus in Sakkarah eine ganze Ernte von Reliefs und Inschriften ergeben zu haben".

⁶² Wb. 111, 143.13–19: "Felsgrab, Nekropole".



FIGURE 92 Relief-decorated block of a Ramesside high priest of Ptah, Berlin Äm 12410 PHOTOGRAPH © STAATLICHE MUSEEN ZU BERLIN—ÄGYPTISCHES MUSEUM UND PAPYRUSSAMMLUNG, INV. NO. ÄM 12410, PHOTO: SANDRA STEIß

the Land of the Justified (*t*; *n.y m*; *c-hrw*, i.e. necropolis), (while) I am a true beneficial one (*3h m*; *c*), (...) I live of the food-offerings of Ptah, I ...

The Land of the Justified⁶³ as a designation for the Memphite necropolis at Saqqara is also found in the 'Berlin Trauerrelief' ($\ddot{A}M$ 12411), two joining relief-decorated blocks from the now-lost tomb of the High Priest of Ptah at Memphis, Ptahemhat Ty [408], which was found together with block $\ddot{A}M$ 12410. The funeral procession of the first high priest of Ptah after the Amarna period is accompanied by the following words:⁶⁴

To the West, to the West, the Land of the Justified, High [Priest of Ptah,] Lord of Truth (i.e. Ptah), you are indeed our father ///

In tomb iconography, the funeral procession from Memphis to the necropolis in the west is sometimes also accompanied by a scene depicting a journey by boat. Coincidentally, the third relief-decorated block found reused in the farmer's

⁶³ Note that the relief block Florence, Museo Egizio 1606 (2601) from the contemporary tomb of Pay (017/USC), quoted in section 6.1, uses the variant Land of the Righteous (*t*; *n.y m*; *t.yw*).

 $^{64 \}qquad \text{Limestone, } 51.5 \times 131 \times 10.5 \text{ cm. For a copy of the text, see Roeder (1924), } 179-180.$




FIGURE 93 Relief-decorated block of an anonymous high-ranking Memphite official, dated to the late 18th Dynasty, Berlin Äm 12412 SCAN OF A PHOTOGRAPH HELD IN THE GEOFFREY THORNDIKE MARTIN MEMPHITE NEW KINGDOM ARCHIVE

house from Saqqara offers an example (Fig. 93).⁶⁵ The name of the deceased is not preserved on the block, so we do not know what late 18th Dynasty tomb it derives from. The block is divided in three registers. The lower register depicts the scene of the funeral procession moving west. The single line of text above the scene reads as follows:

May they take him to the beautiful West, to his house of eternity (pr=fn.y nhh), that he be united with his father and (his) mother; the lords of the necropolis (nb.w hr.t-ntr) (will) say to him: "welcome, welcome in peace!"

The scene in the middle register depicts the funerary booths that probably lined (part of) the route to or in the necropolis. In the upper register, we observe two boats navigating a stretch of water, perhaps a lake. The palm trees included in the scene may perhaps be suggestive of a location close to the eastern escarp-

⁶⁵ Berlin ÄM 12412. Limestone, 69×103×12 cm.




FIGURE 94 Relief-decorated blocks from the tomb of Ipuia (121/TPC) AFTER QUIBELL, J.E., HAYTER, A.G.K. (1927), *EXCAVATIONS AT SAQQARA: TETI PYRAMID, NORTH SIDE*, CAIRO: IFAO, PL. 10, REPRODUCED WITH KIND PERMISSION

ment of the North Saqqara plateau. The large boat may have transported a statue of the tomb owner, as is visible on parallels such as a scene included in the contemporary tomb of Ipuia (212/TPC), overseer of craftsmen (*im.y-r hmw.w*) (Fig. 94). This scene depicts the stretch of water from a different perspective, indicating we are dealing with an (artificial?) lake, which had an island in the centre, and was used to perform various rituals related to the funeral (the so-called *'Inselheiligtum im Gartenteich'*).⁶⁶ Actual seasonal lakes existed at various locations along the eastern escarpment near the Unas South Cemetery, in an area today characterised by palm groves (see Section 3.1). It is therefore not too far-fetched to suggest that the stretches of water known from tomb iconography are in fact the seasonal lakes that existed near the Memphite necropolis. We may even surmise that these were locally equated with the Lake/Island of the Righteous known from religious compositions.

⁶⁶ For a study of the iconographic theme, see: Gessler-Löhr (1991); Arnst (1989).

6.4 The Cemetery *En Route* to the Serapeum

In the previous section, the landscape setting of New Kingdom cemeteries was discussed in relation to texts centred on the Sokar festival and funerals. A third reason for crossing the cemetery would have been to visit the Serapeum. Three texts carved on monuments from the North Saqqara plateau suggest that the Unas South Cemetery lay *en route* to the Serapeum.⁶⁷

The first text is inscribed on the two-sided, red granite stela erected by (Pa-)Rahotep (020/USC), vizier and high priest of Ptah in the late reign of Ramesses II, which stood in his 'temple of eternity' (see Section 4.12.6).⁶⁸ One side of the stela shows the vizier, clad in the distinctive garment of his office, standing in adoration before Ptah and Anubis. The other side shows him standing in adoration before Osiris and the living Apis.⁶⁹ The latter is depicted as a man with the head of a bull. Below the scene of (Pa-)Rahotep in adoration before Ptah and Anubis is a text carved in twelve framed lines of hieroglyphs. The first nine lines enumerate a selection of the many titles held by the vizier, including that of festival-conductor of He-who-is-south-of-his-wall (sšm.w.hb n(y) rs.y inb=f).⁷⁰ This title points to his involvement in the annual festivals celebrated for the god Ptah(-Sokar), which may have included the Sokar festival. After the list of titles follows the speech of the stela owner:

⁽⁹⁾ Rahotep, he says: "O all lector priests, mourners (*ts.w*) of the living Apis ⁽¹⁰⁾ herald of Ptah, may you turn your faces, every (time) you come ⁽¹¹⁾ (to) the temple of Apis (*r-pr n*(*y*) Hp) (and) to the temple of eternity of the overseer of the town and vizier Rahotep, to perform censing and libation (and) to say: 'For your *ka* ⁽¹²⁾ (and) for your name, vizier Rahotep'. You will say (so), daily."

⁶⁷ It may not be insignificant that Medieval writers situated the *Țariq Al-'Ijl*, 'road of the bull', nearby Deir Abu Hermes, the monastery of Apa Jeremias and thus also nearby the Unas South Cemetery. See section 6.1, p. 252–253.

⁶⁸ Stela Cairo, Egyptian Museum JE 48845 = TN 14.4.24.4, measuring 157×83×34 cm. See Moursi (1981).

⁶⁹ Note that the four-sided stela of Samut (052/USC), which stood near the monument of (Pa-)Rahotep, also bears a scene (on its western side) of the Apis bull being adored. See Raven (forthcoming), chapter 3.

⁷⁰ The three other known bearers of this title, buried at Saqqara, were all chief stewards of Memphis: (1) Amenhotep Huy (141/USC), 18th Dynasty, *temp*. Amenhotep III; (2) Netjerwymes/Parakhnawa (359/Bub), 19th Dynasty, *temp*. Ramesses II, 2nd/3rd decade; (3) Hekaneheh, 19th Dynasty (or later), statue Cairo, Egyptian Museum CG 1014.




FIGURE 95 Hypothetical (processional) routes crossing the North Saqqara plateau The UCL INSTITUTE OF ARCHAEOLOGY, AERIAL PHOTOGRAPHIC ARCHIVE FOR ARCHAE-OLOGY IN THE MIDDLE EAST (PHOTO AP 1333), TAKEN BY THE ROYAL AIR FORCE, 1927, ADAPTED BY THE AUTHOR

The so-called Appeal to the Living specifically targets priests involved in the daily ritual proceedings conducted in the temple of the Apis. They came from Memphis, ascended the desert plateau, and on their way to the Serapeum crossed the existing New Kingdom cemetery (Fig. 95). By the time (Pa-)Rahotep arrived at the scene, the Unas South Cemetery was already rather crowded with funerary monuments, and perhaps already difficult to navigate (see Section 4.12). The choice of location for his 'temple of eternity', far south from the 'centre of gravity' in the northern section of the Unas South Cemetery, might be due to his wish to be close to the entry/ies to the cemetery and the existing paths and tracks leading northwest towards the Serapeum, rather than being close to the tombs built for his peers. The route taken by the priests towards the site of the Serapeum ran past the southern side of the pyramid of Unas. It may not be entirely coincidental that Khaemwaset, (Pa-)Rahotep's predecessor in the



FIGURE 96 View of the pyramid of Unas from near the south-western corner of the tomb of Horemheb (046/USC), facing north PHOTOGRAPH BY THE AUTHOR, 2019

office of high priest of Ptah, placed the monumental restoration text (boasting that he embellished the king's monument which he found in ruins) on the south side of the pyramid of Unas.⁷¹ As such, the text was prominently on display to people on their way to the Serapeum, and to the high-status officials buried in the adjoining Unas South Cemetery (Fig. 96). The route to the Serapeum continued west of the pyramid complex of Netjerikhet Djoser through the so-called 'deep sandy wadi'.⁷² The latter may not be an entirely natural feature, and may have been in use as early as the Early Dynastic period, when the royal monuments built on the North Saqqara plateau were accessed from the north, through the Wadi of Abusir (see below, section 6.6).⁷³ The large, mud-

⁷¹ The restoration texts of Khaemwaset were embedded in the sides of various pyramids in the Memphite region. The same monuments, including the complex of Unas, were actually being used as stone quarries. Various New Kingdom tombs built in the Unas South Cemetery were found to be built with material reused from Old Kingdom structures, including the pyramid temple of Unas: Staring (in press, a). For the restoration texts, see e.g., Hagen (2013), 203–205, with references to earlier literature. For the Ramesside quarrying activities, see also Navrátolová (2016). Snape (2011), 465, argues that the prince's "manipulation" of the monumental landscape in the early Ramesside period was motivated by contemporary views of the past, and especially those views stressing the projection of aspects of kingship.

⁷² For this *wadi*, see Reader (2017), 7, fig. 4.

Kuraszkiewicz (2018), 21, figs 1, 13; (2005), 6–7. Note that north and south of the Serapeum stood a number of Late Period temple platforms: Mathieson/Dittmer (2007), 87, fig. 10–12. These may have had New Kingdom forerunners.

brick platform built on the west side of the Step Pyramid complex, built in the space between the enclosure wall and the so-called 'dry moat', may perhaps hold a connection to the 'deep sandy wadi' route. The platform, dated on ceramic evidence to the late 18th Dynasty, measures at least 40 m north-south. From this place, one would have had an excellent view on the *wadi* route, with the Serapeum and the hill-top monuments further to the north (Section 3.8.1) in full view.

The second text alluding to the living crossing the New Kingdom cemetery on their way to the Serapeum is inscribed on the red granite statue base of Khaemwaset (192/USC), high priest of Ptah and son of Ramesses II.⁷⁴ This monument may have stood at the other end of the New Kingdom 'Serapeum Way', close to the actual site of the Apis burials. The rectangular base has, on its upper surface, an oblong depression which accommodated the now-lost statue. Its find spot has not been recorded; however, on account of the text's contents it very likely derived from the temple associated with the burial site of the Apis bulls.⁷⁵ The text carved along the right-hand side of the base contains an Appeal to the Living:⁷⁶

The Iunmutef, *sem* priest, and king's son Khaemwaset, says: "All (people) who will come to the temple of the living Apis (hw.t-ntr Hp 'nh), may they see this temple that I have made for this god (and) may they see all that which I have made that is carved/inscribed on its wall (and) may they adore the processional statue (hn.ty) of the *sem* priest and king's son Khaemwaset, ..."

Another statue base of Khaemwaset, made of calcite, was found reused in the ruins of the monastery of Apa Jeremias. Its find spot may suggest that Khaemwaset erected another statue in the Unas South Cemetery, perhaps as part of a larger structure.⁷⁷ An inscription in three lines includes another two

⁷⁴ The present whereabouts of the statue base and its dimensions are unknown: Gomàa (1973), 81, cat. 39, fig. 14a, pl. 3.

⁷⁵ Gomàa (1973), 44–45.

⁷⁶ The text along the left-hand side includes Khaemwaset saying "I am a noble (dead) foremost of the city (of the dead)" (*H*^r(*i*)-*m*-*w*₂s.*t* <u>d</u>*d*=*f* <u>ink</u> s^c<u>h</u> <u>int</u>.*y* <u>n</u><u>i</u>*w*.*t*).

Quibell (1912), 45–46; (1909), 2. The base had been used as one of four foundation stones of the main church, laid at its south-west corner. More inscribed stone elements of Khaemwaset were found reused in the monastery, including what Quibell (1909), 4–5, describes as a "dark basalt" block with inscription (now: Cairo, Egyptian Museum JE 40016). The fragment measures 110×54×37 cm. Quibell identified it as yet another statue

Addresses to the Living. The second addresses "all you god's servants and lector priests who will later be in the temple of the living Apis (*ḥw.t-nṯr n.y Ḥp 'nḫ*) in every month", which is reminiscent of the text carved on the stela of (Pa-)Rahotep. His chapel probably stood nearby that of Khaemwaset, whom he succeeded as High priest of Ptah.

6.5 Temples of Millions of Years and Their Relationship to the Necropolis

The Memphite landscape has changed markedly since the New Kingdom (Chapter 3). Today, the desert edge Unas South Cemetery has the appearance of a rather isolated place, far from the ruin fields of Memphis, the site with significant archaeological remains attesting to the presence of the living. The situation will have been rather different in the New Kingdom. In my view, a series of temples of Millions of Years stood at the western edge of the Nile floodplain, along a length of the eastern escarpment (Figs 97 and 88), much the same way as was the situation in contemporary Thebes and Abydos.⁷⁸ The main source underlying my proposed evaluation of the cultural landscape west of Memphis is the autobiographical text inscribed on the statue of Amenhotep Huy (141/USC), whom we have met before as a key official in the late 18th Dynasty reign of Amenhotep 111.⁷⁹ The statue depicts Huy as a seated scribe. It may have stood in the temple of Ptah at Memphis, where it was found (perhaps in a secondary context).⁸⁰ The titles-of-office inscribed on the statue identify Huy as, inter alia, chief steward in Memphis (*im.y-r pr wr m Mn-nfr*) and overseer of works in 'United-with-Ptah' (*im.y-r k3.t m hnm.t Pth*). Excerpts from the autobiographical text relevant to the Memphite cultural landscape are given below in translation:

base; Gomàa (1973), 81, cat. 36 ("black granite") on closer inspection, identifies it as the lid of a sarcophagus, and suggests it came from the tomb of Khaemwaset. As such, his tomb would be located in the cemetery where many other high priests of Ptah built their tombs and memorial chapels.

⁷⁸ See Staring (2019), 213–218; (2014–2015), 80–83.

⁷⁹ Murnane (1998), 213–214.

Statue Oxford, Ashmolean Museum inv. no. 1913.163, found by Petrie (1913), 33–36, pls 78 [bottom, right], 79–80; see also *Urk*. IV, 1793–1801. The fragment of another scribe's statue of Amenhotep Huy, probably from Memphis (Cairo JE 27862 = CG 1169), also contains a reference to the circumambulation of the walls performed as part of the annual Sokar festival: El-Sayed (1982).



FIGURE 97 Natural depression to the southeast of the Unas South Cemetery, facing east PHOTOGRAPH BY THE AUTHOR, 2019

[This statue was] given as a favour [from the king] (and placed) in the temple of Neb-Maat-Re "United-with-Ptah" (*hw.t Nb-mʒ^c.t-R^c-hnm.t-Pth*) which His Majesty, life, prosperity, health, made anew for his father [Ptah-Who-is-South-of-His-Wall in] [¬]the cultivated land[¬] [on] the West of Memphis (*Hw.t-kʒ-Pth*) on behalf of (...) Amenhotep (Huy).

The statue, a gift from the pharaoh, was originally set up in a temple named Neb-Maat-Re (*prenomen* of King Amenhotep III) "United-with-Ptah"—a temple constructed under the supervision of Huy:⁸¹

... he (i.e. the king) promoted me $^{(13)}$ to direct the construction works in his house of Millions of Years, which he made anew in his cultivated land West of Memphis $^{(14)}$ upon the bank/foreshore of Ankhtawy.

This temple is exclusively known from textual sources. There is no archaeological evidence of its former existence—and the same goes for all the temples of Millions of Years of kings of the New Kingdom at Memphis (see below). The

⁸¹ Built in the third decade of Amenhotep III's reign: Murnane (1998), 213.

description given by Huy provides us with a good indication for the temple's former location: it was built 'in the cultivated land of the West of Memphis, upon the banks of Ankhtawy' ($m b^ch n.y imn.tyt Hw.t-k_3-Pth hr idb n.y 'nh-t_3.wy$). This is a very specific reference to the edge of the Nile valley at the foot of the escarpment of the Saqqara plateau.⁸² The temple of Millions of Years of Amenhotep III stood there not alone. In papyrus Sallier IV, verso 2,1, titled 'A letter concerning the wonders of Memphis', mentions 'the kings of Upper and Lower Egypt who are in the West and who are in the West of Memphis' ($nsw.w-bi.tyw n.ty(w) im.y-wr.t n.ty(t) hr imn.t n(.yt) Hw.t-k_3-Pth$).⁸³ The kings who were 'in the west of Memphis' resided in their temples of Millions of Years.⁸⁴ Interestingly, the same text also includes a reference to 'Ptah-who-is-under-his-moringa-tree-of-Men-Maat-Re-united-with-Ptah',⁸⁵ a reference to the temple of Amenhotep III which, given the date of the papyrus in the reign of Ramesses II, was over a century old when the text was composed.

Temples of Millions of Years were built primarily for the royal cult and were founded by the ruling king, even though the central sanctuary was dedicated to the prime local deity, which at Memphis would have been Ptah.⁸⁶ By drawing a parallel to Amenhotep III's royal memorial temple at Thebes (Kom el-Hettân), the full name of the Memphite temple can be reconstructed to read 'temple of Millions of Years of "Neb-Maat-Re United-with-Ptah" in the house of Ptah' (*ḥw.t n.yt ḥh.w m rnp.wt Nb-mʒ`.t-Rc'-hnm.t-Pth m pr Pth*).⁸⁷ In my view, the location of the Memphite memorial temple of Amenhotep III mirrors the landscape setting as we know it from Thebes. There, the remains of various temples of Millions of Years are situated, to this day, on the edge of the cultivated land, the ancient *b'ḥ*-terrain,⁸⁸ and the non-royal desert necropolis serves as a back-

85 pSallier IV, verso 1,8.

⁸² The Field Museum, Chicago, holds a naos-shaped stela (acc. no. 257; cat. no. 31288) inscribed for a man named Thutmosis (late 18th Dynasty, *temp*. Amenhotep III), who held office as guardian of the b^ch (s²₃w.ty n.y p³₃ b^ch), temp. Amenhotep III.

⁸³ Gardiner (1937), 89, 15–16.

⁸⁴ According to Caminos (1954), 342, 'the West' refers to Thebes (cf. *Wb* I, 73, 10: *im.y-wr.t W*3s.t). However, since it is here mentioned as part of a list of deities at Memphis, it seems more likely that 'the West' in both cases refers to the Memphite necropolis. See also *Wb* I, 73,11.

⁸⁶ Ullmann (2002), 661–670. The central sanctuary of the royal memorial temples at Thebes was dedicated to Amun-Re. In the Ramesside temples, Amun was worshipped in a specific form identifying him with the king.

⁸⁷ The temple was administratively attached to the temple of Ptah at Memphis, see Haring (1997), 169, 390.

As already suggested by Gardiner (1913), 35, and followed by Kitchen (1991), 93 and fig. 1.
 Others, such as Snape (2011), 466 with n. 6; Angenot (2008), 10; Jeffreys/Smith (1988), 63-

drop to the scene. Ongoing geoarchaeological research at Thebes now shows that the temple of Amenhotep III was fronted by a minor branch of the Nile, and that the temple itself was relatively safe from the annual Nile flood.⁸⁹ Such may also have been the situation at Memphis, where a former western branch of the Nile has been detected (Section 3.1).

The Memphite temple of Amenhotep III did not stand in isolation. Text references point to the former existence of several royal memorial temples of predecessors and successors.

The presence of possibly the earliest New Kingdom temple of this type at Memphis is suggested by the texts inscribed on two stelae formerly situated in the limestone quarries of Maâsara (Tura), on the east bank of the Nile opposite Memphis.⁹⁰ The stelae are dated to year 22 of Ahmose and record the quarrying of white limestone for several temples of Millions of Years, including one at Memphis.

The existence of the temple of Millions of Years of the mid-18th Dynasty King Thutmosis III is known through one of the titles held by the General of the Lord of the Two Lands (*im.y-r mš^c wr n.y nb t;.wy*), Amenemone (005/USC). He officiated in the reigns of Tutankhamun to Horemheb, and his now-lost tomb was located in the Unas South Cemetery.⁹¹ He held office as great steward in the temple of Menkheperre (*prenomen* of Thutmosis III) (*im.y-r pr m t; hw.t Mnhpr-R^c*).⁹²

Evidence for the temple of Thutmosis III's successor, Amenhotep II, is found in the tomb stela of the late 18th Dynasty (*temp*. Tutankhamun) Royal Butler (*wb*; *nsw*), Ipu [373].⁹³ Ipu's father, Neferhat, who is also depicted on the stela, bears the title lector priest of Aa-kheperu-Re (*prenomen* of Amenhotep II) (*hr.y-hb n.y '3-hpr.w-R'*). Possible material evidence for the temple is provided by the mud bricks stamped with the name Aakheperure found in the Unas South Cemetery (Section 4.4.1).

^{64,} propose to situate the temple "United-with-Ptah" adjacent to the temple of Ptah at Memphis and hypothesise that it was demolished under Akhenaten. Later, Ramesses II would have built the West Gate of the temple of Ptah on the spot. Garnett (2011) also situates it close to the temple of Ptah, although she argues that the temple almost certainly remained intact during the Amarna period.

⁸⁹ Toonen et al. (2019).

⁹⁰ For the text, see Urk. IV, I, 24–25. For the quarries, see Harrell (2016).

⁹¹ Staring (2017), 603–608.

⁹² Pasquali (2011), 10–12 [A.19]. Members of its priesthood are known as late as the Saite Period. Haring (1997), 432, assigns Amenemone to the Theban memorial temple of Thutmosis III.

⁹³ Stela Leiden AP 9.

The temple of Millions of Years of Horemheb is referenced in the title of a man named Iniuia, who was probably a grandson of the late 18th Dynasty Chief steward of Memphis, Iniuia (009/USC).⁹⁴ The relief-fragment identifies the grandson as first prophet of the temple of Djeserkheperure Setepenre (*prenomen* of Horemheb) Son of Ptah who loves the inundated land (t_3 *hw.t Dsr-hpr(.w)-R^c-stp.n-R^c* s; *Pth mr.y-b^ch*). The reference to the *b^ch*-terrain likely points to the same place as where the temple of Amenhotep III was located. The tomb of Iniuia's grandfather, Iniuia, is located immediately south of the former private tomb of Horemheb, which in the Ramesside period acted *de facto* as another memorial temple of the deified king.

The Memphite Ramesseum, the temple of Millions of Years of Ramesses II, was probably built by the Mayor of Memphis, Ptahmose (027/USC).⁹⁵ The temple was named 'the temple of Ramesses Mery-Amun in the house of Ptah' (*t*; *hw.t R^c-ms-s*(*w*) *mr.y-Imn m pr Pth*).⁹⁶ Ptahmose and two other officials after him, father and son Nebnefer and Mahu (130/USC), were affiliated with this temple as steward (*im.y-r pr m t*; *hw.t R^c-ms-s*(*w*) *mr.y-Imn m pr Pth*).

Besides being the location of various temples of Millions of Years, the foreshore of Ankhtawy also accommodated a temple of Ptah. The son of Amenhotep Huy, Ipy [372], who succeeded his father in office as chief steward of Memphis, bore the title of first prophet in the temple of Ptah in the *b*^c*h*-terrain (*hm-ntr tp.y hw.t Pth m p; b*^c*h*).⁹⁷

The recovered tombs of high-ranking officials serving the above-mentioned temples are all situated in the Unas South Cemetery. Their tombs probably stood not only in close proximity to the kings' temples, but stood also in visual connection with the royal monuments.⁹⁸ Interestingly, the Unas South Cemetery accommodated not only the tombs of senior officials of the Memphite temples of Millions of Years. The tombs of a fair number of stewards, overseers of the treasury, and overseers of cattle of the Theban Ramesseum were located there also.⁹⁹

⁹⁴ Relief Cairo TN 31.5.25.11: Schneider (2012), 121–122, fig. V.2; early 19th Dynasty.

⁹⁵ Staring (2015a); (2014).

⁹⁶ Staring (2015a), 178–180.

⁹⁷ Pasquali/Gessler-Löhr (2011), 281–299; Pasquali (2011), 93 [B.67].

⁹⁸ As has been observed in the Theban necropolis, case study Dra Abu el-Naga: Jiménez Higueras (2020), 171–210. One may also point to the Ramesside priest of the Theban temple of Millions of Years of Thutmosis III (*hm-ntr tp.y n.y Mn-hpr-R^{*}*), Khonsu, named Ta (*temp.* Ramesses II). He was one of the priests that had a mud brick structure built inside the temple of the long-dead king: Seco Álvarez (2017), 582–583, fig. 4; Seco Álvarez/Martínez Babón (2015). Khonsu's tomb (TT 31; Kampp 1996, 219–220; Davies 1948, 11–30) is located on the hill of Sheikh Abd el-Gurna, opposite the temple in which he served during his life.

⁹⁹ See Staring (2014–2015) for a comprehensive treatment of these officials.

The suggestion of the close spatial relationship between the royal memorial temples and the private tombs of those professionally associated with them is further strengthened by the autobiographical text of Amenhotep Huy (141/USC). This text informs us about the income-generating endowment he created to maintain his tomb-cult and supply it with offerings in perpetuity. This arrangement involves the temple of Amenhotep III (lines 22–40):

Now behold, I appointed property by written deed out of my fields, my serfs, and my cattle on behalf of the statue $(twt)^{100}$ of Neb-Maat-Re whose name is ['United-with-Ptah'], which His Majesty [had made] for his father Ptah in this temple $(m \ r-pr \ pn)$. (...) I say: "Listen you *wab* priests, lector-priests and gods-servants of 'United-with-Ptah' and every steward of the king who shall exist hereafter in Memphis (*'Inb.w*), His Majesty has given you bread and beer (...) and all good things to nourish you in his temple of 'United-with-Ptah' in the morning of every day; do not covet my provisions which my own(?) god decreed for me so as to do me honour at my tomb (is=i). (...) I appointed property by written deed for this statue (twt) of the king which is in his temple (hw.t=f) in exchange for his giving to me divine offerings that come in and came forth from before his statue (hnty) after the ritual sacrifice has been made, so as to establish my provisions for future generations to come."

In this section of the text, we learn that Amenhotep Huy had donated his property to the statue of the king in the temple 'United-with-Ptah'. This property was then used by the temple to produce offerings for the statues of Ptah and the king. In an act of 'diversion of offerings', the same food offerings were taken up to the necropolis and deposited in the tomb of Amenhotep Huy, an act which had to be repeated daily, forever.¹⁰¹ Those responsible for the maintenance of the offering cult were a *wab* priest and a lector-priest. They would have

¹⁰⁰ The *twt*-statue is usually translated simply as 'statue'; *hnty*-statue (mentioned below) refers to a 'processional statue': Morkot (1990), 331–332.

¹⁰¹ The quantities transported by them daily have been calculated to amount to over one sack of grain of c. 80 litres (380 sacks annually): Haring (1997), 142. The tomb of Amenhotep Huy may have been accessible for a prolonged period of time following his interment, because he features among the venerated ancestors depicted on the so-called '*fragment Daressy*', a relief-decorated tomb-block from Saqqara dated to the Ramesside period. The block has not been seen since Egyptologist Georges Daressy (1864–1938) copied it at Saqqara. For the '*fragment Daressy*', see Mathieu (2012), 819 n. 1, which includes an extensive list of bibliographic references, and pp. 839–841 focus on Amenhotep Huy.

been the final beneficiaries of these food-offerings. The same priests may have built their own chapels near the tomb of Huy. Such practice is evidenced by the chapels (each including a stela and offering table) of Yamen (010/USC) and Peraa(er)neheh (024/USC), built in the same Unas South Cemetery. Both men served in the offering cult of Maya (028/USC), the overseer of the treasury in the reigns of Tutankhamun and Horemheb. Their memorial chapels were built against the south exterior wall of Maya's tomb.¹⁰²

In sum, the sacred landscape at Memphis included the city-temples of Ptah and other deities, and to the west of the city, at the foot of the desert escarpment, New Kingdom pharaohs built temples of Millions of Years. Prominent citizens of Memphis built their tombs—or 'temples of eternity' (hw.t n.t nhh) on the desert plateau, which could be seen from the monument of their kings and the temple of Ptah at Memphis. Based on parallels to festivals celebrated at Thebes and Abydos, the procession of the god Sokar on day 26 of his festival travelled to chapels housed in various royal temples before heading up to the necropolis.¹⁰³ Easy access to this part of the necropolis was possible via a wadi network just north of the pyramid of Pepi I (Wadi Merire; Wadi Gamal, see Figs 88–91),¹⁰⁴ via the gentle slope over the Ras el-Gisr (Fig. 98), or via the depression which also accommodated the 5th Dynasty pyramid causeway of Unas (Fig. 99).¹⁰⁵ Arriving from Memphis, the southern wadi-approach would have offered the shortest route. However, different routes may have been taken for different purposes, on different occasions, and during different times of the year, and it is likely that all three routes were used through the New Kingdom.

6.6 On *Wadi's* and Pyramid Causeways: Accessing the Teti Pyramid Cemetery

Thus far, the landscape around the Unas South Cemetery has been discussed. Let us now move north and consider the wider landscape setting of the Teti Pyramid Cemetery. Today, visitors to the Saqqara archaeological site start their ascent near the valley temple of Unas, where a tarmac road leads up against

¹⁰² Raven (1997).

¹⁰³ Eaton (2007).

¹⁰⁴ See Dobrev (2017), 53 and fig. 1.

Note that the valley temple of Unas is also situated at the edge of the cultivation, on the banks of an ancient lake. The valley temple and pyramid temple of Unas are connected by a causeway measuring 690 m in length.



FIGURE 98 Possible means of accessing the Unas South Cemetery in the New Kingdom PHOTOGRAPH BY THE AUTHOR, 2019



FIGURE 99 The stone-paved causeway of Unas, facing west PHOTOGRAPH BY THE AUTHOR, 2019

the eastern escarpment towards the site of the Bubasteion (see Fig. 18).¹⁰⁶ In the past, people would have taken different routes up the plateau. The number of possibilities was not infinite, however, due to the eastern scarp. A series of natural depressions, *wadi's*, offered comfortable means of access. The ancient means of accessing the plateau have been studied for the earliest¹⁰⁷ and latter periods of Egyptian history.¹⁰⁸ All point to the Wadi of Abusir as the most significant point of entry.¹⁰⁹ The Serapeum was also situated in the *wadi* bed.¹¹⁰ The discovery of the foundations of a temple built by Ramesses II on the sand plain bordering on the floodplain halfway between the northern bank of the *wadi* and the site of the 5th Dynasty pyramids at Abusir,¹¹¹ further illustrates the continued importance of this point of entry to the plateau.¹¹² The present study will limit itself to the question of how the private cemeteries were accessed, and the Wadi of Abusir appears to have played a marginal part in their biography.¹¹³

6.6.1 Notes on the Situation in the Early Dynastic Period and Old Kingdom

In the Early Dynastic period, the northern approach through the Wadi of Abusir influenced the spatial patterning of royal and private funerary monuments atop the plateau. The *wadi* accommodated a long processional way. At its southern end lay what is today called the Gisr el-Mudir (see Section 3.2) and the tombs of two or three kings of the 2nd Dynasty, Hetepsekhemwy/Raneb and Ninetjer.¹¹⁴ Two kings of the 3rd Dynasty also constructed their tombs in this area near the southern end of the wadi: Netjerikhet Djoser and Sekhemkhet. The former visually dominated the plateau for the next millennia (as it still

¹⁰⁶ The tarmac road follows a path in existence when the Prussian expedition led by Lepsius camped at Saqqara in 1843. The sand path is visible in a drawing by Ernst Weidenbach, see: Freier (2013), folded back cover.

¹⁰⁷ Reader (2018); (2017); Dodson (2016).

¹⁰⁸ Williams (2018); Nicholson (2016); Thompson (2012); Jeffreys/Smith (1988); Smith (1974).

¹⁰⁹ The extent of the Wadi of Abusir is defined by the contour line marking an elevation of 45 m above mean sea level (MHR map sheet 22). See e.g., Reader (2017); (2004), 63–68.

¹¹⁰ The history of the burial complex(es) may go further back in time, although no archaeological evidence for potential earlier phases have been found to date.

¹¹¹ Onderka et al. (2020), 130–131, 140–141; Bárta et al. (2018), 10–14.

¹¹² Note that the entrance to the temple is oriented towards the *wadi*.

¹¹³ This may have been different for New Kingdom tombs built in the northern extent of the North Saqqara plateau; however, since we have no detailed information about the possible tombs in that area, the question of how the hypothetical tombs were accessed in the past is not addressed in this study.

¹¹⁴ Lacher-Raschdorff (2014).

does to the present day), while the latter was the last royal tomb to be built on the North Saqqara plateau for a few hundred years. Aidan Dodson suggests that the lack of available space at the south end of the *wadi*, by that time fully occupied with royal structures, may have been one reason why subsequent kings left Saqqara to construct their pyramid complexes elsewhere in the Memphite necropolis.¹¹⁵ They selected locations on the edge of the Memphite plateau for their pyramid complexes, with a gentle slope towards the edge of the cultivation.¹¹⁶ The selection of these sites along the eastern escarpment was likely linked to the changing architectural lay-out of the pyramid complexes. An artificial causeway connected the pyramid-tomb located atop the plateau with a valley temple sited at the foot of the escarpment. Thus, the natural *wadi* approach was abandoned.

The last king of the 4th Dynasty, Shepseskaf (c. 2441–2436 BCE), built his sarcophagus-shaped tomb on the South Saqqara plateau, at a site just south of the wide Wadi Taflah.¹¹⁷ The first king to return to the North Saqqara plateau was Userkaf, the first king of the 5th Dynasty. He selected a plot inside the Step Pyramid complex, squeezed between the eastern enclosure wall and the so-called 'dry moat'. The limited space available at the site meant that the pyramid temple was built not east of the pyramid (as was usual), but on the south.¹¹⁸ The causeway connecting the pyramid and valley temples probably followed the course of a natural *wadi*. The possible remains of the causeway were noted in 1839 by Perring.¹¹⁹ On his map of the Saqqara necropolis, he indicated an 'inclined road to pyramids 2 & 3' (i.e. Userkaf and Netjerikhet) running through the depression south of the Bubasteion cliffs.¹²⁰ The causeway ran precisely parallel to the southern enclosure wall of Late Period and Ptolemaic Bubasteion.¹²¹ It may suggest that the old road continued to provide access to the plateau in the later periods of pharaonic history.¹²² It lay conveniently in front of the southern cliff (*dhn.t* of Ankhtawy), where in the New Kingdom a series of rock-cut tombs were made (Section 5.10). As such, the old

- 117 Jéquier (1928); (1925).
- 118 Lauer (1955); Labrousse/Lauer (2000).

120 See also Labrousse/Lauer 2000, 40–41, fig. 39.

¹¹⁵ Dodson (2016), 10.

¹¹⁶ The sites are, from north to south, Abu Roash, Giza, Zawiyet el-Aryan, South Saqqara, and Dahshur.

¹¹⁹ Perring (1842), pl. 7.

¹²¹ Perring (1842), pl. 7, erroneously labeled the massive enclosure wall as 'inclined causeway of crude bricks'. David Jeffreys suggests that the wall was built on the remains of the old causeway: Jeffreys et al. (2000), 9.

¹²² Dodson (2016), 12–13.

infrastructure may have influenced the clustering of tombs in this area, on one of the access ways to the plateau.

A little to the north of the causeway of Userkaf were situated the causeway(s) of Teti and Menkauhor. Nothing remains beyond a small section of the upper part of the causeway of Teti, running south of the pyramid of Menkauhor. It has been suggested that the lower part of Teti's causeway appropriated the extant causeway of Menkauhor, which was built earlier.¹²³ The lower end(s) of the causeway(s) of the two kings may have coincided with one of the entrances to the later Anubieion ('Way 1').¹²⁴

6.6.2 Accessing the Teti Pyramid Cemetery and the Cliff of Ankhtawy in the New Kingdom

The Ptolemaic Serapeum Way ascended the plateau c. 100m further to the north of the hypothesised lower end of the pyramid causeway(s) of Teti and Menkauhor, labelled 'Way 3' in the plan of the Anubieion.¹²⁵ It thus clearly did not reuse pre-existing Old Kingdom infrastructure.¹²⁶ One wonders if the Serapeum Way had a New Kingdom forerunner. In Chapter 5, it was observed that the spatial patterning of tombs in the cemetery north of Teti's pyramid does not hint at a similarly formal road cutting across the necropolis. This renders it unlikely that the course of the later Serapeum Way was used in the New Kingdom to access the necropolis. Furthermore, since the New Kingdom development of the Teti Pyramid Cemetery must be seen in connection with the rock-cut tombs in the *dhn.t* of Ankhtawy, with tombs in the latter cliff occupying prime necropolis real estate in terms of landscape phenomenology (in terms of visibility, accessibility), one probably needs to search further south to locate the preferred access route in the New Kingdom. The visitor departing Memphis likely first passed by the cliff-side tombs before continuing the ascend up the plateau.¹²⁷ Thus, the depression which also included the lower course of the causeway of Userkaf-if indeed still (partly) extant in the New Kingdom—offered a gradual slope upwards to the *dhn.t* of Ankhtawy. From there, the visitor may have walked passed the west and/or east side of the rocky outcrop of what would later become known as the Peak of Ankhtawy,¹²⁸

¹²³ Dodson (2016), 14.

¹²⁴ As suggested by Dodson (2016), 15; cf. Jeffreys/Smith (1988), fig. 62.

¹²⁵ Dodson (2016), fig. 1.5, with references to earlier literature.

¹²⁶ Although Dodson (2016), 15, explores the possibility, he also deems it unlikely.

¹²⁷ Note that the later Bubasteion also had a doorway in its south wall, which is suggestive of a southern approach (in addition to other approaches). For the approaches in the Late Period and Ptolemaic period, see also Williams (2018).

¹²⁸ The western and eastern cliffs may have contained rock-cut tombs as well.

continuing northwards, through the 'gate' formed by the pyramids of Teti and Menkauhor. Beyond this monumental gate lay the core of the New Kingdom cemetery, which, over time, grew laterally to the north and west, and gradually filled the space between the two Old Kingdom pyramids. The Serapeum could be reached by crossing the desert in a westward direction, probably following much the same course as the later and well-preserved Ptolemaic paved way (Fig. 100). What the built landscape looked like beyond the western edge of the Teti Pyramid Cemetery cannot be stated with certainty based on the presently available archaeological data. However, on present evidence, it would seem that in the New Kingdom, (one of the) main route(s) towards the Serapeum lay in the south (Section 6.4).¹²⁹

6.7 Closing Note on the Landscape of the Living East of the Teti Pyramid Cemetery and the Cliff of Ankhtawy

The Unas South Cemetery lay west of a zone occupied with temples built for gods and kings. A fair number of the owners of tombs in the cemetery held high-ranking positions in these temples. The proximity of the temples and tombs thus created an eternal link between the individuals and the institutions that they were affiliated with in life. What was the situation in the Teti Pyramid Cemetery and the *dhn.t* of Ankhtawy like? In Chapter 5, it was found that a number of the owners of tombs held positions in the king's palace, and that the cemetery accommodated many individuals engaged in 'the arts'. One wonders whether a relation existed with Djed-sut-Teti.¹³⁰ The town was established in the early 6th Dynasty to accommodate the workers involved in the construction of the pyramid complex of Teti, which bore the same name, ddsw.t-Tti, 'Teti's places are enduring'. In the Teaching of Merikare, which is set in the Herakleopolitan Period (c. 2118–1980 BCE), the town is described as having a population of 10,000, including officials that had resided there 'since the time of the (royal) residence' (dr rk hnw).¹³¹ No archaeological remains of the pyramid town have been found to date, and so its precise location remains unknown.

¹²⁹ In the Ptolemaic period, there were probably a number of paths leading up to the plateau towards the Serapeion. Thompson (2012), 18, singled out two main routes: the Wadi Route through the Wadi of Abusir (a 1,200 m long road may have connected the north side of the Serapeion to the *wadi* mouth crossing an area then known as Hepnebes) and the Serapeion Way. See also Nicholson (2016), 28, and fig. on p. 21.

¹³⁰ See e.g., Knoblauch (2012).

¹³¹ See e.g., Parkinson (1997), 223–224; Quack (1992), 61.

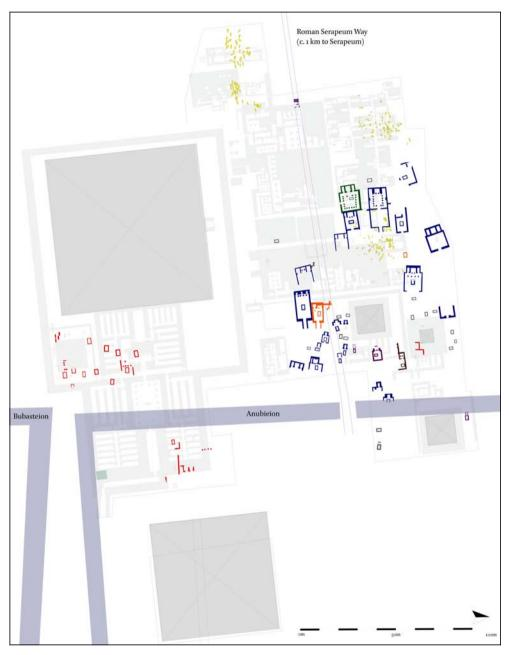


FIGURE 100 A selection of the major Ptolemaic (infra-)structures projected on the New Kingdom Teti Pyramid Cemetery IMAGE BY THE AUTHOR

Jaromir Málek suggests that the town lay at the foot of the escarpment immediately east of the pyramid of Teti, and that it may have been a natural extension of the Early Dynastic settlement of White Wall (*Inb-hd*), which he situates at the site of the present-day town of Abusir.¹³² Were the palaces of the New Kingdom also located in this northern area? This is perhaps not very likely, because the only archaeologically attested Memphite palace is that of Merenptah. His palace is situated east of the sacred temple precinct of Ptah, on the contemporary west bank of the Nile.¹³³ At present, the question of what the wider landscape looked like east of the northern section of the North Saqqara plateau thus needs to remain open.

¹³² Málek (1997), 95 and fig. 1.

¹³³ Gräzer Ohara (2020), maps 6–7 (and with further references). Stela Cairo, Egyptian Museum CG 34187, which dates to year 3 of Ay. The stela text records the royal donation of a field to an official (overseer of the royal household?), which is taken from the holdings of several institutions. The precise location of the field is described with reference to the domain of Thutmosis IV (Menkheperure), the domain of Ptah, and the domain of Thutmosis I. It is also noted that there is a body of water in-between them (*nwy*), and that it borders on the desert plateau in the west (*imn.tt m hjs.t*).

Saqqara through the New Kingdom: Synthesis and Final Thoughts

7.1 A Cultural Landscape Forever in the Making

This book set as its main aim the study of the Memphite necropolis at Saqqara through the New Kingdom (ca. 1539–1078 BCE). Grounded in the biographical approach to landscape (Chapter 2), the life-history of this cultural geography is conceived as a never-ending process of growth and ageing, and the making of the necropolis viewed as a work forever in progress-its making continuing with every new day. The entanglement of people and landscape (re-)creates material traces, meanings, identities, and memories of entire communities over many generations.¹ People moved through and acted in this landscape amidst all that had been made before. Every subsequent present moment contributed to the continual process of increasing the past, thus creating a *layered* landscape. The landscape of our study area has been very actively in the making since the New Kingdom, the period under study. It means that today we are witnessing and experiencing an emphatically different landscape from that seen and experienced by the inhabitants of ancient Memphis at any one particular time during the c. 461 years of what Egyptologists refer to as the New Kingdom. Despite the myriad of (geo-)archaeological tools at our disposal to try to overcome this methodological problem, all attempts at re-constructing the ancient landscape(s) will always be partially successful. This is all the more so for the New Kingdom desert-edge cemeteries on the elevated plateau west of Memphis. It was thoroughly excavated by antiquities' collectors and dealers in the 19th century, who often left no records of their work and left no material remains at the site. Systematic exploration of the site has so far only started to scratch the surface of an incredibly extensive city of the dead that was, perhaps paradoxically, first and foremost a place for the living.

The living in the city of the dead experienced (and contributed to) this (spatially, temporally and perceptually) growing landscape. By placing them centre stage, the necropolis is treated as having city-like qualities. Exploring the necropolis as an urban space is not entirely new. In 1899, Victor Loret was

¹ Cf. Papmehl-Dufay (2015).

one of the earliest excavators to view the individual tombs at Saqqara as forming part of a larger unit, and imagined how people would experience the built cemetery environment. He thus drew a comparison between the layout of the Old Kingdom cemetery at Saqqara centred on the so-called *Rue de tombeaux*,² a 'street' between the mastaba-shaped tombs built for high officials of the 6th Dynasty (see Fig. 69), and a city with its streets and public spaces:

Tout un quartier de necropole est sortie de terre, avec ses rues, ces carrefours, ses places publiques. Il y aura la, quand tout sera repare, nettoye et rendu accessible, comme un coin de Pompei a visiter. Et ce ne sera pas, pour les touristes, le moindre attrait d'une visite a Saqqarah.³

In a way, Loret was very close to imagining how the cemetery would have been experienced by the ancient Egyptians. The built infrastructure, such as 'streets', 'crossroads' and 'public spaces', facilitated the living with access to certain places and spaces in the cemetery. It allowed them to socialise with each other and with the(ir) ancestors. The movement of people in the past is embodied in the fabric of the cemetery, with its specific layout, its paths and tracks. To analyse how people moved through the fabric of the ancient landscape(s), it is first necessary to find out what the place actually looked like in terms of layout, and how it changed over time. This point again touches on two of the main problems researchers face when working with the New Kingdom 'layer' of the place. First, Saqqara is a scattered necropolis existing for a large part outside the Memphite necropolis (and even outside Egypt). The second problem directly follows from the first, and pertains to the biased view of Memphis in Egyptological literature. The present study cannot change the scattered nature of the necropolis; however, the sources for the many lost tombs have been collected, categorised, made accessible, and, where possible, spatially re-contextualised. It makes the archaeologically complex site more easily accessible to researchers working outside (and inside) the Memphite study area. It is hoped that this will in turn contribute to lifting (or at least somewhat balancing) the existing bias, and bring the Memphite New Kingdom on a more equal footing with the Theban New Kingdom, which traditionally has been the focus point of Egyptian mortuary studies of various types.

In the following, the main findings of this study are synthesised, focusing on the two main clusters of tombs at Saqqara, 1) the Unas South Cemetery, and 2) the Teti Pyramid Cemetery and Cliff of Ankhtawy.

² Capart (1907).

³ Loret (1899), 100.

7.2 Unas South Cemetery

The Unas South Cemetery grew in three ways, and stages can be characterised as 1) colonising the ground, 2) lateral expansion, and 3) internal filling of spaces. All three could be seen simultaneously at work in different localities of the cemetery. The contemporary city of Akhetaten (Tell el-Amarna) offers an urban parallel for this growth. At the heart of the social organisation of the city's neighbourhoods lay a patron-client relationship. I would argue that, to a certain extent, the growth and spatial organisation of the cemetery at Saqqara mirrored the social organisation of the contemporary neighbourhoods of the living, such as observed at Amarna.⁴ It should be acknowledged, however, that it is not at all certain how the social organisation of the living at settlement sites such as Amarna and Memphis translated to its cemeteries.

7.2.1 Beginnings Shrouded in Mist

The current state of the archaeological evidence does not allow for a comprehensive assessment of how the cemetery grew before the Amarna period. Archaeological evidence for early New Kingdom use of the site for burial is extremely scanty, mainly due to very limited systematic archaeological research in this area. After all, our understanding of the growth of the cemetery is based on only a relatively small part of the necropolis, as covered by modern exploration since 1975. By linking the archaeological evidence with information gathered from decontextualised tomb elements excavated by the early 19th century explorers and antiquities collectors now housed in museum collections, a more complete (albeit still sketchy) image of the cemetery emerges.

The earliest New Kingdom building activity at the site is represented by the excavated portion of a wall of massive proportions. It is made of mud bricks stamped with the *prenomen* of King Amenhotep II, *Aakheperure*. The combination of the stamped bricks bearing the name of a king and the monumental dimensions of the wall strongly suggest that it was a royal building of some sort. What purpose it may have served is difficult to tell, but a temple would be a safe guess.

The earliest archaeologically attested and well documented burials are two pit-graves containing one anthropoid coffin each and dated to the reign of Amenhotep III. It is presently unclear how these burials relate to the now-

⁴ Unfortunately, we are not so well informed about the spatial and social organisation of the neighbourhoods of the living at New Kingdom Memphis.

lost tombs of the contemporary high priests of Ptah and viziers of the North, known by their decontextualised tomb stelae now held in museum collections.

The reign of Amenhotep III witnessed a development towards monumentalising tomb architecture. The evidence mainly revolves around the inscribed and decorated stone elements deriving from the tomb of the Chief Steward of Memphis, Amenhotep Huy (141/USC). The tomb was excavated in the 1820s, and although its exact location has subsequently been lost, a description given by Giuseppe di Nizzoli combined with the find-spot of a tomb stela reused in the monastery of Apa Jeremias strongly suggests that it must be sought in precisely this part of the necropolis. Whether we should imagine it as a completely freestanding structure or as a rock-cut tomb (which may have had a freestanding part added to it), cannot be ascertained. The fact that no relief-decorated blocks deriving from the tomb are known today, provides an indication that it differed somewhat from the so-called temple-tombs so well-known from the (post-)Amarna period at Saqqara.

7.2.2 (Post-)Amarna Expansion

We are much better informed about the cemetery from the time of Akhenaten onwards. The Amarna and immediate post-Amarna period tombs are concentrated in the area currently under excavation by the Leiden-Turin archaeological expedition. Among the earliest tombs are those built for the High priest of the Aten, Meryneith (032/USC), the Royal Butler, Ptahemwia (025/USC), and the Chief Steward of Memphis, Iniuia (009/USC). The construction and decoration of these tombs involved multi-year projects. Work continued, on and off, well into the reign of Tutankhamun. The present state of the evidence suggests that this king's reign marked an accelerated growth of the cemetery, which coincided with a significant change in the concept and architectural layout of the tombs. This development is not only attested archaeologically, it is also reflected in the quantity of decontextualised tomb elements now held in museum collections, where much more material becomes available compared to the earlier 18th Dynasty.

7.2.3 A Spacious Cemetery for Tutankhamun's Courtiers

The cemetery's 'growth spurt' in the reign of Tutankhamun could likely be connected with the process of abandoning Amarna early in the king's reign. Officials who had built, or were in the process of building—as in the case of May(a) (028/USC)—rock-cut tombs at Akhenaten's capital had to start all over—or continue, as in the case of Meryre alias Meryneith—, at Saqqara (or elsewhere). With the abandonment of Amarna, Memphis became an even more prominent centre of administration,⁵ in modern terms: the 'administrative capital'. The key administrators of Tutankhamun's tenure chose to build their tombs in this part of the North Saqqara plateau. The cluster of tombs include those of Horemheb (046/USC) and Maya, who ruled the kingdom practically in tandem. The other tomb owners were also in one capacity or another closely associated with the king and his court.

The immediate post-Amarna period tombs were built as freestanding structures, each located at a small distance from the others. A number of the tombs' burial shafts were reused from pre-existing Old Kingdom mastabas. As such, the spatial patterning of the old tombs played a role in the spatial distribution of the New Kingdom tombs. Open space available all around the tombs enabled the expansion of the buildings at later stages, as happened for example with the tombs of Iniuia, Pay (017/USC), and Horemheb. The open spaces also made the tombs easily accessible from all sides by the living.

7.2.4 Lateral Growth and Filling In of Open Spaces

After the 18th Dynasty, the cemetery grew laterally to the north and west (as observed in the archaeologically surveyed area), and probably also to the east. The highest administrators resident at Memphis continued to build their monumental tombs each at a small distance from those of their peers. At the same time, the 'old' cemetery transformed also. Taken together, the continuously growing structures, large and small, led to the gradual decrease of space available between the individual tombs. In some cases it even led to the blockage of 'streets' between tombs, which then required people to recalibrate their regular walking routes over the cemetery. This happened for example when Raia (042/USC) built a forecourt to the tomb of his father, Pay. The pre-existing pyramid of their eastern neighbour, Ry (038/USC), formed the eastern limit of the annex. Suddenly, passage between the two buildings was no longer possible, and people arriving from the south heading north (or the other way around) needed to take a detour. Towards the end of the New Kingdom, in the 20th Dynasty, the western side-mass of the pyramid, which touched on the forecourt of Raia, was cut away, which goes to show that people were also capable creating routes by adjusting the extant structures by force.

Over time, the building of variously sized tomb chapels all around and in between earlier structures led to the further decease of open space.⁶ As a result

⁵ Cf. Van Dijk (1988).

⁶ Compare to the diachronic development of the so-called nucleus cemetery in the shadow of the 4th Dynasty pyramid of Khufu at Giza: Der Manuelian (2006), esp. 228–229. See also Jánosi (2006).

of this process it was made increasingly difficult to traverse the cemetery. It transformed the orderly cemetery into a true labyrinth. Some of the newly introduced chapels may have been built to form a unity with certain bigger tombs, for example to accommodate descendants and/or (other) dependents of the initial tomb owner, as exemplified by the memorial chapels made for priests serving the offering cult of Maya.⁷ This development marks the gradually changing social demography of the cemetery. What appears to have been an exclusively high-elite cemetery at its beginnings, soon changed to accommodate a more balanced cross-section of society. At the same time, the larger tombs continued to function, in the sense that new interments were intermittently introduced, either in the subterranean burial spaces accessed from the main tomb shaft, or in burial chambers accessed from one or more of the subsidiary shafts. This practice is exemplified by the burials in the newly added forecourt to the tomb of Tia (057/USC). It shows that the tomb of a very senior official was not for his exclusive use; his dependents benefited from it also. As such, a single tomb complex came to serve as a *lieu de memoire*⁸ for multiple generations of people from different families and from diverse walks of life. They represent the continuously expanding eternal social network of dependents of a single powerful patron.

As signalled above, the process of filling in the open spaces between the larger tombs unfolded simultaneously with another development: the lateral expansion of the cemetery. To date a substantial part of the northward expansion of the cemetery has been excavated by the Cairo University expedition since the late-1970s. The tombs unearthed in this area date from the very beginning of the 19th Dynasty until the end of the New Kingdom. The last remaining, monumental stone-built mastaba of the Old Kingdom still stands tall at the centre of the otherwise exclusively Ramesside-period cemetery. The fact that smaller chapels also dot the map in this northern extent suggests that here too the phase of 'colonising' the ground was followed by the filling in of available space between tomb structures.

7.2.5 An Urban Parallel: Observations from Akhetaten (Tell El-Amarna)

The way in which the Unas South Cemetery at Saqqara grew in the New Kingdom finds a parallel in the urban context at Amarna, ancient Akhetaten, generally regarded as our most complete example of an ancient Egyptian city.⁹ The city was founded in year 5 of King Amenhotep IV/Akhenaten, and most of the

⁷ Staring (2019), 221–223.

⁸ Term: Nora (1997).

⁹ Stevens (2016), for a concise overview.

population abandoned the place shortly after the king died twelve years later (early in the reign of Tutankhaten/amun). Thus, the city accounts for a 'life' of no more than 16 or 17 years.¹⁰ The archaeological remains of the suburban areas outside the Central City with its 'state' buildings provide a glimpse into the social mechanisms underlying urban growth. Amarna was founded as a new royal city and served as the centre for the cult of the Aten. One would perhaps expect that the personal involvement of the king in this state-planned, highstakes project would somehow be reflected in the layout of the city as a whole. In reality, however, planning was largely confined to the official buildings. This observation led Barry Kemp to characterise Amarna as "the antithesis of city planning".¹¹ The layout of the two main housing areas located to the north and south of the Central City lacked a grand unitary design. Instead, they are reminiscent of a series of joined villages with clearly distinguishable clusters of houses forming complex patterns that created idiosyncratic neighbourhoods. These neighbourhoods are not unitary in the sense that they contain only one type or size of houses; to the contrary, both big and small houses (representing the 'rich and poor') are intimately mixed.¹² Despite the fact that the city was so short-lived, it is possible to observe in the archaeological remains how the city grew after its foundation.¹³ The first stage saw the colonising of the desert fringe north and south of the Central City with large urban villas. The houses were built for members of the highest echelons of society. They settled conveniently close to (and along all) the main north-south axis of the city and close to the Nile, its source for fresh water. The city subsequently grew in two ways: laterally towards the east, spreading across the desert, and by filling of spaces in between the large urban villas belonging to the first phase of colonising the desert plain. According to Kemp, the distinct phases of colonisation and later development indicate that there was no 'masterplan' for the new city. The city grew organically, which resulted in a fuzzy layout. It is quite likely that the neighbourhoods were modelled after the 'traditional' urban neighbourhoods elsewhere in Egypt; the hometowns and villages of the people who resettled to Amarna—which for an unknown number of people meant Memphis. People organised themselves according to what they were accustomed to, taking local

¹⁰ Kemp (2012), 181. However, it should be emphasised that the life history or biography of the city continues to this day, of course.

¹¹ Kemp (2012), 163.

¹² This mix has also been observed in urban centres of the Old and Middle Kingdom: Moeller (2016), 378–379. See also Moreno-Garcia (2013) for e.g. patronage and informal networks that lay at the core of the organisation of ancient Egyptian society and which by definition led to the mixing of upper and lower strata of society.

¹³ Kemp (2012); Kemp/Stevens (2010), 473–516.

traditions and uses to the new capital. The patron-client relationship (which structured ancient Egyptian society at large) lay at the heart of the city's neighbourhoods.¹⁴

The present study merely scratched the surface of the social organisation of necropolis sites, and deserved a much more detailed analysis in the future. The urban parallel also deserves much more attention.

7.3 Teti Pyramid Cemetery and the Cliff of Ankhtawy

The northern section of the North Saqqara plateau was in use as a cemetery from the early 18th Dynasty onwards—a use that continued from the Old Kingdom, when this area witnessed large-scale construction works on pyramid complexes and their associated private necropolises. The earliest evidence for New Kingdom burials found in this part of the plateau consists of shallow pit burials. These may have occupied a much larger surface of the plateau than currently visible in the archaeological record. This form of burial continued until the very end of the New Kingdom, which means that, in total, thousands of individuals belonging to the lower echelons of Memphite society were buried here. If we compare these numbers to the estimates calculated for the cemeteries at contemporary Akhetaten,¹⁵ in use for not much more than 17 years, it is likely that the northern section of the North Saqqara plateau represents just one of a number of burials sites for the masses of the non-elite. Other burial sites have remained unidentified.

The late 18th Dynasty introduction of above-ground tomb chapels in the large field of pit burials (around the time of Amenhotep 11–Thutmosis IV), indicates that the cemetery facilitated a rather diverse social demography. Individuals who were part of the upper levels of society, bearing titles that associate them to the upper ranks of the administration, had the financial means to

¹⁴ A clear example of the social organisation of such villages within the urban fabric is offered by the house of the High Priest of the Aten, Panehsy, and its 'village of dependants'. See Kemp (2012), 43–44 with fig. 1.15. Interestingly, his rock-cut tomb in the North Tombs group of Amarna (TA 06) was possibly associated with a large cemetery of pit-burials. If the cemetery is to be identified as a cemetery of dependents of Panehsy, it would corroborate the suggestion that social relationships translated in death. However, the cemetery of pit-burials is yet to be investigated archaeologically.

¹⁵ Stevens (2018), 112, estimates that at least 10,000–13,000 people were buried in the city's east bank cemeteries. The population of Amarna has been estimated at up to 50,000 people: Kemp (2012), 271–272. Herzberg (2019b), 42 n. 16, estimates that the population of Memphis during the New Kingdom amounted to c. 29,575 people at any one time.

build above ground markers for the burials of themselves, their family, and their household. The highest ranking court officials made their tombs in a separate part of the cemetery, at a distance from the burial field for the 'lower and middle classes', in an area with a distinctive topography. These officials built their rock-cut tombs in the Cliff (*dhn.t*) of Ankhtawy. The archaeological evidence suggests that the pronounced southern cliff was first used for making rock-cut tombs in the mid-late 18th Dynasty, perhaps as early as Thutmosis III, although with more certainty from the time of Thutmosis IV–Amenhotep III onwards. The peak of its popularity lay in the reign of Amenhotep III; the later post-Amarna rock-cut tombs are fewer in number and their owners are generally of lower rank compared to the former senior palace officials. The choice place of burial of individuals of senior rank shifted to the Unas South Cemetery, which in the post-Amarna period attracted the kingdom's top officials.¹⁶

In the Amarna and post-Amarna period, the Teti Pyramid Cemetery becomes markedly 'populated' with tombs built for individuals engaged in 'the arts'. The steep increase of tombs built for overseers of craftsmen, goldsmiths, etc. at this time could perhaps be linked to the changed status of Memphis at the beginning of Tutankhamun's reign, when the short-lived capital at Akhetaten entered a process of abandonment. The (re)building of palaces, temples, and monumental tomb structures for the elite (such as in the Unas South Cemetery), required large numbers of skilled artists. They were resident at Memphis, and built their houses of eternity in the shadow of the pyramid of Teti, who, from at least the reign of Amenhotep III onwards, was locally known as Teti-Meryptah, 'beloved of Ptah'. Ptah was not just the prime city god of Memphis, but also a patron deity of artists, craftsmen, etc.¹⁷

The late 18th Dynasty reign of Amenhotep III also saw the redevelopment of the burial site for the Apis bulls—the living manifestation of the god Ptah—, later known as the Serapeum.¹⁸ Even though we do not currently know the extent of the 18th Dynasty forerunner of the Serapeum, with its temples and accessory buildings as we know it from Classical authors and archaeological remains,¹⁹ it is possible that the formal royal interest in the old, local Memphite

¹⁶ This image at Saqqara complements the image observed at Thebes, where the number of elite tombs dated to the reigns of Tutankhamun and Horemheb is surprisingly small compared to the earlier 18th Dynasty. It appears that the sort of officials that used to be buried at Thebes before the Amarna period moved to Memphis. See Pieke 2021.

¹⁷ Note that the high priest of Ptah held the title *wr-hrp-hmw.w/hmw.t*, 'greatest of the directors of craftsmen/directorate of the arts'. See Te Velde (1982), with further references.

¹⁸ Vercoutter (1984).

¹⁹ See most recently Williams (2018), with a reconstruction of the sacred landscape in the Late Period to Early Ptolemaic period, and a thorough review of the available data.

sanctuary had its effects on the wider landscape, including the paths, tracks, and more formal processional ways that connected it with the settlements of the living, thereby crossing the city/cities of the dead.

The closely-knit core cemetery of mid-late 18th Dynasty tombs north of the pyramid of Teti grew laterally to the north, west, and south. To the present date, excavations have only just touched upon the later, 19th and 20th Dynasty cemetery. The cemetery of the Ramesside period is presently best documented in the area in between the pyramids of Teti and Menkauhor. At the same time, the sparsely available spaces in between the extant 18th Dynasty tombs is filled by new structures. In general, the owners of the Ramesside tombs are middle-ranked administrators and priestly officials.

The construction of the stone-paved Serapeum Way, which led from Memphis to the Serapeum, resulted in the disappearance of New Kingdom tombs in this area, because the builders quarried the extant tomb structures for stone material. The monumental Serapeum road may possibly have been paved for the first time in the Late Period. It is known that it was completely reconstructed in the 30th Dynasty, and further embellished in the Ptolemaic and Roman periods.²⁰ Quibell excavated a small portion of the paved Serapeum Way above and to the west of the mastaba of Mereruka.²¹ The c. 1.2 km long paved desert road connected the Serapeum to the Anubieion situated at the edge of the escarpment. Roman burials and larger cult installations were all neatly oriented on the road.²² This study shows that the situation was very different in the New Kingdom. The distribution pattern of the tombs reveals that the Greco-Roman Serapeum Way had no New Kingdom predecessor, in the sense that it was probably not as formalised. The tombs in this area of the necropolis are not oriented on an existing road, even though it is very likely that this area of the plateau served as the point of access towards to Serapeum from at least the late 18th Dynasty onwards. One of the stelae associated with the burial of the Apis in the reign of Amenhotep IV (Akhenaten) is at least highly suggestive.²³ The round-topped stela is divided into two registers. The scene in the lower register represents the realm of the living. It depicts the dedicator of the stela, May, servant of Apis (*b*₃*k Hp ntr* '3) and servant of Amun (*b*₃*k n*.*y* Imn), kneeling in adoration before the living Apis bull. The scene in the upper register represents the realm of the gods. It depicts King Teti and Horus, son of

²⁰ Smith (1981).

²¹ Quibell/Hayter (1927), pl. 1.

²² Mathieson/Dittmer (2007), figs. 1, 9; Quibell/Hayter (1927), pl. 1.

²³ Paris, Musée du Louvre E 3012 = IM 5305 = S 1168. Excavated by Auguste Mariette, 1853, 'tombe isolée' B = C2: Mariette (1857), 11, pls 6–7, nos 1–2.

Osiris, both standing before Osiris, Lord of the West, seated, flanked by Isis and Nephthys, standing. Thus, in this stela, the deified King Teti features as one of the gods active in this sacred landscape centred on the living Apis becoming an Osiris-Apis. As a deity, Teti was rather accessible, because his cult place stood in the private cemetery. Being buried in the shadow of this powerful local deity, who acted as an intermediary between the living and the gods, meant that one could remain forever in his presence and benefit from his powers. The living who visited the cult place of the living Apis and who participated in the successive bulls' funerals passed through this private cemetery, which meant continued attention from the living for the monuments of the dead.²⁴ The absence of a formalised processional way crossing the necropolis in the New Kingdom suggests that the route from the edge of the escarpment to the Serapeum was much less pronounced at this time. Moreover, its exact course may have shifted regularly because every newly built tomb could potentially have contributed to rearranging the tangle of paths and tracks, which in turn encouraged people to take alternative routes to reach their destinations. This situation differs from that observed at Abydos, the sacred landscape associated with Osiris. In the Middle Kingdom, the processional route that ran from the temple of Osiris on the edge of the cultivation, through a *wadi* and towards the god's burial at Peqer (Umm el-Qaab), was kept clear from tomb building by royal edict (see Chapter 2.5).²⁵ The situation in the Teti Pyramid Cemetery shows that the threat of tombs encroaching over a sacred processional route would have been very real indeed.

The living inhabitants of Memphis shaped the necropolis over many generations, and so the life histories of both the city and its necropolis were closely intertwined. The development of any necropolis—not just at Saqqara—was site-specific and its 'life' cannot be seen detached from its unique urban environment. Necropolis sites were bound up with the ebbs and flows of their cities of the living. Whatever happened to or at the city, whether it was its growing or diminishing (inter-)national prominence, times of wealth alternated with times of poverty, it effected its cemeteries one way or another. Any understanding of the city of the dead starts with the (city of) the living.

See, for example, the Appeal to the Living inscribed on the naos-shaped pedestal supporting the lower part of seated statue, probably of deified 6th Dynasty King Teti-Merenptah (Marseille, Musée de la Vieille Charité 211), dedicated by Amenwahsu (292/TPC), early 19th Dynasty (*temp*. Seti I), scribe of the altar of the king (*sš wdh.w n.y nb t3.wy*). Interestingly, the relief decoration on the sides shows both Amenwahsu and his wife Henutwedjebu kneeling, in adoration of Teti, who is depicted standing inside his pyramid. See: PM III/2, 729; Nelson/Piérini (1978), 33, fig. 64; Naville (1887), 69–72.

²⁵ Leahy (1989).

Catalogue of New Kingdom Tombs at Saqqara

The catalogue is meant to provide an up-to-date list of New Kingdom tombs at Saqqara. Even though all efforts have been made to create a list that is as complete as possible, it is very certain that references to tombs are missing. The unavoidable lacunae are the result of the dispersed nature of the data.

The catalogue is structured as a prosopographic reference work, listing the basic information pertaining to the main (usually male) tomb owner, including their titles of office and rank (all in Egyptian transliteration). It should be acknowledged that a single tomb seldom served as the final resting place of a single individual. However, in order to keep the length of the catalogue (and the thickness of the book) under control, it was decided to keep the details to a minimum. The interested reader should be referred to the forthcoming publication by Anne Herzberg, *Prosopographia Memphitica*,¹ a collection of all prosopographic data pertaining to individuals who lived at Memphis during the New Kingdom, and which makes it redundant to replicate here.

The references cited at the end of every entry should allow the reader to find their way to the relevant published data pertaining to the individual tombs and tomb owners. The cited publications mainly refer to the tomb structures (e.g., final archaeological reports), or to works that offer more detailed references. The present catalogue is neither meant to offer references to all separate tomb elements, often held in different museum collections, nor is it meant to list all known references to each individual tomb(-owner).

The numbering of the tombs is largely according to the Egyptological (transliteration) alphabet, and distinguishes between the four main clusters of tombs on the North Saqqara plateau. For the Unas South Cemetery and the Teti Pyramid Cemetery, a further subdivision is made between tombs of which their location is known, and those that are lost (Table 20).

Tomb Elements

The tomb-elements are divided into the following categories:

- 1 Reliefs
- 11 Statues
- III Architectural elements

¹ Herzberg (2022, in press).

[©] NICO STARING, 2023 | DOI:10.1163/9789004467149_009

This is an open access chapter distributed under the terms of the CC BY-NC-ND 4.0 license.

- ıv Stelae
- v Burial equipment;
- vi Offering tables
- v11 Varia

VIII Extra sepulchral (exclusively pertaining to Saqqara or Memphis)

TABLE 20 Key to the catalogue of New Kingdom tombs at Saqqara

| Location | Tomb numbers | Total |
|--------------------------------|------------------|-----------|
| Unas South Cemetery | 001-207 | 207 (128) |
| Teti Pyramid Cemetery | 208-351; 504-509 | 150 (80) |
| Cliff of Ankhtawy / Bubasteion | 352-367 | 16 |
| Lost | 368-501 | 134 |
| Above Abusir Village | 502-503 | 2 |
| | | 509 |

Titles

All titles held by the individual tomb owners were collected. For the purpose of this study, every individual title has been listed separately instead of giving complete title sequences. Egyptian titles can be assigned to three broad types:

- 1. Occupational titles: titles of office, denoting a profession;
- 2. Titles of rank: denoting the position in the hierarchy of a particular occupational sector;
- 3. Honorific titles or epithets.

It is not always clear to the modern scholar what type a certain title belongs to. For the purpose of this study, the titles have been divided into six broad categories, numbered [A]-[F]. This subdivision follows that employed by Geoffrey Martin and Jacobus van Dijk in the tomb publications of the former EEs-Leiden archaeological expedition to Saqqara.² The subdivision makes a distinction between the honorific titles and the titles of rank and office:

- [A] Honorific titles
- [B] General administration
- [C] Scribal

² Ssee e.g., Martin (2012), 60-62.

[D] Public works, crafts

[E] Sacerdotal

[F] Military

Of course a more detailed subdivision is possible and perhaps even desirable. In addition, not every title may perfectly fit into one specific category, and the categories are not mutually exclusive either. After all, the above subdivision is a modern one and it may not necessarily comply with the subdivision an ancient Egyptian would have made.

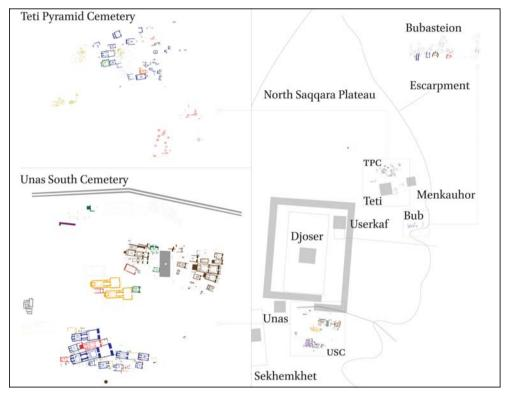


PLATE 1 The New Kingdom cemeteries on the North Saqqara plateau IMAGE BY THE AUTHOR

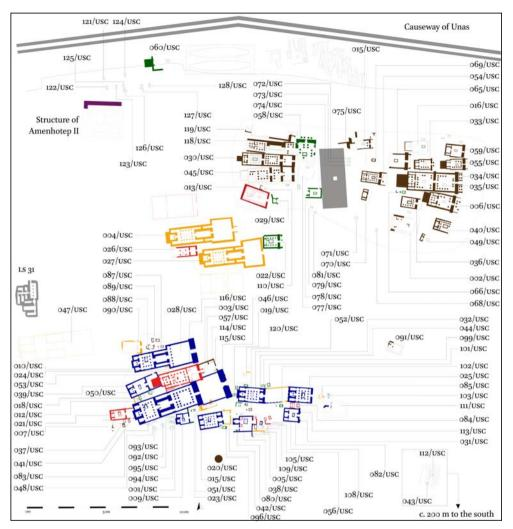


PLATE 2 Plan of the Unas South Cemetery (USC) IMAGE BY THE AUTHOR

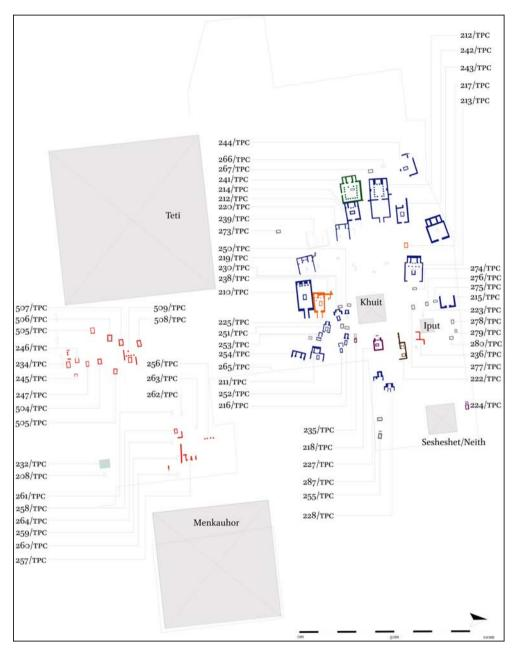
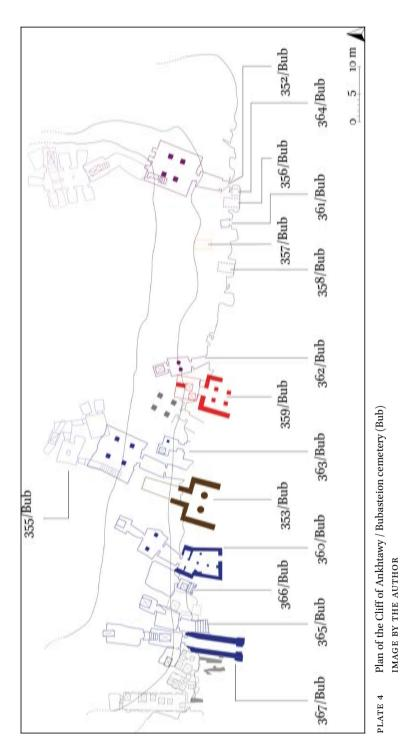


PLATE 3 Plan of the Teti Pyramid Cemetery (TPC) IMAGE BY THE AUTHOR



Unas South Cemetery: Tombs

| 001/USC | ///-r ? |
|-----------------|--|
| Tomb | 99/v, Leiden expedition, 2000. |
| Title(s) | ? |
| Date | 19th/20th Dynasty. |
| Items | 111. Architectural elements |
| | 1. Saqqara Magazine, excavation no. 2000-54—anepigraph- ic pyramidion |
| | ıv. Stelae |
| | 1. Saqqara Magazine, excavation no. 2000-R8—rectangular stela, fragment |
| Bibliography | Raven et al. (2011b), 58, no. 27, 60, no. 32, figs on pp. 59 and 61, |
| | fig. 1.16; Van Walsem (2001), 9–13. |
| | |
| 002/USC | <i>'I₃-nfr</i> Royal butler |
| Tomb | st 105, Cairo University expedition, 1984–1988. |
| Title(s) | [B] wb3 nsw w ^c b ^c .wy |
| Date | 19th Dynasty, <i>temp</i> . Ramesses 11. |
| Bibliography | Tawfik (1991), 406, fig. 1, pl. 57[c]. |
| , | |
| 003/USC | <i>Iw-rwd=f</i> Scribe of the Treasury |
| Tomb | EES-Leiden expedition, 1982. |
| Title(s) | [C] $s \le n.y \ pr-hd + s \le pr-hd n.y$ 'Imn $+ s \le pr-hd n.y$ 'Imn- $R^{\epsilon} + s \le http://dn.y$ |
| Date | <u>htp.w n.w ntr.w nb.w</u> |
| Items | 19th Dynasty, <i>temp</i> . Ramesses 11. 1. Reliefs |
| Items | 1. Saqqara Magazine, excavation no. R 93–88 |
| | IV. Stelae |
| | 1. Durham, Oriental Museum N. 1965 |
| | v. Burial equipment |
| | Cairo, Egyptian Museum JE 99640—shabti of a woman named Hener |
| Bibliography | PM 111/2, 740; Van Dijk (2021); Schneider (2012), 104, no. 37, fig. 111.66; Raven et al. (2011b), 166, no. 82; Abdel Aal (2009), 2 [1], 3–4 [7], pls 1a, 3b; (2000), 1–4, pls 1–2; Raven (1991); Málek (1988), 131–132. |
| 004/USC Tomb | <i>Twrhy</i> General Ls 25, C.R. Lepsius; 1843; Cairo University expedition, 2017– 2018. |

| Title(s) | [B] <i>im.y-r pr</i> ♦ <i>im.y-r pr wr</i> ♦ <i>im.y-r pr m ḥw.t Wsr-m3^c.t-</i> |
|--------------|---|
| | R ^c -stp.n-R ^c [m] pr Imn ♦ im.y-r pr n.y nb t3.wy ♦ im.y-r pr |
| | n.y hw.t Imn |
| | [C] $s \check{s} n s w \blacklozenge s \check{s} n s w m \mathfrak{s}^{c} m r. \mathfrak{y} = f$ |
| | [F] $im.y-r$ $mš^r$ $wr \neq hr.y-p\underline{d}.t$ $n.y$ nb $t_3.wy$ |
| Date | 19th Dynasty, <i>temp</i> . Seti 1–Ramesses 11, first half. |
| Items | ı. Reliefs |
| | 1. Florence, Museo Egizio 5412 |
| | 2. Strasbourg, Institut d'Égyptologie de l'Université de Stras- |
| | bourg 2540A |
| | 111. Architectural elements |
| | 1. Cairo, Egyptian Museum JE 65061— <i>djed</i> pillar |
| | 2. Present location unknown—5 columns |
| | IV. Stelae |
| | 1. Avignon, Musée Calvet A4 |
| | 2. Birmingham, City Museum and Art Gallery inv. no. 134'72 |
| | 3. Lyon, Musée des Beaux-Arts, Palais Saint-Pierre inv. no. 84 |
| | 4. Paris, Musée du Louvre E 3143 = Anastasi no. 65 |
| Comments | Urkhiya was the father of Yupa (011/USC). |
| Bibliography | PM III/2, 661; KRI III, 191–195; LD Text, I, 182; El-Aguizy (2022); |
| | (2020a); (2019); (2018); Staring (2014–2015), 74–76, no. 4; Ber- |
| | landini-Keller 2011, 31–46; Ruffle/Kitchen 1979, 55–74, pls 1–8; |
| | Gauthier 1935, 81–84, pl. 1. |
| , | |
| 005/USC | <i>'Imn-m-in.t</i> General of the King |
| Tomb | Structure 2013/6 (?); Leiden expedition, 2013; Leiden–Turin ex- |
| | pedition, 2015. |
| Title(s) | [A] ir.y-p ^c .t h ₃ .ty- ^c ♦ h ₇ .y-ib n.y nsw ♦ h ₅ .y ^c ; n.y ntr nfr ♦ sr tp.y m'Inb.w-hd |
| | [B] <i>im.y-r pr m t</i> ; <i>hw.t Mn-hpr-R</i> |
| | $[C] sš nfr.w \blacklozenge sš nsw \blacklozenge sš nsw m3^{c} mr.y=f$ |
| | [D] $im.y-r$ $k_3.t$ $nb.t$ $n.yt$ $\check{S}m^c.w$ $T_3-m\dot{p}.w$ \blacklozenge $im.y-r$ $k_3.t$ m pr R^c \blacklozenge |
| | <i>im.y-r k3.t nb.t n.yt nsw</i> |
| | $[E] sšm.w-hb n.y M_3^r.t$ |
| | [F] <i>im.y-r mš^c</i> wr ♦ <i>im.y-r mš^c</i> wr n.y nb t3.wy ♦ whm.w nsw tp.y |
| | ♦ <u>h</u> r.y-p <u>d</u> .t |
| Date | Late 18th Dynasty, <i>temp</i> . Tutankhamun–Horemheb. |
| | |

| Items | ı. Reliefs |
|--------------|--|
| Items | 1. (*) Boston, Museum of Fine Arts 1974.468 |
| | Brussels, private collection |
| | |
| | 3. Copenhagen, Ny Carlsberg Glyptotek ÆIN 714 (two sided) |
| | 4. Copenhagen, Ny Carlsberg Glyptotek ÆIN 715 |
| | 5. (*) Copenhagen, Ny Carlsberg Glyptotek ÆIN 716 |
| | 6. (*) Essen, Museum Folkwang P. 143 |
| | 7. Geneva, Fondation Gandur pour l'Art FGA-ARCH-EG-0656 |
| | 8. (*) Hannover, Museum August-Kestner 1935.200.186 |
| | 9. Heidelberg, Sammlung des Ägyptologischen Instituts 559 |
| | 10. Leiden, Rijksmuseum van Oudheden RA 39a (facsimile |
| | only; original lost) |
| | 11. Lisbon, Fundação Calouste Gulbenkian 205 |
| | 12. Paris, Musée du Louvre B 6 = N 123 = AF 105 = LP 1643 = |
| | Mimaut no. 423 |
| | 13. Paris, Musée du Louvre B 8 = N 125 = LP 1641 = Mimaut |
| | no. 424 |
| | 14. Paris, Musée Rodin Co. 03076 = NI 237 (as permanent loan |
| | to the Louvre) |
| | 15. (*) Paris, Musée Rodin Co. 06417 |
| | 16. Parma, Museo Archeologico Nazionale di Parma E.108 |
| | 17. Strasbourg, Institut d'Égyptologie de l'Université de Stras- |
| | bourg 2439A |
| | 111. Architectural elements |
| | 1. Bologna, Museo Civico Archeologico EG 1894—column fragment |
| | 2. Cairo, Egyptian Museum TN 27.6.24.10—lintel |
| | ıv. Stelae |
| | 1. (*) Paris, Musée du Louvre C 143 = N 292 = LP 1677 = |
| | Mimaut no. 394 |
| Comments | The asterisk (*) indicates elements provisionally attributed to |
| | Amenemone, largely following Djuževa (2000), 82. |
| Bibliography | PM 111/2, 701; V111/4, 803-055-844; PN I, 27.22; LD Text, I, 138; |
| | pl. 111.29e; Staring (2020), 46-47; Raven et al. (2019), fig. 2; |
| | Djuževa (2000), 77–98; Carpano (1994), 63, no. 46, pl. 9, fig. 29; |
| | Martin (1987a), 7–9, cat. 1–6, pls 1–3; Schneider (1985), 22–23, |
| | fig. 6; Koefoed-Petersen (1956), 36, no. 39, pls 38–39. |
| | |

| 006/USC Tomb Title(s) | <i>Imn-m-in.t</i> Overseer of the Treasury of the King ST 101, Cairo University expedition, 1984–1988. [A] 3h n.y nb=f ◆ ir.y-p^c.t h3.ty-^c ◆ ir.y-rd.wy n.w nb t3.wy ◆ ir(i).w dd=f ir.ty n.y nsw ◆ w^c.ty ◆ rdi n hft hr wp(.wty)-nsw r t3 nb ◆ hs.y ^c3 n.y nb t3-dsr ◆ šms.w hr w3.t=f ◆ t3y-hw hr wnm.y n.y nsw ◆ /// nsw m t3 r dr=f [B] im.y-r pr ◆ im.y-r pr wr ◆ im.y-r pr [m] t3 hw.t Wsr-m3^c.t-R^c stp.n-R^c m pr Imn ◆ im.y-r pr wr m [t3] hw.t Wsr-m3^c.t-R^c stp.n-R^c m pr Imn ◆ im.y-r pr-hd ◆ im.y-r pr-hd n.y nb t3.wy ◆ im.y-r pr-hd n.y bt xwy ◆ im.y-r pr-hd n.y šm^c.w T3-mh.w ◆ im.y-r pr-hd p3 pr R^c ms-sw Mr.y-Imn hr.y-ib w3.t imn.tyt W3s.t ◆ whm.w nsw n.y nb=f ◆ šms.w n.y hm=f hr h3s.wt nb.wt [C] sš nsw ◆ sš nsw hs.y n.y hm=f ◆ sš nsw š^c.t • sš nsw š^c.t n.yt nb t3.wy ◆ sš š^c.t n.yt nb t3.wy ◆ Dhw.ty š^c.t n.yt nb t3.wy |
|-----------------------------|---|
| Date | 19th Dynasty, <i>temp</i> . Ramesses 11, approximately year 24–53. |
| Items | II. Statues |
| Bibliography | 1. St. Petersburg, State Hermitage Museum дв-738 PN I, 27.22; <i>КRI</i> III, 210–211; Staring (2014–2015), 70–71, no. 4; 76, no. 6; Van Dijk (1993), 156–157; Gohary (1991b), 195–205, pls 49–60; Tawfik (1991), 405, fig. 1, pl. 57b, 58a; Lieblein (1873), 4–5, pl. 1.1–3. |
| 007/USC | <i>Imn-ms</i> Head of Guardians of the Documents of the King |
| Tomb | EES–Leiden archaeological mission, 1981. |
| Title(s) | [C] <i>hr.y s3w.ty</i> [<i>n.y</i>] <i>sš.w n.w nb t3.wy</i> ◆ <i>hr.y s3w.ty sš.w n.w pr-h₫</i> ◆ <i>sš nsw</i> |
| Date | 19th Dynasty. |
| Items | 111. Architectural elements |
| | 1. Saqqara magazine—fragments of two <i>djed</i> pillars |
| Bibliography | <i>PN</i> I, 29.8; Martin (1985), 17–18 [xi, xii], pls 25, 28, 29. |
| 008/USC | Imn-nht ? |
| Tomb | Leiden expedition, 2005. |
| Title(s) | ? |
| Date | 19th Dynasty. |
| Items | IV. Stelae |
| | 1. Saqqara Magazine, excavation no. 2005-R12 (fragment). |
| Bibliography | PN I, 29.21; Raven el al. (2011b), 62, no. 38, fig. on p. 63. |

| 009/USC | Iniwi; Chief Steward of Memphis |
|--------------|---|
| Tomb | A. Mariette, L. Vassalli, 1860; EES–Leiden expedition, 1993. |
| Title(s) | [A] <i>ir.y-p^c.t h</i> 3.ty- ^c ♦ <i>mr.y</i> [<i>n.y</i>] <i>nb</i> t3.wy ♦ s <u>d</u> 3.wty-b <i>i</i> .ty |
| | [B] <i>im.y-r ih.w n.w Imn</i> ♦ <i>im.y-r pr</i> ♦ <i>im.y-r pr wr</i> ♦ <i>im.y-r pr</i> |
| | m/n.y Mn-nfr |
| | [C] sš pr-ḥd n.y ḥd-nbw n.y nb tȝ.wy ♦ sš nsw ♦ sš nsw mȝ ♦ sš |
| | nsw m3° mr.y=f |
| | [E] sšm.w-ḥb n.y nb m³.t |
| Date | Late 18th Dynasty, <i>temp</i> . Akhenaten, late–Horemheb. |
| Items | ı. Reliefs |
| | 1. Cairo, Egyptian Museum TN 25.6.24.7 |
| | 2. Cairo, Egyptian Museum TN 3.4.24.13 |
| | 3. Cairo, Egyptian Museum TN 14.6.24.29 |
| | 111. Architectural elements |
| | 1. Berlin, Ägyptisches Museum 1627—column |
| | 2. Berlin, Ägyptisches Museum 1628—column |
| | 3. Chicago, Art Institute 1894.246—lintel fragment |
| | 4. Paris, Musée du Louvre D 14 = N 355 = CC 320 (?)— |
| | pyramidion |
| | IV. Stelae |
| | 1. Cairo, Egyptian Museum JE 10079 |
| | 2. Marsa Matruh Archaeological Museum (inv. no. un- |
| | known) |
| | v. Burial equipment |
| | 1. Boston, Museum of Fine Arts 1977.717—double shabti |
| | |
| | Paris, Musée du Louvre D 2 = N 338 = LL 380—anthropoid sarcophagus |
| | 3. Saqqara Magazine, excavation no. 88–70—faience shabti |
| | fragment |
| Bibliography | РМ III/2, 707; <i>PN</i> I, 170.27; Pasquali (2017), 568; Schneider (2012); |
| | Raven (2001), 42 [181], pls 19, 37; Roeder (1924), 398–399; Mari- |
| | ette (1872), 18, pl. 57. |
| 010/USC | <i>Y₃-mn</i> Lector Priest |
| Tomb | EES–Leiden expedition, 1988. |
| Title(s) | [E] <u>hr.y-hb</u> |
| Date | Late 18th to early 19th Dynasty. |
| | · - · · |

| Items | ıv. Stelae |
|--------------|---|
| | 1. Marsa Matruh Archaeological Museum (inv. no. un- |
| | known) (excavation no. 88–181) |
| | vi. Offering tables |
| | 1. Saqqara Magazine no. unknown |
| | VII. Varia |
| | 1. Saqqara Magazine, excavation no. 88–179 (wooden stat- uette of man in striding pose) |
| Bibliography | Raven (2001), 9, 21–22 [cat. 18], 35 [cat. 121], pls 8–9b, 18, 28, fron- |
| | tispiece; (1997), 142–148. |
| | |
| 011/USC | <i>Ywp;</i> Great Steward in the Ramesseum |
| Tomb | LS 25 (004/USC), or lost. |
| Title(s) | [A] hs.y n.y ntr nfr |
| | $[\mathbf{B}] im.y-r \ pr \blacklozenge im.y-r \ pr.wy-\underline{h}\underline{d} \blacklozenge im.y-r \ pr \ wr \blacklozenge im.y-r \ pr \ wr \ m$ |
| | tҙ ḥw.t Wsr-mȝʿ.t-Rʿ-stp.n-Rʿ m pr 'Imn ♦ ỉm.y-r pr wr n.y nb |
| | t3.wy ♦ <i>îm.y-r</i> šnw.ty |
| | $[C] sš nsw \bullet ss nsw m3^{\circ} mr.y=f$ |
| | $[\mathbf{D}] im.y-r \ k_3.t \ \bullet \ im.y-r \ k_3.t \ mn.w \ nb \ n.y \ hm=f$ |
| | [E] sšm.w-hb n.y Imn ♦ sšm.w-hb n.y Imn-R ^c |
| | [F] |
| Date | 19th Dynasty, <i>temp</i> . Ramesses 11, year 5–54. |
| Items | II. Statues |
| | Berlin, Ägyptisches Museum 24022—naophorous block statue (Schulz: 'from Thebes') |
| | 2. Cairo, Egyptian Museum CG 567—block statue (prove- |
| | nance unknown) |
| | 3. Cairo, Egyptian Museum CG 1062—naophorous statue |
| | ıv. Stelae |
| | 1. Paris, Musée du Louvre E 3143 (stela of Urkhiya and Yupa) |
| | 2. Turin, Museo Egizio cat. 1465 (stela of Mahu and Yupa) |
| | (from Abydos? See Raue (1999), 207 n. 2) |
| | 3. Saqqara Magazine, excavation no. (?)—fragment |
| | v. Burial equipment |
| | 1. Brussels, Musées royaux d'Art et d'Histoire E 5189—sar- |
| | cophagus lid (destroyed by fire in 1946) |
| | 2. Cairo, Egyptian Museum TN 28.11.24.5—pink granite sar- cophagus lid |
| Bibliography | <i>PN</i> I, 55.26; K <i>RI</i> III, 95–198; El-Aguizy (2020a); Van Dijk (2016); |
| | Raue (1999), 207; Martin (1997), 49, no. 344, pl. 101; Schulz |
| | |

| | (1992), 82, no. 021, pl. 6d (Berlin ÄM 24022); Ruffle/Kitchen (1979), 55–74, pls 1–8; Wenig (1967), 95–98, pls 33–36; Borhardt (1934), 43–44 (CG 1062); (1925), 117–118, pl. 96 (CG 567); Budge (1896), 140–143, no. 61, pl. 16. |
|---|---|
| 012/USC | Y-r-dd.y ? |
| Tomb | EES–Leiden expedition, 1986. |
| Title(s) | ? |
| Date | Early 19th Dynasty. |
| Items | v. Burial equipment |
| | 1. Saqqara Magazine, excavation no. 86-S88—wooden an- thropoid coffin |
| Bibliography | Martin (2001a), 31; Raven (2001), 40, cat. 24, pls 29, 30, 72, 77; location: pls 1, 2. |
| 013/USC | <i>W<u>a</u>d-ms(.w)</i> Chief of Medjay of the King |
| Tomb | ST 220, Cairo University expedition, 2006. |
| Title(s) | [F] wr m₫3y kṯnn n.y nb t3.wy ♦ wr n.y m₫3y.w n.w nb t3.wy |
| Date | 19th Dynasty. |
| Bibliography | <i>PN</i> I, 74.18; El-Aguizy (2007a); (2007b). |
| | |
| 014/USC | <i>Wsr</i> Royal Scribe of the Treasury of the King |
| 014/USC Tomb | <i>Wsr</i> Royal Scribe of the Treasury of the King EES–Leiden archaeological mission, 1988. |
| - | • • • |
| Tomb | EES–Leiden archaeological mission, 1988. |
| Tomb Title(s) | EES-Leiden archaeological mission, 1988. [C] $s\check{s} nsw (n.y) pr-hd (n.y) nb t; wy$ |
| Tomb Title(s) Date | EES–Leiden archaeological mission, 1988. [C] sš nsw (n.y) pr-ḥd (n.y) nb t3.wy Late 18th Dynasty. |
| Tomb Title(s) Date Items Bibliography | EES-Leiden archaeological mission, 1988. [C] sš nsw (n.y) pr-hd (n.y) nb t; wy Late 18th Dynasty. IV. Stelae 1. Saqqara Magazine, excavation no. 88–18 (round-topped) PN I, 85.6; Raven (2001), 9, 22 [19], pl. 27. |
| Tomb Title(s) Date Items | EES-Leiden archaeological mission, 1988. [C] sš nsw (n.y) pr-hd (n.y) nb t3.wy Late 18th Dynasty. IV. Stelae 1. Saqqara Magazine, excavation no. 88–18 (round-topped) PN I, 85.6; Raven (2001), 9, 22 [19], pl. 27. Wsr-m3^c.t-R^c-nht Overseer of Silver and Gold |
| Tomb Title(s) Date Items Bibliography 015/USC Tomb | EES-Leiden archaeological mission, 1988. [C] sš nsw (n.y) pr-hd (n.y) nb t3.wy Late 18th Dynasty. IV. Stelae 1. Saqqara Magazine, excavation no. 88–18 (round-topped) PN I, 85.6; Raven (2001), 9, 22 [19], pl. 27. Wsr-m3^c.t-R^c-nht Overseer of Silver and Gold ST 203, Cairo University expedition, 1984–1988. |
| Tomb Title(s) Date Items Bibliography | EES-Leiden archaeological mission, 1988. [C] sš nsw (n.y) pr-hd (n.y) nb t3.wy Late 18th Dynasty. IV. Stelae 1. Saqqara Magazine, excavation no. 88–18 (round-topped) PN I, 85.6; Raven (2001), 9, 22 [19], pl. 27. Wsr-m3^c.t-R^c-nht Overseer of Silver and Gold ST 203, Cairo University expedition, 1984–1988. |
| Tomb Title(s) Date Items Bibliography 015/USC Tomb Title(s) Date | EES-Leiden archaeological mission, 1988. [C] sš nsw (n.y) pr-hd (n.y) nb t; wy Late 18th Dynasty. IV. Stelae 1. Saqqara Magazine, excavation no. 88–18 (round-topped) PN I, 85.6; Raven (2001), 9, 22 [19], pl. 27. Wsr-m; t-R-nht Overseer of Silver and Gold ST 203, Cairo University expedition, 1984–1988. [B] <i>im.y-r pr hd nbw</i> |
| Tomb Title(s) Date Items Bibliography 015/USC Tomb Title(s) Date Bibliography | EES-Leiden archaeological mission, 1988. [C] sš nsw (n.y) pr-hd (n.y) nb t; wy Late 18th Dynasty. IV. Stelae 1. Saqqara Magazine, excavation no. 88–18 (round-topped) PN I, 85.6; Raven (2001), 9, 22 [19], pl. 27. Wsr-m; t-R^c-nht Overseer of Silver and Gold ST 203, Cairo University expedition, 1984–1988. [B] im.y-r pr hd nbw 19th Dynasty, temp. Ramesses II. |
| Tomb Title(s) Date Items Bibliography 015/USC Tomb Title(s) Date | EES-Leiden archaeological mission, 1988. [C] sš nsw (n.y) pr-hd (n.y) nb t3.wy Late 18th Dynasty. IV. Stelae 1. Saqqara Magazine, excavation no. 88–18 (round-topped) PN I, 85.6; Raven (2001), 9, 22 [19], pl. 27. Wsr-m3^c.t-R^c-nht Overseer of Silver and Gold ST 203, Cairo University expedition, 1984–1988. [B] <i>im.y-r pr hd nbw</i> 19th Dynasty, <i>temp</i>. Ramesses II. PN I, 82.16; Handoussa (1998), 533–538; Tawfik (1991), 406, fig. 1. |
| Tomb Title(s) Date Items Bibliography 015/USC Tomb Title(s) Date Bibliography 016/USC | EES-Leiden archaeological mission, 1988. [C] sš nsw (n.y) pr-hd (n.y) nb t; wy Late 18th Dynasty. IV. Stelae 1. Saqqara Magazine, excavation no. 88–18 (round-topped) PN I, 85.6; Raven (2001), 9, 22 [19], pl. 27. Wsr-m;^c.t-R^c-nht Overseer of Silver and Gold ST 203, Cairo University expedition, 1984–1988. [B] <i>im.y-r pr hd nbw</i> 19th Dynasty, <i>temp.</i> Ramesses II. PN I, 82.16; Handoussa (1998), 533–538; Tawfik (1991), 406, fig. 1. B3k.t-wrnr Chantress of Wadjet |
| Tomb Title(s) Date Items Bibliography o15/USC Tomb Title(s) Date Bibliography o16/USC Tomb | EES-Leiden archaeological mission, 1988. [C] sš nsw (n.y) pr-hd (n.y) nb t3.wy Late 18th Dynasty. IV. Stelae 1. Saqqara Magazine, excavation no. 88–18 (round-topped) PN I, 85.6; Raven (2001), 9, 22 [19], pl. 27. Wsr-m3^c.t-R^c-nht Overseer of Silver and Gold ST 203, Cairo University expedition, 1984–1988. [B] <i>im.y-r pr hd nbw</i> 19th Dynasty, <i>temp</i>. Ramesses II. PN I, 82.16; Handoussa (1998), 533–538; Tawfik (1991), 406, fig. 1. B3k.t-wrnr Chantress of Wadjet ST 8, Cairo University expedition, 1984–1988. |

Bibliography PN I, 92.10; Tawfik (1991), 405, fig. 1. 017/USC Ρ;ν Overseer of the Royal Household of Memphis Tomb LS 28, C.R. Lepsius, 1843; F. Champollion/I. Rosellini, 1828–1829; EES-Leiden expedition, 1994. [A] ir.y-p'.t $h_3.ty-' \blacklozenge wr /// \blacklozenge smr w'.ty \blacklozenge sd_3.wty-bi.ty$ Title(s) [B] *im.y-r ip.t-nsw m grg-W*3s.t ♦ *im.y-r ip.t nsw n.yt Mn-nfr* ♦ *im.y-r ip.t nsw (n.yt nb t3.wy) im.y-r ip.t nsw n.yt t3 hm.t* $nsw \neq im.y-r ih.w (n.w Imn-R^{r}) \neq im.y-r pr (n.y) nsw \neq im.y-r$ *nfr.w n.w nb t3.wy* [C] $s \check{s} n s w (m \check{s} m r. y=f)$ **[D]** $im.y-r k_3.t n.y mn.w nb n.y hm=f$ Late 18th Dynasty, temp. Tutankhamun. Date I. Reliefs Items Florence, Museo Egizio 1606 = 2601 1. Paris, Musée Rodin NI 104 (Paris, Musée du Louvre 2. E 15562) Paris, Musée Rodin NI 235 3. **III.** Architectural elements 1. Florence, Museo Egizio 1605 (2600)-2 door jambs Kuybyshev, Regional Museum-door jamb 2. Paris, Musée du Louvre D 21= N 362-pyramidion 3. Vienna, Kunsthistorisches Museum Äs 5908-pyramid-4. ion IV. Stelae London, British Museum EA 156 1. New York, Metropolitan Museum of Art 04.2.527 (frag-2. ment) Saqqara Magazine, excavation nos R94-30, R94-40, R94-3. 56 4. Saqqara Magazine, excavation nos 2001-R27 and 2001-R282 v. Burial equipment Paris, Musée du Louvre N 2657—double shabti of Pay and 1. Repit Father of Raia (042/USC), who shared in his father's tomb. Comments Bibliography PM 111/2, 655, pl. 62; Raven/Van Walsem (2014), 162, no. 117, fig. on p. 163; Raven (2005).

| 018/USC | <i>P3-b3-s3</i> Troop Commander of Merchants |
|--------------------------|--|
| Tomb | EES-Leiden expedition, 1986. |
| Title(s) | [C] $s\check{s}m\check{s}^{r}n.y nb t\check{s}.wy \bullet s\check{s}n.y pr-\underline{hd}[n.y Pth]$ |
| Dete | $[D] hr.y-p\underline{d}.t \blacklozenge hr.y-p\underline{d}.t \vspace{-1mu} w.ty \blacklozenge [hr.y-p\underline{d}.t \vspace{-1mu} w.ty] n.y pr Pth$ |
| Date | Late 19th / early 20th Dynasty. |
| Items | II. Statues |
| | Leiden, Rijksmuseum van Oudheden AM 108-a—group statue of Pabes and his wife Taweretemheb |
| Commente | |
| Comments Bibliography | Son of Khay (050/USC) (?). |
| Bibliography | Martin (2001a), 18–30. |
| 019/USC | [P3-n-]dw3 ? |
| Tomb | Leiden expedition, 2002–2003. |
| Title(s) | ? |
| Date | Late 19th to 20th Dynasty. |
| Items | IV. Stelae |
| | 1. Saqqara Magazine, excavation no. 2003-R83—round- topped stela |
| Bibliography | PN 1, 112.9; Raven/Van Walsem (2014), fig. 1.11; Raven el al. |
| | (2011b), 60, no. 29, fig. on p. 61. |
| | |
| 020/USC | (<i>P</i> ₃ -) <i>R^c-htp</i> (. <i>w</i>) Vizier and High Priest of Ptah |
| 020/USC Tomb | (<i>P</i> ;-) <i>R^c-ḥtp</i> (.w) Vizier and High Priest of Ptah Location no longer known. |
| Tomb | Location no longer known. |
| | Location no longer known. [A] <i>ir.y-p^c.t</i> ♦ <i>ir.y-p^c.t</i> h ₃ .ty- ^c ♦ <i>ir.ty</i> n.y nsw ♦ ^c nh.wy (n.y) b <i>i.ty</i> |
| Tomb | Location no longer known. [A] <i>ir.y-p^c.t</i> ♦ <i>ir.y-p^c.t h3.ty-^c</i> ♦ <i>ir.ty n.y nsw</i> ♦ ^cn<i>h.wy</i> (<i>n.y</i>) <i>bi.ty</i> ♦ <i>whm.w n.y bi.ty</i> ♦ <i>mh-ib n.y Hr m m3^c.t</i> ♦ <i>mh-ib n.y Hr m</i> |
| Tomb | Location no longer known. [A] <i>ir.y-p^c.t</i> ♦ <i>ir.y-p^c.t h</i> ₃ . <i>ty-^c</i> ♦ <i>ir.ty n.y nsw</i> ♦ ^c n <i>h.wy</i> (<i>n.y</i>) <i>bl.ty</i> ♦ <i>whm.w n.y bl.ty</i> ♦ <i>mh-ib n.y Hr m m</i> ₃ ^c .t ♦ <i>mh-ib n.y Hr m</i> <i>3h.t nhh</i> ♦ <i>mh-ib n.y Hr nb t</i> ₃ . <i>wy</i> ♦ <i>mdw.t n.y</i> 30 ♦ <i>n.y Inb.w</i> (- |
| Tomb | Location no longer known. [A] <i>ir.y-p^c.t</i> ♦ <i>ir.y-p^c.t h3.ty-^c</i> ♦ <i>ir.ty n.y nsw</i> ♦ ^cn<i>h.wy</i> (<i>n.y</i>) <i>bi.ty</i> ♦ <i>whm.w n.y bi.ty</i> ♦ <i>mh-ib n.y Hr m m3^c.t</i> ♦ <i>mh-ib n.y Hr m</i> |
| Tomb | Location no longer known. [A] <i>ir.y-p^c.t</i> ♦ <i>ir.y-p^c.t h3.ty-^c</i> ♦ <i>ir.ty n.y nsw</i> ♦ ^c n <i>h.wy</i> (<i>n.y</i>) <i>bi.ty</i> ♦ <i>whm.w n.y bi.ty</i> ♦ <i>mh-ib n.y Hr m m3^c.t</i> ♦ <i>mh-ib n.y Hr m</i> <i>3h.t nhh</i> ♦ <i>mh-ib n.y Hr nb t3.wy</i> ♦ <i>mdw.t n.y</i> 30 ♦ <i>n.y Inb.w</i> (- <i>hd</i>) ♦ <i>nhm m-^c hwr^c</i> ♦ <i>r Nhn</i> ♦ <i>r n.y nsw</i> ♦ <i>r n.y nsw hr h3s.t</i> |
| Tomb | Location no longer known. [A] $ir.y-p^r.t \diamond ir.y-p^r.t$ $h_{3}.ty^{-r} \diamond ir.ty$ $n.y$ $nsw \diamond `nh.wy$ $(n.y)$ $bi.ty$ \diamond whm.w n.y $bi.ty \diamond$ mh-ib n.y Hr m $m_3^r.t \diamond$ mh-ib n.y Hr m $sh.t$ nhh \diamond mh-ib n.y Hr nb $t_3.wy \diamond$ mdw.t n.y $30 \diamond$ n.y Inb.w(- hd) \diamond nhm m-' hwr' \diamond r Nhn \diamond r n.y nsw \diamond r n.y nsw hr h_{3}.t nb.t \diamond r n.y nsw m $t_3 dr=f \diamond h_3.wty$ m $h_3.t$ rhy.t \diamond hr.y-sst3 |
| Tomb | Location no longer known. [A] <i>ir.y-p^c.t ir.y-p^c.t h3.ty-^c ir.ty n.y nsw ir.h.wy</i> (<i>n.y</i>) <i>bl.ty</i> <i>whm.w n.y bl.ty ir.mh-ib n.y Hr m m3^c.t ir.h.ib n.y Hr m</i> <i>sh.t nhh ir.h.ib n.y Hr nb t3.wy ir.my 30 ir.y Inb.w(-hd) ir.hm m-^c hwr^c ir.Nhn ir n.y nsw ir n.y nsw hr h3.st</i> <i>nb.t ir.n.y nsw m t3 dr=f ir.y.rhy.t ir.hy.t ir.y-sšt3</i> <i>m.hw.t shm.w ir.y-sšt3</i>, <i>n.y pr-nsw ir.y.tp m t3</i>, <i>r dr=f ir.y.rhy.t</i> |
| Tomb | Location no longer known. [A] <i>ir.y-p^c.t ir.y-p^c.t h3.ty-^c ir.ty n.y nsw ir.h.wy</i> (<i>n.y</i>) <i>bi.ty</i> <i>whm.w n.y bi.ty ir.ha.ty-^r ir.ty n.y nsw ir.h.wy</i> (<i>n.y</i>) <i>bi.ty</i> <i>whm.w n.y bi.ty ir.ha.ty Hr m m3^c.t ir.ha.hi n.y Hr m</i> <i>sh.t nhh ir.ha.ib n.y Hr nb t3.wy ir.ha.wy ir.y 30 ir.y Inb.w(-hd) ir.ham m-^c hwr^c ir Nhn ir n.y nsw ir n.y nsw hr h3.st</i> <i>nb.t ir.y. nsw mt 3 dr=f ir.y.y. h3.st rhy.t ir.hy.t ir.y-rsšt3</i> <i>m.hw.t shm.w ir.y-sšt3 n.y pr-nsw ir.y.tp mt3 r dr=f ir.y.g.</i> <i>hs.y=f mr.y=f ir.hsb.w b3.k.w nb.w mt3 r dr=f ir.hn.w n.y nsw</i> |
| Tomb | Location no longer known. [A] <i>ir.y-p^c.t ir.y-p^c.t hz.ty-^c ir.ty n.y nsw ir.h.wy</i> (<i>n.y</i>) <i>bi.ty</i> <i>whm.w n.y bi.ty ir.hp.ib n.y Hr m mz^c.t ir.hp.ib n.y Hr m</i> <i>zh.t nhh ir.hp.ib n.y Hr nb tz.wy ir.hp.wy (n.y) bi.ty</i> <i>ir.hp.ib n.y Hr nb tz.wy ir.hp.ib n.y Hr m</i> <i>zh.t nhh ir.hp.ib n.y Hr nb tz.wy ir.hy nsw ir.ny nsw ir.hy</i>.<i>k</i> <i>hhm m^{-c} hwr^c ir Nhn ir n.y nsw ir n.y nsw hr hzs.t</i> <i>nb.t ir n.y nsw m tz dr=f ir.hy.t ir.hy.t ir.hy.t ir.y-rsštz</i> <i>m.hw.t shm.w ir.y-sštz n.y pr-nsw ir.y-tp m tz r dr=f ir.y=f mr.y=f ir.hy.wy sl.if Mz^c.t n nb=f ir.Mz^c.t hr r h ir.hy</i> |
| Tomb | Location no longer known. [A] $ir.y-p^r.t \diamond ir.y-p^r.t h_3.ty^{-r} \diamond ir.ty n.y nsw \diamond `nh.wy (n.y) bi.ty$ $\diamond whm.w n.y bi.ty \diamond mh-ib n.y Hr m m3^r.t \diamond mh-ib n.y Hr m$ $sh.t nhh \diamond mh-ib n.y Hr nb t3.wy \diamond mdw.t n.y 30 \diamond n.y Inb.w(-hd) \diamond nhm m^{-r} hwr^{c} \diamond r Nhn \diamond r n.y nsw \diamond r n.y nsw hr h3s.t$ $nb.t \diamond r n.y nsw m t3 dr=f \diamond h3.wty m h3.t rhy.t \diamond hr.y-sst3$ m hw.t shm.w \diamond hr.y-sst3 n.y pr-nsw \diamond hr.y-tp m t3 r dr=f \diamond $hs.y=f mr.y=f \diamond$ hsb.w b3k.w nb.w m t3 r dr=f \diamond hn.w n.y nsw m tit=f dsr \diamond hrp wr.w \diamond si'i M3 ^c .t n nb=f \diamond si'i M3 ^c .t hr 'h \diamond $sb_3 t3.wy \diamond$ sbh.t nsw \diamond sbh.t n.y ity \diamond shrr hm=f m 'h δ sps \diamond |
| Tomb | Location no longer known. [A] $ir.y-p^r.t \diamond ir.y-p^r.t h_3.ty^{-r} \diamond ir.ty n.y nsw \diamond `nh.wy (n.y) bi.ty \diamond whm.w n.y bi.ty \diamond mh-ib n.y Hr m m3^r.t \diamond mh-ib n.y Hr m sh.t nhh \diamond mh-ib n.y Hr nb t3.wy \diamond mdw.t n.y 30 \diamond n.y Inb.w(- hd) \diamond nhm m^{-r} hwr^{r} \diamond r Nhn \diamond r n.y nsw \diamond r n.y nsw hr h3s.t nb.t \diamond r n.y nsw m t3 dr=f \diamond h3.wty m h3.t rhy.t \diamond hr.y-sst3 m hw.t shm.w \diamond hr.y-sst3 n.y pr-nsw \diamond hr.y-tp m t3 r dr=f hs.y=f mr.y=f \diamond hsb.w b3k.w nb.w m t3 r dr=f \diamond hn.w n.y nsw m tit=f dsr \diamond hrp wr.w \diamond si^{r} iM3^r.t n nb=f \diamond si^{r} iM3^r.t hr `h sb3 t3.wy \diamond sbh.t nsw \diamond t3.y.hw hr wnm.y n.y nsw$ |
| Tomb | Location no longer known. [A] <i>ir.y-p^c.t ir.y-p^c.t hz.ty-^c ir.ty n.y nsw ir.hj.wy</i> (<i>n.y</i>) <i>bi.ty</i> <i>whm.w n.y bi.ty mh-ib n.y Hr m mz^c.t mh-ib n.y Hr m</i> <i>zh.t nhh mh-ib n.y Hr nb tz.wy mdw.t n.y zo ir.y Inb.w(-hd) nhm m^{-c} hwr^c r Nhn ir n.y nsw ir n.y nsw hr hzs.t</i> <i>nb.t ir n.y nsw m tz dr=f ir.y-pr.sw ir.y.ty t hr.y-sštz</i> <i>mhw.t shm.w ir.y-sštz n.y pr-nsw ir.y.ty m tz r dr=f ir.y=f mr.y=f ir.y=f ir.y.stw ir.y.ty mr.y.ty mr.y.ty msw mt tt fdsr ir.y.y nsw ir.y.y ssw</i> <i>stz.ivy ir.y.y.y sbh.t n.sw ir.y.y.y.y.y.y.sw</i> [B] <i>im.y-r ir.y.y.y.y.ty ir.y.y.y.y.y.y.y.y.y.y.y.y.y.y.y.y.y.y.y</i> |
| Tomb | Location no longer known. [A] <i>ir.y-p^c.t ir.y-p^c.t hz.ty-^c ir.ty n.y nsw ir.hp.wy</i> (<i>n.y</i>) <i>bi.ty</i> <i>whm.w n.y bi.ty ip.tp⁻¹b n.y Hr m mz^c.t ip.tp⁻¹b n.y Hr m</i> <i>sh.t nhh ip.tp⁻¹b n.y Hr nb tz.wy ip.tp⁻¹b n.y Mr m</i> <i>sh.t nhh ip.tp⁻¹b n.y Hr nb tz.wy ip.tp⁻¹b n.y Mr m</i> <i>sh.t nhh ip.tp⁻¹b n.y Hr nb tz.wy ip.tp⁻¹b n.y Mr m</i> <i>sh.t nhh ip.tp⁻¹b n.y Hr nb tz.wy ip.tp⁻¹b n.y Mr m</i> <i>sh.t nhh ip.tp⁻¹b n.y Mr nb tz.wy ip.tp⁻¹b m.y nsw hr hzs.t</i> <i>nb.t ip.tp⁻¹b hwr^e ip.tp⁻¹b ip.ty ip.tp⁻¹b tz.tr hy.t ip.tp⁻¹b tz.tr hwr^e ip.tp⁻¹b hzs.wy mb.t ty nt.tp⁻¹b <i>hzs.wy mb.tp⁻¹b hzs.wy mb.tp⁻¹b <i>hzs.wt pr.tp⁻¹b <i>tz.tr fd⁻²f ip.tp⁻¹b hzs.wt mb.tp⁻¹b <i>hzs.wt mb.tp⁻¹b hzs.wt mb.tp⁻¹b <i>hzs.wt mb.tp⁻¹b hzs.wt mb.tp⁻¹b <i>hzs.wt mb.tp⁻¹b hzs.wt http⁻¹b hzs.wt http⁻¹b <i>hzs.wt mb.tp⁻¹b hzs.wt http⁻¹b hzs.wt http⁻¹b <i>hzs.wt mt tt fd⁻²f ip.tp⁻¹b <i>hzs.wt http⁻¹b hzs.wt http⁻¹b hzs.wt http⁻¹b hzs.wt http⁻¹b hzs.wt http⁻¹b <i>hzs.wt http⁻¹b hzs.wt http⁻¹b hzs.wt http⁻¹b hzs.wt http⁻¹b <i>hzs.wt http⁻¹b hzs.wt http⁻¹b hzs.wt http⁻¹b <i>hzs.wt http⁻¹b hzs.wt http⁻¹b hzs.wt http⁻¹b <i>hzs.wt http⁻¹b hzs.wt http⁻¹b <i>hzs.wt http⁻¹b hzs.wt http⁻¹b <i>hzs.wt http⁻¹b hzs.wt http⁻¹b hzs.wt http⁻¹b hzs.wt http⁻¹b <i>hzs.wt http⁻¹b hzs.wt http⁻¹b hzs.wt http⁻¹b <i>http⁻¹b hzs.wt http⁻¹b hzs.wt http⁻¹b <i>hzs.wt http⁻¹b hzs.wt http⁻¹b hzs.wt http⁻¹b hzs.wt http⁻¹b <i>http⁻¹b <i>http⁻¹b hzs.wt http⁻¹b hzs.wt http⁻¹b hzs.wt http⁻¹b <i>http⁻¹b <i>http⁻¹b http⁻¹b <i>http⁻¹b hzs.wt</i></i></i></i></i></i></i></i></i></i></i></i></i></i></i></i></i></i></i></i></i></i></i></i> |
| Tomb | Location no longer known. [A] <i>ir.y-p^c.t ir.y-p^c.t h3.ty^{-c} ir.ty n.y nsw ir.hj.wy</i> (<i>n.y</i>) <i>bi.ty</i> <i>whm.w n.y bi.ty ir.hj.ty^{-c} ir.ty n.y nsw ir.hj.wy</i> (<i>n.y</i>) <i>bi.ty</i> <i>whm.w n.y bi.ty ir.hj.ty^{-c} ir.ty n.y nsw ir.hj.wy</i> (<i>n.y</i>) <i>bi.ty</i> <i>whm.w n.y bi.ty ir.hj.ty^{-c} ir.ty n.y nsw ir.hj.wy</i> (<i>n.y</i>) <i>bi.ty</i> <i>whm.w n.y bi.ty ir.hj.ty^{-c} ir.ty n.y nsw ir.hj.wy</i> (<i>n.y</i>) <i>bi.ty</i> <i>whm.w n.y bi.ty ir.hj.ty^{-c} ir.ty n.y nsw ir.hj.wy</i> (<i>n.y</i>) <i>bi.ty</i> <i>whm.w n.y bi.ty ir.hj.ty^{-c} ir.ty n.y nsw ir.hj.ty n.y Hr m</i> <i>sh.t nhj.ty ir.hj.ty ir.hj.t</i> |
| Tomb | Location no longer known. [A] <i>ir.y-p^c.t ir.y-p^c.t hz.ty-^c ir.ty n.y nsw ir.hj.wy</i> (<i>n.y</i>) <i>bi.ty</i> <i>whm.w n.y bi.ty mh-ib n.y Hr m mz^c.t mh-ib n.y Hr m</i> <i>zh.t nhh mh-ib n.y Hr nb tz.wy mdw.t n.y zo n.y Inb.w(-hd) nhm m^{-c} hwr^c r Nhn r n.y nsw r n.y nsw hr hzs.t</i> <i>nb.t r n.y nsw m tz dr=f hz.wty m hz.t rhy.t hr.y-sštz</i> <i>mhw.t shm.w hr.y-sštz n.y pr-nsw hr.y-tp m tz r dr=f hs.y=f mr.y=f hsb.w bzk.w nb.w m tz r dr=f hn.w n.y nsw m tit=f dsr hrp wr.w sici Mz^c.t n nb=f sici Mz^c.t hr h ssz sz-idb.wy stn tz.wy ht n.y ity shrr hm=f m ch spss sz-idb.wy stn tz.wy ht n.y nty msw tzz.y hw hr wnm.y nsw</i> [B] <i>im.y-r z im.yw ht n.y ntr.nfr m wsh.t hb-sd im.y-r niw.t tzz.ty im.y.r hp.w n.y ntr.y tzz.ty szb tz.y.ty (szb) n.y p.t szy.ty szb tz.wy szb tz.y.ty izz.ty n.y rhy.t szb tz.y.ty szb tzz.ty y tzz.ty n.y rhy.t szb tzz.ty n.y ty tzz.ty n.y tzz.ty tzz.ty m.y tzz.ty tzz.ty n.y ty tzz.ty tzz.</i> |
| Tomb | Location no longer known. [A] <i>ir.y-p^c.t ir.y-p^c.t hz.ty-^c ir.ty n.y nsw ir.hj.wy</i> (<i>n.y</i>) <i>bi.ty</i> <i>whm.w n.y bi.ty ir.mj.ib n.y Hr m mz^c.t ir.mj.wy</i> (<i>n.y</i>) <i>bi.ty</i> <i>whm.w n.y bi.ty ir.mj.ib n.y Hr m mz^c.t ir.mj.wy</i> (<i>n.y</i>) <i>bi.ty</i> <i>whm.w n.y bi.ty ir.mj.ib n.y Hr m mz^c.t ir.mj.ib n.y Hr m</i> <i>sh.t nhj. ir.mj.ib n.y Hr nb tz.wy ir.mw ir.t ir.y nsw hr hz.s.t</i> <i>nhm m^{-c} hwr^c ir Nhjn ir n.y nsw ir n.y nsw hr hz.s.t</i> <i>nb.t ir n.y nsw m tz dr=f ir.y.y mw ir.t. thy.t ir.y-s.s.tz</i> <i>m.w.t shm.w ir.y-s.s.tz n.y pr-nsw ir.y.t. pm tz r dr=f ir.y.g.s.t</i> <i>m.y.t.shm.w ir.y.g.s.t.m.y pr-nsw ir.y.t.pm tz r dr=f ir.y.g.s.t</i> <i>m.y.g.f mr.y=f ir.y.g.f ir.y.g.s.t.m.y pr-nsw ir.y.t.pm tz r dr=f ir.y.g.s.t.</i> <i>m.y.g.f mr.y=f ir.y.g.f ir.y.g.s.t.m.y pr-nsw ir.g.g.g.f ir.y.g.s.t.g.g.g.g.g.g.g.g.g.g.g.g.g.g.g.g.g</i> |

| Date Items | <i>wr-hrp-hmww pry m pr Pth hm-ntr n.y W3d.ty Bik hm-ntr tp.y M3'.t hry-sšt; m hwt bl.ty hry-sšt; m hwt M3'.t hry-sšt; m hwt N.t hrp šnd.wt nb.wt stm n.y Pth sšm.w-hb n.y rs.y inb=f sšm.w tp-rd n.ty nb</i> 19th Dynasty, <i>temp.</i> Ramesses 11, second half. 11. Statues 1. Mit Rahineh, Mathaf Ramsis M02 = Mus. 33 = Exc. 2—granite naophorous statue 11. Architectural elements 1. Sak. 2003-R092—limestone column fragment (found by the Leiden expedition in shaft 99/1, south of the south exterior wall of the inner courtyard of the tomb of Horemheb, 046/USC) 2. Saqqara Magazine, excavation no. (?)—red granite pyramidion fragment 3. Saqqara Magazine, excavation no. (?)—quartzite pyramidion fragment 11. Cairo, Egyptian Museum JE 48845 = TN 14.4.24.4 Son of Pahemneter (158/USC). PM 111/2, 665–666; V, 43; PN 1, 114.20; KRI 111, 52–67; VI1, 109–110; Gräzer Ohara (2020), 50, 268–271, figs 47–48; Pasquali (2017), 575; Franzmeier (2014), 151–179; Raven et al. (201b), 58, no. 28, fig. on p. 59; Raedler (2004), 354–373 (esp. 363–364); Raue (1998), 340–351; Schneider (1996), 93 [NK 11], 94 [NK 15]; Van Dijk (1989b), 12; Altenmüller/Moussa (1974), 1–14, pl. 1; Schulz (1992), 69–70, cat. no. 014, figs 4–6; 90–91, cat. no. 026, pl. 10; Maystre (1992), 145–147 (docs 103–105); Moursi (1981), 321–329, pls 52–53. |
|---|---|
| 021/USC Tomb Title(s) | P3-sr Overseer of Builders of the King EES-Leiden expedition, 1980. [A] <i>im3h.y dd.w hsy.w ◆ hs.y </i>^c3 <i>n.y ntr nfr</i> [C] sš nsw [D] <i>im.y-r kd.w n.w nb t3.wy</i> |
| Date Items Comments Bibliography | [D] <i>UN.Y-F KA.W N.W ND B.WY</i> 19th Dynasty, <i>temp</i>. Ramesses II. IV. Stelae 1. London, British Museum EA 165 Brother of Tjunery (201/USC). PM III/2, 742; PN I, 117.12–13; <i>HTBM</i> 9, 28–29, pl. 24a; KRI III, 278–279; Martin (1985). |

| 022/USC Tomb Title(s) Date Bibliography | <i>P3-sr</i> Chief of Guardians of Records of the Army Cairo University expedition, 2013–2014. [B] wpw.ty nsw m h3s(.w)t nb(.wt) [C] hr.y s3w(.w) n.y sš.w mš^c ◆ hr.y s3w(.w) p3 mš^c 19th Dynasty, temp. Ramesses II, after year 30 / 20th Dynasty. PN I, 117.12–13; El-Aguizy (2022); (2020b) |
|---|---|
| 0 23/USC | Pn-'; (?) / Smn-t;.wy (?) ? / Priest of the Carrying-chair |
| Tomb | Tomb shaft 96/1, EES–Leiden expedition, 1996. |
| Title(s) | Smn-t3.wy: |
| () | $[\mathbf{E}]$ w ^c b kny.t |
| Date | Late 19th Dynasty, post-Merenptah, or 20th Dynasty. |
| Items | IV. Stelae |
| | 1. Saqqara Magazine, excavation no. Sak R 93–90 (unfin- ished and anepigraphic) |
| | v. Burial equipment |
| | Saqqara Magazine—9 wooden shabtis of Pena'a (excavation nos 96-58-60, 96-70-74); 3 for Sementawy (excavation nos 96-61, 96-64, 96-62); 3 for a lady Henut-pa-/// (excavation nos 96-66-68) Saqqara Magazine, excavation no. 96-84—wooden |
| | shabti-box for Pena'a |
| Bibliography | Raven (2005), 20, 76–77 [cat. 53, 54a–h, 55a–c, 56a–c], pls 4, 13, 80–81, 93–94, 100, 102; Van Walsem et al. (1999), 20, fig. 1; Raven et al. (1997), 73, 76, fig. 4, pl. 4.2 (stela repositioned). |
| 024/USC | Pr-3-(r)-nḥḥLector Priest of the Overseer of the TreasuryMaiay |
| Tomb | EES–Leiden expedition. |
| Title(s) | $[\mathbf{E}] \underline{h}r.y.\underline{h}b \ n.y \ im.y.r \ pr \ M^{c}izy$ |
| Date | Early 19th Dynasty. |
| Items | ıv. Stelae |
| Bibliography | Warsaw, Muzeum Narodwe (National Museum) 142294 <i>PN</i> I, 134.8; Raven (2001), 9; Raven (1997), 139–148; Van Dijk (1993), 80, fig. 12; Kołodko (1979), 26–32, fig. 15; Legrain (1894), 24–26, no. 65. |

| 025/USC | Pth-m-wiz Royal Butler |
|--------------|---|
| Tomb | Leiden expedition, 2007. |
| Title(s) | [A] $ir.y-p^{c}.t h_{3}.ty^{-c} \bullet wr m h=f \bullet mr.y n.y nb=f \bullet mrr.ty n.y nb$ |
| | $t_3.wy \diamond r shrr m t_3 r dr = f \diamond hr.t sšt_3 n.y w_3 d.ty \diamond hs.y '3 n.y ntr$ |
| | nfr ♦ smr w ^c .ty ♦ s <u>d</u> 3w.ty-bi.ty |
| | [B] wb; nsw w ^c b ^c .wy |
| Date | Late 18th Dynasty, temp. Akhenaten–Tutankhamun. |
| Items | 111. Architectural elements |
| | 1. Bologna, Museo Civico Archeologico EG 1891—pilaster |
| | 2. Cairo, Egyptian Museum JE 8383—doorjamb |
| Bibliography | PM 111/2, 751; PN I, 139.18; Raven (2020b); Pasquali (2017), 574; |
| | Raven et al. (2008–2009); (2006–2007), 19–39; Reinisch (1863). |
| 026/USC | <i>Ptḥ-m-wi</i> ; Overseer of Cattle of the King |
| Tomb | A. Mariette, 1859; 1860; Cairo University expedition, 2018. |
| Title(s) | $[A] ir.y-p^c.t \blacklozenge smr \ w^c.ty \blacklozenge s\underline{d}_3.wty-bi.ty$ |
| | $[\mathbf{B}] im.y-r \ ih.w \blacklozenge im.y-r \ ih.w \ wr \ m \ t_3 \ hw.t \ Wsr-m_3^c.t-R^c \ -stp.n-R^c$ |
| | m pr Imn ♦ im.y-r iḥ.w m t[ʒ] ḥw.t Wsr-mʒ ^c .t-R ^c -stp.n-R ^c m |
| | pr 'Imn ♦ ỉm.y-r ỉḥ.w n.w nb tȝ.wy ♦ ỉm.y-r pr-ḥḏ nbw n.y tȝ |
| | hw.t n.yt hh.w rnp.wt n.y nsw.t bl.ty Wsr-m3 ^c .t-R ^c -stp.n-R ^c m |
| | pr Imn m inb-ḥdַ.t |
| | [C] sš nsw ♦ sš nsw htp.w-nṯr n.w nṯr.w nb.w Šm ^c .w Tȝ-mḥ.w |
| Date | Early 19th Dynasty, <i>temp</i> . Ramesses 11. |
| Items | 111. Architectural elements |
| | Cairo, Egyptian Museum JE 8371 = CG 17109 = TN 7.11.24.3 —pyramidion |
| Comments | Mariette also recorded a text on an "unidentified object". |
| Bibliography | РМ III/2, 770, 775; V, 47; <i>PN</i> I, 139.18; El-Aguizy (2022); Pasquali |
| | (2017), 568; Staring (2016a); (2014–2015), 53–55; 60–61, no. 11; 65, |
| | no. 1; 69–70, no. 2; Myśliwiec (1978), 139–145, figs 1–4, pls 36– |
| | 37; Petrie (1902), 31, 45, pls 65.2–4, 67 [top]; Mariette (1872), 20, |
| | pl. 62c; Devéria photograph (1859), Musée d'Orsay PHO 1986 144 |
| | 64, MS 178 129. |
| 027/USC | <i>Ptḥ-ms(.w)</i> Mayor of Memphis |
| Tomb | A. Mariette, 1859; Cairo University expedition, 2010. |
| Title(s) | [A] $\mathfrak{h} n.y nb=f \blacklozenge \mathfrak{i} r.y-p^{\mathfrak{c}}t h\mathfrak{k} \mathfrak{k} t\mathfrak{y}-\mathfrak{c} \blacklozenge \mathfrak{i} r.y-rd.wy=f \blacklozenge \mathfrak{i} r.ty n.y nsw$ |
| | ٢nḥ.wy bỉ.ty ♦ ỉr.ty n.y nsw m pr Ptḥ ♦ ٢k̥ȝ ns mỉ.tyt n.yt mh̥ȝ.t |
| | ♦ w ^c mnḥ n.y nṯr nfr ♦ bỉ.t=f ỉķr dỉ mrw.t=f ♦ mr.y nb tȝ.wy |
| | ♦ mrw.ty '3 n.y nṯr nfr ♦ mḥ-ib '3 n.y nṯr nfr ♦ [ns/r] shrr |

 $m \not Hw.t-k_3-Pth \diamond \dot{h}^{cc}.tw [n.y \ sdm] hrw=f \diamond \dot{h}r.y-tp \ wr.w \ m$ $inb(.w)-\dot{h}d \diamond \dot{h}r[.y-tp \ m] \dot{s}ny.t \diamond \dot{h}rp \ rs-tp \ n(.y) \ nb \ t_3.wy \diamond$ $smr \ w^c.ty \diamond sr \diamond sd_3.wty-bi.ty$

- [B] im.y-r /// ♦ im.y-r pr ♦ im.y-r pr wr ♦ im.y-r pr wr m pr Pth ♦ im.y-r pr m [t₃] hw.t R^c-ms-s(w) mr.y-Imn m pr Pth ♦ im.y-r pr wr m t₃ hw.t R^c-ms-s(w) mr.y-Imn m pr Pth ♦ im.y-r pr wr n.y Pth ♦ im.y-r pr m hw.t ntr 3h-Sthy-mr-n-Pth m pr Pth ♦ im.y-r pr (n.y) Pth ♦ im.y-r pr n.y pr Pth h₃ Inb.w Pth ♦ im.yr pr n.y nb m³c.t ♦ im.y-r pr-hd ♦ im.y-r pr-hd n.y nb m³c.t ♦ im.y-r šnw.ty ♦ im.y-r šnw.ty n.y nb m³c.t ♦ im.y-r šnw.ty n.y nb nhh ♦ h₃.ty-^c wr ♦ h₃.ty-^c wr m inb(.w) hd ♦ h₃.ty-^c h₃ Inb.w n.w Pth
- [C] $s \check{s} n s w \blacklozenge s \check{s} n s w m ; mr.y=f$
- **[D]** im.y- rms^{c} $wrmprPth \bullet im.y$ - $rms^{c}mprPth \bullet im.y$ - $rk_{3}.t \bullet im.y$ - $rk_{3}.tmmn.wnbn.ynbt_{3}.wy(?) \bullet im.y$ - $rk_{3}.tmmn.wnbn.ynsw \bullet im.y$ - $rk_{3}.tmmn.wnbn.yhm=f \bullet im.y$ - $rk_{3}.tmmn.wnbn.yhm=f \bullet im.y$ - $rk_{3}.tmmn.wnbn.yhm=f \bullet im.y$ - $rk_{3}.tmmn.wnbn.yhm=f mhwt-k_{3}-Pth$
- [E] mrr.ty '; n.y ntr.w nb.w Inb(.w)-hd ♦ hr.y-sšt; n.y hw.t Pth
- [?] /// n(.w) nb ms^c.t \checkmark /// m pr [Pth]
- 19th Dynasty, temp. Seti 1-early Ramesses 11.

1. Reliefs

Date

Items

- **1.** Cairo, Egyptian Museum JE 4873 = TN 14.6.24.28
- 2. Cairo, Egyptian Museum JE 4874 = TN 14.6.24.27
- **3.** Sharm el-Sheikh Museum inv. no. unknown (previously Cairo, Egyptian Museum JE 4875 = 14.6.24.30)
- 4. Florence, Museo Egizio 2557
- 5. Leiden, Rijksmuseum van Oudheden AP 54
- 6. Frankfurt, Liebieghaus IN 1643
- 7. Cairo, Egyptian Museum TN 25.6.24.6
- 8. Durham (US), Nasher Museum of Art at Duke University, 1984.2.3
- 9. 'Mur Rhoné' (photo T. Devéria, 1859; now lost)
- 'Block from Giza' (seen by Lepsius, 1843; present location unknown)
- 11. 'Devéria-doorway' (photo T. Devéria, 1859; now lost)

11. Statues

- 1. Baltimore, Walters Art Museum 22.106
- 2. Tokyo, Matsuoka Museum of Art 568
- 3. Leiden, Rijksmuseum van Oudheden AST 7

- 4. Leiden, Rijksmuseum van Oudheden AST 8
- 5. Cairo, Egyptian Museum JE 41532
- 6. London, British Museum EA 1119

111. Architectural elements

- 1. Leiden, Rijksmuseum van Oudheden AP 51a—djed pillar
- 2. Leiden, Rijksmuseum van Oudheden AP 51b—*djed* pillar
- 3. Leiden, Rijksmuseum van Oudheden AP 51c—*djed* pillar
- 4. Leiden, Rijksmuseum van Oudheden AP 51d—*djed* pillar
- **5.** Cairo, Egyptian Museum JE 40000—papyriform column (from monastery of Apa Jeremias)
- 6. Pyramidion (seen by Lepsius with the art dealer S. Fernandez at Cairo, 1842)
- 7. Berlin, Ägyptische Museum 1631—pyramid panel
- 8. Berlin, Ägyptische Museum 1632—pyramid panel

ıv. Stelae

- 1. Notebook H.O. Lange (seen with an art dealer at Kafr el-Haram, Giza, 1899–1900)
- Berlin, Ägyptisches Museum 19718 (between 1945 and 2015 in Ann Arbor, Kelsey Museum of Archaeology 1981.4.4)

v. Burial equipment

- 1. Compiègne, Musée Antoine Vivenel inv. L. 496—sarcophagus fragment
- 2. Cairo, Egyptian Museum JE 4461 = CG 46564—shabti
- 3. Cairo, Egyptian Museum JE 4462 = CG 47181—shabti

v11. Varia

- 4. Cairo, Egyptian Museum JE 4103—*tyet* amulet
- 5. Cairo, Egyptian Museum JE 4104—head of a snake
- 6. Cairo, Egyptian Museum JE 4105 = CG 12018—ovoid bead
- 7. Cairo, Egyptian Museum JE 4106 = CG 5426—*djed* amulet
- 8. Cairo, Egyptian Museum JE 4494—ring with fayence bezel

v111. Extra-sepulchral

- **1.** Paris, Musée du Louvre IM 5269 = N 421—stela from Serapeum, *tombe isolée* G–H = C8, *temp*. Ramesses II
- Paris, Musée du Louvre SH 213 = AF 12824 = IM 2870 = S 1441—shabti from Serapeum, *tombe isolée* G–H = C8, *temp*. Ramesses II

Bibliography PM 111/2, 713–715, 784; PN I, 140.9; KRI 111, 171–180; VII, 112– 113, 180; LD Text, I, 15; Pasquali (2017), 566, 575–576; El-Aguizy

(2022); (2017); Giovetti/Picchi (2015), cat. v.55–57; Staring (2015a); (2014); Greco (2011b), 195–204; Van Dijk (1989a), 47– 54; Berlandini (1982), 85–103; Martin (1995), 6, nos 4–6; Roeder (1924), 217, 308; Maspero (1915), 180, no. 652.A; Quibell (1912), pl. 86.1–2; Reisner (1907), 30, 100, pl. 7.

028/USC *My*; Overseer of the Treasury

Tomb. No. LS 27, C.R. Lepsius, 1843; EES–Leiden expedition, 1986.

- Title(s)
- [A] im.y- $ib n.y [nsw] \bullet im.y$ - $ib Hr m pr=f \bullet [iri m]rr(.w) hm=f$ ♦ iri.n nb t3.wy k3=f ♦ iri [s]hrr n.y nb t3.wy ♦ ir.y-p'.t h3.ty-^c ♦ *ir.tv* n.*v* nsw /// ♦ ^c₃ m pr nsw ♦ [^c₃] m hsw [m Stp]-s₃ f.w.s ♦ fk.w r fh r=fhr m3f.t r sgrh t3.wy n nb=f ♦ wf mnh ibn.y ity \blacklozenge wr m i3.t=f \blacklozenge [wr?] mr.wt m-b3h hm=f \blacklozenge wr m-h3.t rhy.t ♦ whm.w n.y bi.ty ♦ pr /// ♦ mn hsw m stp-s3 ^c.w.s. ♦ $[mnh shr.w] = f hr ib [nsw] \diamond mnh = f [n ib nb] = f \diamond [mr.y nb]$ $t_3.wy$] $hr shr.w[=f] \blacklozenge mr.y [n.y] nb t_3.wy \blacklozenge mrw/mrr n(.y) nb$ t_{3} .wy hr $bit=f \blacklozenge mh-ib [n.y nsw] \blacklozenge mh-ib Hr [m] h \blacklozenge msw=f$ $hr.y-tp rhy.t \blacklozenge r n.y nsw \blacklozenge r [n.y nsw (?) ... dd].tw.n=f imnw$ \bullet r hm[=f] \bullet r shrr m t; r dr=f \bullet hr tw hr in=f nb \bullet hr.y $shr.w[=f]_{3h}hr[lb]=f \blacklozenge hr.y-sšt_3n.y pr-nsw \blacklozenge hs.y n.y ntr nfr$ ♦ htm nb n.v nsw hr db^c.wt=f ♦ s₃w n.y bⁱ.ty ♦ smⁱ /// ♦ smr $w'.ty \diamond s'; n.y nsw \diamond [srwh?] = f nb t; wy ir df; f \diamond shnt i; wt$ ♦ shnt n.y bi.ty ♦ sd3.wty-bi.ty ♦ šs3 wn-hr m k3.t nb.t ♦ tm mhy(.w) hr rdy(.t) m hr=f \blacklozenge try-hw hr wnm.y n.y nsw \blacklozenge ts tr *shr*.*w*[=*f*] ♦ /// *ikr n nb*=*f* ♦ /// *wrw*(?) ♦ /// *n*.*y pr*-*nsw* ♦ /// $n(.y) nb = f \land /// hr sp ///$
- [B] im.y-r pr ♦ im.y-r pr-hd ♦ im.y-r pr-hd n.y nb t3.wy ♦ im.y-r pr-hd n.y hd-nbw ♦ im.y-r pr.wy nbw ♦ im.y-r pr.wy nbw hd ♦ im.y-r pr.wy-hd ♦ [im.y-r pr].wy hd-nbw ♦ hr.y-tp n.y t3 r-dr=f ♦ hrp idb.wy
- [C] $s \check{s} n s w \blacklozenge s \check{s} n s w m \check{s} \' h s \check{s} n s w m \check{s} \' m r. y = f$
- [D] im.y-r hmw.w nb.w n.w nsw ♦ im.y-r k3.t m S.t-nhh ♦ im.y-r k3.t [m] mn.w [nb n.y hm]=f ♦ im.y-r k3.t nb.t [m] S.t-r-nhh ♦ im.y-r k3.t nb.t n.t nsw ♦ s3b ^cd-mr
- [E] w^cb^c.wy iy n<u>t</u>r ⟨r⟩ htp hr /// ♦ w^cb^c.wy hr [k₃p] sn<u>t</u>r ♦ hr.y-sšt; pr nwb m r-pr n<u>t</u>r.w nb.w ♦ sšm.w-hb ♦ sšm.w-hb n.y Imn ♦ [sšm.w-]hb n.y Imn [m ip.t-rsy.t?] ♦ sšm.w-hb n.y [nb] n<u>t</u>r.w

Date Late 18th Dynasty, *temp*. Tutankhamun–Horemheb.

Items I. Reliefs

- 1. Baltimore, Walters Art Museum 22.86
- 2. Berlin, Ägyptisches Museum 2088
- 3. Berlin, Ägyptisches Museum 2089
- 4. Cairo, Egyptian Museum JE 43274
- 5. Cairo, Egyptian Museum TN 19.6.24.1
- 6. Cairo, Egyptian Museum TN 19.6.24.13
- 7. Frankfurt, Liebieghaus St.P. 425
- 8. Hamburg, Museum für Kunst und Gewerbe 1924.123
- 9. Leiden, Rijksmuseum van Oudheden F 1993/8.1
- New York, Memorial Art gallery, University of Rochester 42.55
- 11. Toronto, Royal Ontario Museum 955.79.1

11. Statues

- Leiden, Rijksmuseum van Oudheden AST 1—statue of Maya
- 2. Leiden, Rijksmuseum van Oudheden AST 2—statue of Meryt
- 3. Leiden, Rijksmuseum van Oudheden AST 3-dyad

111. Architectural elements

- 1. Cairo, Egyptian Museum JE 43272—door jamb
- 2. Cairo, Egyptian Museum JE 43273—door jamb
- 3. Cairo, Egyptian Museum JE 19.6.24.10—door jamb
- 4. Leiden, Rijksmuseum van Oudheden AP 55—pyramid panel
- 5. Marsa Matruh Archaeological Museum (inv. no. unknown)—pyramid panel

v11. Varia

- 1. Paris, Musée du Louvre N 1538—cubit rod
- Bibliography PM 111/2, 661–663, pl. 66; *PN* I, 146.7; L*D Text*, I, 182–184; pls 111.240–241; Martin (2012); (1987a), 9–10, cat. 7–9, pl. 3; Raven (2001); Graefe (1975), 187–220; Quibell (1912).

| 029/USC | $M\gamma$? |
|--------------|---|
| Tomb. No. | Cairo University expedition, 2006. |
| Title(s) | ? |
| Date | 'Ramesside' (late-19th / 20th Dynasty?). |
| Comments | Tomb not fully excavated. |
| Bibliography | <i>PN</i> I, 146.10; El-Aguizy (2007a), 44. |

| 030/USC | <i>Nb-nfr & M^chw</i> Chief Steward of Ptah | |
|--------------|---|--|
| Tomb | ST 218, Cairo University expedition, 1984–1988. | |
| Title(s) | Mahu: | |
| | [A] <i>ir.y-rd.wy n.y nb t3.wy</i> ♦ <i>hs.y</i> 3 <i>n.y ntr nfr</i> [B] <i>im.y-r pr</i> ♦ <i>im.y-r pr wr</i> ♦ <i>im.y-r pr m</i> [<i>t3</i>] <i>hw.t R^c-ms-sw</i> | |
| | [1] $[1]$ | |
| | $m/n.y$ hw.t ity \blacklozenge im.y-r pr n.y Pth \blacklozenge im.y-r pr.wy-hd n.y hd- | |
| | nbw n.y Pth ♦ im.y-r pr-hd n.y Pth ♦ im.y-r pr-hd n.y nfr-hr | |
| | ♦ im.y-r šnw.ty n.y nb m3 ^c .t ♦ wpw.ty nsw r t3 hty.w ♦ wpw.ty | |
| | nsw hr h3s.wt nb.wt | |
| | [C] $s \check{s} n s w \blacklozenge s \check{s} n s w m \mathfrak{s}^{c} m \mathfrak{r} \mathfrak{s} \mathfrak{s} f \blacklozenge s \check{s} n s \mathfrak{s} m \mathfrak{r} \mathfrak{s} \mathfrak{r} \mathfrak{s} \mathfrak{s} \mathfrak{s} \mathfrak{s} \mathfrak{s} \mathfrak{s} \mathfrak{s} s$ | |
| | Nebnefer: | |
| | [A] $p_3 hs.y /// \diamond hs.y ' n.y nb t_3.wy \diamond shm i_3t nb$ | |
| | [B] $im.y-r pr \diamond im.y-r pr wr n.y pr Pth \diamond im.y-r pr wr n.y nb M3c.t$ | |
| | ♦ [im.y-r pr m t; hw.t] R ^c -ms-sw mr.y-Imn m pr Pth ♦ im.y-r pr-hd nbw ♦ im.y-r htm ♦ im.y-r htm n.y p; w;d-wr ♦ im.y- | |
| | $r \sin w.ty \neq im.y-r \sin w.ty m hw.t Pth \neq im.y-r \sin w.ty n.y Pth \blacklozenge$ | |
| | wpw.ty nsw | |
| | [C] sš nsw \blacklozenge sš nsw m ³ mr.y=f \blacklozenge sš nsw mr.y nb t ³ .wy | |
| | [E] drp n <u>t</u> r.w | |
| Date | 19th Dynasty, temp. Ramesses 11. | |
| Items | ı. Reliefs | |
| | 1. Saqqara Magazine—relief-decorated block fragment, | |
| | found in shaft K, due east of the pylon of the tomb of Maya | |
| | by the EES–Leiden expedition on 7.2.1988, unpublished (info: field notebook J. van Dijk) | |
| Comments | The tomb is shared by Mahu and his father Nebnefer, and it was | |
| comments | designed as a dual tomb. | |
| Bibliography | <i>PN</i> I, 163.24–25; Staring (in press, a); El-Aguizy (2015), 203–217; | |
| 017 | Gohary (2010), 159–163; (2009); Vandersleyen (2010), 7–8; Taw- | |
| | fik (1991), 407, fig. 1, pl. 60b. | |
| 031/USC | <i>Mry-M3^c.t</i> Controller of the Divine Offerings | |
| Tomb | Chapel 2010/26, Leiden expedition, 2010. | |
| Title(s) | [B] [sš] hrp htp.w n.w ntr | |
| | [C] sš | |
| Date | Late Ramesside, after year 30 of Ramesses 11. | |
| Items | IV. Stelae | |
| | 1. Saqqara Magazine, excavation no. SAK 2013 R-26—stela | |
| | fragment, top | |

| Bibliography | <i>PN</i> I, 160.19; Raven (2020b), 64–67, figs 111.32–33; Raven et al. (2011a), 8–9, figs 1, 6. |
|--|--|
| 032/USC Tomb Title(s) | Mr.y-(ty-)N.t / Mr.y-R^c Steward of the Temple of the Aten H9, A. Mariette, 1850; Leiden expedition, 2001. [B] <i>im.y-r pr</i> ♦ <i>im.y-r pr n.y pr itn</i> ♦ <i>im.y-r pr n.y pr itn m Mn-nfr</i> [C] sš n.y pr itn m 3h.t-itn m Mn-nfr ♦ sš nsw |
| | [D] <i>im.y-r k3.t nsw</i> [E] wr m3.w n.y p3 Itn ♦ wr m3.w n.y p3 Itn m pr Itn ♦ hm-ntr tp.y m hw.t N.t |
| Date Items | Late 18th Dynasty, <i>temp</i> . Akhenaten–Tutankhamun. I. Reliefs |
| | Berlin, Ägyptisches Museum 2070 Berlin, Ägyptisches Museum 12694 Chicago, Oriental Institute Museum 10595 New York, Metropolitan Museum of Art 21.2.25 Present location unknown—A. Mariette: 3 relief-decorated blocks Private collection Saqqara Magazine (?)—relief-block found by the SCA expedition Saqqara Magazine, excavation no. SAK 2015/R20 Frankfurt, Liebieghaus 270 |
| Bibliography | Statues Cairo, Egyptian Museum JE 99076—dyad found <i>in situ</i>, south-west chapel of the tomb PM 111/2, 666; <i>PN</i> I, 162.1/160.23; Van Dijk (2019); Raven/Van Walsem (2014); Pasquali (2011), nos B.15, B.56; El-Ghandour (1997a), 12, pls 2, 11; Martin (1987a), 15–16 [25], pl. 9; Löhr (1975), 173–176; Mariette (1885), 449. |
| 033/USC Tomb. No. Title(s) Date Bibliography | Nb-mḥy.t General ST 7, Cairo University expedition 1984–1988. [C] sš nsw [F] m.y-r mš^c 19th Dynasty, temp. Ramesses II. PN I, 185.7; Tawfik (1991), 405, fig. 1. |

| 320 | CATALOUGE OF NEW KINGDOM TOMBS AT SAQQARA |
|------------------|--|
| 0 3 4/USC | <i>Nfr-rnp.t</i> Vizier, High Priest of Ptah |
| Tomb | st 0, Cairo University expedition, 1977. |
| Title(s) | [A] <i>iri.w M</i> 3 ^c .t ♦ <i>ir.y-p^c.t</i> ♦ <i>ir.y-p^c.t h</i> 3.ty- ^c ♦ <i>ir.y-p^c.t hr.y-tp t</i> 3.wy ♦ |
| () | <i>ir.ty</i> /// \blacklozenge mr.y wr b ₃ n <u>t</u> r(y) \blacklozenge r Nhn \blacklozenge hr.y-tp t ₃ .wy \blacklozenge <u>t</u> ₃ y-hw |
| | hr wmn.y (n.y) nsw |
| | [B] $im.y-r$ $niw.t$ $\underline{t}_{3}.ty \blacklozenge s_{3}b \blacklozenge s_{3}b$ $\underline{t}_{3}.ty / \underline{t}_{3}.ty$ $\underline{s}_{3}b \blacklozenge \underline{t}_{3}.ty$ |
| | $\begin{bmatrix} E \end{bmatrix} it -ntr \blacklozenge [it -ntr] mry \ ntr \blacklozenge [im.y - r \ hm.w - ntr \ n.w \ ntr.w \ nb.w$ |
| | \check{Sm} . $Mh.w \blacklozenge wr-hrp-hmw.w n.w Pth \blacklozenge hm-ntr M_3$. $t \blacklozenge hr.y$ - |
| | sšt; m $p.t$ t ; dw ; $t \neq hr.y$ -sšt; m $h\underline{d}$ $Gbb \neq hrp$ $šnd.wt$ $nb.wt \neq$ |
| | sign the example of a_{ij} is a sign that a_{ij} |
| | hb n.y Imn ♦ stm n.y Pth |
| Date | 19th Dynasty, <i>temp</i> . Ramesses 11, end 6th decade. |
| Items | II. Statues |
| | 1. Cairo, Egyptian Museum JE $18559 = CG 713$ —block statue |
| | Cairo, Egyptian Museum CG 1034—block statue with a |
| | naos of Ptah |
| | 3. Berlin, Ägyptisches Museum 2290—naos |
| | In situ in the tomb—kneeling naophorous statue with a |
| | naos of Ptah |
| | 5. London, British Museum EA 909—standard bearer statue |
| | (provenance unknown; ex-coll. Rustafjaell) |
| | III. Architectural elements |
| | 1. Liverpool, World Museum M11015—pyramidion |
| | 2. New York, Private collection (Mr. and Mrs. Jack A. Joseph- |
| | son Collection)—panel of a column |
| | v. Burial equipment |
| | 1. Florence, Museo Archeologico 4542—shabti (prove- |
| | nance unknown) |
| | 2. Florence, Museo Archeologico 1812—shabti (provenance |
| | unknown) |
| | v1. Offering tables |
| | 1. London, British Museum EA 108—black granite libation |
| | trough |
| | VII. Varia |
| | 1. Collection Amherst—plaque |
| | 2. London, British Museum EA 4104—plaque |
| Bibliography | РМ III/2, 706–707; <i>PN</i> I, 197.18; <i>НТВМ</i> 9, 16 f., pls 13, 13А; К <i>RI</i> III, |
| - - - | 47–51; Van Dijk (2018); (1983), 52; Pasquali (2017), 571; Leblanc |
| | (2012), 87, with n. 14; Nouh (2010), 117–126; El-Aguizy (2007a), |
| | 41–50; Raedler (2004), 386–397; Maystre (1992), 156–157, docs |
| | |

CATALOGUE OF NEW KINGDOM TOMBS AT SAQQARA

| 147–154; Tawfik (1991), 404, fig. 1, pls 56, 57a; Martin (1987a), 32, |
|---|
| no. 78, pl. 27; Borchardt (1934), 33; (1930), 50–51, pl. 132; New- |
| berry (1906), 182, no. 24, pl. 35; Gatty (1877), 29, no. 151. |

| 035/USC | <i>Nfr-rnp.t</i> Vizier, High Priest of Ptah |
|-----------------|--|
| Tomb | s_{TO} (?), Cairo University expedition, 1977. |
| Title(s) | $[A] ir.y-p^c.t \ ha.ty-c$ |
| fille(s) | |
| | [B] <i>im.y-r niw.t <u>t</u>3.ty</i> |
| D . | [E] wr-hrp-hmw.w |
| Date | 20th Dynasty, <i>temp</i> . Ramesses IV. |
| Items | II. Statues |
| | 1. Leiden, Rijksmuseum van Oudheden AST 16—naophor- ous statue |
| Comments | PM III/2, 707: incorrectly attributed to the homomymous offi- |
| | cial who held the same title in the late reign of Ramesses II, ST O |
| | (034/USC). |
| Bibliography | PM II1/2, 707; <i>PN</i> I, 197.18; K <i>RI</i> VI, 78; Soliman (2019–2020), 11–12; |
| | Van Dijk (2018); (1993), 120 with n. 24; Raedler (2004), 386–397; |
| | Christophe (1956), 28–37; Boeser (1912), 7–8. |
| | I (357) - 31) - (37) - (37) |
| 0 36/USC | <i>Nfr-ḥtp</i> Chamberlain of the King |
| Tomb | ST 103, Cairo University expedition, 1984–1988. |
| Title(s) | [A] <u>t</u> ʒy-hw hr wnm.y n.y nsw |
| | [B] <i>im.y-r hnt n.y nb t3.wy</i> |
| Date | 19th Dynasty, <i>temp</i> . Ramesses 11. |
| Bibliography | <i>PN</i> 1, 198.14; Tawfik (1991), 405, fig. 1, pl. 57c, 59b. |
| | |
| 037/USC | Nn-n3-m-di-Imn Head of Sandal Makers |
| Tomb | EES–Leiden expedition, 1981. |
| Title(s) | $[\mathbf{D}] \underline{hr.y} \ \underline{t} b.w$ |
| Date | Ramesside, 19th Dynasty. |
| Items | IV. Stelae |
| | 1. Saqqara Magazine excavation no. unknown |
| Bibliography | Martin (1985), 19 [xiv], pl. 27. |
| | |
| 038/USC | <i>Ry</i> Chief of Bowmen and Overseer of Horses |
| Tomb | Leiden expedition, 2013. |
| Title(s) | [A] $ir.y-p^{\circ}.t \diamond h_{3}.ty-{}^{\circ} \diamond h_{5}.y n.y ntr nfr \diamond htm.ty-bi.ty \diamond smr w^{\circ}.ty$ |
| | $[C] [sš nsw] ms^{c} mr(.y) = f$ |
| | $[F] im.y-r \ ssm.(w)t \ \bullet \ hr.y-p \ d.t \ \bullet \ s_3b \ n(.y) \ mnfy(.t)$ |
| | |

| Date Items | Late 18th Dynasty, <i>temp</i>. Tutankhamun. I. Reliefs 1. Berlin, Ägyptisches Museum 7275 2. Berlin, Ägyptisches Museum 7277 3. Berlin, Ägyptisches Museum 7278 4. New York, Brooklyn Museum 37.39E 5. Jerusalem, Studium Biblicum Franciscanum Museum CTS-SB-06202 |
|---------------|--|
| | Saqqara, Leiden expedition excavation no. R94–78 Saqqara Leiden expedition excavation no. 2013-R35 |
| | III. Architectural elements |
| | 1. Cairo, Egyptian Museum JE 14975 = JE 48840 = SR 13738— pyramidion |
| | IV. Stelae |
| | 1. Berlin, Ägyptisches Museum 7290 |
| Bibliography | New York, Brooklyn Museum 37.46E PM 111/2, 715–716; <i>PN</i> I, 216.29; Raven/Staring (forthcoming); |
| ыоподгарну | Raven (2012–2013); Staring (2020); (2019); Pasquali (2017), 570; Martin (1987a), 20–21, no. 42, pl. 15; no. 45, pl. 14; Piccirillo (1983), 79, with fig; Rammant-Peeters (1983), 24–25, doc. 21, pl. 16.43; James (1974), 175–176, pl. 85, no. 431; 178, pl. 87, no. 435; Roeder (1924), 181, 198; Mariette (1880), 558–559, no. 1432. |
| 039/USC | <i>R^c-ms</i> (. <i>w</i>) Deputy of the Army |
| Tomb | EES–Leiden expedition, 1986. |
| Title(s) | [A] nfr bi.t ♦ hs.y n.y nsw hr bi.t=f nfr.t ♦ hs.y n.y ntr nfr ♦ gr m3^c [C] sš nsw ♦ sš nsw m3^c mr.y=f [E] hm-ntr [F] idn.w n.y p3 mš^c ♦ hr.y-pd.t n.y p3 mš^c ♦ hr.y-pd.t n.y nb t3.wy |
| Date | Late 18th Dynasty, <i>temp</i> . Tutankhamun–Horemheb. |
| Items | I. Reliefs |
| | Saqqara Magazine, excavation no. SAK 2009-R23 (fragment) IV. Stelae |
| | 1. Berlin, Ägyptisches Museum 7306 |
| | 2. Saqqara Magazine, excavation no. 86-S90 [cat. 5] |
| Bibliography | 3. Saqqara Magazine, excavation no. (?) PM 111/2, 733; PN 1, 218.3; Martin (2001); Roeder (1924), 131–133. |

| 040/USC Tomb Title(s) | <i>R^c-ms-sw-nḫt(.w)</i> Royal Scribe st 107, Cairo University expedition, 1984–1988. [C] sš nsw |
|-----------------------------|--|
| Date | 19th Dynasty, <i>temp</i> . Ramesses 11. |
| Bibliography | <i>PN</i> 1, 219.3; Tawfik (1991), 406, fig. 1, pl. 58b. |
| 041/USC | <i>Rti</i> ; Chief Singer of Ptah-Lord-of-Truth |
| Tomb | EES–Leiden expedition, 1981. |
| Title(s) | [E] $im.y$ -r $hsw.w$ nb $ms^c.t \blacklozenge hr.y$ $hs.ww$ Pth nb $ms^c.t \blacklozenge hs.w$ n.y Pth nb $[ms^c.t]$ |
| Date | 19th Dynasty. |
| Items | v. Burial equipment |
| | Leiden, Rijksmuseum van Oudheden F 1987/3.3—shabti fragment |
| Bibliography | <i>PN</i> I, 220.7; Martin (1985). |
| 042/USC | <i>R^ci₂ / R^c-msw</i> Overseer of the Royal Household of Memphis |
| Tomb | LS 28, C.R. Lepsius, 1843; EES–Leiden expedition, 1994. |
| Title(s) | [A] $t_{3y}-hw hr wnm.y (n.y) nsw$ |
| | [B] $im.y-r$ $ip.t$ nsw \blacklozenge $im.y-r$ $ip.t$ nsw $n.yt$ $(pr-hnr.t m)$ $Mn-nfr$ \blacklozenge |
| | ỉm.y-r ỉp.t nsw n.yt (pr.w-ḥnr.t m) Ḥw.t-kȝ-Ptḥ |
| | [C] sš nsw ♦ sš nsw m³ ^c mr.y=f |
| | [F] $im.y$ -r ssm.t (n.yt $Hw.t$ -k3-Pth) \blacklozenge $ir.y$ -pd.t n.y nb t3.wy \blacklozenge $hr.y$ ih.w |
| Date | Early 19th Dynasty, <i>temp</i> . Seti 1. |
| Items | ıv. Stelae |
| | 1. Berlin, Ägyptisches Museum 7270 |
| | 2. Berlin, Ägyptisches Museum 7271 |
| Comments | Son of Pay (017/USC); enlarged his father's tomb, and used it for |
| | his burial. |
| Bibliography | РМ III/2, 663–664, pl. 66; <i>PN</i> I, 220.7/218.3; L <i>D Text</i> , I, 184; Raven |
| | (2005). |
| 043/USC | <i>R</i> ^c . <i>y</i> Great Steward of the King |
| Tomb | New Kingdom shaft no. 4; SCA expedition, 1996. |
| Title(s) | [B] <i>im.y-r pr wr n.y nsw.t</i> ♦ <i>im.y-r šnw.ty</i> |
| | $[C] sš nsw \bullet ss nsw m3^{r} mr.y=f$ |
| Date | 19th Dynasty. |

| Items | v. Burial equipment |
|--------------|---|
| | 1. Saqqara magazine (?)—sarcophagus (reused: 18th Dynas- |
| | ty) |
| | 2. Saqqara magazine (?)—'sledge' sarcophagus |
| | VIII. Extra-sepulchral |
| | 1. Dublin, National Museum 1908.514—statue fragment |
| | (from Memphis) |
| Bibliography | РМ III/2, 833; <i>PN</i> I, 220.9; El-Ghandour (1997а), 10–11; (1997b), |
| | 49–53, pls 66–74; Petrie (1909), 8, pl. 19. |
| 044/USC | <i>H3.t-i3y</i> First Prophet of the Moon |
| Tomb | H9, A. Mariette, 1850; Leiden expedition, 2001. |
| Title(s) | [A] $ir.y-p^c.t$ $h_3.ty-c^* \bullet smr$ w ^c .ty \bullet s <u>d</u> 3.wty-bi.ty |
| | [C] $s \check{s} n s w \blacklozenge s \check{s} n s w m \check{s} m r y = f \blacklozenge s \check{s} n s w h r y - t p \blacklozenge s \check{s} \check{s} \cdot t \blacklozenge s \check{s} \check{s} \cdot t$ |
| | n.yt nb t3.wy |
| | [E] ḥm-nṯr tp.y n.y ỉ⁰ḥ ♦ ḥr.y-ḥb ḥr.y-tp |
| Date | Late 18th/early 19th Dynasty. |
| Bibliography | <i>PN</i> I, 233.2; Raven/Van Walsem (2014), 53–56, 78–80, 127–130, |
| | scenes 3 and 32. |
| 045/USC | <i>Hy-nfr</i> Overseer of the <i>htm</i> of the <i>w3d-wr</i> |
| Tomb | ST 217, Cairo University expedition, 1984–1988. |
| Title(s) | [B] $im.y-r$ $htm \\left im.y-r$ $htm n.y p_3 w_3d$ -wr |
| | [C] sš nsw |
| Date | 19th Dynasty, <i>temp</i> . Ramesses 11. |
| Bibliography | <i>PN</i> I, 233.25; Nouh (2015); El-Aguizy (2015), 1–16; (2007a), 41–50; |
| | Gohary (2010), 159–163; (2009); Tawfik (1991), 407, fig. 1, pl. 60b; |
| | Goldscheider (1967), no. 10, pl. 10. |
| 046/USC | <i>Hr-m-hb</i> Commander-in-chief of the Army; Regent |
| Tomb | G. d'Anastasi, early 1820s; A. Mariette 1858–1859; EES–Leiden |
| | expedition, 1975. |
| Title(s) | [A] $im.y-ib(n.y)$ $nb=fr-tpr=f \bullet im.y-ibn.y$ nsw m s.t $nb.t \bullet im.y-ibn.y$ |
| | $ib n.y Hr m h=f \neq im.y-ib n.y /// \neq im.y-ib isw.t h \neq im.y-r$ |
| | i3w.t (nb.t) Šm ^c .w T3-mh.w ♦ ir.y-rd.wy nb=f hr pri hrw pn |
| | n.y sm3 Stt.yw 🜢 ir.ty n.y nsw im.y-ht idb.wy 🔶 ir.ty n.y nsw |
| | m sšm t3.wy m smn hpw ỉdb.wy ♦ ỉdn.w n.y nsw ♦ ỉdn.w n.y |
| | nsw m s.t nb.t \diamond idn.w n.y nsw m t; r-dr=f \diamond idn.w n.y hm=f |
| | |
| | 'š; sp.w m nbw n.w $hs.wt \diamond w' \diamond w' [hr] hw=f \diamond wr wr.w \diamond wr$ |

| | wr.w n.w smr.w \blacklozenge wr m i3.wt=f \blacklozenge wr mr.wt hr nb=f \blacklozenge whm.w r bi.ty m smr.w \blacklozenge whm.w r bi.ty n $\`$ n.wt=f \blacklozenge mnh /// \blacklozenge ns shrr m t3 r dr=f \blacklozenge rh nsw kd=f m hwn \blacklozenge r shrr m t3 r dr=f \blacklozenge h3.ty n.y smr.w nsw \blacklozenge hr.y-sšt3 n.y W3d.ty \blacklozenge hr.y-sšt3 n.y pr.w-nsw \blacklozenge hr.y-tp '3 n.y rhy.t \blacklozenge hr.y-tp m pr.w-dw3.t \blacklozenge hs.y n.y ntr nfr \blacklozenge s'3y [m nsw ///] \blacklozenge s'h smr.w \blacklozenge smr ['3?] n.y mr.wt \blacklozenge smr w .ty |
|----|--|
| | ♦ stp n.y nsw hn.ty t3.wy r ir(t) shr idb.wy ♦ sd3.wty-bi.ty ♦ sdm sdm.wt w ^c .w ♦ t3y-hw hr wnm.y (n.y) nsw ♦ /// m3 ^c .t ♦ /// w m sw3h rnp.wt ity ♦ /// n.y pr.w-nsw ♦ /// n.y mnh=f |
| | m- b ; h (// [n . y nb] t ;. wy (// hp . w = f h t /// (hm . w = f mib = f (// hnt . y t ;. wy r i . r s hr . wt r $hy.t$ |
| [] | B] $im.y-r$ $im.yw-r$ $n.w$ $idb.wy \\ im.y-r$ $pr \\ im.y-r$ pr $wr \\ im.y-r$ r $hh.w$ m $p.t$ $t_{3}.w$ $nb.w \\ im.y-tp$ m t_{3} r $dr=f \\ im.y-tp$ $n.y$ t_{3} r $dr=f \\ im.y-tp$ $n.y$ $t_{3}.wy \\ im.y-tp$ m $s_{3}.t \\ im.y-tp$ m . w |
| [| Grad and a start of the start |
| [| D] [<i>im.y-r</i>] k3.t m Šm ^c .w T3-mh.w ♦ <i>im.y-r</i> k3.t n.t dw n.y bi3.t ♦ <i>im.y-r</i> k3.t nb.t ♦ <i>im.y-r</i> k3.t nb.t n.t nsw ♦ <i>im.y-r</i> k3.t nb.t n.t nsw m s.t nb ♦ <i>im.y-r</i> k3.t nb.t n.t Šm ^c .w T3-mh.w ♦ [mh]- <i>ib</i> n.y nsw m mn.w ♦ mh- <i>ib</i> n.y nsw m mn.w nb ♦ mh- <i>ib</i> n.y nsw m smnh mn.w=f ♦ hr.y-tp m sh hmw.w |
| [| E] <i>îm.y-r i3.wt nb.t n<u>t</u>r.t \u03e9 im.y-r pr n.y Imn-R^c \u03e9 <i>im.y-r hm.w-</i> n<u>t</u>r n.w Hr nb Sby</i> |
| [| F] im.y-r im.yw-r mš ^c nb t3.wy ♦ im.y-r mš ^c n.y nb t3.wy ♦ im.y-r mš ^c wr ♠ im.y-r mš ^c wr n.y nb t3.wy ♦ im.y-r mš ^c wr n.y nsw ♦ im.y-r nfr.w n.w nb t3.wy ♦ wpw.ty nsw ♦ wpw.ty nsw r-h3.t mš ^c =f r h3s.t rsy.t mh.ty ♦ hr.y-tp mnf3.t nb.t ir.yw hn.t r rw.ty ch ♦ hsb mnf3.t ♦ šms.w nsw r nmt.t=f hr h3s.t rsy.t mh.ty |
| L | ate 18th Dynasty, <i>temp</i> . Tutankhamun. |
| | Reliefs |
| 1 | . Baltimore, Walters Art Museum 22.128 |
| 2 | . Berlin, Ägyptisches Museum 20363 |
| 3 | . Berlin, Ägyptisches Museum 22663 |
| 4 | |
| 5 | |
| 6 | |
| 7 | |
| 8 | Bologna, Museo Civico Archeologico EG 1889 |

- 9. Chicago, Oriental Institute Museum 10591
- 10. Florence, Museo Egizio 2566

Date Items

- 11. Leiden, Rijksmuseum van Oudheden, H.III.0000
- 12. Leiden, Rijksmuseum van Oudheden, H.III.PPPP
- 13. Leiden, Rijksmuseum van Oudheden, H.III.QQQQa-b
- 14. Leiden, Rijksmuseum van Oudheden, H.III.ssssa-c
- 15. Leiden, Rijksmuseum van Oudheden, EG-ZM3019
- 16. Leiden, Rijksmuseum van Oudheden, F 1914/4.1
- 17. Munich, Staatliches Museum Ägyptischer Kunst 7089
- 18. New York, Brooklyn Museum 32.103
- 19. Paris, Musée du Louvre E 11273 = B 56
- 20. Paris, Musée du Louvre E 11274 = B 57
- 21. Vienna, Kunsthistorisches Museum ÄS 214
- 22. Marsa Matruh Archaeological Museum (inv. no. unknown), SCA 1999 excavation nos 99M2, 99AB (found reused at Menawat village)

11. Statues

- 1. Leiden, Rijksmuseum van Oudheden AST 4
- 2. Leiden, Rijksmuseum van Oudheden L.X.2
- 3. London, British Museum EA 36 (dyad)

111. Architectural elements

- 1. Cairo, Egyptian Museum JE 11332—column panel
- 2. Cairo, Egyptian Museum JE 11333—column panel
- 3. Cairo, Egyptian Museum JE 11334—column panel
- 4. London, British Museum EA 550—pilaster
- 5. London, British Museum EA 552—pilaster
- ıv. Stelae
- 1. Cairo, Egyptian Museum TN 8.6.24.20—fragment
- 2. London, British Museum EA 551
- **3.** St. Petersburg, State Hermitage Museum дв-1061—fragment

v. Burial equipment

1. London, British Museum EA 36635

VIII. Extra-sepulchral

- 1. New York, Metropolitan Museum of Art 23.10.1 (Memphis?)—scribe's statue
- 2. Sydney, Chau Chak Wing Museum, The University of Sydney (Nicholson collection) NMR. 1138 (temple of Ptah, Memphis)—scribe's statue

Bibliography PM 111/2, 655–661, pl. 62; *PN* I, 248.7; Pasquali (2017), 569; Martin (2016); (1989); Raven et al. (2011b); Schneider (1996); Sowada (1994), 137–143, pl. 12; Mariette (1872), 25–26, pls 74–75; (1864), 251, nos 74–77.

| 047/USC Tomb Title(s) | <i>Hr-Mn(.w)</i> Overseer of the Royal Household at Memphis LS 29, C.R. Lepsius, 1843; earlier visited by G. d'Anastasi, early 1820s, and later by A. Mariette, 1857–1859. [A] <i>hs.y n.y ntr nfr</i> [B] <i>im.y-r htm.w-nsw</i> • <i>im.y-r htm.w n.w nb t;.wy</i> • <i>im.y-r ip.t</i> |
|--|--|
| Date Items | nsw ◆ <i>im.y-r ip.t nsw n.yt Mn-nfr</i> ◆ <i>im.y-r ip.t nsw n.yt pr-ip.t</i> <i>m Mn-nfr</i> ◆ <i>im.y-r ip.t nsw n.yt hnr m Mn-nfr</i> [C] sš nsw ◆ sš nsw m³^c mr.y=f ◆ sš nsw wdh.w Early 19th Dynasty, <i>temp</i>. Seti I–Ramesses II. I. Reliefs I. Bologna, Museo Civico Archeologico EG 1944 2. Cairo, Egyptian Museum JE 8374–8379; 8380b–d; 8382 3. Paris, Musée du Louvre C 213 = E 3337 = IM 6166 II. Statues |
| Bibliography | Leiden, Rijksmuseum van Oudheden AST 5—naophorous statue IV. Stelae Berlin, Ägyptisches Museum 7274 Berlin, Ägyptisches Museum 7305 PM 111/2, 664–665; V111/2, 679 (801-634-200); PN I, 248.19; LD Text, I, 185, pl. 33; Kruijf (2018–2019); Pasquali (2017), 574; Staring (2015a), cat. v.61; Barbotin (2005), 170–171, no. 92; Hof- mann (2004), 102–103 and fig. 27 (stela Berlin); Pernigotti (2001–2002), 155–167; (1997), 143–150; Martin (1995), 6–7, nos 7– 18; Gohary (1991a), 94 n. 12; Berlandini (1977), pl. 14.B (Cairo JE 8378); Boeser (1912), 8, no. 19, pl. 7; Mariette (1872), 20, pl. 60. |
| 048/USC Tomb Title(s) Date Items Bibliography | <i>Hsy-nb=f</i>? Burial 99/4B with structure 99/7, Leiden expedition, 1999. ? 18th Dynasty, <i>temp</i>. Amenhotep 111. v. Burial equipment 1. Saqqara Magazine, excavation no. 1999–127A—gabled rectangular wooden coffin with remains of a skeleton. 2. Saqqara Magazine—wooden staff [cat. 52] Raven et al. (2011b), 72, 76–80, cat. 14; 90, cat. 52, fig. 1.20. |
| 049/USC Tomb Title(s) | H ^c (<i>i</i>)- <i>m-ip.t</i> (?) Royal Scribe st 106, Cairo University expedition, 1984–1988. [C] sš nsw |

| Date | 19th Dynasty, <i>temp</i> . Ramesses 11. |
|-----------------------------|---|
| Bibliography | <i>PN</i> 1, 263.18; Tawfik (1991), 406, fig. 1. |
| 050/USC Tomb Title(s) | H'y Merchant of the Treasury of the King EES-Leiden expedition, 1986. [B] i'w ♦ i'w nbw ♦ [i'w] nbw n.y nb t;.wy ♦ [i'w] nbw n.y pr-ḥd ♦ ḥr.y-pd.t n.y šw.ty n.y pr-ḥd [n.y] pr-?; '.w.s. ♦ ḥr.y šw.ty ♦ šw.ty ♦ šw.ty n.y pr-ḥd n.y pr-?; '.w.s. ♦ šw.ty n.y pr-ḥd n.y nb t;.wy |
| Date | Late 19th–20th Dynasty. |
| Items | IV. Stelae |
| | 1. Berlin, Ägyptisches Museum 7314 |
| Comments | Father of Piay (307/TPC) and Pabes (018/USC)? |
| Bibliography | РМ III/2, 733; <i>PN</i> I, 265.7; Martin (2001); Roeder (1924), 152–153. |
| 051/USC | <i>Hy Wab</i> Priest of the Front of Ptah |
| Tomb | (EES–)Leiden expedition, 1993, 1999. |
| Title(s) | $[B] `; n.y \check{s} n.y p; \check{s} n.y pr-`; `.w.s.$ |
| | $[\mathbf{E}] [w^c b] n.y h_{3.t} n.y Pth$ |
| Date | Late 18th/early 19th Dynasty. |
| Items | ı. Reliefs |
| | Saqqara Magazine, excavation no. R 93–71—door jamb without name; only the title 'overseer of the garden of pharaoh, l.p.h.', which could be either Khay or his father Saqqara Magazine, excavation no. 2009-R4 (joins 2009- R19) |
| | 3. Saqqara Magazine, excavation no. 2009-R11 |
| | 4. Marsa Matruh Archaeological Museum, no. unknown |
| | (excavation no. 2009-R19; joins 2009-R4) |
| | 111. Architectural elements |
| | 1. Saqqara Magazine, excavation no. sAK93–18—pyra- midion |
| Bibliography | <i>PN</i> I, 265.7; Raven (forthcoming), chapter 2; Schneider (2012), 102, no. 31, fig. III.61; 125–126, fig. VI.1–d; Raven et al. (2010), 6–9; Schneider et al. (1993), 3, fig. 1, 8, pl. III.2. |
| 052/USC Tomb Title(s) | <i>S3-mw.t</i> Stone Mason 2015/11, Leiden–Turin expedition, 2015. [D] <u>h</u> r.ty n <u>t</u> r |
| Date | Late-19th Dynasty, <i>temp</i> . Ramesses 11, 4th decade or later. |

| Bibliography | <i>PN</i> I, 282.3; Raven (forthcoming), chapter 3; (2014–2015), 13, figs. 2, 11. |
|--------------------------|--|
| 053/USC | Sw-ḥr-ʿ.wy-ʾImn ? |
| Tomb | EES–Leiden expedition, 1988. |
| Title(s) | ? |
| Date | 19th Dynasty, <i>temp</i> . Ramesses 11. |
| Items | IV. Stelae |
| | 1. Saqqara Magazine, excavation no. 88–194 |
| Bibliography | Raven (2001), 22 [cat. 20], pls 9c, 29. |
| 0 54/USC | Swnr Royal Butler |
| Tomb | ST 201; Cairo University expedition, 1984–1988. |
| Title(s) | [B] wb; nsw |
| Date | 19th Dynasty, <i>temp</i> . Ramesses 11. |
| Items | I. Reliefs |
| Diblig geographer | 1. New Haven, Yale University Art Gallery 1937.126 |
| Bibliography | Tawfik (1991), 406, fig. 1, pl. 60a; Scott III (1986), 133–134, cat. 75. |
| 055/USC | <i>Tȝ-sȝ-ḥwi</i> Royal Butler |
| Tomb | ST 5, Cairo University expedition, 1984. |
| Title(s) | [A] <u>t</u> 3y-hw hr wnm.y n.y nsw |
| | [B] wb; nsw \blacklozenge wb; nsw w'b '.wy \blacklozenge wr swnw \blacklozenge wr swnw m 'h nsw |
| | [C] sš nsw |
| Date | 19th Dynasty, <i>temp</i> . Ramesses 11. |
| Bibliography | Handoussa (1986), 409–419; Tawfik (1991), 404, fig. 1, pl. 59a. |
| 056/USC | <i>T₃-ṯἰ3</i> Chief of Goldsmiths |
| Tomb | Leiden expedition, 2009. |
| Title(s) | $[D] k.w \ m \ hw.t-nbw \ \bullet \ hr.y \ nby.w \ \bullet \ hr.y \ nby.w \ n.w \ Pth \ \bullet \ hr.y$ |
| | $h, w \in \mathbb{R}$ nby $w \in \mathbb{R}$ nby w |
| | hr.y nby.w n.w hw.t-nbw m pr Pth |
| Dete | $[E] w^{c}b n.y Pth \blacklozenge w^{c}b n.y h3.t n.yt Pth$ |
| Date | 19th Dynasty, <i>temp</i> . Ramesses II. |
| Comments Bibliography | A relative of Mose (222/TPC) |
| Bibliography | <i>PN</i> I, 372.7; Raven (2020b), 1308–1310; Raven et al. (2011a), 15, |
| | figs 11–12; (2010), 9–13, figs 8–11; Oeters in Raven (forthcoming), chapter 6; Oeters (2017); (2012). |
| | chapter 0, Octers (2017), (2012). |

| | T' O |
|-----------------|---|
| 057/USC Tomb | <i>Ti</i> ; Overseer of the Treasury of the Ramesseum EES–Leiden expedition, 1982. |
| | 1 - |
| Title(s) | [A] $ir.y-p^c.t.h_{3.ty-c} \bullet w^c ikr mty m_3^c \bullet mrr.w n.y nb t_3.wy (hr bit=f/$ |
| | $hr shrw=f) \blacklozenge hn.y tp.y n.y hm=f \blacklozenge hs.y ?; n.y ntr nfr \blacklozenge t3y-hw$ |
| | hr wnm.y n.y nsw |
| | [B] $im.y-r$ $ih.w$ $wr \\ im.y-r$ $ih.w$ $wr n.y$ $imnw-R^c$ nsw $n\underline{t}r.w \\ im.y-$ |
| | r pr.wy n.y ḥd-nbw ♦ im.y-r pr ♦ im.y-r pr wr ♦ im.y-r pr n.y |
| | Ìmn n.y R ^c -ms-sw-mr.y-Ìmn ♦ ỉm.y-r pr n.y nb tȝ.wy ♦ ỉm.y- r pr-ḥd ♦ ỉm.y-r pr-ḥd m tȝ ḥw.t Wsr-mȝ ^c .t-R ^c -stp.n-R ^c m pr |
| | <i>Tpr-iu tm.y-r pr-iu m t</i> ₃ <i>iw.t Wsr-m3</i> ^c <i>t-K</i> ⁻ <i>stp.n-K</i> ^c <i>m pr</i> <i>Imn</i> ♦ <i>im.y-r pr-iu m t</i> ₃ <i>iw.t Wsr-m3</i> ^c <i>t-R</i> ^c <i>-stp.n-R</i> ^c <i>m pr Imn-</i> |
| | R ^c ♦ nsw n <u>t</u> r.w ♦ <i>im.y-r pr-hd_n.y nb-t</i> z.wy |
| | $[C] sš nsw \blacklozenge sš nsw m; m:y=f$ |
| | $\begin{bmatrix} \mathbf{C} \end{bmatrix} \xrightarrow{\text{ss nsw } \mathbf{v}} \xrightarrow{\text{ss nsw } \mathbf{n}} \xrightarrow{\text{nn}} \xrightarrow{nn} $ |
| | $[L] [imtra_i + p.y] n.y matray i -ms-sw-mi.y-matray [n.y ii] = ms-sw-mr.y-imn-m-wi;$ |
| Date | 19th Dynasty, <i>temp</i> . Ramesses 11. |
| Items | 111. Architectural elements |
| | 1. Pyramidion, present location unknown |
| | IV. Stelae |
| | 1. Durham, Oriental Museum N. 1965 (possibly from the |
| | Kafr el-Gebel chapel) |
| | 2. Florence, Museo Egizio 2532 |
| | v. Burial equipment |
| | 1. Copenhagen, Ny Carlsberg Glyptothek ÆIN 48—sar- |
| | cophagus fragment |
| | 2. Leiden, Rijksmuseum van Oudheden F 1987/3.10–11—two |
| | shabtis of Tia, wife of Tia |
| Bibliography | РМ III/2, 654–655, pl. 62; <i>PN</i> I, 378.1; Van Dijk (2021); Raven et |
| | al. (2011b), 153–189; Abdel-Aal (2009), 1–4; Martin (1997). |
| 058/USC | <i><u>T</u>₃-iry</i> Chief Overseer of the Royal Household |
| Tomb | st 211; Cairo University expedition, 1984–1988. |
| Title(s) | [A] mrr.w n.y nb t3.wy \blacklozenge r n.y nsw \blacklozenge hs.y '3 n.y ntr=f r' nb \blacklozenge hs.y |
| | $3 n.y [ntr] nfr \bullet hnt.y Inb.w-hd$ |
| | [B] $im.y$ - r $ip.t$ nsw wr $n.yt$ nb $t_3.wy \bullet$ $im.y$ - r $ip.t$ nsw wr $n.yt$ Mn - |
| | $nfr \blacklozenge im.y-r ip.t nsw m pr.w hnr(.t) m Inb.w-hd \blacklozenge im.y-r ip.t$ |
| | nsw n.yt nb t3.wy ♦ im.y-r nfr.w ♦ im.y-r nfr.w (n.w) nb t3.wy |
| | [C] $s \tilde{s} n s w \neq s \tilde{s} n s w m s^c m r. y = f$ |
| Date | |

| Items | II. Statues |
|--------------|---|
| | 1. Leiden, Rijksmuseum van Oudheden AST 6 |
| | 2. Saqqara Magazine—kneeling naophorous statue (frag- |
| | ment) |
| Comments | Tjairy is also known as R ^c -ms-sw-nht and as Wsr-h ^c .w-R ^c -nht. |
| | The latter court name refers to King Sethnakht. |
| Bibliography | 9 |
| | (1991a), 191–194; Tawfik 1991, 406, fig. 1; Boeser (1912), 6–7 [16], |
| | pl. 7. |
| | |
| 059/USC | Dhw.ty-m-hb "Priest" |
| Tomb | sT 6, Cairo University expedition, 1984–1988. |
| Title(s) | [E] "Priest" |
| Date | 19th Dynasty, <i>temp</i> . Ramesses 11. |
| Comments | The name is inscribed on a wooden coffin found in the burial |
| comments | chamber. It is not clear whether the coffin belongs to the tomb's |
| | original owner. |
| Bibliography | <i>PN</i> 1, 408.2; Tawfik (1991), 405, fig. 1, pl. 59a. |
| Dibilography | 1 1, 400.2, 10 mik (1991), 403, iig. i, pi. 590. |
| o6o/usc | <i>Dhw.ty-nht</i> Chief Steward / Overseer of Works of the King |
| Tomb | Freie Universität Berlin/Universität Hannover expedition, |
| | 2000–2001. |
| Title(s) | [B] <i>im.y-r pr</i> ♦ <i>im.y-r pr wr</i> ♦ <i>im.y-r pr wr n.y nb t3.wy</i> (?) |
| 1000(0) | [C] sš nsw |
| | $\begin{bmatrix} \mathbf{D} \end{bmatrix} im.y-r \ k_3.t$ |
| Date | 19th Dynasty, after year 30 / 20th Dynasty. |
| Items | I. Reliefs |
| items | 1. Saqqara Magazine—seven relief-decorated blocks, frag- |
| | ments |
| | II. Statues |
| | 1. Saqqara Magazine—kneeling statue with offering table |
| | (?), fragment of lower part |
| | III. Architectural elements |
| | 1. Saqqara Magazine—two door jambs, fragments |
| | I. Saqqata Magazine—two door jamos, nagments IV. Stelae |
| | |
| | 1. Saqqara Magazine—torus moulding and cavetto cornice |
| | fragment (alternatively part of a lintel) |
| | v. Burial equipment |
| | 1. Saqqara Magazine—fragment of head of a canopic set, |
| | quartzite |
| | |

 Bibliography
 Youssef (2017), 276–281, pls 155–160; Lacher-Raschdorff (2014), 98, fig. 18; Munro (2001), 1–3, plan 1; Seliger (unpublished).

| 061/USC | <i>NN</i> ? |
|--------------|---|
| Tomb | ST 1, Cairo University expedition, 1984–1988. |
| Title(s) | Unknown. |
| Date | Ramesside. |
| Bibliography | Tawfik (1991), 404, fig. 1. |
| 062/USC | <i>NN</i> ? |
| Tomb | ST 2, Cairo University expedition, 1984–1988. |
| Title(s) | ? |
| Date | Ramesside. |
| Bibliography | Tawfik (1991), 404, fig. 1. |
| 063/USC | NN ? |
| Tomb | ST 3, Cairo University expedition, 1984–1988. |
| Title(s) | ? |
| Date | Ramesside. |
| Bibliography | Tawfik (1991), 404, fig. 1. |
| 064/USC | NN ? |
| Tomb | ST 4, Cairo University expedition, 1984–1988. |
| Title(s) | ? |
| Date | Ramesside. |
| Bibliography | Tawfik (1991), 404, fig. 1. |
| 065/USC | NN ? |
| Tomb | ST 9, Cairo University expedition, 1984–1988. |
| Title(s) | ? |
| Date | Ramesside. |
| Bibliography | Tawfik (1991), 405, fig. 1, pl. 60a. |
| 066/USC | NN ? |
| Tomb | ST 102, Cairo University expedition, 1984–1988. |
| Title(s) | ? |
| Date | Ramesside. |
| Bibliography | Tawfik (1991), 405, fig. 1. |

| 067/USC | <i>NN</i> ? |
|--------------|---|
| Tomb | ST 104, Cairo University expedition, 1984–1988. |
| Title(s) | ? |
| Date | Ramesside |
| Bibliography | Tawfik (1991), 405, fig. 1. |
| 068/USC | <i>NN</i> ? |
| Tomb | ST 108, Cairo University expedition, 1984–1988. |
| Title(s) | ? |
| Date | Ramesside. |
| Bibliography | Tawfik (1991), 406, fig. 1. |
| 069/USC | <i>NN</i> ? |
| Tomb | ST 202, Cairo University expedition, 1984–1988. |
| Title(s) | ? |
| Date | Ramesside. |
| Bibliography | Tawfik (1991), 406, fig. 1. |
| 070/USC | NN ? |
| Tomb | ST 204, Cairo University expedition, 1984–1988. |
| Title(s) | ? |
| Date | Ramesside. |
| Bibliography | Tawfik (1991), 406, fig. 1. |
| 071/USC | NN ? |
| Tomb | ST 205, Cairo University expedition, 1984–1988. |
| Title(s) | ? |
| Date | Ramesside. |
| Bibliography | Tawfik (1991), 406, fig. 1. |
| 072/USC | <i>NN</i> ? |
| Tomb | st 206, Cairo University expedition, 1984–1988. |
| Title(s) | ? |
| Date | Ramesside. |
| Bibliography | Tawfik (1991), 406, fig. 1. |
| 073/USC | <i>NN</i> ? |
| Tomb | ST 207, Cairo University expedition, 1984–1988. |
| Title(s) | ? |
| Date | Ramesside. |
| Bibliography | Tawfik (1991), 406, fig. 1. |

| 074/USC | <i>NN</i> ? |
|--------------|---|
| Tomb | ST 208, Cairo University expedition, 1984–1988. |
| Title(s) | ? |
| Date | Ramesside. |
| Bibliography | Tawfik (1991), 406, fig. 1. |
| 075/USC | <i>NN</i> ? |
| Tomb | ST 209, Cairo University expedition, 1984–1988. |
| Title(s) | ? |
| Date | Ramesside. |
| Bibliography | Tawfik (1991), 406, fig. 1. |
| 076/USC | <i>NN</i> ? |
| Tomb | ST 210, Cairo University expedition, 1984–1988. |
| Title(s) | ? |
| Date | Ramesside. |
| Bibliography | Tawfik (1991), 406, fig. 1. |
| 077/USC | NN ? |
| Tomb | ST 212, Cairo University expedition, 1984–1988. |
| Title(s) | ? |
| Date | Ramesside (20th Dynasty?) |
| Bibliography | Tawfik (1991), 407, fig. 1. |
| 078/USC | NN ? |
| Tomb | ST 213, Cairo University expedition, 1984–1988. |
| Title(s) | ? |
| Date | Ramesside (20th Dynasty?) |
| Bibliography | Tawfik (1991), 407, fig. 1. |
| 079/USC | <i>NN</i> ? |
| Tomb | ST 214, Cairo University, 1984–1988. |
| Title(s) | ? |
| Date | Ramesside. |
| Bibliography | Tawfik (1991), 407, fig. 1. |
| 080/USC | NN ? |
| Tomb | Chapel 2013/17; Leiden expedition, 2013. |
| Title(s) | ? |
| Date | Ramesside. |
| Bibliography | Raven (forthcoming), chapter 4. |

| 081/USC | NN ? |
|---|---|
| Tomb | ST 216, Cairo University expedition, 1984–1988. |
| Title(s) | ? |
| Date | Ramesside. |
| Bibliography | Tawfik (1991), 407, fig. 1. |
| | |
| 082/USC | NN ? |
| Tomb | Leiden expedition, 2010. |
| Title(s) | ? |
| Date | Late 18th Dynasty, <i>temp</i> . Tutankhamun. |
| Comments | The burial chamber was used in the Ramesside period for a |
| | man named Sethnakht, who held office as scribe of the temple |
| | of Ptah (<i>sš n.y pr Pth</i>), as recorded on his blue faience shabtis |
| | and fragments of canopic jars. |
| Bibliography | Raven (2020b), 53–61; Hays (2011), 84–105. |
| | |
| 083/USC | NN Chief Servant |
| Tomb | Burial no. 99/5 with structure 99/8; Leiden expedition, 1999. |
| Title(s) | [B] hr.y sdm-'š |
| Date | 18th Dynasty, <i>temp</i> . Amenhotep 111. |
| | |
| Items | v. Burial equipment |
| Items | v. Burial equipment1. Saqqara Magazine, excavation no. 1999–130A—wooden |
| Items | 1. Saqqara Magazine, excavation no. 1999–130A—wooden anthropoid coffin |
| Items | Saqqara Magazine, excavation no. 1999–130A—wooden anthropoid coffin Saqqara Magazine, excavation no. 1999–130C—tripartite |
| Items | Saqqara Magazine, excavation no. 1999–130A—wooden anthropoid coffin Saqqara Magazine, excavation no. 1999–130C—tripartite wooden headrest |
| Items | Saqqara Magazine, excavation no. 1999–130A—wooden anthropoid coffin Saqqara Magazine, excavation no. 1999–130C—tripartite wooden headrest Saqqara Magazine, excavation no. 1999–130G—bronze |
| Items | Saqqara Magazine, excavation no. 1999–130A—wooden anthropoid coffin Saqqara Magazine, excavation no. 1999–130C—tripartite wooden headrest Saqqara Magazine, excavation no. 1999–130G—bronze signet ring |
| Items | Saqqara Magazine, excavation no. 1999–130A—wooden anthropoid coffin Saqqara Magazine, excavation no. 1999–130C—tripartite wooden headrest Saqqara Magazine, excavation no. 1999–130G—bronze signet ring Saqqara Magazine, excavation no. 1999–130E–F—heart |
| Items | Saqqara Magazine, excavation no. 1999–130A—wooden anthropoid coffin Saqqara Magazine, excavation no. 1999–130C—tripartite wooden headrest Saqqara Magazine, excavation no. 1999–130G—bronze signet ring Saqqara Magazine, excavation no. 1999–130E–F—heart scarab with remains of pectoral |
| Items | Saqqara Magazine, excavation no. 1999–130A—wooden anthropoid coffin Saqqara Magazine, excavation no. 1999–130C—tripartite wooden headrest Saqqara Magazine, excavation no. 1999–130G—bronze signet ring Saqqara Magazine, excavation no. 1999–130E–F—heart scarab with remains of pectoral Saqqara Magazine, excavation no. 1999–130B—necklace |
| Items | Saqqara Magazine, excavation no. 1999–130A—wooden anthropoid coffin Saqqara Magazine, excavation no. 1999–130C—tripartite wooden headrest Saqqara Magazine, excavation no. 1999–130G—bronze signet ring Saqqara Magazine, excavation no. 1999–130E–F—heart scarab with remains of pectoral Saqqara Magazine, excavation no. 1999–130B—necklace Saqqara Magazine, excavation no. 1999–130B—necklace |
| | Saqqara Magazine, excavation no. 1999–130A—wooden anthropoid coffin Saqqara Magazine, excavation no. 1999–130C—tripartite wooden headrest Saqqara Magazine, excavation no. 1999–130G—bronze signet ring Saqqara Magazine, excavation no. 1999–130E–F—heart scarab with remains of pectoral Saqqara Magazine, excavation no. 1999–130B—necklace Saqqara Magazine, excavation no. 1999–130H—wooden pectoral |
| Items Bibliography | Saqqara Magazine, excavation no. 1999–130A—wooden anthropoid coffin Saqqara Magazine, excavation no. 1999–130C—tripartite wooden headrest Saqqara Magazine, excavation no. 1999–130G—bronze signet ring Saqqara Magazine, excavation no. 1999–130E–F—heart scarab with remains of pectoral Saqqara Magazine, excavation no. 1999–130B—necklace Saqqara Magazine, excavation no. 1999–130B—necklace Saqqara Magazine, excavation no. 1999–130H—wooden pectoral Raven et al. (2011b), 72, 81 [cat. 15], 90 [cat. 50], 95–96 [cat. 72a– |
| | Saqqara Magazine, excavation no. 1999–130A—wooden anthropoid coffin Saqqara Magazine, excavation no. 1999–130C—tripartite wooden headrest Saqqara Magazine, excavation no. 1999–130G—bronze signet ring Saqqara Magazine, excavation no. 1999–130E–F—heart scarab with remains of pectoral Saqqara Magazine, excavation no. 1999–130B—necklace Saqqara Magazine, excavation no. 1999–130H—wooden pectoral |
| Bibliography | Saqqara Magazine, excavation no. 1999–130A—wooden anthropoid coffin Saqqara Magazine, excavation no. 1999–130C—tripartite wooden headrest Saqqara Magazine, excavation no. 1999–130G—bronze signet ring Saqqara Magazine, excavation no. 1999–130E–F—heart scarab with remains of pectoral Saqqara Magazine, excavation no. 1999–130B—necklace Saqqara Magazine, excavation no. 1999–130B—necklace Saqqara Magazine, excavation no. 1999–130H—wooden pectoral Raven et al. (2011b), 72, 81 [cat. 15], 90 [cat. 50], 95–96 [cat. 72a– b, 73a–b, 76]. |
| Bibliography 084/USC | Saqqara Magazine, excavation no. 1999–130A—wooden anthropoid coffin Saqqara Magazine, excavation no. 1999–130C—tripartite wooden headrest Saqqara Magazine, excavation no. 1999–130G—bronze signet ring Saqqara Magazine, excavation no. 1999–130E–F—heart scarab with remains of pectoral Saqqara Magazine, excavation no. 1999–130B—necklace Saqqara Magazine, excavation no. 1999–130B—necklace Saqqara Magazine, excavation no. 1999–130H—wooden pectoral Raven et al. (2011b), 72, 81 [cat. 15], 90 [cat. 50], 95–96 [cat. 72a– b, 73a–b, 76]. |
| Bibliography 084/USC Tomb | Saqqara Magazine, excavation no. 1999–130A—wooden anthropoid coffin Saqqara Magazine, excavation no. 1999–130C—tripartite wooden headrest Saqqara Magazine, excavation no. 1999–130G—bronze signet ring Saqqara Magazine, excavation no. 1999–130E–F—heart scarab with remains of pectoral Saqqara Magazine, excavation no. 1999–130B—necklace Saqqara Magazine, excavation no. 1999–130B—necklace Saqqara Magazine, excavation no. 1999–130H—wooden pectoral Raven et al. (201b), 72, 81 [cat. 15], 90 [cat. 50], 95–96 [cat. 72a– b, 73a–b, 76]. |
| Bibliography 084/USC Tomb Title(s) | Saqqara Magazine, excavation no. 1999–130A—wooden anthropoid coffin Saqqara Magazine, excavation no. 1999–130C—tripartite wooden headrest Saqqara Magazine, excavation no. 1999–130G—bronze signet ring Saqqara Magazine, excavation no. 1999–130E–F—heart scarab with remains of pectoral Saqqara Magazine, excavation no. 1999–130B—necklace Saqqara Magazine, excavation no. 1999–130B—necklace Saqqara Magazine, excavation no. 1999–130H—wooden pectoral Raven et al. (2011b), 72, 81 [cat. 15], 90 [cat. 50], 95–96 [cat. 72a– b, 73a–b, 76]. NN ? 2007/10. |
| Bibliography 084/USC Tomb | Saqqara Magazine, excavation no. 1999–130A—wooden anthropoid coffin Saqqara Magazine, excavation no. 1999–130C—tripartite wooden headrest Saqqara Magazine, excavation no. 1999–130G—bronze signet ring Saqqara Magazine, excavation no. 1999–130E–F—heart scarab with remains of pectoral Saqqara Magazine, excavation no. 1999–130B—necklace Saqqara Magazine, excavation no. 1999–130B—necklace Saqqara Magazine, excavation no. 1999–130H—wooden pectoral Raven et al. (201b), 72, 81 [cat. 15], 90 [cat. 50], 95–96 [cat. 72a– b, 73a–b, 76]. |

| Bibliography | Raven (2020b), 63, fig. 111.1, 27; Staring (2019), 220–221, figs 13.6– 7; Raven et al. (2008–2009), 8, 13, figs 5, 7. |
|---------------|--|
| 085/USC | NN ? |
| Tomb | Chapel 2008/6. |
| Title(s) | ? |
| Date | Early Ramesside period. |
| Items | I. Reliefs |
| Items | 1. Saqqara Magazine, excavation no. 2007-R98 |
| | Saqqara Magazine, excavation no. 2007-R98 Saqqara Magazine, excavation no. 2007-R99 |
| | |
| D:hl:agraphy | |
| Bibliog raphy | Raven (2020b), 62–63, fig. 111.1, 28a–c, 29; 114–115 [64–66]; |
| | Raven et al. (2008–2009), 8, figs 5, 6. |
| 086/USC | NN ? |
| Tomb | Freie Universität Berlin/Universität Hannover expedition, |
| TOHID | 2001. |
| Title(s) | ? |
| Date | Ramesside period (?) |
| Comments | The "poor remainder" of a tomb that presumably dates to the |
| Comments | Ramesside period. No further detail are given in the excavation |
| | report. |
| Bibliography | Munro (2001), 2. |
| Dibilography | Wullo (2001), 2. |
| 087/USC | NN ? |
| Tomb | Chapel 125, Leiden-Turin expedition, 2017. |
| Title(s) | ? |
| Date | Ramesside, <i>temp</i> . Ramesses 11, second half? |
| Bibliography | Del Vesco et al. (2019), 12–13, figs 1–2, 19–20; Raven et al. (2019), |
| 017 | 139–142, figs 1, 9, 12, 14. |
| | |
| 088/USC | NN ? |
| Tomb | Chapel 135, Leiden-Turin expedition, 2017. |
| Title(s) | ? |
| Date | Ramesside, <i>temp</i> . Ramesses 11, second half? |
| Bibliography | Del Vesco et al. (2019), 8, figs 1–2, 11; Raven et al. (2019), 142–143, |
| | figs 1, 9, 15. |
| | |

342

CATALOGUE OF NEW KINGDOM TOMBS AT SAQQARA

| 089/USC | <i>NN</i> ? |
|---|--|
| Tomb | Chapel 270; Leiden-Turin expedition, 2017. |
| Title(s) | ? |
| Date | Ramesside, <i>temp</i> . Ramesses 11, second half? |
| Bibliography | Del Vesco et al. (2019), 9–12, figs 1, 2 12–18. |
| 090/USC Tomb Title(s) Date Comments Bibliography | NN ? V82.1, Leiden–Turin expedition, 2018. ? Early 19th Dynasty. Tomb still under excavation. Del Vesco et al. (2020), 64–71, figs 1, 6–11. |
| 091/USC | NN ? |
| Tomb | No number. |
| Title(s) | ? |
| Date | Ramesside (?) |
| Bibliography | Quibell (1912), 134, pl. 18.2 |
| 092/USC | NN ? |
| Tomb | Burial mound 99/11; Leiden expedition, 1999. |
| Title(s) | ? |
| Date | Late 19th / 20th Dynasty. |
| Bibliography | Raven et al. (2011b), 42–43, figs 1.25–27. |
| 093/USC | NN ? |
| Tomb | Burial mound 99/111; Leiden expedition, 1999. |
| Title(s) | ? |
| Date | Late 19th / 20th Dynasty. |
| Bibliography | Raven et al. (2011b), 43, fig. 1.25. |
| 094/USC | NN ? |
| Tomb | Burial mound 99/VII; Leiden expedition, 1999 |
| Title(s) | ? |
| Date | Late 19th / 20th Dynasty. |
| Bibliography | Raven et al. (2011b), 42–45, figs 1.25–26. |
| 095/USC | <i>NN</i> ? |
| Tomb | Burial mound 2000/I; Leiden expedition, 2000. |
| Title(s) | ? |

| Date | Late 19th / 20th Dynasty. |
|---|---|
| Bibliography | Raven et al. (2011b), 45. |
| 096/USC | NN ? |
| Tomb | Chapel 96/4; EES–Leiden expedition, 1996. |
| Title(s) | ? |
| Date | Late 19th / 20th Dynasty. |
| Bibliography | Raven (2005), 70–71, fig, 9. |
| 097/USC | NN ? |
| Tomb | Tomb chapel with shaft 2002/4; Leiden expedition, 2002. |
| Title(s) | ? |
| Date | Ramesside. |
| Bibliography | Raven/Van Walsem (2014), 32, fig. I.12. |
| 098/USC Tomb Title(s) Date Bibliography | <pre>NN ? Tomb chapel 2002/5 = 2017/10; Leiden expedition, 2002. ? Ramesside. Raven et al. (2019), fig. 2; (2014), 32, fig. I.12.</pre> |
| 099/USC | NN ? |
| Tomb | Tomb chapel with shaft 2002/8; Leiden expedition, 2002. |
| Title(s) | ? |
| Date | Ramesside. |
| Bibliography | Raven/Van Walsem (2014), 33, fig. 1.12. |
| 100/USC | NN ? |
| Tomb | Tomb chapel with shaft 2002/10; Leiden expedition, 2002. |
| Title(s) | ? |
| Date | Ramesside. |
| Bibliography | Raven/Van Walsem (2014), 33, fig. 1.12. |
| 101/USC | NN ? |
| Tomb | Tomb chapel 2002/12; Leiden expedition, 2002. |
| Title(s) | ? |
| Date | Ramesside. |
| Bibliography | Raven/Van Walsem (2014), 33, fig. 1.12. |

| 102/USC | NN ? |
|---|--|
| Tomb | Tomb chapel 2003/16 = 2009/15; Leiden expedition, 2003. |
| Title(s) | ? |
| Date | Ramesside. |
| Bibliography | Raven/Van Walsem (2014), 32, fig. I.12. |
| 103/USC | NN ? |
| Tomb | Chapel 2008/2; Leiden expedition, 2008. |
| Title(s) | ? |
| Date | Ramesside. |
| Bibliography | Raven (2020b), 64, fig. 111.30. |
| 104/USC Tomb Title(s) Date Bibliography | NN ? Feature 2009/2 with stela 2009/R34; Leiden expedition, 2009. ? Late 19th Dynasty. Raven (forthcoming), chapter 7, cat. [14]; Raven et al. (2010), 6, fig. 2. |
| 105/USC Tomb Title(s) Date Comments Bibliography | NN ? Chapel 2013/7; Leiden expedition, 2013. ? Ramesside. Tomb shaft 2015/8, located to the east of the chapel, has been linked to it, although this is rather questionable. Raven (forthcoming), chapter 5; Raven et al. (2012–2013), 11, figs 1, 6–7. |
| 106/USC | NN ? |
| Tomb | Chapel with tomb shaft 2017/8; Leiden–Turin expedition, 2017. |
| Title(s) | ? |
| Date | Ramesside. |
| Bibliography | Raven et al. (2019), fig. 2. |
| 107/USC Tomb Title(s) Date Bibliography | NN ? Rectangular tomb shaft 2015/2; Leiden–Turin expedition, 2015. ? Ramesside. Raven et al. (2019), fig. 2. |

| 108/USC | NN ? |
|---|--|
| Tomb | Structure 2015/4; Leiden–Turin expedition, 2015. |
| Title(s) | ? |
| Date | Late 18th Dynasty (<i>temp</i> . Amenhotep 11–111?) |
| Bibliography | Raven (2019), fig. 2. |
| 109/USC | NN ? |
| Tomb | Wall 2015/6; Leiden–Turin expedition, 2015. |
| Title(s) | ? |
| Date | Late 18th / early 19th Dynasty (?) |
| Bibliography | Raven (2019), fig. 2. |
| 110/USC | NN ? |
| Tomb | Chapel with Shaft 5; Cairo University expedition, 2007. |
| Title(s) | ? |
| Date | Late 19th / 20th Dynasty (?) |
| Bibliography | El-Aguizy (2007a), 44, fig. 14. |
| 111/USC Tomb Title(s) Date Bibliography | NN ? Tomb 2008/5; Leiden expedition, 2008. ? Late 18th Dynasty (?) Raven (2020b), 62, fig. 111.26; Raven et al. (2008–2009), fig. 5. |
| 112/USC | NN ? |
| Tomb | New Kingdom shaft no. 5; SCA expedition, 1996. |
| Title(s) | ? |
| Date | 19th Dynasty, <i>temp</i> . Ramesses 11 (?) |
| Bibliography | el-Ghandour (1997a), 11–12, pls 1, 2, 6. |
| 113/USC | NN ? |
| Tomb | Stela base 2010/30. |
| Title(s) | ? |
| Date | Late 19th Dynasty, or later. |
| Bibliography | Raven (2020b), 67. |
| 114/USC | NN ? |
| Tomb | Tomb shaft 2005/1; Leiden expedition, 2005. |
| Title(s) | ? |
| Date | 19th Dynasty, <i>temp</i> . Ramesses 11, or later. |
| Bibliography | Raven et al. (2011), 156–157. |

| 115/USC Tomb Title(s) Date Bibliography | NN ? Tomb shaft 2006/6; Leiden expedition, 2006. ? 19th Dynasty, <i>temp</i> . Ramesses 11, or later. Raven et al. (2011b), 156–157, 160–161. |
|---|---|
| 116/USC Tomb | <i>NN</i> ? Chapel in the second courtyard of the tomb of Tia, 057/USC; EES-Leiden expedition, 1982. |
| Title(s) | ? |
| Date | 19th Dynasty, <i>temp</i> . Ramesses 11. |
| Comments | Perhaps the chapel of Amenemheb Pakharu, stela Durham, |
| Diblie meether | Oriental Museum N. 1965 (?) |
| Bibliography | Martin (1997); Raven (1991), 4. |
| 117/USC | NN ? |
| Tomb | Tomb of Horemheb (046/USC), shaft i; EES–Leiden expedi- |
| 101110 | tion. |
| Title(s) | ? |
| Date | 19th Dynasty, <i>temp</i> . Ramesses 11. |
| Bibliography | Martin (1989), 133–137, pls 7, 156–168. |
| | |
| 118/USC | NN ? |
| Tomb | ST 219, Cairo University expedition, 1984–1988. |
| Title(s) | ? |
| Date | 19th Dynasty, <i>temp</i> . Ramesses 11, late. |
| Bibliography | Tawfik (1991), fig. 1. |
| | NN ? |
| 119/USC Tomb | <i>NN</i> ? ST 220, Cairo University expedition, 1984–1988. |
| Title(s) | ? |
| Date | 19th Dynasty, <i>temp</i> . Ramesses 11, late. |
| Bibliography | Tawfik (1991), fig. 1. |
| 017 | |
| 120/USC | NN ? |
| Tomb | Tomb with shaft 2013/14 and wall 2013/12. |
| Title(s) | ? |
| Date | Late 18th Dynasty. |
| Bibliography | Raven (forthcoming), chapter 1.3; (2012–2013), 14, fig. 11. |

| 121/USC Tomb Title(s) Date Bibliography | <i>NN</i> ? Tomb shaft; DAIK expedition, 2003–2010. Late 19th / 20th Dynasty. Lacher-Raschdorff (2014), fig. 18. |
|---|---|
| 122/USC Tomb Title(s) Date Bibliography | <i>NN</i> ? Tomb shaft; DAIK expedition, 2003–2010. Late 19th / 20th Dynasty. Lacher-Raschdorff (2014), fig. 18. |
| 123/USC Tomb Title(s) Date Bibliography | <i>NN</i> ? Tomb shaft; DAIK expedition, 2003–2010. Late 19th / 20th Dynasty. Lacher-Raschdorff (2014), fig. 18. |
| 124/USC Tomb Title(s) Date Bibliography | <i>NN</i> ? Tomb shaft; DAIK expedition, 2003–2010. Late 19th / 20th Dynasty. Lacher-Raschdorff (2014), fig. 18. |
| 125/USC Tomb Title(s) Date Bibliography | <i>NN</i> ? Tomb shaft; DAIK expedition, 2003–2010. Late 19th / 20th Dynasty. Lacher-Raschdorff (2014), fig. 18. |
| 126/USC Tomb Title(s) Date Bibliography | <i>NN</i> ? Tomb shaft; DAIK expedition, 2003–2010. Late 19th / 20th Dynasty. Lacher-Raschdorff (2014), fig. 18. |
| 127/USC Tomb Title(s) Date Bibliography | <i>NN</i> ? Tomb shaft; DAIK expedition, 2003–2010. Late 19th / 20th Dynasty. Lacher-Raschdorff (2014), fig. 18. |

| 128/USC | NN ? |
|--------------|---|
| Tomb | Tomb shaft; DAIK expedition, 2003–2010. |
| Title(s) | |
| Date | Late 19th / 20th Dynasty. |
| Bibliography | Lacher-Raschdorff (2014), fig. 18. |

Unas South Cemetery: Decontextualised Tomb Elements

| 129/USC | ///-y /// of the Mansion of Gold (?) |
|--------------|---|
| Title(s) | [B] /// n.y pr nwb /// |
| Date | Late 18th / early 19th Dynasty. |
| Items | 111. Architectural elements |
| Comments | Saqqara Magazine, SAK 93–12—pyramidion (6 fragments) Found south of the pyramid of Iniuia (009/USC). Van Dijk (1993b), 8, suggests to reconstruct the name of the owner as Iny, possibly the same man as the homonymous scribe of the treasury (<i>sš pr-hd n.y nb t</i>;<i>.wy</i>), a colleague of Maya (027/USC), and named in the latter's tomb, see Martin (2012), scenes [6] and [38]. Perhaps the same man as Iny (142/USC). See also Berlandini (1981), 9–20: socle Cairo, Egyptian Museum JE 14126, a monument of Amenemone named Iny, dedicated to Hathor, bearing the titles <i>im.y-r sš.w mr.y n.y nb t;.wy; sš pr-hd n.y nb t;.wy; sš pr-hd Imn-m-in.t/ Iny</i>. |
| Bibliography | |
| 130/USC | ///-wiz ? |
| Title(s) | ? |
| Date | 19th Dynasty. |
| Items | I. Reliefs |
| | 1. Saqqara Magazine, excavation no. 2002-R53 |
| Comments | Found reused in a secondary wall around shaft 2002/8 (099/ |
| | USC). |
| Bibliography | , Raven/Van Walsem (2014), 166, no. 133, fig. on p. 167. |
| , | |
| 131/USC | ///-m-ḥȝt ? |
| Title(s) | ? |
| Date | Late 18th Dynasty. |
| Items | 111. Architectural elements |
| - | 1. Saqqara Magazine, excavation no. unknown—red quartzite pyramidion (fragment) |
| Comments | Found west of the tomb of Horemheb (046/USC). Schneider (1996), 93–94, reconstructs the owner's name as |
| | Ptahemhat, and identifies him with the high priest of Ptah also known as Ty (408/USC). However, no traces of the man's |
| | title(s) are preserved on the pyramidion fragment. |
| Bibliography | Schneider (1996), 93–94 [NK 12], pls 101, 106. |

| 132/USC | ///-ms(.w) ? |
|---|---|
| Title(s) | ? |
| Date | Late 18th /early 19th Dynasty. |
| Items | ıv. Stelae |
| | 1. Saqqara Magazine, obj. no. 17002 (fragment of lower part) |
| Comments | Found at the Unas Valley Temple, 1970. |
| Bibliography | Moussa (1981), 76, no. 6, pl. 8b. |
| | |
| 133/USC | $\dot{h}(\dot{l})$ -p.t Physician |
| Title(s) | [B] swnw |
| | [C] <i>sš</i> |
| Date | 19th Dynasty. |
| Items | ıv. Stelae |
| | 1. Saqqara Magazine, excavation no. SAK 2013 R-50—round- |
| | topped, fragment |
| Comments | Found reused in a drystone wall built around the rim of the |
| | shaft of the tomb of Ry ($\circ_38/$ USC). |
| Bibliography | PN I, 71.3; Raven (forthcoming), cat. 18. |
| | |
| 134/USC | <i>Ith-ms</i> Fan Bearer of the <i>iwi.t</i> -troops of the King |
| 134/USC Title(s) | <i>Thms</i> Fan Bearer of the <i>iwi.t</i> -troops of the King [A] <i>t</i> ₃ <i>y</i> [- <i>sry.t</i>] <i>n.y t</i> ₃ <i>iwi.t n.y pr-</i> ² 3 <i>.w.s.</i> |
| 134/USC Title(s) Date | <i>I'h-ms</i> Fan Bearer of the <i>iwi.t-</i> troops of the King[A] <u>t</u> ₃ y[-sry.t] n.y t; <i>iwi.t n.y pr-?; '.w.s.</i> Ramesside. |
| Title(s) | [A] <u>t</u> ₃ y[-sry.t] n.y t ₃ <i>i</i> w' <i>i</i> .t n.y pr-' ₃ '.w.s. |
| Title(s) Date | [A] <u>t</u>₃y[-sry.t] n.y t₃ iw i.t n.y pr-i₃ i.w.s. Ramesside. I. Reliefs |
| Title(s) Date Items | [A] tʒy[-sry.t] n.y tȝ tw tl.t n.y pr-tȝ t.w.s. Ramesside. I. Reliefs Saqqara Magazine, excavation no. D 3/4–18.6 |
| Title(s) Date | [A] tʒy[-sry.t] n.y tȝ tw tl.t n.y pr-tȝ t.w.s. Ramesside. I. Reliefs Saqqara Magazine, excavation no. D 3/4–18.6 |
| Title(s) Date Items Bibliography 135/USC | [A] tʒy[-sry.t] n.y tȝ tw tl.t n.y pr-tȝ t.w.s. Ramesside. I. Reliefs Saqqara Magazine, excavation no. D 3/4–18.6 |
| Title(s) Date Items Bibliography | [A] tʒy[-sry.t] n.y tʒ iw 'i.t n.y pr-'3 '.w.s. Ramesside. I. Reliefs I. Saqqara Magazine, excavation no. D 3/4–18.6 PN I, 12.19; Munro (1988), 78–79. |
| Title(s) Date Items Bibliography 135/USC | [A] tʒy[-sry.t] n.y tȝ ṫw ṫ.t n.y pr-tȝ tw.s. Ramesside. I. Reliefs I. Saqqara Magazine, excavation no. D 3/4–18.6 PN I, 12.19; Munro (1988), 78–79. 'Imn-m-/// Child of the Nursery |
| Title(s) Date Items Bibliography 135/USC Title(s) | [A] t₃y[-sry.t] n.y t₃ iw^ci.t n.y pr-^c₃ ·.w.s. Ramesside. I. Reliefs 1. Saqqara Magazine, excavation no. D 3/4–18.6 PN I, 12.19; Munro (1988), 78–79. <i>Imn-m-///</i> Child of the Nursery [B] hrd n.y k₃p |
| Title(s) Date Items Bibliography 135/USC Title(s) Date | [A] $t_{3}y[-sry.t] n.y t_{3} iw^{c}l.t n.y pr^{-c_{3}}w.s.$ Ramesside. I. Reliefs 1. Saqqara Magazine, excavation no. D $3/4-18.6$ <i>PN</i> I, 12.19; Munro (1988), 78–79. <i>Tmn-m-///</i> Child of the Nursery [B] $hrd n.y k_{3}p$ Late 18th Dynasty. III. Architectural elements 1. Saqqara Magazine, excavation no. SAK 93–17—pyramidi- |
| Title(s) Date Items Bibliography 135/USC Title(s) Date Items | [A] tyy[-sry.t] n.y t; iw'i.t n.y pr-'; '.w.s. Ramesside. I. Reliefs 1. Saqqara Magazine, excavation no. D 3/4–18.6 PN I, 12.19; Munro (1988), 78–79. 'Imn-m-/// Child of the Nursery [B] hrd n.y ksp Late 18th Dynasty. III. Architectural elements 1. Saqqara Magazine, excavation no. SAK 93–17—pyramidion |
| Title(s) Date Items Bibliography 135/USC Title(s) Date | [A] tyy[-sry.t] n.y t; iw'i.t n.y pr-'; '.w.s. Ramesside. I. Reliefs I. Saqqara Magazine, excavation no. D 3/4–18.6 PN I, 12.19; Munro (1988), 78–79. 'Imn-m-/// Child of the Nursery [B] hrd n.y k;p Late 18th Dynasty. III. Architectural elements I. Saqqara Magazine, excavation no. SAK 93–17—pyramidion – Found east of the tomb of Iniuia (009/USC). |
| Title(s) Date Items Bibliography 135/USC Title(s) Date Items | [A] tyy[-sry.t] n.y t; iw'i.t n.y pr-'; '.w.s. Ramesside. I. Reliefs 1. Saqqara Magazine, excavation no. D 3/4–18.6 PN I, 12.19; Munro (1988), 78–79. <i>Imn-m-///</i> Child of the Nursery [B] hrd n.y k;p Late 18th Dynasty. III. Architectural elements 1. Saqqara Magazine, excavation no. SAK 93–17—pyramidion Found east of the tomb of Iniuia (009/USC). Van Dijk (1993b), 8, suggests this could be Amenemheb, fa- |
| Title(s) Date Items Bibliography 135/USC Title(s) Date Items | [A] tyy[-sry.t] n.y t; iw'i.t n.y pr-'; '.w.s. Ramesside. I. Reliefs 1. Saqqara Magazine, excavation no. D 3/4–18.6 PN I, 12.19; Munro (1988), 78–79. <i>Tmn-m-///</i> Child of the Nursery [B] hrd n.y k3p Late 18th Dynasty. III. Architectural elements 1. Saqqara Magazine, excavation no. SAK 93–17—pyramidion Found east of the tomb of Iniuia (009/USC). Van Dijk (1993b), 8, suggests this could be Amenemheb, father of Pay (017/USC), although he is not otherwise associ- |
| Title(s) Date Items Bibliography 135/USC Title(s) Date Items | [A] tyy[-sry.t] n.y t; iw'i.t n.y pr-'; '.w.s. Ramesside. I. Reliefs 1. Saqqara Magazine, excavation no. D 3/4–18.6 PN I, 12.19; Munro (1988), 78–79. <i>Imn-m-///</i> Child of the Nursery [B] hrd n.y k;p Late 18th Dynasty. III. Architectural elements 1. Saqqara Magazine, excavation no. SAK 93–17—pyramidion Found east of the tomb of Iniuia (009/USC). Van Dijk (1993b), 8, suggests this could be Amenemheb, fa- |

| 136/USC Title(s) | <i>'Imn-m-/// ///</i> of the King [?] /// n.y nb t3.wy |
|---------------------|--|
| Date | 19th Dynasty. |
| Items | v. Burial equipment |
| | 1. Saqqara Magazine, excavation no. 75-S 11—faience cano- pic jar fragment |
| Comments | Found on the surface west of the tomb of Horemheb (046 / USC). |
| Bibliography | Schneider (1996), 47, no. 293, pls 30, 72. |
| 137/USC | <i>Imn-m-ḥb/P3-R^c-m-ḥb</i> & <i>Ptḥ-m-ḥb</i> Chief of Goldsmiths |
| Title(s) | $[D] hr.y nby.w \bullet hr.y nby.w n.w nb t_3.wy$ |
| Date | Late 18th / early 19th Dynasty. |
| Items | III. Architectural elements |
| | 1. Cairo, Egyptian Museum JE 46190—jamb |
| | 2. Cairo, Egyptian Museum JE 46191—jamb |
| | IV. Stelae |
| | 1. Cairo, Egyptian Museum JE 18925 = TN 27.3.25.15 (Amen- emheb/Paraemheb) |
| Comments | The jambs were found reused in the monastery of Apa Jeremias. |
| | – Amenemheb and Ptahemheb, who both bear the same title, |
| | share in the two door jambs, which suggests they shared in a single tomb (if not the two names in fact refer to the same |
| | person). |
| | Ptahemheb and Amenemheb might possibly be the sons of Amenemone (213/TPC). |
| Bibliography | PM III/2, 669, 736–737; <i>PN</i> I, 28.14; 114.13; 140.2; Pasquali (2017), |
| bibliography | 571; Staring (2016b), 367–370; Martin (1995), 14–15, no. 65; Ga- |
| | balla (1979c), 80–82, fig. 3, pl. 16b; Châban (1917), 180–182, nos |
| | 14–15. |
| 138/USC | Imn-m-ip.t ? |
| Title(s) | [?] wr n.t imnt.t |
| Date | 19th Dynasty (?) |
| Items | 111. Architectural elements |
| | 1. Saqqara Magazine, no. 16697—lintel |
| Comments | The same man as (139/USC)? |
| Bibliography | PN I, 27.18; Moussa (1984–1985), 35, pl. 1. |

| 139/USC | <i>Imn-m-ip.t</i> God's Father (of Ptah) |
|--------------|---|
| Title(s) | [A] w'b'.wy shtp /// n.y Pth \blacklozenge nb-nmt.wt m r-st3.w |
| | [E] $it-n\underline{t}r mr.y n\underline{t}r (n.y Pth) \blacklozenge hm-n\underline{t}r (tp.y) n.y Mw.t-hnti.t-$ |
| | `b.wy-n <u>t</u> r.w |
| Date | 19th Dynasty. |
| Items | II. Statues |
| | 1. Saqqara, Imhotep Museum inv. no. D 3/4–17.86—dyad |
| Comments | The same man as (138/USC)? |
| Bibliography | PN 1, 27.18; Munro (1988), 77–78, pls 8–9. |
| 140/USC | <i>Imn-htp(.w)</i> Chief Steward of the King |
| Title(s) | [A] $t_{3}[y] - ///$ |
| | $[\mathbf{B}] im.y-r \ pr \ wr \ n.y \ nb \ tz.wy$ |
| Date | Ramesside. |
| Items | 1. Reliefs |
| | 1. Saqqara Magazine, excavation no. D 4/4–16.86—relief fragment |
| Comments | Son of <i>Dhw.ty-nht</i> , possibly the owner of tomb o6o/usc, who |
| | bore the same title. It cannot be excluded that the relief block |
| | in fact derives from his father's tomb. |
| Bibliography | PN 1, 30.12; Munro (1988), 78. |
| 141/USC | <i>Imn-htp Hwy</i> Chief Steward in Memphis |
| Title(s) | [A] $im.y.ib$ $n.y$ Hr m $pr=f \bullet ir.y.p^c.t$ $h_3.ty^{-c} \bullet mh-ib$ mnh $n.y$ $nb=f$ |
| | • $r shrr m t_3 r dr=f \bullet smr w.ty \bullet sd_3.wty-bi.ty$ |
| | [B] $im.y-r pr wr \neq im.y-r pr wr m Mn-nfr \neq im.y-r pr wr n.y nsw$ |
| | ♦ im.y-r pr wr n.y nsw m Inb.w-hd ♦ im.y-r pr n.y Mn-nfr ♦ |
| | ỉm.y-r pr n.y ḥd॒-nbw ♦ ỉm.y-r ḥȝs.wt m tȝ r dr=f |
| | [C] sš nsw ♦ sš nsw m³ mr.y=f ♦ sš nsw nfr.w |
| | [D] <i>im.y-r k3.t m hnm.t Pth</i> |
| | [E] <i>im.y-r hm.w-ntr m hw.t Shm.t</i> ♦ <i>hm-ntr wr.t hk3.w</i> ♦ sšm.w- |
| | ḥb n.y Ptḥ rs.y ỉnb=f n.y nṯr.w nb.w Inb.w-ḥḏ |
| Date | Late 18th Dynasty, <i>temp</i> . Amenhotep 111. |
| Items | ı. Reliefs |
| | London, private collection Salomon Aaron (David Aaron Ancient Art)—fragment, mentioning his son Ipy [372] |
| | II. Statues |
| | |
| | 1. Cairo, Egyptian Museum, no number |

111. Architectural elements

- 1. Florence, Museo Egizio 2610—pyramidion
- 2. Leiden, Rijksmuseum van Oudheden AM 6-b—pyramidion

ıv. Stelae

- 1. Cairo, Egyptian Museum CG 763
- 2. Florence, Museo Egizio 2567 (with his son Ipy [372])
- **3.** Saqqara Magazine (found reused in the 'Court of Octagons', monastery of Apa Jeremias)

v. Burial equipment

- 1. Florence, Museo Egizio 2338-calcite jar
- 2. Florence, Museo Egizio 2339—calcite jar
- 3. Leiden, Rijksmuseum van Oudheden AM 2—canopic chest
- 4. Leiden, Rijksmuseum van Oudheden AH 126—wooden chair leg
- **5.** St. Petersburg, State Hermitage Museum дв-999—shabti coffin

v11. Varia

- 6. Florence, Museo Egizio 3078—calcite cubit measure
- 7. Florence, Museo Egizio 3080-calcite model palette
- 8. New York, Metropolitan Museum of Art 37.2.1—calcite model palette
- **9.** Paris, Musée du Louvre AF 483 = Salt no. 833—calcite model palette

VIII. Extra-sepulchral

- 1. New York, Metropolitan Museum of Art 08.205.3—offering table, from Memphis
- 2. Oxford, Ashmolean Museum 1913.163—statue fragment, from Memphis
- **3.** Mit Rahineh, Mathaf Ramsis MO27—calcite embalming table (found at Kôm Tumân)
- 4. Cairo, Egyptian Museum JE 27862 = CG 1169—fragment of a scribe's statue, found at Memphis "*bei der kleinen Ramsesstatue*", cf. Borchardt (1934), 88

Comments – Amenhotep Huy is the father of Ipy, chief steward in Memphis [372]; and possibly the brother of the Vizier Ramose (TT 55), *temp.* Amenhotep III/Amenhotep IV/Akhenaten.

A. Mariette's *inventaire* of the Bulaq Museum (Pasquali 2017, 570) records another fragment of a wooden chair, (JE) 15033,

Bibliography PM III/2, 702–703, 835, 836; PN I, 30.12; Urk IV, 1801–1802; Gräzer Ohara (2020), 248–251; Youssef (2017), 68–78, pl. 55; Pasquali (2017), 570; (2012), 133–138; Giovetti/Picchi (2015), cat. V.13, 15, 19; Mathieu (2012), 839–840 (*fragment Daressy*); Schulz (1992), 374, no. 216, pl. 97; Berlandini (1977), 32 n. 2; Bosticco (1965), 38–39, no. 32; Helck (1958), 302–304 (Vizier Ramose, TT 55), 368–370, 483–485, no. 14; Hayes (1938); Borchardt (1934), 88; Petrie (1913), 33–36, pls 78 [bottom right], 79–80; (1909), 7, pls 9, 18; (1903), 45, pl. 36 [below]; Boeser (1912), 1, pl. 1; Quibell (1912), pl. 84.

| 142/USC | <i>Iny</i> Overseer of the Gold Workers of the King |
|--------------|---|
| Tomb | H8, A. Mariette, 8 February 1861. |
| Title(s) | [A] $mrr nb=f hr bi.t=f \blacklozenge hs.y \Im n.y ntr nfr$ |
| | [D] <i>im.y-r nby.w n.w nb t3.wy</i> ♦ <i>im.y-r hmw.t m Šm^c.w T3-mh.w</i> |
| | ♦ rh sšt; m hw.wt-nbw |
| Date | Late 18th / early 19th Dynasty. |
| Items | IV. Stelae |
| | 1. Cairo, Egyptian Museum JE 15115 = TN 14.1.25.5 |
| Comments | The same man as $///.y$ (129/USC)? |
| Bibliography | PM 111/2, 667; PN 1, 33.16; Gaballa (1977b), 125–126, pls 23.3, |
| | 23.A[2]; Mariette (1885), fig. on p. 450 [H8] (with mistakes in |
| | the text); (1872), 20, pl. 62.b. |
| | |
| 143/USC | 'Inw-/// Chief of Hour Watchers |
| Title(s) | [E] hr.y wnw.ty(w) smn hr.y ms wdn.w n.y pr Pth |
| Date | Early Ramesside. |
| Items | IV. Stelae |
| | 1. Saqqara Magazine, excavation no. unknown (rectangular |
| | stela fragment) |
| Comments | Found when a sondage was made for the EAO, 1989 (K. Daoud), |
| | south of the inner courtyard of Horemheb (046/USC). |
| Bibliography | |
| | Daoud (1993), 261–265, pls 26.2, 27. |
| | |

| 144/USC | <i>Try</i> Scribe of the Temple of Ramesses II in the House of Amun |
|--------------|--|
| Tomb | LS 26, C.R. Lepsius, 1843 |
| Title(s) | [C] sš m t; hw.t Wsr-m; t-R ^c -stp[.n]-R ^c m pr.w Imn |
| Date | 19th Dynasty, <i>temp</i> . Ramesses 11, or later. |
| Items | IV. Stelae |
| | 1. Present location unknown |
| Bibliography | РМ III/2, 667; <i>PN</i> I, 39.11; L <i>D Text</i> , I, 182, pl. 33. |
| | |
| 145/USC | <i>Itt</i> Steward |
| Title(s) | [B] <i>im.y-r pr</i> |
| Date | Late 18th / early 19th Dynasty. |
| Items | IV. Stelae |
| | 1. Saqqara Magazine, excavation no. 2003-R34 (fragment) |
| Comments | Found near the forecourt of Meryneith $(032/USC)$. |
| Bibliography | Raven/Van Walsem (2014), 170, no. 155, fig on p. 171. |
| 017 | |
| 146/USC | Y-ny-y Steward |
| Title(s) | [B] <i>im.y-r pr</i> |
| | [C] sš nsw |
| Date | Ramesside. |
| Items | II. Statues |
| | 1. Saqqara Magazine—kneeling statue fragment D 3/4- |
| | 4.86a |
| Bibliography | Munro (1988), 75, 78. |
| | |
| 147/USC | Wp(i)-w3wt-ms(.w) Overseer of the Double Granary of Up- |
| | per and Lower Egypt |
| Title(s) | $[A] ir.y-p^{c}.t \ hs.ty-c$ |
| | [B] im.y-r šnw.ty n.y nb tȝ.wy ♦ im.y-r šnw.ty n.y Šm ^c .w Mḥ.w |
| | [C] $s \check{s} w d \dot{h} . w \blacklozenge s \check{s} w d \dot{h} . w n. y nb t ; wy \blacklozenge s \check{s} m \underline{d} ; t n \underline{t} r \blacklozenge s \check{s} n s w \blacklozenge s \check{s}$ |
| | nsw wdh.w n.y nb tȝ.wy ♦ sš nsw mȝ' mr.y=f |
| Date | Late 18th Dynasty. |
| Items | I. Reliefs |
| | 1. Saqqara Magazine, excavation no. (?) (relief fragment or |
| | doorjamb?) |
| | 2. Saqqara Magazine, excavation no. SAK 2009-R31 |
| | III. Architectural elements |
| | 1. Cairo, Egyptian Museum TN 26.11.24.4—column |
| | / W1 |

| Comments Bibliography | IV. Stelae Berlin, Ägyptisches Museum 7316 The relief-blocks were found at the southwest chapel of the tomb of Horemheb (046/USC), 1975–1977, and south of the tomb of Ptahemwia (025/USC). PM III/2, 734; PN I, 77.23; Schneider (1996), 94 [NK 19], pl. 102; Berlandini (1982), 99 n. 3, pl. 14; Roeder (1924), 134–136; Anonymous (1899), 161–162, no. 7316, fig. 34. |
|--------------------------|---|
| 148/USC | <i>B₃k-dhw.ty</i> Chief Charioteer of the Residence (?) |
| Title(s) | $[\mathbf{F}] hr.y \ ktn \ n(y) \ hnw \ (?)$ |
| Date | Late 19th / early 20th Dynasty. |
| Items | II. Statues |
| | 1. Saqqara Magazine, excavation no. 2010-7—naophorous |
| | statue, 2 fragments, joined |
| Comments | Found at the tomb of NN (082/USC) |
| Bibliography | Raven (2020b), 168, cat. 3, fig. on p. 169. |
| 149/USC | <i>P</i> ₃ <i>y</i> ? |
| Title(s) | ? |
| Date | Ramesside. |
| Items | 111. Architectural elements |
| | 1. Saqqara Magazine, no. 17021—lintel fragment |
| Comments | Found at the Unas Valley Temple area, 1970. |
| Bibliography | Moussa (1981), 77, no. 12. |
| 150/USC | <i>P3-'Itn-m-hb</i> Royal Butler |
| Title(s) | [A] hs.y n.y ntr nfr |
| ~ / | [B] wb; nsw |
| Date | Late 18th Dynasty, <i>temp</i> . Horemheb. |
| Items | 1. Reliefs |
| | 1. Leiden, Rijksmuseum van Oudheden АМТ 1–35 |
| | IV. Stelae |
| | 1. Leiden, Rijksmuseum van Oudheden AP 52 |
| | VII. Varia |
| | 1. Leiden, Rijksmuseum van Oudheden AH 140c—fragment of wooden stick |
| Comments | Possibly the owner of of tomb $_{082/USC}$ (?) |
| Bibliography | РМ III/2, 709–711; <i>PN</i> I, 102.7; Weiss (2020–2021); Gessler-Löhr |
| | (1989), 27–34 (esp. 31); Boeser (1911), 1–5, pls 1–18. |

| 151/USC Title(s) | P3-n-ImnChamberlain (?)[A] $ir.y-p^c.t < h3.ty-c < rshrrmt3 r [dr=f]$ |
|---------------------|---|
| | $[\mathbf{B}] /// t_{3}.wy \bullet im.y \ [is?]$ |
| Date | Late 18th / early 19th Dynasty. |
| Items | I. Reliefs |
| | 1. Saqqara Magazine, excavation no. SAK 2010-R45 (door- jamb fragment) |
| Comments | Found at the anonymous tomb of <i>NN</i> (082/USC). |
| Bibliography | <i>PN</i> 1, 106.8; Raven (2020b), 126, cat. 112, figs on p. 127. |
| Dibilography | <i>F</i> 1, 190.0, Raven (2020 <i>b</i>), 120, eat. 112, 113 off p. 127. |
| 152/USC | <i>P3-n-Rnn-wtt</i> Chief of Medjay |
| Title(s) | [F] wr n.y mdʒy.w |
| Date | Ramesside. |
| Items | ı. Reliefs |
| | 1. Cairo, Egyptian Museum inv. no. unknown |
| Comments | Found reused in the monastery of Apa Jeremias. |
| Bibliography | РМ III/2, 669; <i>PN</i> I, 109.16–17; Quibell (1912), 145, pl. 81.2. |
| | |
| 153/USC | <i>P3</i> - <i>n</i> - <i>dw</i> ³ Royal Scribe of the King |
| Title(s) | [C] sš nsw n.y nb t3.wy |
| Date | Late 18th to 19th Dynasty. |
| Items | v. Burial equipment |
| Comments | Saqqara Magazine, excavation no. 75-S 30—canopic jar Found at the tomb of Horemheb (046/USC), northern lateral magazine (B). |
| | A sculptor (<u><i>isy-mds.t</i></u>) named Pendua is mentioned in a vis- |
| | itors' graffito in the tomb of Horemheb (046/USC), see Van |
| | Pelt/Staring (2019), fig. 35. |
| Bibliography | <i>PN</i> I, 112.9; Schneider (1996), 25, no. 113, pls 18, 60; Martin (1989), |
| | pl. 48 (canopic jar <i>in situ</i>). |
| | |
| 154/USC | <i>P₃</i> - <i>nh</i> sy Scribe of the Altar of the Royal Household |
| Title(s) | $[\mathbf{A}] w^{c} i k r$ |
| | [B] <i>im.y-r</i> ; <i>šnw.ty</i> /// ♦ /// ḥm.wt |
| | [C] sš wdh.w n.y ip.t-nsw |
| Date | Late 18th Dynasty. |
| Items | 1. Reliefs |
| | 1. Saqqara Magazine, excavation no. 1999-R18 |
| | IV. Stelae |
| | 1. Berlin, Ägyptisches Museum 7317 (fragment of IV.2) |
| | 2. Saqqara Magazine—upper right corner (fragment of IV.1) |

| Comments Bibliography | Found south of the tomb of Horembeb (046/USC), 1982 and 1999. PM 111/2, 733; <i>PN</i> 1, 113.13; Raven et al. (2011b), 64, no. 39, fig. 1.16 and on p. 65; Martin (1997), 48, no. 341, pl. 100; Roeder (1924), 139–142. |
|--|---|
| 155/USC Title(s) Date Items Comments Bibliography | <i>P;-nḥt-m-ddw</i> ? ? (Late) Ramesside. IV. Stelae 1. Saqqara Magazine, excavation no. SAK 2009-R21 Found in the forecourt of Khay (051/USC), burial 2009/20. Raven et al. (2010), 21–22, fig. 17. |
| 156/USC Title(s) | <i>P3-R^c-m-hb</i> Great Overseer of Cattle of Amun [B] <i>im.y-r ih.w</i> ♦ <i>im.y-r ih.w wr n.y Imn</i> ♦ <i>im.y-r ih.w n.w Imn</i> n.y t3 hw.t Wsr-m3^c.t-R^c-stp.n-R^c m pr Imn |
| Date | 19th Dynasty. |
| Items | v. Burial equipment |
| | Cairo, Egyptian Museum CG 4322—canopic jar Cairo, Egyptian Museum CG 4323—canopic jar New Haven, Yale University Art Gallery 13.1.1953 (P.M. 6263)—canopic jar Rouen, Musée départemental des antiquités, inv. no. unknown—shabti Saqqara Magazine excavation no. 87–153—shabti (from fill of the northern lateral chapel (B) of Maya (028/USC) |
| Comments | A relief fragment depicting a man named Paraemheb with his four sons was found in the tomb of Khay (051/USC): SAK 2009- R19, see Raven et al. (2010), 9, fig. 6. |
| Bibliography | PM 111/2, 771, 772; <i>PN</i> I, 114.13; K <i>RI</i> 111, 376; Pasquali (2017), 572; Staring (2014–2015), 67, no. 4; Raven (2001b), 44, cat. 196, pl. 37; Haring (1997), 444; Scott 111 (1986), 116, no. 65; Reisner (1967), 218–220, pls 54, 57; Loret (1880), 151, no. 4. |
| 157/USC Title(s) Date Items | <i>P;-h;-rw</i> Overseer of Wab Priests [E] <i>im.y-r; w^cb.w</i> 19th Dynasty. IV. Stelae 1. Saqqara Magazine, excavation no. 2002-R32 (fragment) |

| Comments Bibliography | From the fill around shaft 2002/8 (099/USC). Raven/Van Walsem (2014), 164–166, no. 128, fig. on p. 165. |
|--------------------------|--|
| 158/USC Title(s) | P3- hm -ntrHigh Priest of Ptah[A] $ir.y$ - $p^c.t$, $h3.ty$ - $c^{\bullet} c^{\bullet}$ mrw.t \bullet w ^c $ikr \bullet$ mr.y $nb=f$ m3 $^{\circ} \bullet$ mrw.t=fmnti m pr-nsw \bullet smr [w ^c .ty] \bullet stp mdw.t \bullet tit Iwn-mw.t=f $pw \bullet /// ck$ hr $nb=f$ m s3r.t=f |
| Date Items | [E] m3 sšt3 ntr.w nb.w ♦ hr.y-sšt3 m r-pr.w ♦ sm wr-hrp-hmw.w Early 19th Dynasty, temp. Seti I–Ramesses II (?) I. Reliefs 1. Stockholm, Medelhavsmuseet 32011 = NME 038A 2. Stockholm, Medelhavsmuseet 32013 = NE 037A,B |
| | 3. Stockholm, Medelhavsmuseet 32014 = NME 053—joins no. 4 4. Stockholm, Medelhavsmuseet 32015 = NME 054—joins no. 3 11. Statues |
| | Cairo, Egyptian Museum JE 89046—naos with statue V. Burial equipment Berlin, Ägyptisches Museum 33—anthropoid sarcophagus London, British Museum EA 18—anthropoid sarcophagus |
| | Toulouse, Musée Georges Labit 49.289—canopic jar VII. Varia Leiden, Rijksmuseum van Oudheden AAL 157a-c—calcite palette fragments Sagaara Magazing georgetion på 85–85 fragment of a |
| Comments | 2. Saqqara Magazine, excavation no. 87–89—fragment of a calcite writing palette(?) – Father of (Pa-)Rahotep (020/USC). – The statue was found reused in the ruins of the monastery of Apa Jeremias (1950), along with a number of additional inscribed material believed to derive from his tomb (Gaballa |
| Bibliography | 1974, 21); these items are not mentioned in PM III/2, 708–709. The palette (?) fragment found at the tomb of Maya (028/USC), northwest chapel (E). PM III/2, 708–709; PN I, 15.16; HTBM 9, 21–22, pl. 17; Raedler (2011), 137, 139 table 1; Raven (2001b), 24 [cat. 32], pl. 31; Maystre (1992), 142–145, docs 94–102; Gaballa (1974), 21–24, pl. 2b–c (with further references); Peterson (1969), 5–15. |

| 159/USC | <i>P₃-ḥry-pdt</i> Excellent Scribe |
|--------------|--|
| Title(s) | [C] sš iķr |
| Date | 19th Dynasty. IV. Stelae |
| Items | |
| | 1. Saqqara Magazine, excavation nos 2002-R22, 2002-R23 (fragments) |
| Comments | Found at the tomb of Meryneith (032/USC), subterranean com- |
| Comments | plex, corridor E, niche 12 |
| Bibliography | - |
| 210110814711 | |
| 160/USC | <i>P</i> ₃ -š <i>d</i> Lector Priest |
| Title(s) | [E] <u>h</u> r.y- <u>h</u> b |
| Date | Ramesside. |
| Items | ıv. Stelae |
| | 1. Saqqara Magazine, excavation no. (?) (fragment) |
| Comments | Found at subsidiary shaft L east of the pylon of Maya ($028/USC$). |
| Bibliography | <i>PN</i> 1, 119.13; Martin (2012), 56–57, no. 30, pl. 66. |
| | |
| 161/USC | <i>Pyizy</i> Overseer of Cattle |
| Title(s) | $[\mathbf{B}] im.y-r \ ih.w \blacklozenge im.y-r \ pr-hd \ n.y \ nb \ t3.wy$ |
| _ | [C] $s \check{s} n s w$ [or: $s \check{s} n s w n.y pr-\underline{h} d n.y nb t; wy$] |
| Date | Late 18th or early 19th Dynasty. |
| Items | I. Reliefs |
| _ | 1. Saqqara Magazine |
| Comments | - Found in shaft F outside the NW-corner of the tomb of Paser |
| | (021/USC). |
| | - Martin (1985), 16 n. 6: a shabti (83-S65) of a scribe Pyiay |
| | found in shaft B of the tomb of Tia $(057/USC)$. |
| Bibliography | <i>PN</i> I, 129.25; Martin (1985), 16–17 [iv; v], pl. 26. |
| 162/USC | Pth-m-hb ? |
| Title(s) | ? |
| Date | New Kingdom. |
| Items | I. Reliefs |
| | 1. Cairo, Egyptian Museum TN 1.7.24.2 |
| Comments | Blocks found reused in the monastery of Apa Jeremias |
| | The block's reverse has a scene of <i>Ky-iri</i> (199/USC), indicat- |
| | ing the block was reused by one of the two tomb owners. |
| Bibliography | РМ III/2, 668; <i>PN</i> I, 140.2; Quibell (1912), 145, pl. 80.2. |
| 317 | |

| <i>Ptḥ-m</i>'y Scribe of the Treasury of the King [C] sš pr-ḥd ♦ sš pr-ḥd n.y nb tȝ.wy Late 18th/early 19th Dynasty. I. Stelae 1. Saqqara Magazine, no. 16902 (fragment) Found at the Unas Valley Temple area, 1970 |
|--|
| <i>PN</i> 1, 140.6; Moussa (1981), 76, no. 5, pl. 8a. |
| Pth(?)-ms(.w) Scribe [C] sš 19th Dynasty. IV. Stelae |
| 1. Saqqara Magazine, excavation no. 2003-R89 (fragment) From shaft 99/1, chamber B. |
| <i>PN</i> I, 140.9; Raven et al. (2011b), 64, no. 40, fig. on p. 65. |
| <i>Pth-ms(.w)</i> Overseer of Cattle of Amun |
| [A] $mrw.t[y] n.y nb t_3.wy \blacklozenge hs.y '_3 n.y ntr nfr$ |
| [B] <i>im.y-r ih.w</i> ♦ <i>im.y-r ih.w n.w Imn</i> ♦ <i>im.y-r pr wr n.y nsw.t ///</i> ♦ <i>im.y-r pr-hd</i> |
| [C] $s \check{s} nsw [n.y] pr.wy-hd \diamond s \check{s} nsw [n.y] nb tz.wy$ |
| Early 19th Dynasty. |
| I. Reliefs |
| Present location unknown (?)—relief block with <i>djed</i> pil- lar |
| 2. Present location unknown—blocks seen by Wilkinson at Saqqara, 1856 |
| 3. Private collection (sold at Christoph Bacher Ancient Art, |
| Austria) |
| 4. Saqqara Magazine—relief fragment, no. Ix (Martin (1985), pl. 26) |
| II. Statues |
| 1. Cairo, Egyptian Museum JE 27961 = CG 642—block statue |
| Blocks seen by Wilkinson at Saqqara, 1856: " opening of the mouth ceremony, one with Ptah and Sekhmet, and another with priests dragging sledge with chest with four sons of Horus." The description of the latter block seen by Wilkinson resembles block Hannover, Museum August Kestner 1935.200.192; see Loeben (2007), 88–89, cat. no. 82. |
| |

Bibliography PM 111/2, 667; 763; PN I, 140.9; KRI 111, 172–173; Staring (2014–2015), 58–59, no. 8; Van Dijk (1993), 161, with. fig. 27; Schulz (1992), 199–200, cat. 098; Bohleke (1991), 314; Berlandini (1988), 27, pl. 2A; Málek (1987), 122, 132; Martin (1985), 17, no. ix, pl. 26; Helck (1958), 394; Borchardt (1925), 188; Wilkinson MSS. X111, 25–26.

| 166/USC | Pth-ms(.w) ? |
|--------------|--|
| Title(s) | ? |
| Date | Late 19th Dynasty. |
| Items | I. Reliefs |
| | 1. Saqqara Magazine, excavation no. R94–75 |
| Comments | Found at the tomb of Pay (017/USC), north of northeast chapel |
| | (D) |
| Bibliography | <i>PN</i> 1, 140.9; Raven (2005), 48, no. 77, pl. 79. |
| 817 | |
| 167/USC | <i>Ptḥ-ms(.w) n.y Mn-nfr</i> Overseer of the Royal Household |
| Title(s) | [A] /// mr.y nb t3.wy |
| | [B] <i>im.y-r</i> ; <i>ip.t nsw</i> |
| | [C] sš nsw ♦ sš nsw m³ mr.y=f |
| Date | Late 18th Dynasty. |
| Items | I. Reliefs |
| | 1. London, British Museum EA 160 (fragment) |
| | 2. Melbourne, Ancient Times House (fragment; private col- |
| | lection) |
| | 3. Cairo, Egyptian Museum JE 90221 |
| | IV. Stelae |
| | 1. New York, Metropolitan Museum of Art 67.3 |
| | 2. Vatican, Museo Gregoriano Egizio 251 (fragment of lower |
| | part) |
| Bibliography | PM III/2, 308; <i>PN</i> I, 140.9; <i>HTBM</i> 10, 9–10, pls 4–5; Binder (2008), |
| | 308 [088]; Crocker (1990), 65–70, fig. 47; Málek (1981), 156–157; |
| | Zivie (1976), 217, no. 67; Botti/Romanelli (1951), 77–78, no. 124, |
| | pl. 60; Mercer (1914), 176–178; Budge (1909), 178, no. 642; Kamal |
| | (1905), 29–31 (MMA 67.3 as: "trouvée à Thèbes"). |
| | |
| 168/USC | My General |
| Title(s) | [C] sš nsw |
| | [F] <i>im.y-r mš</i> ^c |
| Date | 20th Dynasty, <i>temp</i> . Ramesses 111, year 15. |
| | , , , , , , , , , , , , , , , , , , , |

| Comments | This tomb is exclusively known through the tomb construction dossier written by the scribe Buqentuf, P. Cairo 52002, 52003, P. |
|--------------|--|
| Bibliography | MMA 3569 + Vienna 3934 + 3937 + 9352. <i>PN</i> I, 146.10; Soliman (2019); (2017); Olsen (2018), 31–65; Posener-Kriéger (1996); (1981); Quibell/Olver (1926), 172–173. |
| | 1 osener-Kneger (1990), (1981), Quiben/Olver (1920), 1/2–1/3. |
| 169/USC | <i>N₃-ḥr-ḥw-i</i> ; Charioteer of the King |
| Title(s) | [E] $[hm]$ tp.y n.y W3 <u>dy.t</u> |
| ine(b) | [F] $k\underline{t}n n.y nb t_{3.wy} \checkmark /// n.y nb t_{3.wy}$ |
| Date | Ramesside. |
| Items | I. Reliefs |
| items | 1. Saqqara Magazine, excavation no. R94–63. |
| Comments | Found east of outer courtyard of Pay $(017/USC)$ and Raia $(042/$ |
| Comments | USC) |
| Bibliography | , |
| bibliography | Raven (2005), 49–50, no. 80, pis 80–81. |
| 170/USC | <i>Ny Wab</i> Priest of the Front of Ptah |
| Title(s) | [E] $c_{k,w} hr \underline{dsr} m hw.t-nbw n.y Pth \bigstar wcb \bigstar wcb n.y hs.t n.y Pth \bigstar$ |
| 1100(0) | <i>w^cb hry nby</i> { <i>gb.ty</i> } (<i>n pr Pth</i>) |
| | [D] hmw |
| Date | 19th Dynasty. |
| Items | IV. Stelae |
| items | 1. Saqqara Magazine, excavation no. 2001-R277 (fragment |
| | joining no. 2) |
| | 2. Saqqara Magazine, excavation no. 2013-R31 (fragment |
| | joining no. 1) |
| | |
| | 3. Istanbul, Archaeological Museum inv. no. 10864—naos- shaped stela |
| Comments | Stela fragment IV.1 was found on the surface south of the south- |
| Comments | east chapel of Meryneith (O_{32}/USC) ; IV.2 was found reused in |
| | secondary drystone wall around rim of shaft of the tomb of Ry |
| | (038/USC). |
| Bibliography | (030/05C). PM III/2, 741; PN I, 181.18; Raven (2020a), 1310–1311; Staring |
| bibliography | (2016b), 366 n. 135; Raven/Van Walsem (2014), 162 [116], fig. on |
| | p. 163; Pörtner (1908), 6, no. 19, pl. 6; Maspero (1882), 120–122, |
| | |
| | no. 21. |
| 171/USC | Nb-wr (Nb-izw?) ? |
| Title(s) | ? |
| Date | : Late 18th Dynasty, <i>temp</i> . Akhenaten, after year 9. |
| Dale | Late 10th Dynasty, temp. Akhenaten, alter year 9. |

CATALOGUE OF NEW KINGDOM TOMBS AT SAQQARA

364

| Items | IV. Stelae |
|--------------|---|
| | 1. Saqqara Magazine, excavation no. 2008-R52 (gabled stela) |
| Comments | Found north of Ptahemwia (025/usc). |
| Bibliography | <i>PN</i> I, 184.9; Raven (2020b), 124 [105], fig. on p. 125; Raven et al (2008–2009), 12–13, fig. 8. |
| 172/USC | <i>Nb-mrw.t=f</i> Royal Butler |
| Title(s) | [A] hs.y '; n.y ntr nfr |
| | [B] wb3 nsw w ^c b ^c .wy ♦ wr swnw n.y nb t3.wy |
| | [C] sš nsw |
| Date | Late 18th to 19th Dynasty. |
| Items | VII. Varia |
| | 1. Saqqara Magazine, excavation no. 75-S 32—faience plaque |
| Comments | - Found at the tomb of Horemheb (046/USC), surface, at |
| | northeast corner of the second courtyard. |
| | - Perhaps of the same man: a shabti found on the surface west |
| | of the tomb of Paser (021/USC), see: Schneider (1996), 17; |
| | Martin (1985), cat. 42, pl. 34. |
| Bibliography | <i>PN</i> I, 185.6; Schneider (1996), 17, no. 59, pls 8, 55. |
| 173/USC | <i>Nfr-ms(.w)</i> Scribe of the Treasury of the King |
| Title(s) | [A] hs.y ; n.y ntr=f |
| | [C] sš pr.w-ḥd n.y nb tȝ.wy |
| Date | Ramesside. |
| Items | II. Statues |
| | 1. Saqqara Magazine (?)—Anubis-statue D 3/4–20.86 |
| Bibliography | <i>PN</i> I, 196.29; Munro (1988), 75–76, 79, pl. 6. |
| 174/USC | <i>Nḥ.y</i> Chief Guardian of the <i>pr-ḥnr</i> in Memphis |
| Title(s) | [B] [hr.y rwd].w n.y pr-hnr m Mn-nfr |
| Date | Late 18th /early 19th Dynasty. |
| Items | ıv. Stelae |
| | 1. Saqqara Magazine, excavation no. (?) (fragment) |
| Comments | Found near the south-east corner of the inner courtyard of the |
| | tomb of Pay (017/USC). |
| Bibliography | <i>PN</i> I, 217.19; Raven (2005), 48–49, no. 82, pls 78, 82; Van Dijk (1995), 21. |
| | |

| 175/USC | Nht-mnt(.w) ? |
|--------------|--|
| Title(s) | [A] $hsy 3 n.y ntr nfr \bullet t3y-hw hr wnm.y n.y nsw$ |
| Date | Late 19th Dynasty. |
| Items | I. Reliefs |
| Comments | Saqqara Magazine, no. unknown Found at the monastery of Apa Jeremias, reused in a niche, room 1811 (DAIK archaeological expedition, 1981). Another block (door jamb fragment) found in <i>Westmausoleum 1823</i> is anonymous and preserves the titles <i>sšm.w-hb</i> and <i>hs.y '3 n.y ntr nfr</i>. It is uncertain whether the elements also belonged to Nakhtmontu. A block naming the <i>s3b Mnt</i>(.<i>w</i>)-<i>n</i>[<i>ht</i>] as the father of the /// <i>n.y nb t3.wy /// NN</i>, was found near the Step Pyramid Complex in 1985, Ibrahim Aly (1998), 221–222, pl. 23a. |
| Bibliography | <i>PN</i> I, 210.17; Raue in Grossmann (2009), 73–77, pl. 19a–b. |
| 176/USC | Nht.y ? |
| Title(s) | ? |
| Date | Ramesside. |
| Items | IV. Statues |
| | 1. Saqqara Magazine—Anubis-statue D 3/4–20.86 |
| Bibliography | <i>PN</i> 1, 212.9; Munro (1988), 76, 79, pl. 7. |
| 177/USC | Nht.y / Nht-ty ? |
| Title(s) | ? |
| Date | Late 18th to 19th Dynasty. |
| Items | vi. Offering tables |
| | 1. Saqqara Magazine, excavation no. 87–60 |
| Comments | Found at the tomb of Maya ($028/USC$), inner courtyard. |
| Bibliography | <i>PN</i> I, 212.9; Raven (2001), 19–20, cat. 4, pl. 27. |
| 178/USC | <i>Ndm</i> Chief Steward of the King |
| Title(s) | [A] hs.y '; n.y ntr nfr |
| | [B] im.y-r pr ♦ im.y-r pr wr ♦ im.y-r pr wr n.y nb t3.wy ♦ im.y-r pr wr n.y t3 hw.t Wsr-m3^c.t-R^c-stp.n-R^c m pr imn ♦ im.y-r šnw.ty n.y p3 rwd imn.ty ♦ im.y-r šnw.ty n.y nb t3.wy ♦ im.y-r šnw.ty n.y Šm^c.w T3-mh.w ♦ wpw.ty nsw r h3s.t nb.t [C] sš nsw ♦ sš nsw m3^c mr.y=f |
| Date | 19th Dynasty, <i>temp</i> . Ramesses II late to Merenptah, or later. |
| | |

| Items | 111. Architectural elements |
|--------------|---|
| | 1. Saqqara Magazine—Abacus (Leiden expedition, SAK |
| | 2003-72) |
| | IV. Stelae |
| | 1. Cairo, Egyptian Museum CG 34508 (unpublished; see κ <i>RI</i> |
| | III, 201 [5]) |
| | v. Burial equipment |
| | 1. Cairo, Egyptian Museum CG 4161–4164—four canopic jars |
| | 2. Cairo, Egyptian Museum CG 47188—shabti |
| | 3. Cairo, Egyptian Museum CG 47209–47211—three shabtis |
| | (Saqqara) |
| | 4. Cairo, Egyptian Museum CG 47221—shabti (provenance |
| | unknown) |
| | 5. London, Petrie Museum UC 232—shabti |
| | 6. Private collection, the Netherlands (wooden shabti) |
| | 7. Saqqara Magazine—shabti (Leiden expedition: SAK |
| | 2007-016) |
| | VII. Varia |
| | 1. London, Petrie Museum UC inv. no. unknown—plaque |
| | (provenance unknown) |
| | v111. Extra-sepulchral |
| | 1. Cairo, Egyptian Museum CG 1220—naophorous block |
| | statue (Kitchen: Memphis; Borchardt: Matariya, Heliopo- |
| | lis) |
| | 2. Memphis (Tennessee), Memphis State University Collec- |
| | tion 1981.1.20 (formerly: Boston, Museum of Fine Arts 29. |
| | 730)—block statue from the Ptah-temple at Memphis |
| | (A. Mariette, 1871, 1872, or 1875) |
| Comments | Abacus SAK 2003-72 was found reused in secondary wall |
| | around shaft 2003/17. |
| Bibliography | PM III/2, 771, 838; PN I, 215.8; Staring (2014–2015), 78–80, no. 9 |
| | (with references to individual items). |
| | |
| 179/USC | Ndm-Mn-nfr ? |
| Title(s) | ? |
| Date | Ramesside. |
| Items | IV. Stelae |
| | 1. Saqqara Magazine (?), Cairo University registration no. |
| | 105 |
| Dibliography | $\mathbf{p}_{\mathbf{x}}$ |

Bibliography PN I, 215.16; Abolataa (2008), 41–44, pl. 1.

| 180/USC | R^{c} -ms(.w) ? |
|--|---|
| Title(s) | ? |
| Date | 19th Dynasty |
| Items | IV. Stelae |
| Comments | Cairo, Egyptian Museum JE 40693 (fragment) Found reused in the monastery of Apa Jeremias. The stela depicts Ramose standing in adoration before the deified King Sekhemkhet or Teti. |
| Bibliography | PM 111/2, 667; PN I, 218.3; Wildung (1967), 97–99 [doc. 17.70], |
| 817 | pl. 8.2 (identified as King Sekhemkhet); Grdseloff (1939), 393– |
| | 396, fig. 17 (identified as King Ity). |
| | |
| 181/USC | <i>R^c-ms(.w)</i> Scribe of Recruits of the King |
| Title(s) | [C] sš nfr.w n.w nb t3.wy |
| | $[\mathbf{E}] idn.w \ m \ t_3 \ hw.t$ |
| Date | 19th Dynasty |
| Items | I. Reliefs |
| | 1. Present location unknown |
| Comments | Found reused in the monastery of Apa Jeremias. |
| Bibliography | РМ III/2, 669; <i>PN</i> I, 218.3; Quibell (1912), 112, pl. 51.4. |
| 010 | |
| | |
| 182/USC | <i>R^c-ms(.w)</i> Overseer of Chamberlains |
| 182/USC Title(s) | <i>R^c-ms</i> (. <i>w</i>) Overseer of Chamberlains [B] <i>im.y-r im.yw-hnt</i> [<i>n.y nb t3.wy</i>] |
| | |
| Title(s) | [B] <i>im.y-r im.yw-hnt</i> [<i>n.y nb t3.wy</i>] |
| Title(s) Date | [B] <i>îm.y-r îm.yw-ḥnt</i> [<i>n.y nb tʒ.wy</i>] 19th Dynasty, second half / 20th Dynasty. |
| Title(s) Date | [B] <i>îm.y-r îm.yw-hnt</i> [<i>n.y nb tz.wy</i>] 19th Dynasty, second half / 20th Dynasty. I. Reliefs 1. Saqqara Magazine (?) – Found north of the Unas causeway, close to the escarpment |
| Title(s) Date Items | [B] <i>îm.y-r îm.yw-hnt</i> [<i>n.y nb tz.wy</i>] 19th Dynasty, second half / 20th Dynasty. I. Reliefs 1. Saqqara Magazine (?) Found north of the Unas causeway, close to the escarpment overlooking the Unas Valley Temple. |
| Title(s) Date Items | [B] <i>îm.y-r îm.yw-hnt</i> [<i>n.y nb tz.wy</i>] 19th Dynasty, second half / 20th Dynasty. I. Reliefs 1. Saqqara Magazine (?) – Found north of the Unas causeway, close to the escarpment |
| Title(s) Date Items | [B] <i>îm.y-r îm.yw-hnt</i> [<i>n.y nb tz.wy</i>] 19th Dynasty, second half / 20th Dynasty. I. Reliefs 1. Saqqara Magazine (?) Found north of the Unas causeway, close to the escarpment overlooking the Unas Valley Temple. Daoud (1994), 208: " There is no doubt that this loose block belongs to one of the Ramesside tomb-chapels south of the |
| Title(s) Date Items Comments Bibliography | [B] <i>îm.y-r îm.yw-ḥnt</i> [<i>n.y nb tʒ.wy</i>] 19th Dynasty, second half / 20th Dynasty. I. Reliefs 1. Saqqara Magazine (?) Found north of the Unas causeway, close to the escarpment overlooking the Unas Valley Temple. Daoud (1994), 208: " There is no doubt that this loose block belongs to one of the Ramesside tomb-chapels south of the causeway of the Unas pyramid" <i>PN</i> I, 218.3; Daoud (1994), 202–208, pl. 32b. |
| Title(s) Date Items Comments Bibliography 183/USC | [B] <i>im.y-r im.yw-hnt</i> [<i>n.y nb tz.wy</i>] 19th Dynasty, second half / 20th Dynasty. I. Reliefs 1. Saqqara Magazine (?) Found north of the Unas causeway, close to the escarpment overlooking the Unas Valley Temple. Daoud (1994), 208: " There is no doubt that this loose block belongs to one of the Ramesside tomb-chapels south of the causeway of the Unas pyramid" |
| Title(s) Date Items Comments Bibliography 183/USC Title(s) | [B] <i>im.y-r im.yw-hnt</i> [<i>n.y nb tz.wy</i>] 19th Dynasty, second half / 20th Dynasty. I. Reliefs 1. Saqqara Magazine (?) Found north of the Unas causeway, close to the escarpment overlooking the Unas Valley Temple. Daoud (1994), 208: " There is no doubt that this loose block belongs to one of the Ramesside tomb-chapels south of the causeway of the Unas pyramid" PN I, 218.3; Daoud (1994), 202–208, pl. 32b. R^c-ms-s(w)-nht(.w) ? |
| Title(s) Date Items Comments Bibliography 183/USC Title(s) Date | [B] <i>îm.y-r îm.yw-ḥnt</i> [<i>n.y nb tʒ.wy</i>] 19th Dynasty, second half / 20th Dynasty. I. Reliefs 1. Saqqara Magazine (?) Found north of the Unas causeway, close to the escarpment overlooking the Unas Valley Temple. Daoud (1994), 208: " There is no doubt that this loose block belongs to one of the Ramesside tomb-chapels south of the causeway of the Unas pyramid" PN I, 218.3; Daoud (1994), 202–208, pl. 32b. R^c-ms-s(w)-nḥt(.w) ? ? 19th Dynasty. |
| Title(s) Date Items Comments Bibliography 183/USC Title(s) | [B] <i>im.y-r im.yw-hnt</i> [<i>n.y nb tz.wy</i>] 19th Dynasty, second half / 20th Dynasty. I. Reliefs 1. Saqqara Magazine (?) Found north of the Unas causeway, close to the escarpment overlooking the Unas Valley Temple. Daoud (1994), 208: " There is no doubt that this loose block belongs to one of the Ramesside tomb-chapels south of the causeway of the Unas pyramid" PN I, 218.3; Daoud (1994), 202–208, pl. 32b. R^c-ms-s(w)-nht(.w) ? ? 19th Dynasty. v. Burial equipment |
| Title(s) Date Items Comments Bibliography 183/USC Title(s) Date | [B] <i>im.y-r im.yw-hnt</i> [<i>n.y nb tz.wy</i>] 19th Dynasty, second half / 20th Dynasty. I. Reliefs Saqqara Magazine (?) Found north of the Unas causeway, close to the escarpment overlooking the Unas Valley Temple. Daoud (1994), 208: " There is no doubt that this loose block belongs to one of the Ramesside tomb-chapels south of the causeway of the Unas pyramid" PN I, 218.3; Daoud (1994), 202–208, pl. 32b. <i>R^c-ms-s(w)-nht(.w)</i> ? ? 19th Dynasty. V. Burial equipment Saqqara Magazine, excavation no. 96-37—shabti |
| Title(s) Date Items Comments Bibliography 183/USC Title(s) Date | [B] <i>im.y-r im.yw-hnt</i> [<i>n.y nb tz.wy</i>] 19th Dynasty, second half / 20th Dynasty. I. Reliefs 1. Saqqara Magazine (?) Found north of the Unas causeway, close to the escarpment overlooking the Unas Valley Temple. Daoud (1994), 208: " There is no doubt that this loose block belongs to one of the Ramesside tomb-chapels south of the causeway of the Unas pyramid" PN I, 218.3; Daoud (1994), 202–208, pl. 32b. R^c-ms-s(w)-nht(.w) ? ? 19th Dynasty. v. Burial equipment |

| Comments Bibliography | Shabti found at the tomb of Pay (017/USC), subterranean chamber C; canopic jar fragments found on the surface over the inner courtyard of the tomb of Maya (028/USC). <i>PN</i> I, 219.3; Raven (2005), 72, cat. 10, pls 92, 102; (2001), 25–26, cat. 44a–d, pl. 32. |
|--|--|
| 184/USC Title(s) Date Items Comments Bibliography | H3.t-i3y??19th Dynasty.I. Reliefs1. Cairo, Egyptian Museum TN 25.6.24.1Found reused in the monastery of Apa Jeremias.PM 111/2, 669; Quibell (1912), 144, pl. 74.1. |
| 185/USC Title(s) | Hwy; Chief of Fattened(?) Fowl [B] hr.y 3pd.w ir.w |
| Date | [C] sš nsw m3 ^c Late 18th Dynasty. |
| Items | IV. Stelae |
| | 1. Cairo, Egyptian Museum JE 27958 |
| Bibliography | РМ III/2, 667; <i>PN</i> I, 233.27; Gaballa (1979b), 42–43. |
| 186/USC Title(s) | Ӊ ^с ру-; Scribe [C] sš |
| Date | Late 18th to 19th Dynasty. |
| Items | v. Burial equipment |
| | Saqqara Magazine, excavation no. 87–139—faience shabti Saqqara Magazine, excavation no. 87–173—faience shabti fragment |
| Comments | Found at the tomb of Maya (028/USC), fill of the southern lat- eral chapel (A) and fill of the outer courtyard. |
| Bibliography | <i>PN</i> 1, 234.8; Raven (2001), 42, cat. 179a–b, pls 19, 37a. |
| 187/USC Title(s) | <i>Hr-m-hb</i> Chief Steward of the King [A] <i>ir.y-p^c.t h3.ty-^c</i> ◆ <i>wr m-h3.t rhy.t</i> ◆ <i>smr w^c.ty</i> ◆ <i>sd3.wty-bi.ty</i> ◆ <i>t3y-hw hr wnm.y n.y nsw</i> [B] /// <i>m t3 hw.t Wsr-m3^c.t-R^c-stp.n-R^c m pr Imn</i> ◆ <i>im.y-r pr</i> ◆ <i>im.y-r pr wr n.y nb t3.wy</i> ◆ <i>im.y-r pr n.y nb t3.wy</i> [C] sš nsw ◆ sš nsw m3^c mr.y=f |
| Date | 19th Dynasty, <i>temp</i> . Ramesses 11. |

| Items | I. Reliefs |
|--------------------------|--|
| | 1. Cairo, Egyptian Museum JE 43276 (+ two more blocks, nos unknown) |
| | 2. Cairo, Egyptian Museum JE 43277 (+ another block, no. |
| | unknown) |
| | 3. Cairo, Egyptian Museum TN 14.6.24.25 |
| | 4. Cairo, Egyptian Museum TN 17.6.24.5 |
| | 5. Cairo, Egyptian Museum TN 19.6.24.4 |
| | 6. Cairo, Egyptian Museum TN 19.6.24.5 |
| | 7. Cairo, Egyptian Museum TN 19.6.24.11 |
| | 8. Cairo, Egyptian Museum TN 19.6.24.15 |
| | 9. Cairo, Egyptian Museum TN 19.6.24.16 |
| | 10. Cairo, Egyptian Museum TN 19.6.24.17 |
| Commonto | 11. Cairo, Egyptian Museum TN 19.6.24.18 |
| Comments Pibliography | Blocks found reused in the monastery of Apa Jeremias. |
| Bibliography | PM III/2, 667–668; <i>PN</i> I, 248.7; <i>KRI</i> III, 187–191; Staring (2014–2015), 73, no. 3; Raedler (2012), 129, with n. 28; Quibell (1912). |
| | 2015, 73, 110. 3, Naculei (2012), 129, with 11. 20, Quiben (1912). |
| 188/USC | <i>Hr-ms(.w)</i> Steward of the King |
| Title(s) | $[\mathbf{B}] im.y-r \ pr \ n.y \ nb \ ts.wy$ |
| Date | 19th Dynasty. |
| Items | I. Reliefs |
| | 1. Present location unknown |
| Comments | Found reused in the monastery of Apa Jeremias. |
| Bibliography | РМ III/2, 669; <i>PN</i> I, 249.1; Quibell (1912), 145, pl. 72.7. |
| | |
| 189/USC | <i>Ḥri</i> High Priest of Ptah |
| Title(s) | [A] $ir.y-p^c.t \blacklozenge ir.y-p^c.t \land x_2-r^c \blacklozenge nb c \land pri.t m r-st_2.w \blacklozenge hr.y-tp t_3.wy$ |
| | [E] it -ntr mr.y ntr \blacklozenge hr.y-sšt; m hw.t Pth \blacklozenge sm wr-hrp-hmw.w |
| Date | Late 19th Dynasty, <i>temp</i> . Ramesses 11–Merenptah. |
| Items | I. Reliefs |
| | Private collection? (seen with an art dealer by M. Grdseloff) |
| | II. Statues |
| | 1. London, British Museum EA 845 |
| | III. Architectural elements |
| | 1. Cairo, Egyptian Museum JE 43271— <i>djed</i> pillar |
| | IV. StelaeCairo, ex-coll. Michaelides—from Mit Rahineh (original- |
| | 1. Cairo, ex-coll. Michaelides—from Mit Rahineh (original- ly Saqqara?) |
| | iy baqqaia; j |

| Comments | v. Burial equipment Berlin, Ägyptisches Museum 57—sandstone sarcophagus London, British Museum EA 36530-36535—canopic jars vIII. Extra-sepulchral Paris, Musée du Louvre N 768—shabti, Serapeum The <i>djed</i> pillar was found reused in the monastery of Apa Jeremias. PM and Raedler (2011) consider Hori the son of Khaemwaset, fourth son of Ramesses II (192/USC). Maystre (1992), 142, regards Hori not the son of Khaemwaset, son of Ramesses II, but the son of Khaemwaset, the son of the Vizier Hori (cf. stela ex-coll. Michaelides). |
|--------------|---|
| Bibliography | PM III/2, 703–704; <i>PN</i> I, 251.8; K <i>RI</i> IV, 292–293; Raedler (2011), 139 table 1, 140; Maystre (1992), 142, doc. 87 (Hori I); Quibell (1912), 144, pl. 70.1–3; Mariette (1857), pl. 10. |
| 190/USC | <i>Hri</i> Overseer of the Northern Foreign Lands |
| Title(s) | $[A] /// nb t_3.wy \blacklozenge hs.y n.y ntr nfr$ |
| | [B] <i>im.y-r hss.t mh.tyt</i> |
| Date | New Kingdom. |
| Items | II. Statues |
| _ | 1. Saqqara Magazine, excavation no. (?) |
| Comments | - Found at tomb of Tia $(057/USC)$. |
| | Another statue(?) fragment with the name Hri (SAK 2010 R-044) was found in 2010, south of the tomb of Ptahemwia (025/USC). |
| Bibliography | <i>PN</i> I, 251.8; Martin (1997), 49, no. 350, pl. 101. |
| | |
| 191/USC | Ḥrỉ ķn.w |
| Title(s) | [?] kn.w '3 pr.w Pth m (p ' mhy.t?) |
| Date | Ramesside. |
| Items | ı. Reliefs |
| | 1. Saqqara Magazine (?)—relief fragment D 3/3–4.86a |
| | 111. Architectural elements |
| | 1. Saqqara Magazine (?)—lintel fragment D 3/4–19.86 |
| Comments | - According to Munro, this otherwise unattested title refers to |
| | some sort of a police service in the temple of Ptah. |
| | - Perhaps <i>kn.w</i> should be considered as a noun: 'the strong/ |
| Dibligger | brave one', i.e. a honorific title. |
| Bibliography | <i>PN</i> 1, 251.8; Munro (1988), 78–79. |

| 192/USC | H ^c (<i>i</i>)- <i>m</i> -w3s.t High Priest of Ptah |
|----------|---|
| Title(s) | [A] 3h n.y Pth ♦ iri.w hrr.t k3=f ♦ ir.y-p ^c .t h3.ty- ^c ♦ hnt.y r-s <u>t</u> 3.w ♦ |
| | snn mr.y n.y Pth |
| | [B] $h_{3}.ty-c$ m'I ₃ .t- <u>T</u> mt \blacklozenge hr.y-tp t ₃ .wy |
| | [E] rh n.ty m r-pr.w ♦ rh t3.w-dsr.w r-pr.w ♦ hm-ntr m t3 hw.t |
| | R'-ms-sw-mr.y-Imn m pr Pth ♦ hr.y-sšt; m r-st; w ♦ hr.y-sšt; |
| | n.y p.t t; dw3.t ♦ hr.y-sšt; n.y Sht-nṯr ♦ hrp i3.wt nb.wt ♦ hrp |
| | šnd.wt nb.t ♦ sm wr-ḥrp-ḥmw.w ♦ sm m s.t 'Iwn-mw.t=f ♦ |
| | sm n.y Ptḥ ♦ stỉ-Gbb |
| Date | 19th Dynasty, <i>temp</i> . Ramesses 11. |
| Items | 1. Reliefs |
| | 1. Cairo, Egyptian Museum JE 40016 |
| | 2. Hannover, Museum August-Kestner 1935.200.183 |
| | 3. Paris, Musée du Louvre E 25497 |
| | 4. Vienna, Kunsthistorisches Museum Äs 5081 (Apis temple, |
| | Serapeum?) |
| | 5. Vienna, Kunsthistorisches Museum Äs 5082 (Apis temple, |
| | Serapeum?) |
| | 6. Vienna, Kunsthistorisches Museum Äs 5083 (Apis temple, |
| | Serapeum?) |
| | 7. Vienna, Kunsthistorisches Museum Äs 5095 (Apis temple, |
| | Serapeum?) |
| | 8. Vienna, Kunsthistorisches Museum Äs 5096 (Apis tem- |
| | ple, Serapeum?) |
| | 9. Vienna, Kunsthistorisches Museum Äs 5097 (Apis temple, |
| | Serapeum?) |
| | II. Statues |
| | 1. Cairo, Egyptian Museum TN 17.11.24.2—socle of a statue |
| | 2. Cairo, Egyptian Museum JE 40016 = TN 17.11.24.2—statue base, found reused in the monastery of Apa Jeremias |
| | III. Architectural elements |
| | 1. Cairo, Egyptian Museum JE 41525—column (fragment) |
| | v. Burial equipment |
| | 1. Saqqara Magazine, excavation no. 87–108—faience |
| | shabti |
| | 2. Saqqara Magazine, excavation no. 87–103—faience |
| | shabti (fragment) |
| | 3. Saqqara Magazine, excavation no. 87–405—faience |
| | shabti (fragment) |
| | |

CATALOGUE OF NEW KINGDOM TOMBS AT SAQQARA

372

| Comments Bibliography | VIII. Extra-sepulchral Paris, Musée du Louvre N 518 = IM 6149—relief block from the Serapeum Blocks found variously by A. Mariette, 1850s; J.E. Quibell, 1908–1912; C.M. Firth, 1920s Blocks found reused in the monastery of Apa Jeremias and in the Serapeum. Khaemwaset is the fourth son of Ramesses II. PM III/2, 572, 704, 819; <i>PN</i> I, 263.19; Raedler (2011); Maystre (1992), 147–156, doc. 107–146; Málek (1989b), 7 (stela C12; block D4; monument G14); Gomaà (1973), cat. nos 76–84; Lauer (1961), 15 [middle]; Quibell (1912), 16, 29, 45–46; (1909), 4–5; Mariette (1864), 283–284 [29]. |
|--|--|
| 193/USC | Ħ(<i>i</i>)- <i>m-nṯr</i> Controller |
| Title(s) | [B] rwd.w |
| () | [C] sš nsw |
| Date | Late 18th Dynasty. |
| Items | ı. Reliefs |
| | Saqqara Magazine, excavation no. SAK 2009-R6 (relief fragment, found in the area between the tombs of Iniuia (009/USC) and Horemheb (046/USC); unpublished) III. Architectural elements |
| Comments | 2. Saqqara Magazine, excavation no. R $93-2$ —lintel Lintel found c. 4 m south of outer court of Horemheb (046/USC) and immediately south of northwest chapel (A) of Iniuia (009/ USC). |
| Bibliography | Schneider (2012), 101, no. 28, fig. 111.59; Van Dijk, in Schneider et al. (1993), 8. |
| 194/USC | <i>Hy</i> Overseer of the Treasury of the Temple of Ramesses 11 |
| | in the House of Amun |
| Title(s) | [A] hs.y '3 n.y ntr nfr [B] im.y-r pr-hd ◆ im.y-r pr-hd n.y t3 hw.t n.yt rnp.wt n.yt nsw.t bi.ty Wsr-M3^c.t-R^c-stp.n-R^c m pr Imn ◆ im.y-r pr-hd m hw.t Wsr-m3^c.t-R^c-stp.n-R^c m pr Imn [C] sš nsw ◆ sš nsw m3^c mr.y=f |
| Date | 19th Dynasty, <i>temp</i> . Ramesses 11. |

| Items | ı. Reliefs |
|--------------------------|---|
| | 1. Possibly of the same man: a block found by Quibell reused |
| | in the monastery of Apa Jeremias, bearing the name of |
| | <i>Н</i> ґу, Quibell (1908), 65. |
| | 2. Cairo, Egyptian Museum JE 4872 = TN 12.6.24.11 = SR 11754 |
| | II. Statues |
| | 3. Cairo, Egyptian Museum JE 4736 = CG 604 (with naos of |
| | Ra-Horakhti; A. Mariette, 03.1859) |
| | 4. Cairo, Egyptian Museum JE 4737 = CG 606 (with naos of |
| | Osiris; A. Mariette, 03.1859) |
| | III. Architectural elements |
| | 1. Cairo, Egyptian Museum TN 5.11.24.7— <i>djed</i> pillar |
| | 2. Cairo, Egyptian Museum TN 7.11.24.5— <i>djed</i> pillar |
| | 3. Cairo, Egyptian Museum TN 9.11.24.1— <i>djed</i> pillar |
| | 4. Cairo, Egyptian Museum TN 14.11.24.2— <i>djed</i> pillar |
| | v. Burial equipment |
| | 1. Cairo, Egyptian Museum JE $4647 = CG 46563$ —shabti (as: |
| Commonto | <i>im.y-r pr-ḥd</i>). |
| Comments Pibliography | Tomb photographed by T. Devéria, 1859. РМ 111/2, 726, 775A and Addenda; <i>PN</i> 1, 265.7; <i>КRI</i> 111, 373; |
| Bibliography | Pasquali (2017), 566, 575–576; (2013), 315–316, figs 10–11; Staring |
| | (2014–2015), 70, no. 3 (with further references to earlier litera- |
| | ture). |
| | |
| 195/USC | <i>S₃y-m-pti=f</i> Chief of Goldworkers of the Temple of Seti I |
| Title(s) | [A] hs.y n.y ntr=f |
| | [D] $hr.y nby.w \blacklozenge hr.y nbw.w n.w t; hw.t Mn-m; t-R \blacklozenge hr.y nbw.w$ |
| | n.w nb t3.wy |
| Date | Early 19th Dynasty, <i>temp</i> . Seti 1–Ramesses 11. |
| Items | 1. Reliefs |
| | Amsterdam, Allard Pierson Museum 8851 (ex-coll. Van Leer 8**) |
| | 2. Cairo, Egyptian Museum JE $52542 = SR 11766$ |
| | 3. Hannover, Museum August-Kestner 4506 |
| | Hannover, Museum August-Kestner 1935.200.181 |
| | 5. Hannover, Museum August-Kestner 1935.200.187 |
| | 6. Private collection (formerly Collection Jelgersma, Oegst- |
| | geest) |
| | IV. Stelae |
| | 1. Amsterdam, Allard Pierson Museum 17000 (formerly Ge- |
| | meentemuseum voor Oude Kunst 1957) |
| | |

| Bibliography | PM III/2, 716–717; <i>PN</i> I, 299.9; K <i>RI</i> I, 346–349; Martin (1995), 15, no. 67; Martin (1991), 201; Van Haarlem/Scheurleer (1986), 35, 37, fig. 17; Lunsingh Scheurleer (1940), 551, no. 28, pl. 17; Van Wijngaarden (1939), 264, pl. 4; Blok (1932), 81–94, pls 3–5; Keimer (1929), 81–88, pl. 1. |
|--------------|--|
| 196/USC | Syrbyhn Iby Priest of Amun, Astarte, and Baal |
| Title(s) | $[A] hs.y `; n.y ntr nfr \bullet mrr nb=f hr bi.t=f hr.t$ |
| | [E] $hm-ntr tp.y n.y$ Imn n.y psd.t m /// pr.w-nfr \bullet hm-ntr n.y |
| D . | $Imn \blacklozenge hm-n\underline{t}r n.y$ 'strt.t \hm-n\underline{t}r n.y B'r |
| Date | Ramesside (?) |
| Items | VII. Varia |
| | Berlin, Ägyptisches Museum 1882—wooden lid of box ("mykenische Arbeit") |
| | 2. Berlin, Ägyptisches Museum 1785—gold ring with name of Amenhotep IV |
| | 3. Berlin, Ägyptisches Museum 1284—wooden staff of de- ceased |
| | 4. Berlin, Ägyptisches Museum, inv. no. unknown—scarab |
| | 5. Berlin, Ägyptisches Museum 8665—necklace fragment |
| | 6. Berlin, Ägyptisches Museum, inv. no. unknown—wooden palette |
| | Paris, Musée du Louvre E 1155 = AF 2382 = Clot bey C 21 P no. 181 (currently in Aix-en-Provence (France), Musée Granet)—cornaline bead amulette |
| | 8. Paris, Musée du Louvre E 2208 = N 4568 (currently in Aix-en-Provence (France), Musée Granet)—cornaine <i>tyet</i> amulet |
| | 9. Paris, Musée du Louvre E 3860—cornaline snake's head amulet |
| Comments | See also L <i>D Text</i> , I, 185: LS 30. |
| Bibliography | PM III/2, 716–717; LD Text, I, 16–17, 185; Dewachter (1985a), 27– |
| | 39; Hassan (1976), 139, no. 15; Roeder (1924), 306; Anonymous (1899), 205, 209, 223. |
| 197/USC | <i>Sty</i> Chief of Bowmen and Overseer of Horses |
| Title(s) | [F] $im.y-r$ ssm.t \blacklozenge $hr.y-p\underline{d}.t$ n.y nb $t_3.wy$ |
| Date | Late 18th Dynasty, <i>temp</i> . Tutankhamun (?) |
| Items | I. Reliefs |
| | 1. Saqqara Magazine, excavation no. R94–83 |

| Comments | Found reused in the secondary staircase (seventh step) in the outer courtyard of the tomb of Pay (017/USC) and Raia (042/USC). Van Dijk (1995), 21 n. 25, indicates it is tempting to identify this official with the standard bearer of the regiment of Neferkheperure named Suty, who was the owner of a large and unfinished tomb at Amarna (no. 15). |
|--------------|---|
| Bibliography | <i>PN</i> 1, 321.17; Raven (2005), 47, pl. 79 [75]; Van Dijk (1995), 20–21. |
| 198/USC | <i>Sty</i> Sword Bearer in [Front of] the King |
| Title(s) | [F] hpšy m [///] nb t3.wy ♦ <u>t</u> 3y-h ^c .w n.y šn.w hk3 m t3.wy |
| Date | 19th Dynasty. |
| Items | IV. Stelae |
| | 1. Present location unknown |
| Comments | Found reused in the monastery of Apa Jeremias. |
| Bibliography | РМ III/2, 667; Quibell (1909), 107–108, pl. 38.1–2. |
| 199/USC | <i>Ky-ìrì</i> Overseer of Craftsmen of the King |
| Title(s) | [D] im.y-r hmw.t ◆ im.y-r hmw.t /// pr.wy[- ^c ₃] ◆ im.y-r hmw.w m p ₃ -hpš ◆ im.y-r hmw.w n.w nb t ₃ .wy ◆ hr.y hmw.w ◆ hr.y hmw.w wrr.t n.y /// ◆ hr.y hmw.w n.w p ₃ -hpš ◆ hr.y hmw.w n.w nb t ₃ .wy |
| Date | 19th Dynasty. |
| Items | I. Reliefs |
| items | 1. Cairo, Egyptian Museum JE 43275 $a-g = SR 11793 (7 blocks)$ |
| | 2. Cairo, Egyptian Museum JE 43275 h-r = SR 11793 (1 blocks) |
| | 3. Cairo, Egyptian Museum JE 43275 s, t, u = SR 11799 (3 blocks) |
| | 4. Cairo, Egyptian Museum TN 17.6.24.9 |
| | III. Architectural elements |
| | 1. Cairo, Egyptian Museum, inv. no. unknown—2 <i>djed</i> pil- lars |
| Comments | Found reused in the monastery of Apa Jeremias. |
| Bibliography | PM III/2, 668; PN I, 343.6; Grajetzki (2001–2002), 111–125; Quibell |
| | (1912), 145, pls 67.1, 68.2–6, 69.1–4, 75.1–11, 76.1–11, 77.3–9, 78.1–7, |
| | 80.4–6, 8–9, 11. |
| 200/USC | Kss ? |
| Title(s) | [A] hs.y n.y nb t3.wy |
| Date | 19th Dynasty. |
| | |

| Items | ıv. Stelae |
|--------------|--|
| | 1. Saqqara Magazine, excav. no. 1999-R34 (rectangular stela, |
| | fragment) |
| Comments | Found near the northeast corner of shaft 99/11, south of the |
| | south exterior wall of the inner courtyard of Horemheb (046/ |
| | USC) |
| Bibliography | Raven et al. (2011b), 60, no. 31, fig. on p. 61. |
| 201/USC | Twnry (Tl) Overseer of Works on All Monuments of the |
| | King |
| Title(s) | [A] mnḥ n.y nb tȝ.wy ♦ ḥs.y ˤȝ n.y nb tȝ.wy ♦ ḥs.y n.y nṯr nfr |
| | $[\mathbf{B}] hr.y \ wdb \ \bullet \ hr.y-tp$ |
| | [C] sš nsw ♦ sš ḥr.y-tp |
| | [D] <i>im.y-r k3.t m mn.w nb n.y nb t3.wy</i> ♦ <i>im.y-r k3.t m mn.w nb</i> |
| | n.y nsw.t ♦ ḥrp mn.w nb n.y nsw ḥr.y-tp |
| | [E] <u>h</u> r.y-hb hr.y-tp ♦ sšm.w-hb n.y ntr.w nb.w |
| Date | 19th Dynasty, <i>temp</i> . Ramesses 11. |
| Items | 1. Reliefs |
| | 1. Cairo, Egyptian Museum JE 11335 = CG 34516—so-called |
| | Table de Saqqara, two-sided |
| | II. Statues |
| | 1. Cairo, Egyptian Museum JE 8385 = CG 1105—naophorous |
| | statue (lower part) |
| | ıv. Stelae |
| | 1. Cairo, Egyptian Museum JE 18924 = CG 34516 B |
| | v. Burial equipment |
| | 1. Brooklyn Museum 48.30.1–4—four canopic jars |
| Comments | – Tjunery is the brother of Paser $(021/USC)$. |
| | - The photographs of the <i>Table Royale de Sakkarah</i> published |
| | by De Rougé (1863–1864) were shot by Vicomte de Banville at |
| | Saqqara (Pasquali, 2017, 569), although clearly not <i>in situ</i> . De |
| | Rougé writes that one block belonging to this wall was "bro- |
| | ken or lost". According to Auguste Mariette, the tomb was |
| | destroyed by Saqqara's Sheikh el-Beled, c. 1860. |
| Bibliography | РМ III/2, 666–667; <i>PN</i> I, 381.18; К <i>RI</i> III, 479–489; Pasquali (2017), |
| | 569, 571; Málek (1982); Borchardt (1934), 58–59; Mariette (1872), |
| | 18–19, pls 57b, 58; De Rougé (1863–1864), nos 143–145, 154. |
| 202/USC | Dḥw.ty (-?) [Royal Butler?] Clean of Hands |
| Title(s) | [B] /// w ^c b ^c .wy |
| | |

| Date Items | Late 18th to 19th Dynasty. 111. Architectural fragments 1. Saqqara Magazine, excavation no. 77-S 65, 6886—pyr- |
|---------------|---|
| Comments | amidion (fragment; limestone) Found at the tomb of Horemheb (046/USC), fill of the northern lateral chapel (B). |
| Bibliography | Schneider (1996), 94 [NK 13], pl. 102. |
| 203/USC | NN Captain of Sailors |
| Title(s) | [B] hr.y nfw |
| Date | 19th Dynasty. |
| Items | I. Reliefs |
| | 1. Saqqara Magazine (?)—fragment |
| Comments | Found at the bottom of a sondage pit, southwest of the tomb of |
| | Horemheb (046/USC). |
| Bibliography | Martin (1985), 17 [x], pl. 27. |
| | |
| 204/USC | <i>NN</i> Steward of the Temple of Amun |
| Title(s) | [B] <i>im.y-r pr Imn</i> |
| | [C] sš nsw |
| Date | Late 18th to 19th Dynasty (?) |
| Items | I. Reliefs |
| | 1. Saqqara Magazine, excavation no. (?) |
| | 111. Architectural elements |
| | 1. Saqqara Magazine, excavation no. (?)—column (frag- ment) |
| Comments | Found at the tomb of Ramose (039/USC), main shaft (relief) |
| | and at the tomb of Horemheb (046/USC) (column fragment). |
| Bibliography | Martin (2012), 57, no. 36, pl. 67; Schneider (1996), 94 [NK 16]. |
| | |
| 205/USC | NN Quartermaster of the Army |
| Title(s) | [F] w ^c rtw.w n.w mš ^c |
| Date | Late 18th Dynasty. |
| Items | IV. Stelae |
| | 1. Saqqara Magazine, excavation no. 87–97 (upper half; two fragments, rejoined) |
| Comments | Found at he tomb of Maya (028/USC), surface over the southern |
| | lateral chapel (A). |
| Bibliography | Raven (2001), 22–23 [21], pl. 29. |

| 206/USC | NN ? |
|--------------|--|
| Title(s) | ? |
| Date | Late 18th to 19th Dynasty. |
| Items | IV. Stelae |
| | Saqqara Magazine, excavation nos 87–419 and 88–192 (fragments, lower part) |
| Comments | Found at the tomb of Maya (028/USC), statue chamber: surface |
| | and floor level, and southern lateral chapel (A), surface (7 frag- |
| | ments, rejoined). |
| Bibliography | Raven (2001), 23 [22], pl. 27. |
| | |
| 207/USC | <i>NN</i> Overseer of the <i>Wab</i> Priests of Sakhmet |
| Title(s) | [A] ′ķ.w ir.ty nb mdw.w-nṯr ♦ mrr nb=f r′ nb ♦ /// ٢ḥ |
| | [E] $im.y-r$ w ^c b.w Shm.t n.y nsw shtp.w hm.t=s r ^c nb \blacklozenge hr.y-tp wr |
| | m pr-ʿnḫ ♦ /// n.y nšm.t |
| Date | Late 18th Dynasty. |
| Items | ı. Reliefs |
| | Saqqara Magazine, excavation nos R94–71a–b—door jamb with reveal (fragments, rejoined) |
| Comments | Found just outside the south wall of the inner courtyard of the |
| | tomb of Pay (017/USC). |
| Bibliography | Raven (2005), 46–47 [74], pls 78–79; Van Dijk (1995), 20, pl. 8.4. |
| | |

Teti Pyramid Cemetery: Tombs

| 208/TPC Tomb Title(s) | (ħ(i)-p.t Overseer of Embalmers IFAO expedition, 1965–1966. [C] sš nsw m3^c mr.y=f [E] im.y-r wt.w ◆ im.y-r wt.w n.w nb t3.wy ◆ ħr.y-ħb ħr.y-tp m |
|--|---|
| Date Items Bibliography | pr.wy-nfr 19th Dynasty, temp. Ramesses 11, after year 30. I. Reliefs 1. Saqqara Magazine (no.?)—multiple fragments 111. Architectural elements 1. Saqqara Magazine (no.?)—pillar (fragments) 2. Saqqara Magazine (no.?)—column (fragment) v. Burial equipment 1. Saqqara Magazine (no.?)—sarcophagus PM 111/2, 558–559; PN 1, 71.3; Giddy (1992), 4, pls 2, 4; Málek |
| | (1985), fig. 10; Lauer (1976), 178–179 and n. 180, pl. 153; (1966), 32–34, pl. 4; Leclant (1968), 105, pls 18–19; (1967), 189, pls 26–28; (1966), 15, pl. 3. |
| 209/TPC Tomb Title(s) Date Items Bibliography | <i>Tl-nfr.t</i> ? No number. ? 18th Dynasty. IV. Stelae 1. Saqqara Magazine (?) <i>PN</i> I, 10.7; Abd el-Raziq/Krekeler (1986), 218, fig. 1, pl. 31. |
| 210/TPC Tomb Title(s) Date Bibliography | <i>Ith-ms</i> Scribe of the Army of the King Loret no. 1, V. Loret, 1898, sCA expedition, 1990s. [C] sš mš ^c n.y nb t3.wy Late 18th Dynasty. PN I, 12.19; Youssef (2017), 269–275, pls 150–154; Hawass (2000), fig. 8; Málek (1989a), 69; Loret (1899), 11. |
| 211/TPC Tomb Title(s) Date Bibliography | <i>Tpy</i> Overseer of Honey Production of the Temple of Amun sCA expedition, 1990s. [B] <i>hr.y bl.tyw n.y pr Imn</i> Late-18th Dynasty, <i>temp</i>. Tutankhamun. <i>PN</i> 1, 23.2; Youssef (2017), 197–202, pls 95–99. |

| 212/TPC | <i>Tpwi</i> ; Chief of Goldsmiths of the King |
|--------------|---|
| Tomb | S 2730 (+ 2736?), J.E. Quibell/A.G.K. Hayter 1912–1914. |
| Title(s) | [D] $im.y$ - r $hmw.w \blacklozenge hr.y$ $nby.w \blacklozenge hr.y$ $nbw.w$ $n.w$ nb $t_{3}.wy$ |
| Date | Late 18th Dynasty, <i>temp</i> . Tutankhamun. |
| Items | I. Reliefs |
| | 1. Cairo, Egyptian Museum JE 44924 |
| | 2. Cairo, Egyptian Museum TN 21.6.24.12 |
| | 3. Cairo, Egyptian Museum TN 17.6.24.13 |
| | 4. Cairo, Egyptian Museum TN $21.6.24.16$ (2×) |
| | II. Statues |
| | 1. Cairo, Egyptian Museum JE 44884 (wood) |
| | IV. Stelae |
| | 1. Cairo, Egyptian Museum JE 44722 |
| | 2. Cairo, Egyptian Museum TN 27.3.25.17 |
| Bibliography | РМ III/2, 555–556, pl. 57; <i>PN</i> I, 23.26; Giddy (1992), 5, with n. 5 |
| | and pl. 4 (incorrect identification); Quibell/Hayter (1927), 10–11, |
| | 32–36, pls 2, 8–14. |
| | |
| 213/TPC | <i>Imn-m-in.t</i> Chief of Craftsmen of the King |
| Tomb | Loret no. 2, V. Loret, 1898–1899; Macquarie University expedi- |
| | tion, 1995–1996. |
| Title(s) | $[D] im.y-r hmw.t n.t nb t_3.wy \blacklozenge hr.y nbw.w n.w nb t_3.wy$ |
| Date | Late 18th Dynasty, <i>temp</i> . Tutankhamun. |
| Items | I. Reliefs |
| | 1. Cairo, Egyptian Museum JE 11913 |
| | 2. Cairo, Egyptian Museum JE 11975 = TN 5.7.24.15 |
| | 3. Cairo, Egyptian Museum TN 17.6.25.1a–e |
| | 4. Cairo, Egyptian Museum TN 29.6.24.8 |
| | 5. Cairo, Egyptian Museum TN 27.6.24.2 |
| | 6. Munich, Staatliches Museum Ägyptischer Kunst Gl. 298 |
| | II. Statues |
| | 1. Cairo, Egyptian Museum тм 8.6.24.10—dyad |
| | 111. Architectural elements |
| | 1. Cairo, Egyptian Museum JE 41665—pyramidion |
| | 2. Paris, Musée du Louvre B 48 = E 3028 = N 151 = IM 2614— |
| | pilaster |
| | IV Stelae |
| | 1. Cairo, Egyptian Museum TN 10.6.24.8 = SR 11732 |
| Bibliography | РМ III/2, 552–553, 820; <i>PN</i> I, 27.22; Assem (2006), 63–66, pl. 15; |
| | Ockinga (2004); (2000), 121–132; Graefe (1988), 49–53; |
| | Berlandini-Grenier (1976), 301–316; Loret (1899), 11. |
| | |

| 214/TPC Tomb Title(s) Date Items Bibliography | <i>Tmn-m;</i> Guardian of the House (Palace) of His Majesty C.R. Lepsius, 1843. [B] s3w.ty n.y pr hm=f 18th Dynasty, temp. Thutmosis IV–Amenhotep III. IV. Stelae 1. Berlin, Ägyptisches Museum 7320 PM III/2, 557; PN I, 29.5; LD Text, I, 146, 154, 156; Gessler-Löhr (2007a), 71–72, pl. 5. |
|--|--|
| 215/TPC | <i>P3-n-Imn</i> Overseer of Craftsmen |
| Tomb | Loret no. 3, V. Loret, 1898. |
| Title(s) | [C] sš nsw |
| | [D] <i>im.y-r <u>h</u>mw.w wr</i> |
| Date | Late 18th Dynasty, <i>temp</i> . Tutankhamun. |
| Items | ıv. Stelae |
| | 1. New York, Brooklyn Museum 37.1486E |
| Bibliography | РМ III/2, 735; PN I, 106.8; NYHS Cat., 13, No. 179; Gessler-Löhr |
| | (2007a), 75 with n. 84; Kitchen (1979), 275; James (1974), 177–178, |
| | pls 13 [434], 86; Werbrouck (1938), 91; Loret (1899), 11. |
| o./ | |
| 216/TPC | <i>P₃-h₃-rw</i> Chief of Goldworkers |
| Tomb | scA expedition, 1990s (= Loret shaft no. 55?) |
| Title(s) | [D] hr.y nby.w |
| Date | Late 18th Dynasty, <i>temp</i> . Tutankhamun. |
| Items | IV. Stelae |
| | 1. Present location unknown (ex-coll. Massara, Cairo) |
| | 2. Saqqara Magazine, no. unknown |
| Bibliography | РМ III/2, 748–749; L <i>D Text</i> , I, 17; Youssef (2017), pls 110–113. |
| 217/TPC | <i>Pth-my</i> Wab Priest of the Heret of the Lord of Truth |
| Tomb | TNM New Kingdom Tomb no. 2, Macquarie University expedi- |
| Tomb | tion, 2008. |
| Title(s) | [E] $w^c b \blacklozenge w^c b hr.t n.yt nb ms^c.t \blacklozenge f_{3}^i wr.t s_{3}.t n.t Pth \blacklozenge hr.y-(hb)$ |
| 1100(0) | n.y Pth |
| Date | Early 19th Dynasty. |
| Items | I. Reliefs |
| | 1. Saqqara Magazine, excavation no. TNE 95: F116p |
| | Saqqara Magazine, excavation no. TNE 94/5 F24 |
| | Saqqara Magazine, excavation no. TNE 96: 122 Saqqara Magazine, excavation no. TNE 96: 122 |
| | Saqqara Magazine, excavation no. TNE 96: 122 Saqqara Magazine, excavation no. TNE 96: 199 (same man |
| | named Ptahmay?) |
| | |

| Bibliography | Statues Berlin, Ägyptisches Museum 2297—group statue Stelae Turin, Museo Egizio cat. 1572—round-topped stela surmounted by a pyramidion VI. Offering tables Paris, Musée du Louvre N 388 = CC 254 = D 36 = Denon no. 135—offering stand PN I, 140.6; Ockinga (2012), 379–385, fig. 1; (2004), 107–109, 115; Vercoutter (1945), 54–63, figs 9, 11–14; Maspero (1883), 141; Fabretti et al. (1882), 157. |
|----------------|--|
| 218/TPC | <i>M^chw</i> Guardian of the Treasury of Memphis |
| Tomb | Loret no. 6 (with shaft no. 49), V. Loret 1898–1899. |
| Title(s) | [B] hr.y s;w.ty pr-hd n.y Mn-nfr ♦ nd sntr n.y Imn-R ^c n.y ntr.w |
| | nb.w 'Inb.w-ḥḏ n.y psḏ.t n.y pr nsw ♦ sȝw.ty pr-ḥḏ |
| Date | Late 18th Dynasty, <i>temp</i> . Amenhotep 111. |
| Items | I. Reliefs |
| | 1. Cairo, Egyptian Museum JE 33258 |
| | 2. Cairo, Egyptian Museum JE 33260 |
| | 111. Architectural elements |
| | 1. Cairo, Egyptian Museum JE 33259—door jamb |
| | IV. Stelae |
| | 1. Cairo, Egyptian Museum JE 33256 |
| | VI. Offering tables |
| Diblie meether | 1. Cairo, Egyptian Museum JE $23257 = CG 23094$ |
| Bibliography | PM III/2, 556; PN I, 163.24–25; Gessler-Löhr (2007a), 76–80 (with |
| | additional references), figs 3–4, pls 12–16; Kamal (1909), 81, |
| | pl. 20; Gauthier (1906), 41–42; Loret (1899), 96. |
| 219/TPC | Mr-nht ? |
| Tomb | S 2720, J.E. Quibell/A.G.K. Hayter 1912–1914. |
| Title(s) | ? |
| Date | 18th/19th Dynasty. |
| Items | I. Reliefs |
| | 1. Saqqara Magazine (?) |
| | III. Architectural elements |
| | 1. Saqqara Magazine (?)—jamb |
| Bibliography | РМ 111/2, 557; Quibell/Hayter (1927), 11, pl. 2. |
| | |

| 220/TPC | Mry-; [Mry-Hr] Merchant |
|--------------|---|
| Tomb | S 2727, J.E. Quibell/A.G.K. Hayter 1912–1914. |
| Title(s) | [B] šw.ty |
| Date | Late 18th Dynasty, <i>temp</i> . Tutankhamun. |
| Items | I. Reliefs |
| | 1. Cairo, Egyptian Museum JE 44926 |
| | 2. Cairo, Egyptian Museum JE 44928 |
| | 3. Cairo, Egyptian Museum TN 3.7.24.2 |
| | 4. Cairo, Egyptian Museum JE 44925 (found with TN 3.7.24.2; |
| | 18th Dynasty or Ramesside) |
| | 5. Cairo, Egyptian Museum JE 44929 (id.) |
| | 6. Cairo, Egyptian Museum JE 44930 (id.) |
| Bibliography | PM III/2, 557; PN I, 161.6; Quibell/Hayter (1927), 11, 36–37, pls 16– |
| | 18. |
| | |
| 221/TPC | Mry-R ^c Head of Guardians |
| Tomb | ls 8, C.R. Lepsius, 1843. |
| Title(s) | $[\mathbf{B}] hr.y \ s_{sw.ty}(w)$ |
| Date | 19th Dynasty. |
| Items | 1. Reliefs |
| | Present location unknown (various blocks) |
| Comments | In spring 1843, C.R. Lepsius noted that this tomb had been exca- |
| | vated by S. Fernandez, and that only a few blocks had remained. |
| | Lepsius copied two of the blocks that had remained in the |
| | tomb. |
| Bibliography | РМ III/2, 556; <i>PN</i> I, 160.23; L <i>D Text</i> , I, 144, pl. 33. |
| 222/TPC | <i>Ms</i> Scribe of the Treasury of Ptah |
| Tomb | Loret no. 5, V. Loret, 1898; SCA expedition, 1990s. |
| Title(s) | [A] <i>hs.y</i> /// |
| 1100(0) | [B] rwd mnti m pr Pth |
| | [C] $s\check{s}[wr] m i_{3}t=f ip ib m mdw-n\underline{t}r \blacklozenge s\check{s} pr-\underline{h}\underline{d} \blacklozenge s\check{s} pr-\underline{h}\underline{d} n.y$ |
| | $Pth \diamond ss n.y Pth \diamond ss hsb htp.w-ntr n.w ntr.w nb.w Inb.w-hd$ |
| | ♦ sš hsb hd-nbw n.y psd.t '3.t € sš hsb h.t nb.t n.yt nb M3^c.t € |
| | sš <u>hd</u> -nbw n.w nb M3 ^c .t |
| Date | 19th Dynasty, <i>temp</i> . Ramesses 11, late. |
| Items | I. Reliefs |
| | 1. Boston, Museum of Fine Arts 1974.315 |
| | 2. Cairo, Egyptian Museum TN 25.1.15.7 |
| | |
| | 3. Cairo, Egyptian Museum TN 17.6.25.5 |

| Comments Bibliography | Cairo, Egyptian Museum TN 22.5.25.1 Cairo, Egyptian Museum TN 17.5.25.1 Barcelona, private collection (possibly from Mose's tomb) Hannover, Museum August Kestner 1935.200.190 Hannover, Museum August Kestner 1935.200.191 Saqqara Magazine—11 relief-decorated blocks (SCA expedition, 1990s) HIL Architectural elements Saqqara Magazine—3 blocks Sydney, Chau Chak Wing Museum, The University of Sydney (Nicholson Collection) NMR 1131–1133; 1134.1, 4; 1135, 1137—7 <i>djed</i> pillar fragments (blocks) V. Burial equipment Saqqara Magazine—4 canopic jars A relative of Tatia (056/USC). PM 111/2, 553–555, pl. 57; <i>PN</i> I, 164.18; Youssef (2017), 240–264, pls 127–145; Oeters (2017); (2012); Pieke (2016); Orsenigo (2013), 167–171, pls 25–26; Piacentini/Orsenigo (2009), 83–102; Hawass (2002) 154–155, with fig. on p. 157: Drenkhahn (1080) 122–124 |
|--|--|
| | (2003), 154–155, with fig. on p. 157; Drenkhahn (1989), 122–124, figs. 41–41; Málek (1981), 157–165; Gaballa (1977a); Anthes (1940), 93–119, pls 17–18; Gauthier (1935), 206; Loret (1899), 11–12; Nicholson (1891), 93–112, pls 1–4. |
| 223/TPC | <i>Nb-'n-sw</i> Guardian of the "Splendour of the Aten" |
| Tomb | Loret shaft no. 6 (?), V. Loret 1898–1899. |
| Title(s) | [B] sʒw.ty n.y Itn- <u>t</u> ḥn |
| Date | 18th Dynasty, <i>temp</i> . Amenhotep 111, second half. |
| Items | IV. Stelae |
| Bibliography | Cairo, Egyptian Museum JE 33107 = CG 34055 PM 111/2, 557; PN 1, 183.25; Gessler-Löhr (2007a), 72–73, no. 6, pl. 7; Johnson (1998), 75–77; Bryan (1990), 72–73, pl. 18, fig. 3; Lacau (1909–1916), 98–99, pl. 33. |
| 224/TPC Tomb Title(s) Date Items | Nfr-hr ? SCA expedition, 1990s. ? Late 18th Dynasty, <i>temp</i>. Amenhotep 111. I. Reliefs 1. Saqqara Magazine—two relief-decorated blocks |

| Bibliography | III. Architectural elements Saqqara Magazine—two doorjambs IV. Stelae Saqqara Magazine—rectangular stela PN I, 198.6; Youssef (2017), 43–59, pls 44–51. |
|--------------|---|
| 225/TPC | Nfr-rnp.t ? |
| Tomb | SCA expedition, 1990s. |
| Title(s) | ? |
| Date | Early 19th Dynasty. |
| Bibliography | <i>PN</i> 1, 197.18; Youssef (2017), 266–268, pls 146–149. |
| 226/TPC | R ^c -ms-s(w)-wsr-hpš Royal Scribe |
| Tomb | J.E. Quibell, 1906–1907. |
| Title(s) | [A] <u>t</u> 3y-hw hr wnm.y n.y nsw |
| | [C] sš nsw |
| Date | 19th Dynasty. |
| Items | 1. Reliefs |
| | Quibell (1908), 4, makes note of " a considerable number of pieces of inscription." It is unclear where these pieces are located today. Statues |
| | 1. Saqqara, magazine (?)—kneeling statue, lower half |
| Bibliography | Giddy (1992), 4–5; Quibell (1908), 1, 4–6, 80, pls 4, 37.2–3. |
| 227/TPC | <i>Ḥȝ.t-ἰȝy</i> Chief of Makers of Lapis Lazuli |
| Tomb | SCA expedition, 1990s. |
| Title(s) | [D] ir.w hsbd ♦ hr.y ir.w hsbd |
| Date | Late 18th Dynasty. |
| Items | IV. Stelae |
| | 1. Cairo, Egyptian Museum JE 25641 |
| Bibliography | <i>PN</i> I, 233.2; Youssef (2017), 220–227, pls 114–121; Gaballa (1979c), |
| | 46, fig. 2, pl. 2. |
| 228/TPC | <i>H₂.t-i₃y</i> Chief of Craftsmen of Ptah |
| Tomb | SCA expedition, 1990s. |
| Title(s) | $[\mathbf{D}]$ hr.y hmw.w n.y Pth |
| Date | Late 18th Dynasty, <i>temp</i> . Tutankhamun. |
| Items | I. Reliefs |
| | 1. Saqqara Magazine—10 relief-decorated blocks |

| Bibliography | 577; Gaballa (1979c), 47-49, fig. 3, pl. 3; Mariette (1880), 379- |
|--------------|--|
| | 380, no. 1054. |
| 229/TPC | <i>Hwy</i> Scribe of the Army of the King |
| Tomb. No. | LS 12, C.R. Lepsius, 1843; S 2735, J.E. Quibell 1912–1914. |
| Title(s) | [A] hs.y n.y ntr nfr |
| | [C] sš mš ^c n.y nb t3.wy ♦ sš nsw ♦ sš nsw n.y nb t3.wy |
| Date | Late 18th Dynasty, <i>temp</i> . Ay–Horemheb. |
| Items | I. Reliefs |
| | 1. Present location unknown |
| | 2. Saqqara Magazine (?) |
| | 3. Saqqara Magazine, TNE 94/5: F93 |
| | 4. Saqqara Magazine, TNE 94: F117 |
| | II. Statues |
| | Present location unknown unknown—fragments of a statue group, from tomb no. S 2721 (sandstone) |
| | 2. Saqqara Magazine—dyad statue |
| | 111. Architectural elements |
| | 1. Berlin, Ägyptisches Museum 2087—jamb fragment |
| | 2. Saqqara Magazine (?)—doorjamb, entrance (found <i>in situ</i>) |
| | |
| | Saqqara Magazine TNE 94: F118 Saqqara, on-site magazine, tomb of Ankhmahor—4 |
| | papyriform columns |
| | 5. Saqqara Magazine—pyramidion |
| | v. Burial equipment |
| | Saqqara Magazine—various shabtis |
| Comments | S 2735 (LS 12, incorrectly placed), see РМ III/2, 556. |
| Bibliography | PM III/2, 556; PN I, 233.18; Gunn, Notebook 8, no. 67 (texts), Text, |
| | I, 161; Youssef (2017), 202–210, pls 100–109; Ockinga (2012), 374– |
| | 377, figs 1–3; (2004), 110, pls 37b, 81g; Martin (1987a), no. 10, pl. 4; |
| | Abd el-Raziq/Krekeler (1986), 218, fig. 1; Wenig (1974), 239–245; |
| | Quibell/Hayter (1927), 20–21, pl. 2. |

| 230/TPC Tomb Title(s) | <i>Hwy</i> Head of Merchants of the Temple of the AtenA. Mariette, 04.1860; SCA expedition, 1990s. $[E]$ $hr.y$ šw.ty \blacklozenge $hr.y$ šw.tyw n.w t; $hw.t p$; $Itn \blacklozenge$ šw.ty n.y t; $hw.t p$; |
|-----------------------------|--|
| Title(s) | [E] hr.y šw.ty ♦ hr.y šw.tyw n.w t; hw.t p; Itn ♦ šw.ty n.y t; hw.t p; Itn |
| Date Items | 18th Dynasty, <i>temp</i> . Amenhotep IV/Akhenaten. I. Reliefs |
| | Saqqara Magazine—two relief-decorated blocks Architectural ellements |
| | Saqqara Magazine—two door jambs Stelae |
| | 1. Cairo, Egyptian Museum JE 10174 = CG 34182 |
| Bibliography | PM III/2, 737; <i>PN</i> I, 233.18; Youssef (2017), 83–105, pls 56–64; Pasquali (2017), 569; (2011), 78–79, doc. B.19; Ockinga/Binder (2013), 506–509; Löhr (1975), 176–178, Dok. III.3; Lacau (1909– 1916), 222–224, pl. 69; Mariette (1872), 18, pl. 56b. |
| 231/TPC | <i>Ḥri</i> Royal Butler |
| Tomb | C.M. Firth, 1920s. |
| Title(s) | [B] wb; nsw |
| Date | 20th Dynasty, <i>temp</i> . Ramesses 111/IV (or later). |
| Items | I. Reliefs |
| | 1. Gunn, <i>Notebook</i> 6, Nos 4, 13—relief fragment |
| | IV. Stelae |
| | 1. Neuchâtel, Musée d'Ethnographie Eg.428 |
| Comments | Nakhtamun ($327/TPC$) was the head of servants of the Royal |
| D'l l' | butler Hori (Neuchâtel Eg.428). |
| Bibliography | РМ III/2, 751; <i>PN</i> I, 251.8; Málek (1988), 125–136. |
| 232/TPC | <u>ዞጵȝ-mȝˤ.t-ጽʿ-nḥḥ</u> Royal Butler of the King |
| Tomb | C.M. Firth, 1924–1927. |
| Title(s) | [B] wb3 nsw n.y nb t3.wy ♦ /// tp.y n.y pr- ^c 3 ^c .w.s. / /// tp.y n.y hm=f ♦ im.y-r ^c hnw.ty n.y nb t3.wy |
| | Perhaps also associated with the chapel of this individual: |
| | $[A] [\underline{t}\underline{s}\underline{y}\underline{-}\underline{h}w] \underline{h}r wnm.y n.y nsw$ |
| | [B] <i>im.y-r pr-ḥd</i> |
| Date | 20th Dynasty. |
| Items | Present location unknown. |
| Bibliography | PM 111/2, 558; Giddy (1992), 5; Málek (1989b), 7 (tomb A3); (1985), 43–60, pls 2–5; Gunn MSS 19 [4–6], <i>Notebook</i> 6, nos 21 [8], 61, 63. |

| 233/TPC Tomb Title(s) Date Items Comments Bibliography | Hy True Scribe of the AccountingBurial no. 358; J.E. Quibell, 1907–1908.[C] $s\check{s}m;\check{r}n.ytp-hsb$ 19th Dynasty, temp. Seti I.VII. Varia1. Cairo, Egyptian Museum JE 39925 = CG 68001—senet gameIntact mat-burial (present location unknown).PN I, 265.7; Pusch (1979), 299–302 (Br. 5), pl. 76; Quibell (1909), 21, 114, fig. 4 (p. 19), pls 58–59. |
|--|--|
| 234/TPC | <u>Kn-ḥr-ḥpš=f</u> (Royal) Butler |
| Tomb | Chapel with shaft no. 332; J.E. Quibell, 1906–1907. |
| Title(s) Date | $\begin{bmatrix} \mathbf{B} \end{bmatrix} /// s.t \check{s}^c.t \blacklozenge wb;$ Ramesside. |
| Items | IV. Stelae |
| Items | 1. Saqqara Magazine (?)—stela fragment, lower part |
| Comments | Reused in the TIP. |
| Bibliography | PM 111/2, 559; PN 1, 334.23; Gunn, Notebook 8, no. 61; Giddy |
| | (1992), 4–5, pl. 4; Málek (1985), fig. 10; Kitchen (1979b), fig. 14; |
| | Quibell (1908), 1, 4–6, 80, pls 4, 37.1. |
| 235/трс | $T_{y_{3}y_{2}}(T_{y})$? |
| Tomb | Loret shaft no. 52; V. Loret, 1898. |
| Title(s) | ? |
| Date | 18th Dynasty, <i>temp</i> . Amenhotep 111. |
| Items | v. Burial equipment |
| | 1. Cairo, Egyptian Museum JE 33172 = CG 48500 = Loret NI 116A—shabti |
| | 2. Cairo, Egyptian Museum JE 33176 = CG 48501 = Loret NI 118—model coffin with funerary statuette |
| Comments | Loret: family tomb with eleven coffins, "poor" funerary equip- ment. Loret mentions 20 vessels, with some paint-decorated limestone vessels imitating more valuable stone vessels. The burial equipment is comparable to that of the scribe Pamerihu |
| Bibliography | (344/TPC), <i>temp</i> . Amenhotep 111. <i>PN</i> I, 377.22; Gessler-Löhr (2007a), 74–75, with nn 72–80, pls 10– 11; Newberry (1937–1957), 379–380, pls 15.380, 30; Loret (1899), 96–97. |

| 236/TPC Tomb Title(s) Date Items Bibliography | <i>T₃y</i> Scribe of the Storeroom Loret no. 4; V. Loret 1898. [C] sš n.y ^c.t hnk.t 19th Dynasty, first half. IV. Stelae 1. Cairo, Egyptian Museum JE 34542 = TN 22.11.24.9 = SR 13463 PM 111/2, 553; PN I, 388.11; Assem (2012b), 185–190; Gessler-Löhr (2007a), 74, with n. 70, pl. 9; Helck (1958), 254 ff., 258; Loret (1899), 95. |
|--|--|
| 237/трс | \underline{T}_{3} Overseer of Horses of the King |
| Tomb | Loret shaft no. 8–11 (?); V. Loret, 1898. |
| Title(s) | [B] šms.w nsw |
| | $\begin{bmatrix} C \end{bmatrix} s \check{s} n s w \bullet s \check{s} n s w m i m y = f$ |
| Dete | [F] <i>im.y-r ssm.t n.yt nb t3.wy</i> |
| Date | Late 18th Dynasty, <i>temp</i> . Amenhotep 111. 11. Statues |
| Items | Statues Luxor Museum = Cairo, Egyptian Museum JE 33255 = Loret NI 197 |
| Comments | Ebony statue, found wrapped in linen with plaster. |
| Bibliography | PM III/2, 553; <i>PN</i> I, 388.11; Binder (2008), 344–345, no. 218 (as owner of tomb Loret no. 4, and post-Amarna); Gessler-Löhr (2007a), 73–74, with nn 66–71, pl. 8; Loret (1899), 99. |
| 5 - 1 | owner of tomb Loret no. 4, and post-Amarna); Gessler-Löhr (2007a), 73–74, with nn 66–71, pl. 8; Loret (1899), 99. |
| Bibliography 238/TPC Tomb | owner of tomb Loret no. 4, and post-Amarna); Gessler-Löhr (2007a), 73–74, with nn 66–71, pl. 8; Loret (1899), 99. <i>Dḥw.ty-m-ḥb</i> Royal Scribe |
| 238/TPC | owner of tomb Loret no. 4, and post-Amarna); Gessler-Löhr (2007a), 73–74, with nn 66–71, pl. 8; Loret (1899), 99. |
| 238/TPC Tomb | owner of tomb Loret no. 4, and post-Amarna); Gessler-Löhr (2007a), 73–74, with nn 66–71, pl. 8; Loret (1899), 99. <i>Dhw.ty-m-hb</i> Royal Scribe SCA expedition, 1990s. |
| 238/TPC Tomb | owner of tomb Loret no. 4, and post-Amarna); Gessler-Löhr (2007a), 73–74, with nn 66–71, pl. 8; Loret (1899), 99. <i>Dhw.ty-m-hb</i> Royal Scribe scA expedition, 1990s. [A] <i>hs.y n.y n<u>t</u>r nfr</i> |
| 238/TPC Tomb Title(s) Date | owner of tomb Loret no. 4, and post-Amarna); Gessler-Löhr (2007a), 73–74, with nn 66–71, pl. 8; Loret (1899), 99. $\underline{Dhw.ty}$ -m-hb Royal Scribe scA expedition, 1990s. [A] $\underline{hs.y} n.y n\underline{tr} nfr$ [C] $s\check{s} \bigstar s\check{s} nsw$ |
| 238/TPC Tomb Title(s) Date Bibliography | owner of tomb Loret no. 4, and post-Amarna); Gessler-Löhr (2007a), 73–74, with nn 66–71, pl. 8; Loret (1899), 99. $\underline{Dhw.ty}$ - \underline{m} - \underline{hb} Royal Scribe sca expedition, 1990s. [A] $\underline{hs.y} n.y n\underline{tr} n\underline{fr}$ [C] $s\underline{s} \\ \bullet s\underline{s} nsw$ Early 19th Dynasty. |
| 238/TPC Tomb Title(s) Date | owner of tomb Loret no. 4, and post-Amarna); Gessler-Löhr (2007a), 73–74, with nn 66–71, pl. 8; Loret (1899), 99. $\underline{Dhw.ty}$ -m-hb Royal Scribe sCA expedition, 1990s. [A] $hs.y n.y ntr nfr$ [C] $s\check{s} \blacklozenge s\check{s} nsw$ Early 19th Dynasty. Youssef (2017), 191–196, pls 93–94. |
| 238/TPC Tomb Title(s) Date Bibliography 239/TPC | owner of tomb Loret no. 4, and post-Amarna); Gessler-Löhr (2007a), 73–74, with nn 66–71, pl. 8; Loret (1899), 99. Dhw.ty-m-hb Royal Scribe sCA expedition, 1990s. [A] $hs.y n.y ntr nfr$ [C] $s\check{s} \bullet s\check{s} nsw$ Early 19th Dynasty. Youssef (2017), 191–196, pls 93–94. NN ? |
| 238/TPC Tomb Title(s) Date Bibliography 239/TPC Tomb | owner of tomb Loret no. 4, and post-Amarna); Gessler-Löhr (2007a), 73–74, with nn 66–71, pl. 8; Loret (1899), 99. Dhw.ty-m-hb Royal Scribe SCA expedition, 1990s. [A] $hs.y n.y ntr nfr$ [C] $s\check{s} \bullet s\check{s} nsw$ Early 19th Dynasty. Youssef (2017), 191–196, pls 93–94. NN ? S 2732; J.E. Quibell/A.G.K. Hayter, 1912–1914. ? New Kingdom (?) |
| 238/TPC Tomb Title(s) Date Bibliography 239/TPC Tomb Title(s) | owner of tomb Loret no. 4, and post-Amarna); Gessler-Löhr (2007a), 73–74, with nn 66–71, pl. 8; Loret (1899), 99. Dhw.ty-m-hb Royal Scribe sCA expedition, 1990s. [A] $hs.y n.y ntr nfr$ [C] $sš \bullet sš nsw$ Early 19th Dynasty. Youssef (2017), 191–196, pls 93–94. NN ? S 2732; J.E. Quibell/A.G.K. Hayter, 1912–1914. ? |
| 238/TPC Tomb Title(s) Date Bibliography 239/TPC Tomb Title(s) Date | owner of tomb Loret no. 4, and post-Amarna); Gessler-Löhr (2007a), 73–74, with nn 66–71, pl. 8; Loret (1899), 99. Dhw.ty-m-hb Royal Scribe SCA expedition, 1990s. [A] $hs.y n.y ntr nfr$ [C] $s\check{s} \bullet s\check{s} nsw$ Early 19th Dynasty. Youssef (2017), 191–196, pls 93–94. NN ? S 2732; J.E. Quibell/A.G.K. Hayter, 1912–1914. ? New Kingdom (?) |

| Title(s) | [C] sš nsw š ^c .t |
|--|--|
| Date | New Kingdom (?) |
| Items | Unknown; present location unknown. |
| Bibliography | |
| | |
| 241/TPC | NN ? |
| Tomb | LS 11, C.R. Lepsius, 1843; S 2733; J.E. Quibell/A.G.K. Hayter, 1912– |
| | 1914. |
| Title(s) | ? |
| Date | New Kingdom. |
| Bibliography | LD Text, I, 145 ("Stein Grabkammer"), 161; Abd el-Raziq/Krekeler |
| | (1986), fig. 1 (shaft SPP-a); Quibell/Hayter (1927), 11, pl. 2. |
| | |
| 242/TPC | NN ? |
| Tomb | тим New Kingdom Tomb no. 1; Macquarie University expedi- |
| | tion, 1994–1995. |
| Title(s) | ? |
| Date | Late 18th Dynasty. |
| Bibliography | Ockinga (2012), 372–374, fig. 1; Kanawati (2006), pl. 68. |
| | |
| 243/трс | NN ? |
| Tomb | тим New Kingdom Tomb no. 3; Macquarie University expedi- |
| | tion, 2008. |
| T:+la(a) | ? |
| Title(s) | |
| Date | Late 18th Dynasty. |
| Date | • • |
| . , | • • |
| Date | • • |
| Date Bibliography | Ockinga (2012), 377–379, fig. 1. |
| Date Bibliography 244/TPC | Ockinga (2012), 377–379, fig. 1. |
| Date Bibliography 244/TPC | Ockinga (2012), 377–379, fig. 1. <i>NN</i> ? TNM New Kingdom Tomb no. 4; Macquarie University expedi- |
| Date Bibliography 244/TPC Tomb | Ockinga (2012), 377–379, fig. 1. NN ? TNM New Kingdom Tomb no. 4; Macquarie University expedi- tion, 2010. ? |
| Date Bibliography 244/TPC Tomb Title(s) | Ockinga (2012), 377–379, fig. 1. NN ? TNM New Kingdom Tomb no. 4; Macquarie University expedi- tion, 2010. ? Late 18th Dynasty. |
| Date Bibliography 244/TPC Tomb Title(s) Date | Ockinga (2012), 377–379, fig. 1. NN ? TNM New Kingdom Tomb no. 4; Macquarie University expedi- tion, 2010. ? Late 18th Dynasty. Below the surface of the tomb's courtyard were found three ear- |
| Date Bibliography 244/TPC Tomb Title(s) Date | Ockinga (2012), 377–379, fig. 1. NN ? TNM New Kingdom Tomb no. 4; Macquarie University expedi- tion, 2010. ? Late 18th Dynasty. Below the surface of the tomb's courtyard were found three ear- lier coffins, one of which dates to the reign of Thutmosis III |
| Date Bibliography 244/TPC Tomb Title(s) Date Comments | Ockinga (2012), 377–379, fig. 1. NN ? TNM New Kingdom Tomb no. 4; Macquarie University expedi- tion, 2010. ? Late 18th Dynasty. Below the surface of the tomb's courtyard were found three ear- lier coffins, one of which dates to the reign of Thutmosis III (CF56). |
| Date Bibliography 244/TPC Tomb Title(s) Date | Ockinga (2012), 377–379, fig. 1. NN ? TNM New Kingdom Tomb no. 4; Macquarie University expedi- tion, 2010. ? Late 18th Dynasty. Below the surface of the tomb's courtyard were found three ear- lier coffins, one of which dates to the reign of Thutmosis III |
| Date Bibliography 244/TPC Tomb Title(s) Date Comments Bibliography | Ockinga (2012), 377–379, fig. 1. NN ? TNM New Kingdom Tomb no. 4; Macquarie University expedi- tion, 2010. ? Late 18th Dynasty. Below the surface of the tomb's courtyard were found three ear- lier coffins, one of which dates to the reign of Thutmosis III (CF56). |
| Date Bibliography 244/TPC Tomb Title(s) Date Comments Bibliography 245/TPC | Ockinga (2012), 377–379, fig. 1. NN ? TNM New Kingdom Tomb no. 4; Macquarie University expedi- tion, 2010. ? Late 18th Dynasty. Below the surface of the tomb's courtyard were found three ear- lier coffins, one of which dates to the reign of Thutmosis III (CF56). Ockinga (2011), 126, 131–133, 137–138, fig. 2. NN ? |
| Date Bibliography 244/TPC Tomb Title(s) Date Comments Bibliography | Ockinga (2012), 377–379, fig. 1. NN ? TNM New Kingdom Tomb no. 4; Macquarie University expedi- tion, 2010. ? Late 18th Dynasty. Below the surface of the tomb's courtyard were found three ear- lier coffins, one of which dates to the reign of Thutmosis III (CF56). Ockinga (2011), 126, 131–133, 137–138, fig. 2. |

| Date | Ramesside. |
|---|---|
| Bibliography | Quibell (1908), pl. 4. |
| 246/TPC | NN ? |
| Tomb | Tomb shaft no. 334; J.E. Quibell. |
| Title(s) | ? |
| Date | Ramesside. |
| Bibliography | Quibell (1908), pl. 4. |
| 247/TPC | <i>NN</i> ? |
| Tomb | Tomb shaft no. 338; J.E. Quibell. |
| Title(s) | ? |
| Date | Ramesside. |
| Bibliography | Sykora (2016); Quibell (1908), pls 1, 4, 34.2–3. |
| 248/TPC | NN ? |
| Tomb | Tomb shaft no no.; J.E. Quibell. |
| Title(s) | ? |
| Date | Ramesside. |
| Bibliography | Quibell (1908), pl. 4. |
| 249/TPC | NN ? |
| Tomb | Loret shaft no. 71. |
| Title(s) | ? |
| Date | New Kingdom. |
| Bibliography | Quibell/Hayter (1927), pl. 2; Loret (1899), pl. 1. |
| 250/TPC Tomb Title(s) Date Bibliography | NN ? SCA expedition, 1990s. Late 18th Dynasty, <i>temp</i>. Tutankhamun (?) Youssef (2017), pls 9, 11, 12; Hawass (2003), 154–155, fig. on p. 156. |
| 251/TPC | NN ? |
| Tomb | SCA expedition, 1990s. |
| Title(s) | ? |
| Date | Late 18th Dynasty, <i>temp</i> . Tutankhamun (?) |
| Bibliography | Youssef (2017), pls 9–12. |

| 252/TPC | NN ? |
|---|--|
| Tomb | SCA expedition, 1990s. |
| Title(s) | ? |
| Date | Late 18th Dynasty, <i>temp</i> . Tutankhamun (?) |
| Bibliography | Youssef (2017), pls 9, 11, 12. |
| 253/TPC | NN ? |
| Tomb | SCA expedition, 1990s. |
| Title(s) | ? |
| Date | Late 18th Dynasty, <i>temp</i> . Tutankhamun (?) |
| Bibliography | Youssef (2017), pls 9–12. |
| 254/TPC | NN ? |
| Tomb | SCA expedition, 1990s. |
| Title(s) | ? |
| Date | Late 18th Dynasty (?) |
| Bibliography | Youssef (2017), pl. 12. |
| 255/TPC | NN ? |
| Tomb | SCA expedition, 1990s. |
| Title(s) | ? |
| Date | New Kingdom. |
| Bibliography | Youssef (2017), pl. 12. |
| 256/TPC Tomb Title(s) Date Bibliography | NN ? Chapel to north of shaft BEU; EES expedition, 1980s. ? Ramesside. Giddy (1992), 3, pls 3–5. |
| 257/TPC | NN ? |
| Tomb | Chapel in Area 5 north; EES expedition, 1980s. |
| Title(s) | ? |
| Date | Ramesside. |
| Bibliography | Giddy (1992), 3–4, pls 3–5. |
| 258/TPC | NN ? |
| Tomb | Tomb shaft AQT; EES expedition, 1980s. |
| Title(s) | ? |
| Date | Ramesside. |
| Bibliography | Giddy (1992), 3, pls 3–5. |

| 259/трс | NN ? |
|--------------|---|
| Tomb | Tomb shaft BEU; EES expedition, 1980s. |
| Title(s) | ? |
| Date | Ramesside. |
| | Giddy (1992), 3, pls 3–5. |
| Dibilography | Gludy (1992), 3, pls 3–5. |
| 260/TPC | NN ? |
| Tomb | Tomb shaft ASN; EES expedition, 1980s. |
| Title(s) | ? |
| Date | Ramesside. |
| Bibliography | Giddy (1992), 3, pls 3–5. |
| | |
| 261/трс | NN ? |
| Tomb | EES expedition, 1980s. |
| Title(s) | ? |
| Date | Ramesside. |
| Bibliography | Giddy (1992), 3, pls 3–5. |
| | |
| 262/TPC | NN ? |
| Tomb | "Undesignated shaft"; EES expedition, 1980s. |
| Title(s) | ? |
| Date | Ramesside. |
| Bibliography | Giddy (1992), 3, pls 3–5. |
| | |
| 263/трс | NN ? |
| Tomb | EES expedition, 1980s. |
| Title(s) | ? |
| Date | Ramesside. |
| Bibliography | Giddy (1992), 3, pls 3–5. |
| | |
| 264/трс | NN ? |
| Tomb | Tomb shaft ASQ; EES expedition, 1980s. |
| Title(s) | ? |
| Date | Ramesside. |
| Bibliography | Giddy (1992), 3, pls 3–5. |
| 265/трс | NN ? |
| Tomb | Service des Antiquités (C.M. Firth), 1922–1923. |
| Title(s) | ? |
| Date | : New Kingdom. |
| Date | new Killguolli. |

| Comments Bibliography | Tomb shaft partly cut into the eastern façade of the mastaba of Khentika. No traces have been recorded of the associated superstructure. James (1953), pls 1, 4. |
|--------------------------|---|
| 266/TPC | NN ? |
| Tomb | Tomb shaft. |
| Title(s) | |
| Date | New Kingdom. |
| Comments | Tomb shaft cut into the structure of an Old Kingdom tomb |
| | directly south of Siankhuptah. No traces have been recorded of the associated superstructure. |
| Bibliography | Abd el-Raziq/Krekeler (1986), fig. 1. |
| bibliography | Abu el-Kaziq/Kiekelei (1980), lig. i. |
| 267/трс | NN ? |
| Tomb | Tomb shaft. |
| Title(s) | ? |
| Date | New Kingdom. |
| Comments | Abd el-Raziq/Krekeler (1987), fig. 1, mark the shaft as that of |
| | Huy (229/TPC, LS 12, Quibell S 2735). This cannot be the case, |
| | because it lies too far west to possibly belong to Huy's tomb. |
| Bibliography | Abd el-Raziq/Krekeler (1986), fig. 1. |
| 268/TPC | NN ? |
| Tomb | Loret shaft no. 70. |
| Title(s) | ? |
| Date | New Kingdom. |
| Comments | Shaft in the west end of the pillared hall (Room VI) of the |
| | mastaba of Ankhmahor. |
| Bibliography | Loret (1899). |
| | |
| 269/трс | NN ? |
| Tomb | Loret shaft no. 66. |
| Title(s) | ? |
| Date | New Kingdom. |
| Comments | Shaft cut into the mastaba of Neferseshemptah. |
| Bibliography | Loret (1899). |
| | 0 |
| 270/TPC Tamb | NN ? |
| Tomb | Loret shaft no. 65. |

| Title(s) | ? |
|--------------|--|
| Date | New Kingdom. |
| Comments | Shaft cut into the mastaba of Neferseshemptah. |
| Bibliography | Loret (1899). |
| | (00) |
| 271/TPC | NN ? |
| Tomb | Loret shaft no. 63. |
| Title(s) | ? |
| Date | New Kingdom. |
| Comments | Shaft cut into the mastaba of Neferseshemptah. |
| Bibliography | Loret (1899). |
| | |
| 272/TPC | NN ? |
| Tomb | Loret shaft no. 61. |
| Title(s) | ? |
| Date | New Kingdom. |
| Comments | Shaft cut into the mastaba of Neferseshemptah. |
| Bibliography | Loret (1899). |
| | |
| 273/трс | NN ? |
| Tomb | No number. |
| Title(s) | ? |
| Date | New Kingdom. |
| Comments | Shaft cut into Mastaba E. |
| Bibliography | Firth/Gunn (1926), pl. 51. |
| | |
| 274/TPC | NN ? |
| Tomb | Loret shaft no. 56. |
| Title(s) | ? |
| Date | 19th Dynasty (?) |
| Bibliography | Loret (1899), pl. 1. |
| | |
| 275/трс | NN ? |
| Tomb | Loret shaft no. 12. |
| Title(s) | ? |
| Date | New Kingdom. |
| Bibliography | Loret (1899), pl. 1. |
| | |
| 276/трс | NN ? |
| Tomb | Loret shaft no. 10. |

| Title(s) | ? |
|--------------|-------------------------|
| Date | New Kingdom. |
| Bibliography | Loret (1899), pl. 1. |
| 277/TPC | <i>NN</i> ? |
| Tomb | Loret shaft no. 2. |
| Title(s) | ? |
| Date | New Kingdom. |
| Bibliography | Loret (1899), pl. 1. |
| 278/TPC | <i>NN</i> ? |
| Tomb | Loret shaft no. 18. |
| Title(s) | ? |
| Date | New Kingdom. |
| Bibliography | Loret (1899), pl. 1. |
| 279/TPC | <i>NN</i> ? |
| Tomb | Loret shaft no. 79. |
| Title(s) | ? |
| Date | New Kingdom. |
| Bibliography | Loret (1899), pl. 1. |
| 280/TPC | <i>NN</i> ? |
| Tomb | Loret shaft no. 24. |
| Title(s) | ? |
| Date | New Kingdom. |
| Bibliography | Loret (1899), pl. 1. |
| 281/TPC | NN ? |
| Tomb | Loret shaft no. 53. |
| Title(s) | ? |
| Date | New Kingdom. |
| Bibliography | Loret (1899), pl. 1. |
| 282/TPC | NN ? |
| Tomb | SCA expedition, 1990s. |
| Title(s) | ? |
| Date | New Kingdom. |
| Bibliography | Youssef (2017), pl. 12. |

| 283/TPC | <i>NN</i> ? |
|--------------|--------------------------------|
| Tomb | SCA expedition, 1990s. |
| Title(s) | ? |
| Date | New Kingdom. |
| Bibliography | Youssef (2017), pl. 12. |
| 284/TPC | <i>NN</i> ? |
| Tomb | SCA expedition, 1990s. |
| Title(s) | ? |
| Date | New Kingdom. |
| Bibliography | Youssef (2017), pl. 12. |
| 285/TPC | <i>NN</i> ? |
| Tomb | SCA expedition, 1990s. |
| Title(s) | ? |
| Date | New Kingdom. |
| Bibliography | Youssef (2017), pl. 12. |
| 286/TPC | <i>NN</i> ? |
| Tomb | SCA expedition, 1990s. |
| Title(s) | ? |
| Date | New Kingdom. |
| Bibliography | Youssef (2017), pl. 12. |
| 287/TPC | <i>NN</i> ? |
| Tomb | SCA expedition, 1990s. |
| Title(s) | ? |
| Date | New Kingdom. |
| Bibliography | Youssef (2017), pl. 12. |
| 504/TPC | NN ? |
| Tomb | Tomb shaft no number. |
| Title(s) | ? |
| Date | Ramesside. |
| Bibliography | Quibell (1909), 19–22, fig. 4. |
| 505/TPC | NN ? |
| Tomb | Tomb shaft 359. |
| Title(s) | ? |
| Date | Ramesside. |
| Bibliography | Quibell (1909), 19–22, fig. 4. |

| 506/TPC Tomb Title(s) Date Bibliography | NN ? Tomb shaft 354. ? Ramesside. Quibell (1909), 19–22, fig. 4. |
|---|---|
| 507/трс | <i>P3-sr</i> ? |
| Tomb | Tomb shaft 381. |
| Title(s) | ? |
| Date | Ramesside (<i>temp</i> . Ramesses 11?) |
| Comments | One of the two burial chambers contained funerary equip- ment, including 75 shabtis inscribes with the name Paser, and |
| Bibliography | a calcite vase incised with the name of Ramesses 11. Quibell (1909), 19–22, fig. 4. |
| 508/трс | NN ? |
| Tomb | Tomb shaft 385. |
| | |
| Title(s) | ? |
| Title(s) Date | ? Ramesside. |
| Date | - |
| Date Bibliography | Ramesside. |
| Date | Ramesside. Quibell (1909), 19–22, fig. 4. |
| Date Bibliography 509/TPC | Ramesside. Quibell (1909), 19–22, fig. 4. |
| Date Bibliography 509/TPC Tomb | Ramesside. Quibell (1909), 19–22, fig. 4. NN ? Tomb shaft 375. |
| Date Bibliography 509/TPC Tomb Title(s) | Ramesside. Quibell (1909), 19–22, fig. 4. NN ? Tomb shaft 375. ? |
| Date Bibliography 509/TPC Tomb Title(s) Date | Ramesside. Quibell (1909), 19–22, fig. 4. NN ? Tomb shaft 375. ? Ramesside. |

| 288/TPC | /// <i>r-nḥḥ</i> Chief of Serfs |
|--------------|---|
| Title(s) | [B] hr.y mr.t |
| Date | Late 18th Dynasty. |
| Items | IV. Stelae |
| items | 1. Saqqara Magazine (тим: В13)—stela fragment |
| Bibliography | Ockinga (2012), 385–388, fig. 5. |
| Dibilography | ockinga (2012), 505–500, ng. 5. |
| 289/трс | <i>Il</i> ; ? |
| Title(s) | ? |
| Date | New Kingdom. |
| Items | ı. Reliefs |
| | 1. Present location unknown (several blocks) |
| Comments | Found north of tomb of Merya (220/TPC). |
| Bibliography | Quibell/Hayter (1927), 36, pl. 15. |
| | |
| 290/трс | <i>Th-ms</i> Overseer of the Treasury |
| Title(s) | [B] <i>im.y-r pr</i> ♦ <i>im.y-r pr.wy</i> - <u>h</u> d |
| | $[C] sš nsw \blacklozenge wr dl.w (5) m pr \underline{D}hw.ty$ |
| Date | 19th Dynasty. |
| Items | I. Reliefs |
| | 1. Saqqara Magazine 4/Serapeum Lesser Vaults no. ? |
| | II. Statues |
| | 1. Cairo, Egyptian Museum JE 42 = CG 38411 |
| Comments | The find spot, reused in the Serapeum, suggests that the tomb |
| | stood in the vicinity, perhaps in the way of he later Serapeum |
| | Way. |
| Bibliography | PM 111/2, 819; PN 1, 12.19; Ibrahim Aly (2000), 229–230, pl. 31a; |
| | Daressy (1906), 108–109, pl. 21. |
| | |
| 291/ТРС | <i>Ip3y</i> Deputy Administrator of Memphis |
| Title(s) | $[A] hs.y n.y Pth nb M3^{c}.t$ |
| | [B] idn.w w ^c .w n.y Mn-nfr |
| Date | Ramesside. |
| Items | I. Reliefs |
| | 1. Present location unknown (C.M. Firth, 1920s) |
| Bibliography | PM III/2, 572; Gunn, Notebook 6, no. 16 (text only); Málek |
| | (1989b), 4 (block D2). |
| | |

Teti Pyramid Cemetery: Decontextualised Tomb Elements

| 292/TPC Title(s) Date Items Bibliography | <i>Tmn-wşḥ-sw</i> Scribe of the Altar of the King [C] sš wdḥ.w n.y nb tȝ.wy 19th Dynasty, temp. Seti I. 11. Statues 1. Marseille, Musée de la Vieille Charité 211—naos-shaped pedestal with Osiris PM 111/2, 729; PN I, 27.2; Van Dijk (1993), 85–98; Martin (1987a), 30–31, no. 74, pl. 27; Nelson/Piérini (1978), 33, fig. 64; Naville |
|--|---|
| | (1887), 69–72, pl. 4. |
| 293/TPC | <i>Imn-m-ip.t / Nw.w</i> ? / Lady of the House |
| Title(s) | Amenemopet: ? |
| | Nuu: <i>nb.t pr</i> |
| Date | 18th Dynasty, <i>temp</i> . Thutmosis 1V/Amenhotep 111. 1 v. Stelae |
| Items | Stockholm, Medelhavsmuseet 11443 |
| Bibliography | PM 111/2, 572; <i>PN</i> 1, 27.18; Gessler-Löhr (2007a), 69, pl. 3. |
| Dibilography | r m 111/2, 5/2, r n 1, 2/.10, Gessier-Loin (2007a), 09, pi. 3. |
| 294/трс | Imn-m-h3t Overseer of Horses |
| Title(s) | [F] <i>im.y-r ssm.t</i> |
| Date | Late 18th Dynasty. |
| Items | IV. Stelae |
| | 1. Present location unknown (last seen with Tano, art dealer in Cairo) |
| Comments | It is uncertain whether the stela marked a tomb (C.M. Firth, |
| | 1920S). |
| Bibliography | PM 111/2, 572; PN I, 28.8; Gunn, MSS, XIX 2[2], Notebook, 7, no. 41; |
| | Málek (1992), 68 (S5), pl. 6 [1, 2]; (1989b), 5 (stela C1). |
| | |
| 295/TPC | <i>Imn-m-ḥşt</i> Chief Goldsmith |
| Title(s) | [D] hr.y nby.w |
| Date | Late 18th Dynasty, <i>temp</i> . Amenhotep 111. |
| Items | IV. Stelae |
| Comments | 1. Grenoble, Musée des Beaux-Arts no. 20, inv. 1963 The element <i>Imn</i> in the name of the tomb owner has been erased. |
| Bibliography | <i>PN</i> I, 28.8; Gourlay (1979), 87–94, pl. 35; Kueny/Yoyotte (1979), 37, cat. 20, fig. on pp. 38–39; Moret (1919), 166–169. |
| | |

| 296/TPC Title(s) Date Items Bibliography | <i>Iry-iry</i> Sculptor [D] gnw.ty / ks.ty New Kingdom. I. Reliefs 1. Present location unknown (C.M. Firth, 1920s) PM 111/2, 572; PN I, 41.9; Gunn MSS, XV.2.6 (text only); Málek (1989b), 5 (block? D3). |
|--|--|
| 297/TPC | It=f-nfr ? |
| Title(s) | ? |
| Date | ? |
| Items | IV. Stelae |
| Bibliography | Present location unknown (C.M. Firth, 1920s) PM 111/2, 572; PN I, 50.22; Gunn, <i>Notebook</i> 7, no. 46 (text only); Málek (1989b), 5 (stela C3). |
| 298/трс | '3-n-mw Royal Scribe |
| Title(s) | $[C] s \check{s} n s w m \mathfrak{s}^{c} m \mathfrak{r} \mathfrak{v} = f$ |
| Date | Late 18th to 19th Dynasty. |
| Items | I. Reliefs |
| Comments | Saqqara Magazine 4/Serapeum Lesser Vaults no. ? (relief fragment) Found reused at the Serapeum. The find spot suggests that the tomb stood in the vicinity, perhaps in the way of he later Ser- apeum Way. |
| Bibliography | Ibrahim Aly (2000), 230–231, pl. 31b. |
| 299/TPC Title(s) Date Items | 'hȝ-'ȝ Wab Priest [E] w'b Ramesside. I. Reliefs |
| Bibliography | Reners Present location unknown (C.M. Firth, 1920s) Architectural elements Present location unknown—cornice (C.M. Firth, 1920s) PM 111/2, 572; PN I, 44.8; Gunn, MSS. XIX.7 [1] (photo), Notebook no. 10; 8, no. 63; Málek (1989b), 5 (cornice D1a; block D23). |
| 300/TPC Title(s) Date | <i>Wn.f-dd.sn</i> Royal Butler [B] <i>wb3 nsw n.y nb t3.wy</i> ♦ <i>wb3 nsw tp.y</i> (<i>n.y</i>) <i>hm=f</i> 19th Dynasty, <i>temp</i> . Ramesses 11. |

| Items | Reliefs Boston, Museum of Fine Arts 24.981—6 blocks |
|-----------------------------|---|
| Bibliography | PM 111/2, 572; Dunham (1935), 149–150, pl. 18; Málek (1989b), 5 (shabtis G6: same person?); Martin (1987a), 35–36, no. 86, pl. 33. |
| 301/TPC | Wsr-'Imn ? |
| Title(s) | ? |
| Date | Late 18th to 19th Dynasty. |
| Items | II. Statues |
| | Stored inside the mastaba of Ankhmahor, no number— dyad |
| Bibliography | <i>PN</i> 1, 85.8; Martin (1981), 307–314, pls 48–49. |
| 302/трс | <i>P</i> ₃ <i>y</i> ? |
| Title(s) | ? |
| Date | ? |
| Items | ıv. Stelae |
| Bibliography | 1. Present location unknown (C.M. Firth, 1920s) PM III/2, 572; Gunn, <i>Notebook</i> 7, no. 40 (name); Málek (1989b), 5 (stela C7). |
| 303/трс | $P_3[-n]$ -'Imn ? |
| Title(s) | ? |
| Date | Late 18th to 19th Dynasty. |
| Items | IV. Stelae |
| | 1. Saqqara Magazine, excavation no. TNE 95: F109 |
| Bibliography | <i>PN</i> 1, 106.8; Ockinga (2004), 110–111, pls 38a, 80a. |
| 304/трс | <i>P3-n-mḥy(t) Wab</i> Priest, Sculptor of Osiris Lord of Abydos |
| Title(s) | [D] <u>t</u>₃y-md₃.t n.yt Wsir nb 3bdw [E] w^cb |
| Date | New Kingdom. |
| Items | I. Reliefs |
| Bibliography | Present location unknown (C.M. Firth, 1920s) PM III/2, 572; PN I, 108.15; Gunn, Notebook 6, no. 15 (text only); Málek (1989b), 5 (relief D7). |
| 305/трс Title(s) Date | P3-n-ns.wt-t3.wyTroop-commander of the Temple of Ptah[F]hr.y-pd.t n.y pr PthNew Kingdom. |

| Items | 111. Architectural elements |
|--------------|--|
| | 1. Saqqara Magazine 4/Serapeum Lesser Vaults No. (?)— <i>djed</i> pillar |
| Comments | The find spot, reused in the Serapeum, suggests that the tomb |
| Comments | stood in the vicinity, perhaps in the way of he later Serapeum |
| | Way. |
| Bibliography | PN 1, 109.9; Ibrahim Aly (2000), 223–226, pl. 30a–d. |
| Dibilography | 11, 1, 199.9, 101anni 11, 19 (2000), 225 220, pt. 50a a. |
| 306/трс | <i>P:</i> - <i>sr</i> (?) ? |
| Tomb | Shaft no. 381, J.E. Quibell, 1907–1908. |
| Title(s) | ? |
| Date | 19th Dynasty, <i>temp</i> . Ramesses 11 (?) |
| Items | v. Burial equipment |
| | 1. Cairo, Egyptian Museum (?)—tomb furniture, incl. 75 shabtis |
| Comments | Found at the temple area of the pyramid of Teti. |
| Bibliography | <i>PN</i> I, 117.12–13; Quibell (1909), 21, fig. 4, pl. 58.5. |
| | |
| 307/трс | <i>Pizy</i> Troop Commander of the Merchants of the House of |
| | Merenptah Hetephermaat |
| Title(s) | [B] hr.y-pd.t [n.y] n3 šw.ty n.y pr.w Mr.n-Pth-htp-hr-m3 ^c .t |
| Date | 19th Dynasty, <i>temp</i> . Merenptah or later. |
| Items | IV. Stelae |
| | 1. Cairo, Egyptian Museum JE 38539 |
| Comments | Son of Khay $(050/USC)$ and brother of Pabes $(018/USC)$? |
| Bibliography | РМ III/2, 737; <i>PN</i> I, 129.25; Martin (2001а), 17, no. 13, pls 5, 59; 16, |
| | no. 9, pls 13, 57. |
| - / | |
| 308/TPC | <i>Pth-m-hb</i> Deputy of the Treasury of the King |
| Title(s) | $[\mathbf{B}] idn.w \ n.y \ pr-hd \ n.y \ pr.w-^{c_3} \ .w.s.$ |
| - | $\begin{bmatrix} C \end{bmatrix} s \check{s} nsw m_3 mr.y=f$ |
| Date | Late 18th to 19th Dynasty. |
| Items | 111. Architectural elements |
| | 1. Saqqara Magazine 4/Serapeum Lesser Vaults No. (?)— lintel (EAO, 1986) |
| Comments | The find spot, reused in the Serapeum, suggests that the tomb |
| | stood in the vicinity, perhaps in the way of he later Serapeum |
| | Way. |
| Bibliography | <i>PN</i> I, 140.2; Ibrahim Aly (2000), 232, pl. 31e. |

| 309/ТРС Title(s) Date Items | Pth-m'yHead of Makers of Gold Foil of the Temple of Aten[D]hr.y ir.w nbw psk n.y pr ItnLate 18th Dynasty, temp. Akhenaten.IV. Stelae |
|--------------------------------------|--|
| | Cairo, Egyptian Museum TN 14.6.24.2 Cairo, Egyptian Museum TN 5.7.24.18 Cairo, Egyptian Museum TN 11.1.25.12 Cairo, Egyptian Museum TN 1.7.24.5 Cairo, Egyptian Museum TN 8.11.26.6 Cairo, Egyptian Museum TN 3.7.24.12 |
| Comments | C. Zivie (1975) assigns the tomb to a lost New Kingdom ceme- tery at Giza. The blocks were found by antiquities dealers from the nearby village of Kafr el-Batran. |
| Bibliography | РМ III/2, 740; <i>PN</i> I, 140.6; Staring (2021а), 37–41; Zivie (1975); Maspero (1883), 304. |
| 310/трс | <i>Pth-my</i> Wab priest of Amun of the Portico (?) |
| Title(s) | [A] hs.y 3 n.y Pth nb M3.t [E] wb n.y Imn n.y rw.t (?) / sb3 (?) / sbh.t (?) / t3 (?) / tri (?) |
| Date | Ramesside. |
| Items | IV. Stelae |
| Comments | Grenoble, Musée des Beaux-Arts no. 24, inv. 1953 (ex-coll. comte Louis de Saint-Ferriol, 1842) The provenance of the stela is given as "Saqqara North", which |
| | most probably refers to the TPC. |
| Bibliography | <i>PN</i> I, 140.6; Pasquali (2011), 73, B.6; Gourlay (1979), 94–98, pl. 35; Kueny/Yoyotte (1979), 42–43, cat. 24, fig. on pp. 42–43; Moret (1919), 169–170. |
| 311/ТРС Title(s) | P <u>t</u> h-ms(.w) ? ? |
| Date | Late 18th/ early 19th Dynasty. |
| Items | I. Reliefs |
| Bibliography | 1. Boston, Museum of Fine Arts 34.50 (C.M. Firth, 1920s) PM III/2, 572; <i>PN</i> I, 140.9; Gunn, MSS XIX. 2[1] (photo), <i>Notebook</i> 7, no. 43; Málek (1989b), 5 (block D8). |
| 312/TPC Title(s) Date | Ptḥ-ms(.w) ? ? Late 18th Dynasty. |

| Items | Reliefs Boston, Museum of Fine Arts 1973.483 (C.M. Firth, 1920s) |
|--|---|
| Bibliography | PM III/2, 572; PN I, 140.9; Gunn MSS XIX.11 [2], Gunn, Notebook 6, no. 9; Martin (1987a), 37, no. 92, pls 34, 54. |
| 313/TPC Title(s) Date Items Comments | <i>Ptḥ-nfr</i> Scribe of the Treasury [C] sš n.y pr-ḥd Late 18th Dynasty, temp. Tutankhamun–Horemheb. I. Reliefs 1. Cairo, Egyptian Museum JE 8380a 2. Cairo, Egyptian Museum TN 12.6.24.6 Ptahnefer is the son of Khaemwaset, the chief of royal carpenters (334/TPC), and is depicted on the following relief-decorated blocks from the tomb of his father: Cairo, Egyptian Museum TN 1.7.24.6; Cairo, Egyptian Museum TN 10.6.24.12; Cairo, Egyptian Museum TN 12.6.24.6. |
| Bibliography | PM III/2, 754; <i>PN</i> I, 140.14; Kruijf (2018), 56–57, figs 8–9; Hofmann (2004), fig. 121; Werbrouck (1938), 82, pl. 22; Maspero (1915), 164, no. 561. |
| 314/трс | <i>Pth-Sty</i> Scribe of Forms |
| Title(s) | [C] sš ķdw.t |
| Date | Late 18th /early 19th Dynasty. |
| Items | IV. Stelae |
| Comments | 1. Boston, Museum of Fine Arts 25.635 (C.M. Firth, 1920s) Upper register: deified King Teti before an offering table, ador- ing Osiris; lower register depicts Ptah-Sety and his wife <i>Hnw.t-</i> <i>Twnw</i> standing, hands raised in adoration. |
| Bibliography | PM III/2, 572; Gunn MSS. 19.1[2]; R.1.2. (photos and tracing); Málek (1989b), 5 (stela C8); Dunham (1935), 148–149 (no. 2), pl. 17.2. |
| 315/TPC Title(s) Date Items | <i>M'ḥw</i> District Administrator of Memphis [B] <u>st</u>.w n.y Mn-nfr Late 18th Dynasty, <i>temp</i>. Akhenaten. IV. Stelae 1. Various fragments, joined as TNM: B19a and TNM: B19b |

| 316/трс | M ^c hwy ? |
|--------------|---|
| Name | Mahuy |
| Title(s) | ? |
| Date | Late 18th to 19th Dynasty. |
| Items | ıv. Stelae |
| | 1. Saqqara Magazine, excavation no. TNE 96: 121—two frag- ments adjoined |
| Comments | Round-topped family stela $(56 \times 38.5 \times 8 \text{ cm})$ with decoration in |
| | two registers. |
| Bibliography | <i>PN</i> I, 163.25; Ockinga (2004), 111–113, pls 38b, 80b. |
| 317/ТРС | Mn.w-nht(.w) Royal Scribe |
| Title(s) | [C] sš nsw |
| Date | 18th Dynasty. |
| Items | VI. Offering tables |
| | 1. Cairo, Egyptian Museum JE 27914 = CG 23079 (found in 1887) |
| Bibliography | РМ III/2, 557; <i>PN</i> I, 152.6; Kamal (1909), 66, pl. 17. |
| 318/трс | <i>Mn-ḥtp(.w) dd.n=f Ḥw-tw-tw</i> Child of the Nursery |
| Title(s) | [A] $ir.y-p^c.t \leftarrow cnh.wy n.y bi.ty \leftarrow mh-ib c; n.y nb t; wy m smnh rdy.t$ |
| | $m hr = f \bullet mh - ib n.y ntr nfr \bullet r; wsh.t \bullet r n.y nsw \bullet rh hh.y$ |
| | hnw nfr.w m sph.w n.y nsw |
| | [B] $im.y$ - r hrp $n.y$ $\check{S}m$ ^c . w $Mh.w \bullet hrp$ $\check{S}m$ ^c . w T_3 - $mh.w$ m $wsh.t$ $n.y$ |
| | $h.w n.y nsw \bullet hrd n.y k_{3p}$ |
| | [C] $s \check{s} n s w \diamond s \check{s} n s w n f r : w \diamond s \check{s} p r - h d \diamond s \check{s} /// s s m . w t w r : w t = s n n . y$ |
| | nb.w ḥr ḥḏ-nb.w ♦ sš ḥsb bȝk.t tȝ.wy ḥrp.t Šm'.w Mḥ.w |
| | [E] sšm.w-hb n.y Pth nfr-hr |
| Date | Mid–Late 18th Dynasty, temp. Thutmosis 111/IV–Amenhotep |
| | III. |
| Items | 111. Architectural elements |
| | 1. Cairo, Egyptian Museum TN 17.5.25.7—column |
| | ıv. Stelae |
| | 1. Cairo, Egyptian Museum TN 18.12.19.1 |
| Comments | TN 17.5.25.7: acquired from an inhabitant of Abusir: found in his house. |
| | TN 18.12.19.1: acquired from an inhabitant of Abusir, who had it in his possession (in his house). Measurements of the stela: |
| | 180×120 cm (hxw). |
| | A certain <i>sš pr.wy-ḥd Ḥw-tw-tw</i> is named in P. Petersburg 116 B <i>verso</i>, line 39 (<i>temp</i>. Amenhotep 11), see <i>Urk</i>. IV, 1512. |
| | |

Bibliography PM 111/2, 737; PN 1, 152.9; Urk 1V, 1512–1514, no. 484; Daressy (1920), 127–130.

| 319/трс Title(s) | <i>Mry-M3^c.t</i> Doorkeeper in the Temple of Ptah [B] <i>ir.y-'3 n.y pr Pth</i> |
|---------------------|--|
| Date | [b] <i>u.y-3 u.y pr Fu</i> 18th Dynasty, <i>temp</i> . Amenhotep 111. |
| Items | IV. Stelae |
| items | |
| Comments | 1. Cairo, Egyptian Museum JE $27947 = TN 4.3.25.1$ The JE-number indicates that the stela entered the museum in 1887. |
| Bibliography | PN I, 160.19; Metawi (2015); Gessler-Löhr (2007a), 70, no. 2, |
| | nn. 29–36, pl. 4. |
| | |
| 320/ТРС | <i>Mry-R^c</i> Overseer of the Seal |
| Title(s) | [B] $im.y-r \ pr \ n.y \ hm=f \ \bullet \ im.y-r \ htm$ |
| Date | 18th Dynasty, <i>temp</i> . Amenhotep 111. |
| Items | 111. Architectural elements |
| | 1. Present location unknown—jamb fragment (C.M. Firth, 1920s) |
| Bibliography | PM III/2, 572; PN I, 160.23; Gunn, Notebook 7, no. 49 (text only); |
| | Málek (1989b), 6 (tomb A4; block D5). |
| | |
| 321/ТРС | <i>Mry</i> [- <i>Hr</i> . <i>w</i>] Overseer of the Double Granary of Memphis |
| Title(s) | [B] im.y-r; šnw.t(y) n.y Mn-nfr |
| | [C] sš nsw |
| Date | Late 18th / early 19th Dynasty. |
| Items | I. Reliefs |
| Comments | Saqqara Magazine 4/Serapeum Lesser Vaults (EAO, 1986) Saqqara Magazine 4/Serapeum Lesser Vaults (EAO, 1986) The find spot, reused in the Serapeum, suggests that the tomb stood in the vicinity, perhaps in the way of he later Serapeum |
| היווים ו | |
| Bibliography | <i>PN</i> I, 161.6; Ibrahim Aly (2000), 232–234, pls 31d, 32a. |
| 322/TPC Title(s) | Mss.y ? |
| Date | • |
| Items | New Kingdom. 1. Reliefs |
| 1101115 | |
| Bibliography | 1. Present location unknown (C.M. Firth, 1920s) PM III/2, 572; <i>PN</i> I, 165.6; Gunn, <i>Notebook</i> 7, No. 51 (sketch with text); Málek (1989b), 6 (relief D6). |

| 323/TPC Title(s) Date Items Bibliography | <i>N3-ḥr-ḥw</i> [<i>N3-ḥrḥ</i> (?)] Scribe of Commands of the Army [C] sš sḥn.w n p3 mš^c 19th /20th Dynasty. IV. Stelae 1. Present location unknown (C.M. Firth, 1920s) PM III/2, 572; PN I, 170.3; Gunn, MSS, 19.1 [1] (photo), Notebook, 7, no. 52; Málek (1989b), 6 (stela C5) |
|--|--|
| 324/TPC Title(s) | <i>Nfr-ḥr</i> Overseer of Craftsmen [of the King] [A] /// [nb] tȝ.wy [D] im.y-r ḥmw.w ♦ im.y-r ḥmw.w n.w nb tȝ.wy |
| Date | Ramesside. |
| Items | ı. Reliefs |
| Bibliography | Saqqara Magazine (?)—"jamb fragments" (C.M. Firth, 1920S) Hannover, Museum August-Kestner 1935.200.184 PM 111/2, 559; PN I, 198.6; Drenkhahn (1989), 134–135, no. 46; Gunn, Notebook 8, nos 57, 65; Martin (1987a), 41, no. 108, pls 38, 55. |
| 325/TPC | <i>Nfr-ḥtp</i> Mayor of Memphis |
| Title(s) | $[B] h_3.ty^{-c} \bullet h_3.ty^{-c} n.y Mn-nfr$ |
| Date | 19th Dynasty, early (<i>temp</i> . Seti 1). |
| Items | 1. Reliefs |
| | Cairo, Egyptian Museum TN 8.11.26.4 Geneva, Fondation Gandur pour l'art FGA-ARCH-EG-271 (fragment) V. Stelae Current location unknown (C.M. Firth, 1920s) |
| Bibliography | PM III/2, 572, 755; <i>PN</i> I, 198.14; <i>KRI</i> VII, 18 [9–16]; Gunn, <i>Notebook</i> 6, no. 14 (text only); Pasquali (2013), 312 n. 6, fig. 8; Bianchi (2011), 66–67, no. 9; <i>Minerva</i> 17/2 (2006), 43, fig. 17 (Sotheby's, New York, 5/12/2005, lot. 15); Gessler-Löhr (1991), 172–174, no. 8, fig. 8; Arnst (1989), 205–207, pl. 2, fig. 2; Málek (1989b), 6 (stela C6). |
| 326/трс Title(s) | Nfr-sḥr.w Wab Priest, Craftsman of Ptah [D] ḥmw n.y Ptḥ [nb Mȝʿ.t] [E] wʿb |
| Date | Ramesside. |

| Items | IV. Stelae |
|---------------------|--|
| | 1. Saqqara Magazine (?) |
| Comments | Found near the mastaba of Mereruka (Z. Saad, 1942–1943). |
| Bibliography | РМ III/2, 557; <i>PN</i> I, 200.3; Bakry (1958), 67–71, pl. 1. |
| | |
| 327/TPC | <i>Nht-Imn</i> Head of Servants of the Royal Butler Hori |
| Title(s) | [B] hr.y sdm.ww n.w wb; nsw Hri ♦ sdm-tš n.y wb; nsw Hri |
| Date | 19th Dynasty. |
| Items | ı. Reliefs |
| | 1. Neuchâtel, Musée d'ethnographie Eg. 428 (C.M. Firth, 1920s) |
| Bibliography | РМ III/2, 571; PN I, 209.22; Gunn MSS 19.3 [1, 3] (photos), Note- |
| | book 6, no. 13; Málek (1989b), 6 (tomb A1); Gabus (1967), 55 |
| | [top]. |
| | |
| 328/трс | <i>Nht-Dhw.ty</i> Overseer of the Double Granary of Upper and |
| | Lower Egypt |
| Title(s) | [B] $im.y-r \ pr \ \bullet \ im.y-r \ pr \ wr \ n.y \ nb \ t_3.wy \ (Helck: nsw.t) \ \bullet \ im.y-r$ |
| | šnw.ty Šm ^c .w T3-M <u>h</u> .w |
| | [C] sš nsw |
| Date | Ramesside. |
| Items | I. Reliefs |
| | 1. "Seen in a Magazine at Saqqara" (see Рм) |
| | 111. Architectural elements |
| | 1. Saqqara Magazine <i>—djed</i> pillar |
| Comments | More relief-decorated fragments were found during excava- |
| | tions of the SCA in the 1990s, see: Youssef (2017). |
| Bibliography | РМ 111/2, 763; PN I, 211.22; Berlandini (1988), 31, fig. 1; Helck |
| | (1958), 504, no. 20. |
| | Press Infontermon |
| 329/TPC Title(c) | Rm.y Infantryman [F] w'w |
| Title(s) | [F] w'w Ramesside. |
| Date | IV. Stelae |
| Items | |
| Bibliography | Present location unknown (C.M. Firth, 1920s) PM III/2, 572; PN I, 222.12; Gunn, Notebook 6, no. 18 (text only); |
| bibliography | Málek (1989b), 6 (Stela C9). |
| | marck (19090), 0 (Stera 09). |
| 330/трс | <i>Rh-inhrt</i> Overseer of the Treasury |
| Title(s) | [A] hs.y '; n.y ntr nfr |
| (0) | [] |

| | [B] <i>im.y-r pr-hd</i> |
|--|---|
| | [C] sš nsw |
| Date | Ramesside, 19th Dynasty, probably <i>temp</i> . Merenptah. |
| Items | I. Reliefs |
| | 1. Present location unknown |
| | II. Statues |
| | 1. Formerly stored in the mastaba of Ankhmahor— kneeling naophorous statue fragment with Osiris |
| Comments | Van Dijk (1983), 51, argues that, since the name is not common, this man might be the same as the scribe Rekhanhor who was the recipient of three model letters in the Memphite P. Bologna 1094, dated to year 8 of Merenptah. See Gardiner (1937), 3, 10–11. |
| | Relief, location unknown: according to Van Dijk (1983), 51 n. 8, J. Málek had seen in the archive of the Saqqara Antiquities Office a photograph of a stela inscribed for a man with the same name. The provenance of that stela is said to be the general area north-east of the Step Pyramid of Djoser. |
| Bibliography | Van Dijk (1983), 49–60. |
| | |
| 331/трс | <i>H</i> 3. <i>t-i</i> 3y God's Father |
| 331/TPC Title(s) | H3.t-l3y God's Father [E] lt-n <u>t</u> r |
| 331/ТРС Title(s) Date | • |
| Title(s) | [E] <i>it-ntr</i> |
| Title(s) Date | [E] <i>it-nṯr</i> Late 18th Dynasty, Amarna/immediate post-Amarna period. |
| Title(s) Date | [E] <i>it-ntr</i> Late 18th Dynasty, Amarna/immediate post-Amarna period. I. Reliefs |
| Title(s) Date | [E] <i>it-ntr</i> Late 18th Dynasty, Amarna/immediate post-Amarna period. I. Reliefs Paris, Musée du Louvre AF 9923 |
| Title(s) Date Items | [E] <i>it-ntr</i> Late 18th Dynasty, Amarna/immediate post-Amarna period. I. Reliefs 1. Paris, Musée du Louvre AF 9923 2. New York, Metropolitan Museum of Art 55.144.5 |
| Title(s) Date Items Bibliography | [E] <i>it-ntr</i> Late 18th Dynasty, Amarna/immediate post-Amarna period. I. Reliefs 1. Paris, Musée du Louvre AF 9923 2. New York, Metropolitan Museum of Art 55.144.5 <i>PN</i> I, 233.2; Gessler-Löhr (2012), 147–191; Martin (1987a), 11, cat. 11, pl. 4. |
| Title(s) Date Items Bibliography 332/TPC | [E] <i>it-ntr</i> Late 18th Dynasty, Amarna/immediate post-Amarna period. I. Reliefs 1. Paris, Musée du Louvre AF 9923 2. New York, Metropolitan Museum of Art 55.144.5 <i>PN</i> I, 233.2; Gessler-Löhr (2012), 147–191; Martin (1987a), 11, cat. 11, pl. 4. <i>Hy</i> Chief of Builders |
| Title(s) Date Items Bibliography 332/TPC Title(s) | [E] <i>it-ntr</i> Late 18th Dynasty, Amarna/immediate post-Amarna period. I. Reliefs 1. Paris, Musée du Louvre AF 9923 2. New York, Metropolitan Museum of Art 55.144.5 <i>PN</i> I, 233.2; Gessler-Löhr (2012), 147–191; Martin (1987a), 11, cat. 11, pl. 4. <i>Hy</i> Chief of Builders [D] <i>hr.y kd.w</i> |
| Title(s) Date Items Bibliography 332/TPC Title(s) Date | [E] <i>it-ntr</i> Late 18th Dynasty, Amarna/immediate post-Amarna period. I. Reliefs 1. Paris, Musée du Louvre AF 9923 2. New York, Metropolitan Museum of Art 55.144.5 <i>PN</i> I, 233.2; Gessler-Löhr (2012), 147–191; Martin (1987a), 11, cat. 11, pl. 4. <i>Hy</i> Chief of Builders [D] <i>hr.y kd.w</i> Ramesside. |
| Title(s) Date Items Bibliography 332/TPC Title(s) | [E] <i>ùt-ntr</i> Late 18th Dynasty, Amarna/immediate post-Amarna period. I. Reliefs 1. Paris, Musée du Louvre AF 9923 2. New York, Metropolitan Museum of Art 55.144.5 <i>PN</i> 1, 233.2; Gessler-Löhr (2012), 147–191; Martin (1987a), 11, cat. 11, pl. 4. <i>Hy</i> Chief of Builders [D] <i>hr.y kd.w</i> Ramesside. IV. Stelae |
| Title(s) Date Items Bibliography 332/TPC Title(s) Date Items | [E] <i>it-ntr</i> Late 18th Dynasty, Amarna/immediate post-Amarna period. I. Reliefs 1. Paris, Musée du Louvre AF 9923 2. New York, Metropolitan Museum of Art 55.144.5 <i>PN</i> I, 233.2; Gessler-Löhr (2012), 147–191; Martin (1987a), 11, cat. 11, pl. 4. <i>Hy</i> Chief of Builders [D] <i>hr.y kd.w</i> Ramesside. IV. Stelae 1. Cairo, Egyptian Museum JE 36853 |
| Title(s) Date Items Bibliography 332/TPC Title(s) Date Items Comments | [E] <i>it-ntr</i> Late 18th Dynasty, Amarna/immediate post-Amarna period. I. Reliefs 1. Paris, Musée du Louvre AF 9923 2. New York, Metropolitan Museum of Art 55.144.5 <i>PN</i> I, 233.2; Gessler-Löhr (2012), 147–191; Martin (1987a), 11, cat. 11, pl. 4. <i>Hy</i> Chief of Builders [D] <i>hr.y kd.w</i> Ramesside. IV. Stelae 1. Cairo, Egyptian Museum JE 36853 Found in the temple area of the pyramid of Teti. |
| Title(s) Date Items Bibliography 332/TPC Title(s) Date Items | [E] <i>it-ntr</i> Late 18th Dynasty, Amarna/immediate post-Amarna period. I. Reliefs 1. Paris, Musée du Louvre AF 9923 2. New York, Metropolitan Museum of Art 55.144.5 <i>PN</i> I, 233.2; Gessler-Löhr (2012), 147–191; Martin (1987a), 11, cat. 11, pl. 4. <i>Hy</i> Chief of Builders [D] <i>hr.y kd.w</i> Ramesside. IV. Stelae 1. Cairo, Egyptian Museum JE 36853 |
| Title(s) Date Items Bibliography 332/TPC Title(s) Date Items Comments Bibliography | [E] <i>it-ntr</i> Late 18th Dynasty, Amarna/immediate post-Amarna period. I. Reliefs Paris, Musée du Louvre AF 9923 New York, Metropolitan Museum of Art 55.144.5 <i>PN</i> I, 233.2; Gessler-Löhr (2012), 147–191; Martin (1987a), 11, cat. 11, pl. 4. <i>Hy</i> Chief of Builders [D] <i>hr.y kd.w</i> Ramesside. IV. Stelae Cairo, Egyptian Museum JE 36853 Found in the temple area of the pyramid of Teti. PM III/2, 559; <i>PN</i> I, 233.18; Radwan (1987), 225–226, pl. 4. |
| Title(s) Date Items Bibliography 332/TPC Title(s) Date Items Comments | [E] it -n tr Late 18th Dynasty, Amarna/immediate post-Amarna period.I. Reliefs1.Paris, Musée du Louvre AF 99232.New York, Metropolitan Museum of Art 55.144.5PN I, 233.2; Gessler-Löhr (2012), 147–191; Martin (1987a), 11, cat.11, pl. 4.HyChief of Builders[D] $hr.y \ kd.w$ Ramesside.IV. Stelae1.Cairo, Egyptian Museum JE 36853Found in the temple area of the pyramid of Teti.PM 111/2, 559; PN I, 233.18; Radwan (1987), 225–226, pl. 4.HrScribe of the King |
| Title(s) Date Items Bibliography 332/TPC Title(s) Date Items Comments Bibliography 333/TPC | [E] it -n tr Late 18th Dynasty, Amarna/immediate post-Amarna period.I. Reliefs1. Paris, Musée du Louvre AF 99232. New York, Metropolitan Museum of Art 55.144.5PN I, 233.2; Gessler-Löhr (2012), 147–191; Martin (1987a), 11, cat.11, pl. 4.Hy Chief of Builders[D] $hr.y kd.w$ Ramesside.Iv. Stelae1. Cairo, Egyptian Museum JE 36853Found in the temple area of the pyramid of Teti.PM III/2, 559; PN I, 233.18; Radwan (1987), 225–226, pl. 4.Hr Scribe of the King |

| Items | VII. Varia |
|--------------|--|
| | Cairo, Egyptian Museum CG 68001—wooden drawing board |
| Comments | Found in the temple area of the pyramid of Teti. |
| Bibliography | РМ 111/2, 559; Quibell (1909), 21, 114–115, pls 58.1, 59; Needler |
| | (1953), 74, no. 16. |
| | |
| 334/трс | H ^c (<i>i</i>)- <i>m</i> - <i>w</i> 3s. <i>t</i> Chief of Woodworkers/Carpenters of the |
| | King |
| Title(s) | [D] hr.y mdh.w nsw |
| Date | Late 18th Dynasty, <i>temp</i> . Tutankhamun. |
| Items | I. Reliefs |
| | 1. Cairo, Egyptian Museum TN 1.7.24.3 |
| | 2. Cairo, Egyptian Museum TN 12.6.24.20 |
| | 3. Cairo, Egyptian Museum TN 10.6.24.12 |
| | 4. Cairo, Egyptian Museum TN 1.7.24.6 |
| | 5. Cairo, Egyptian Museum TN 3.7.24.1 |
| | 6. Cairo, Egyptian Museum TN 27.6.24.9 |
| | 111. Architectural elements |
| | 1. Cairo, Egyptian Museum TN 27.6.24.11 |
| Comments | Zivie-Coche (1976) assigns the Khaemwaset material to a lost |
| | New Kingdom cemetery at Giza. |
| Bibliography | PM 111, 304; PN 1, 263.19; Staring (2021a), 38; Zivie-Coche (1976); |
| | Maspero (1883), 427–429 [6050, 6053–6054, 6056]. |
| | |
| 335/трс | Ӊnswiз/Ӊу ? |
| Title(s) | ? |
| Date | 18th Dynasty, <i>temp</i> . Amenhotep 111. |
| Items | ıv. Stelae |
| | 1. Present location unknown (C.M. Firth, 1920s) |
| Bibliography | РМ III/2, 572; <i>PN</i> I, 265.7; Gunn, <i>Notebook</i> 7, no. 39 (text only); |
| | Gessler-Löhr (2007a), 70 with n. 28, pl. 3; Málek (1989b), 7 (stela |
| | C4). |
| | |
| 336/трс | <i>S3y-m-pt(l)=f</i> Scribe of Forms |
| Title(s) | $[\mathbf{D}] s \check{s} k d w. t$ |
| Items | ıv. Stelae |
| | 1. Cairo, Egyptian Museum JE 39140 |
| Comments | Found in the temple area of the pyramid of Teti. |
| Bibliography | рм III/2, 559; <i>pn</i> I, 299.9; Quibell (1908), 80 [5], pl. 36. |
| | |

| 337/трс | <i>Sth-hr-wnm=f</i> Chief Steward of the King; Royal Butler |
|--------------|---|
| Title(s) | [B] im.y-r pr wr n.y nb tȝ.wy ♦ wbȝ nsw |
| | [C] sš nsw |
| Date | 19th Dynasty, <i>temp</i> . Ramesses 11. |
| Items | 111. Architectural elements |
| | 1. Saqqara Magazine (?)—column fragment |
| Comments | Found in the temple area of the pyramid of Teti. |
| Bibliography | РМ III/2, 559; <i>PN</i> I, 322.5; К <i>RI</i> III, 181; Giddy (1992), 4–5; Quibell |
| | (1908), 81, pl. 37.4–5. |
| 338/трс | <i>Sth.y</i> Scribe of Recruits |
| Title(s) | [C] sš nfr:w ♦ sš nsw |
| Date | Early 19th Dynasty. |
| Items | ı. Reliefs |
| | 1. Saqqara Magazine 4/Serapeum Lesser Vaults no. ? (frag- ment) |
| Comments | Found reused in the Serapeum (EAO excavations, 1986). |
| Bibliography | <i>PN</i> 1, 322.8; Ibrahim Aly (2000), 231, pl. 31c. |
| 339/трс | Ķn-nķt ? |
| Title(s) | ? |
| Date | Ramesside. |
| Items | IV. Stelae |
| | 1. Cairo, Egyptian Museum JE 36856 |
| Comments | Found in the temple area of the pyramid of Teti. |
| Bibliography | рм III/2, 559 . |
| 340/трс | <i>Ttw</i> Sailor (?) |
| Title(s) | $[\mathbf{B}] nfw \ (?)$ |
| Date | Early to mid-18th Dynasty, <i>temp</i> . Amenhotep 11–Thutmosis IV. |
| Items | ıv. Stelae |
| | 1. Cairo, Egyptian Museum JE 33238 = SR 14082 = Loret NI 180 |
| Comments | Probably found near the pyramid of Iput. |
| | – Alternatively, the element <i>nfw</i> could be understood as part |
| | of the deceased's name. |
| Bibliography | PN I, 385.27; Abdalaal (2008), 47–50, pl. 3, fig. 2; Gessler-Löhr |
| | |

| 341/трс Title(s) | <u>T</u> t Physician [B] swnw |
|---------------------|--|
| | [C] sš |
| Date | Late 18th Dynasty, <i>temp</i> . Ay–Horemheb. |
| Items | I. Reliefs |
| | 1. Paris, Musée du Louvre B 50 = N 152 = N5414 = E 3028 = IM 3696 |
| | IV. Stelae |
| | 1. Saqqara Magazine 4/Serapeum Lesser Vaults No. ? |
| Comments | Found reused in the Serapeum (A. Mariette 1850s; EAO, dir. Ibrahim Aly, 1986). |
| | The relief block includes a depiction of the deified King Menkauhor. |
| Bibliography | РМ III/2, 820; <i>PN</i> I, 395.22; Ibrahim Aly (2000), 229–230, pl. 30g; |
| | Berlandini (1978), 25, fig. 2; (1976), 315–316. |
| | |
| 342/трс | <i>Hr-nfr/nht</i> Deputy of Perunefer |
| Title(s) | [B] idnw n.y Prw-nfr |
| Date | Late 18th Dynasty, temp. Akhenaten, after year 9. |
| Items | ıv. Stelae |
| | Saqqara Magazine—rectangular stela surmounted by a pyra- mid |
| Comments | Found by the SCA expedition led by Z. Hawass, 1994, near the |
| | tomb chapel of the Chief of Craftsmen of Ptah, Hatiay (228/ |
| | TPC). |
| Bibliography | Youssef (2020); (2017), 116–123, pl. 70. |
| | |
| 343/трс | <i>Hy</i> Head of Makers of Chariots of the King |
| Title(s) | [E] hr.y hmw.w wrr.yt ♦ hr.y hmw.w wrr.yt n.y nb t3.wy |
| Date | 18th Dynasty, <i>temp</i> . Tutankhamun. |
| Items | I. Reliefs |
| | 1. Saqqara Magazine—4 relief blocks (fragments) |
| | 111. Architectural elements |
| | 1. Saqqara Magazine—lintel |
| | IV. Stelae |
| | 1. Saqqara Magazine—round-topped stela |
| Bibliography | PN 1, 233.18; Youssef (2017), 227–234, pls 122–126. |

| 344/TPC Title(s) Date Items Bibliography | <i>P3-mr-ih.w</i> Scribe of the Storeroom [C] sš Late 18th Dynasty, <i>temp</i>. Amenhotep III. V. Burial equipment 1. London, British Museum EA 8703—limestone shabti 2. London, British Museum EA 35029—limestone anthropoid model coffin VII. Varia 1. London, British Museum EA 5513—scribal palette Bierbrier (2000), 7–8. |
|--|---|
| 345/TPC Title(s) Date Items Comments Bibliography | B;k.t Lady of the House [B] nb.t pr Late 18th Dynasty, temp. Amenhotep III. IV. Stelae 1. Saqqara Magazine 1, excavation no. 165/2007—round-topped stela, fragment of upper part Found during the excavation of a 1st Dynasty mastaba. Youssef (2021), 229–230, no. 1, fig. 1; (2017), 61–63, pl. 52a; (1996), 105–108, figs 1–5. |
| 346/TPC Title(s) Date Items Comments Bibliography | S;-p;-ir ? Mid–late 18th Dynasty, <i>temp</i>. Thutmosis IV–Amenhotep III. IV. Stelae 1. Saqqara Magazine 1, serial no. 18, excavation no. 10, 16/ 2002—crudely formed round-topped stela, fragment of upper part Found east/southeast of the pyramid of Khuit. PN 1, 281.24; Youssef (2021), 230–231, no. 2, fig. 2; (2017), 64–65, pl. 52b. |
| 347/TPC Title(s) Date Items Bibliography | <i>Imn-htp(.w)</i> Chief of the <i>iw'y.t</i>-troops(?) [B] <i>hr.y iw'y.t</i> (?) Mid–late 18th Dynasty, <i>temp</i>. Thutmosis IV–Amenhotep III. IV. Stelae 1. Saqqara Magazine 1, serial no. 3, excavation no. 5/2005—round-topped stela, two fragments of upper part <i>PN</i> 1, 281.24; Youssef (2021), 231–232, no. 3, fig. 3; (2017), 66–67, pl. 54. |

| 348/TPC Title(s) Date Items Comments Bibliography | <i>Inr</i> Chief of Goldsmiths [B] <i>hr.y nby.w</i> Late 18th Dynasty, <i>temp</i>. Akhenaten, late–Tutankhamun. III. Architectural elements 1. Cairo, National Museum of Egyptian Civilization, excavation no. 19396—limestone pyramidion Alternatively, this might be a pyramid-shaped stela. <i>PN</i> I, 281.24; Youssef (2017), 113–116, pls 68–69. |
|--|--|
| 349/TPC Title(s) Date Items | H^c(<i>i</i>)-Pth Chief of Guardians of the Chariots [B] hr.y s3w.ty wrr.yt ♦ hr.y s3w.ty wrr.yt n.y nb t3.wy Late 18th Dynasty, temp. Tutankhamun. IV. Stelae |
| Comments Bibliography | Saqqara Magazine—naos-shaped stela This object is one of numerous items dated to the New King- dom, found in the MSA excavations led by Z. Hawass, 2020– 2021, a continuation eastwards of the 1990S SCA excavations. Unpublished; see press report: https://www.archaeology.wiki/ |
| | blog/2021/01/18/egyptian-archaeologists-brought-to-light last accessed on 27.09.2021. |
| 350/трс | S Chief Sculptor of the King |
| Title(s) | [A] hs.y n.y nb ms'.t |
| | $[\mathbf{D}] hr.y \underline{t}.y - \underline{m} \underline{d}.t n.y nb \underline{t}.wy \bullet hr.y \underline{h} \underline{m} w.w \underline{m} \underline{h} w.t nbw n.y Pt\underline{h}$ |
| Date | Late 18th Dynasty, <i>temp</i> . Tutankhamun. |
| Items | III. Architectural elements Cairo, Egyptian Museum JE 18927 = TN 19.5.25.1–19.5.25.2 —three fragments of door jambs IV. Stelae Cairo, Egyptian Museum JE 21772 = TN 11.11.24.5 = IM 18926 |
| Comments | These tomb elements were thought to derive from Abydos. However, the <i>Inventaire Mariette</i> lists these items (nos 18326 and 18927) among those excavated at Saqqara in 1862. Sa is designated as the son of the chief sculptor Ya; the latter is also the father of the chief sculptor Userhay Hatiay, perhaps to be identified as <i>Wsr-h3.t</i> of tomb [493]. Sa 'shares' the stela with a man named <i>Smn-t3.wy</i>, who bears the titles <i>hs.y n.y nb t3.wy, mt.y nb=f, ///^c mr=f</i>. It is unclear what the relationship between the two might have been. |

Bibliography PM V, 76; PN I, 278.21; Pasquali (2017), 571–572; Gaballa (1979a), 75–80, pl. 16 [left]; Maspero (1912), 178, 740; De Rougé (1863– 1864), nos 152–153.

| 351/трс | K3-msi(.w) š3bw-sailor |
|--------------|--|
| Title(s) | [F] <i>š3b.w</i> |
| Date | Ramesside. |
| Items | ıv. Stelae |
| | 1. Paris, Musée du Louvre C 208 = N 304 = IM 3750 |
| Comments | Found near the Serapeum, in the sand north of the alley of |
| | sphinxes |
| Bibliography | РМ III/2, 746; <i>PN</i> I, 338.5; Pierret (1878), 64. |

Cliff of Ankhtawy (Bubasteion)

| 352/Bub Tomb Title(s) Date | <i>'pr-i3r/l var. 'pri3</i> Vizier Bub. I.1, MAFB, 1993; W.M.F. Petrie, 1880s [A] <i>ir.y-p^c.t. h3.ty-^c ◆ smr w^c.ty ◆ sd3.wty-bi.ty</i> [B] <i>im.y-r niw.t t3.ty ◆ wpw.ty nsw ◆ hrp ip.t-sw n.yt nb t3.wy ◆ hrd n.y k3p</i> [E] <i>it-ntr ◆ b3k tp.y n.y Itn</i> [F] <i>im.y-r ssm.t n.yt nsw.t</i> 18th Dynasty, <i>temp.</i> Amenhotep III–Amenhotep IV/Akhena- |
|---|--|
| | ten. |
| Items | v. Burial equipment |
| Comments | Saqqara, Imhotep Museum (various objects, unpublished) His son, <i>Hwy</i>, shared in his father's tomb. He held the following |
| Bibliography | titles: [A] <i>ir.y-p^c.t. h.z.ty-^c; mr.y nb tz.wy; sdzw.ty-bi.ty; smr w^c.ty; szb ///</i> [C] <i>sš nfr.w n.y nb tz.wy</i> [D] <i>im.y-r kz.t nb n.y psd.t (?)</i> [E] <i>szb n.y s.t wr</i> [F] <i>im.y-r mš^c wr n.y hm=f; hr.y-pd.t n.y ntr nfr; im.y-r ssm.wt n.y nb tz.wy; im.y-r; ssm.wt n.y ntr nfr.</i> PM 111/2, 562; <i>PN</i> I, 60.14; Giles (2001), 22; Petrie, in Sayce MSS 14b,c [top]; Zivie (2014b), with a list of references to earlier publications. |
| 353/Bub | <i>P3-n-Rnn-wtt</i> Royal Butler |
| Tomb | Bub. 1.21, мағв, 1996. |
| Title(s) | $[B] wb_3 nsw w'b' .wy \bullet wb_3 nsw tp.y$ |
| Date Bibliography | Late 19th Dynasty, <i>temp</i> . Merenptah. Zivie (2007), 62; (2000), 179; (1997), 379. |
| 354/Bub Tomb Title(s) Date Comments Bibliography | Pth-ms(.w) Scribe of the Cadaster Bub. II.x, MAFB, 1996. [C] sš tm3.t [C] sš tm3.t Late 18th Dynasty, temp. Amenhotep III Son of P3-n-Imn, who held the same title. PN I, 140.9; Zivie (2012), 436; (2010), 185–189, pls 46–48; (2007), 141; (2000), 184. |

| 355/Bub | M ^r i3 Royal Nurse |
|--------------|--|
| Tomb | Bub. 1.20, MAFB, 1996. |
| Title(s) | [A] $mrr nb=f \blacklozenge mrw.ty nb=f r^{c} nb \blacklozenge mrw.ty n.y ity \blacklozenge mrw.ty nb$ |
| | t3.wy hr bi.t=s ♦ mrw.ty nb t3.wy hr kd=s ♦ rdi.t snk n ntr nfr ♦ |
| | hs.yt '3.t nt nb imn.tyt Wnn-nfr ♦ hs.yt '3.t nt nb t3.wy ♦ hs.yt |
| | '3.t n.t nb t3-dsr im.y-wt hn.ty sh-ntr ♦ hs.yt '3.t n.t ntr nfr ♦ |
| | $hs.yt n.t ntr[nfr] \neq sd.t nb ts.wy \neq sd.t ntr \neq sd.t h^c ntr \neq sd.t$ |
| | hk3 |
| | [B] wr.t $hnr.t \blacklozenge mn^c.t nsw.t$ |
| Date | Late 18th Dynasty, <i>temp</i> . Tutankhamun. |
| Bibliography | <i>PN</i> I, 146.1; Zivie (2009). |
| 356/Bub | <i>Mry-R^c / Sn-nfr</i> Great Steward of the King |
| Tomb | Bub. II.4, MAFB, 1982. |
| Title(s) | [A] $ir.y-p^c.t$ $h_2.ty-c \bullet r$ $ch \bullet smr w^c.ty \bullet s\underline{d}_3.wty-bi.ty$ |
| () | [B] $im.y-r pr \bullet im.y-r pr wr n.y nsw \bullet im.y-r pr n.y hm=f ti sw m$ |
| | Inpw ♦ im.y-r pr.wy-nwb ♦ im.y-r pr.hd ♦ im.y-r pr.wy-hd ♦ |
| | $im.y-r mn^c.t \blacklozenge im.y-r mn^c.t n.yt ntr nfr \blacklozenge im.y-r pr n.y nsw ti$ |
| | sw m'Inpw |
| | [C] sš nsw n.y nb t3.wy ♦ sš nsw hr.y-tp |
| | $[\mathbf{D}] im.y-r \ k_3.t \ mnh \ n.y \ pr$ |
| | [E] sšm.w-hb n.y Imn ♦ im.y-r hm.w-ntr n.y Imn-R ^c n.y Hnt-ntr |
| | ♦ lm.y-r hm.w-ntr n.y Shm.t |
| Date | Late 18th Dynasty, <i>temp</i> . Amenhotep 111. |
| Items | IV. Stelae |
| | 1. Saqqara Magazine, excavation no. MAFB 1991/20 (frag- |
| | ment joining Vienna Äs 5814) |
| | 2. Vienna, Kunsthistorisches Museum ÄS 5814 (fragment) |
| | 3. Vienna, Kunsthistorisches Museum ÄS 5815 (fragment) |
| | VIII. Extra-sepulchral |
| | 1. Berlin, Ägyptisches Museum 21595—granodiorite statue, |
| | temple context? |
| | 2. Riga, National Museum of Art Sk-95—stelophorous stat- |
| | ue, Theban provenance? |
| Bibliography | РМ III/2, 706; <i>PN</i> I, 160.23; Zivie (2014а); Kozloff et al. (1992), |
| | 292–294, cat. 58–59. |
| 357/Bub | <i>Mry-Shm.t</i> Overseer of the Double Granary of the King |
| Tomb | Bub. 1.5, МАҒВ, 1993. |
| | |

| Title(s) | [A] w ^e ikr stp bi.t ♦ hr.y-ib n.y nsw |
|--------------|--|
| | [B] <i>im.y-r</i> šnw.ty n.y nb t3.wy ♦ h3.ty- ^c wr n.y nsw |
| | $[C] sš lkr \bullet sš nsw m3^{c} mr.y=f$ |
| Date | Late 18th / early 19th Dynasty. |
| Items | IV. Stelae |
| | Copenhagen, Ny Carlsberg Glyptothek ÆIN 897 (fragment) |
| Comments | Merysakhmet probably held more titles; however, the tomb has |
| | not yet been fully published. |
| Bibliography | <i>PN</i> I, 161.10; Zivie (2007), 54–55, fig. on p. 55; Jørgensen (1998), |
| | 173–192, fig. 5; Koefoed-Petersen (1948), no. 37. |
| 358/Bub | <i>Nḥsy</i> Chancellor |
| Tomb | Bub. 1.6, мағв, 1993. |
| Title(s) | [A] iwn knm(w).t ♦ ir.y-p ^c .t h ₃ .ty- ^c ♦ mh-ib /// ♦ mh- ^c nh.wy Hrw m M ₃ ^c .t ♦ mdw n.y nsw m w ^c .w ♦ mdw rhy.t ♦ hk ₃ b ₃ .t ♦ smiw b ₃ k.(w)t t ₃ .wy hrp.(w)t Šm ^c Mh.w ♦ smr w ^c .ty ♦ sd ₃ .wty-bi.ty |
| - | [B] $im.y-r$ $htm.w \blacklozenge h3, ty-c$ hrp ns.ty \le $hk3$ b3t |
| Date | 18th Dynasty, <i>temp</i> . Hatshepsut/Thutmosis III (?), or later 18th |
| | Dynasty, <i>temp</i> . Amenhotep III (?) |
| Bibliography | <i>PN</i> I, 209.4; Zivie (2000), 173–192; (1984B), 245–252. |
| 359/Bub | <i>Ntr.wy-ms / P3-rh-nw(3)</i> Chief Steward of Memphis |
| Tomb | Bub. 1.16, МАҒВ, 1996. |
| Title(s) | [A] ir.y-p ^c .t h ₃ .ty- ^c ♦ ir.ty n.y nsw m pr Pth ♦ w ^c mnh /// ♦ hs.y ^c ₃ n.y n <u>t</u> r nfr ♦ <u>t</u> ₃ y-hw hr wnm.y n.y nsw |
| | [B] $im.y-r pr wr \blacklozenge im.y-r pr wr n.y Mn-nfr \blacklozenge im.y-r pr-hd \blacklozenge im.y-$ |
| | r pr-hd n.y nb t3.wy ♦ im.y-r pr.wy-hd ♦ wpw.ty nsw ♦ wpw.ty nsw r h3s.t nb.t |
| | [C] sš nsw ♦ sš nsw m3 ^c mr.y=f |
| | [D] $im.y-r k_3.t nb(.t) \blacklozenge im.y-r k_3.t m pr Pth$ |
| | [E] šsm.w-ḥb n.y Ptḥ nb m³ʿ.t |
| Date | 19th Dynasty, temp. Ramesses 11. This man was in office when |
| | the peace treaty with the Hittites was signed in year 21 of Ra- |
| | messes 11 (Karnak piece-treaty). |
| Items | ı. Reliefs |
| | 1. New York, Brooklyn Museum 36.261 (?) |
| | 111. Architectural elements |
| | 1. Berlin, Ägyptisches Museum 1446—column fragment |
| | 2. Present location unknown—pedestal (seen by Lepsius with Massara, Cairo) |

| Comments | v. Burial equipment St. Omer, Musée de St. Omer, no. unknown—canopic jar The tomb was seen by W.M.F. Petrie, and earlier by PX. Coste (1787–1879), on 02.04.1820, if indeed it concerns the same tomb. The column fragment now held in Berlin was found reused in the Step Pyramid enclosure. Lepsius bought the object |
|--------------|--|
| Bibliography | from the antiquities dealer Massara in Cairo; a <i>"Piedestal"</i> was left behind at the latter's shop (L <i>D</i> , <i>Text</i> I, 195). PM III/2, 592; L <i>D</i> , <i>Text</i> I, 195; Zivie (2015); (2007), 110–129; Hof- mann (2004), 105, with fig. 128; Roeder (1924); Borchardt (1897), fig. 80; (1892), 92 n. 3. |
| 360/Bub | $Ri_{ij}[y]$ H ₃ .t-i ₃ y Scribe of the Treasury of the Temple of the |
| Tomb | Aten in Akhetaten (and) in Memphis |
| Title(s) | Bub. 1.27, MAFB 2001–2002. [C] sš pr-ḥ₫ n.y pr 'Itn ♦ sš pr-ḥ₫ n.y pr 'Itn m 3ḥ.t-'Itn m Mn-nfr |
| The (3) | [6] ss pr i i i i i ss pr i i i i ss pr i i i i i i i i i i i i i i i i i i |
| Date | Late 18th Dynasty, <i>temp</i> . Amenhotep IV/Akhenaten (2nd half), |
| | and immediate post-Amarna period. |
| Bibliography | <i>PN</i> I, 220.7; Pasquali (2011), 78 [B.18]; Zivie (2007), 141; (2005), 38–43. |
| 361/Bub | <i>Rš</i> Child of the Nursery |
| Tomb | Вub. I.3, MAFB, 1976. |
| Title(s) | $\begin{bmatrix} \mathbf{A} \end{bmatrix} \begin{bmatrix} 3 & n.y \end{bmatrix} b^{t}h n.y nsw \blacklozenge 3 n.y pr /// nb^{t}Wny \blacklozenge hs.y n.y ntr nfr$ |
| | [B] $im.y-r$ $f_{hnw.ty} \neq hrd n.y k_{3p} \neq t_{3y}$ -sry.t n ₃ n.w hrd.w n.w k_{3p} |
| | [F] '3 n.y h ^c .w n.y sb3 m Mn-nfr ♦ nfw n.y Mr.y-Imn ♦ hr.y h.w ♦ hr.y-pd.t |
| Date | 18th Dynasty, <i>temp</i> . Thutmosis IV/Amenhotep III. |
| Bibliography | , |
| 362/Bub | <i>St<u>h</u> / Stš</i> Royal Butler |
| Tomb | Bub. 1.13; MAFB, 1996 |
| Title(s) | [A] $ir.y.p^{r}.t.h^{2}.ty^{-r} \bullet smr w^{r}.ty \bullet mr /// \bullet /// mr.y.nb=f$ |
| . / | $[B] wb; nsw \blacklozenge wb; nsw w'b `.wy$ |
| Date | 18th Dynasty, <i>temp</i> . Amenhotep 111/Amenhotep 1v. |
| Bibliography | <i>PN</i> I, 321.29; Zivie (2007), 62–63, with photo of stela on p. 63; (2000), 173–192; (1997), 373–382. |

| 363/Bub Tomb Title(s) Date Bibliography | Dhw.ty-ms(.w)Chief of Scribes of Forms in the Place ofTruthBub. I.19; MAFB, 1996.[D]hr.y sš kdw.t ◆ hr.y sš kdw.t m S.t-M3 ^c .t ◆ sš kdw.t18th Dynasty, temp. Amenhotep III/IV.PN I, 408.5; Zivie (2013). |
|---|--|
| 364/Bub | <i>NN</i> ? |
| Tomb | Bub. 11.3, MAFB, 1982. |
| Title(s) | ? |
| Date | 18th Dynasty, <i>temp</i> . Amenhotep 111. |
| Bibliography | Zivie (2014a), 29. |
| 365/Bub Tomb Title(s) Date Bibliography | NN ? SBW 18/I (Tomb no. 1), SCA expedition, 2018. 18th Dynasty. Waziri/Youssef (2019), 89, figs 1, 2, 7. |
| 366/Bub | NN ? |
| Tomb | SBW 18/II (Tomb no. 6), SCA expedition, 2018. |
| Title(s) | ? |
| Date | 18th Dynasty. |
| Bibliography | Waziri/Youssef (2019), 89, figs 1, 2. |
| 367/Bub | NN ? |
| Tomb | SBW 18/VI (Tomb no. 2), SCA expedition, 2018. |
| Title(s) | ? |
| Date | 18th Dynasty. |
| Bibliography | Waziri/Youssef (2019), 89, figs 1, 2. |

| [368] Title(s) | ///y Royal Scribe [C] sš nsw |
|-------------------|--|
| Date | Late 18th /early 19th Dynasty. |
| Items | I. Reliefs |
| Comments | 1. Linköping, Stifts- och Landsbibliothek inv. no. unknown Royal Scribe is the only title preserved on this fragment. This probably was not the highest ranking title the official held. |
| Bibliography | РМ 111/2, 759; Martin (1987a), 19, no. 38, pl. 13. |
| [369] | <i>Th-ms</i> Scribe and Reckoner of Cattle |
| Title(s) | $\begin{bmatrix} \mathbf{A} \end{bmatrix} w^{t} hs. y = f n\underline{t}r m pr = f$ |
| - | [C] sš hsb ih.w ♦ sš hsb ih.w n.w pr im.y-r htm |
| Date | Late 18th Dynasty, <i>temp</i> . Amenhotep 111. |
| Items | IV. Stelae |
| Diblic much | 1. Cairo, Egyptian Museum JE $18181 = CG 34049$ |
| Bibliography | PM 111/2, 736; <i>PN</i> 1, 12.19; Pasquali (2017), 571; Tiradritti (1994), 10–11; Lacau (1909–1916), 84–86, pl. 29; Mariette (1872), 18, pl. 56. |
| [370] | <i>Twy</i> Overseer of Cattle of Amun |
| Title(s) | [B] im.y-r ih.w n.w Imn |
| Date | Early 19th Dynasty. |
| Items | I. Reliefs |
| | 1. Moscow, The Pushkin State Museum of Fine Arts I.1.a.5637 (4124) |
| Bibliography | |
| | |
| [371] | <i>Twti</i> Scribe of Forms of Re |
| Title(s) | [D] sš kdw.t ♦ sš kdw.t n.yt p3 R ^c |
| Date | Ramesside. |
| Items | IV. Stelae |
| | 1. Berlin, Ägyptisches Museum 7269 |
| Bibliography | рм 111/2, 732; Roeder (1924), 194, 196–197. |
| [372] | <i>Tpy</i> Chief Steward in Memphis |
| Title(s) | $\begin{bmatrix} A \end{bmatrix} \underline{t}_{3y} \cdot \underline{h}_{y} \cdot \underline{h}_{y} \text{ is } m ny n ny nsw$ |
| | [B] <i>im.y-r pr</i> ♦ <i>im.y-r pr wr</i> ♦ <i>im.y-r pr wr m Inb.w-ḥ₫</i> ♦ <i>im.y-r pr n.y Mn-nfr</i> |
| | [C] sš nsw |
| | [E] hm-ntr tp.y n.y Pth ♦ hm-ntr tp.y hw.t Pth m p; b ^c h |

| Date | 18th Dynasty, <i>temp</i> . Amenhotep IV/Akhenaten–Horemheb |
|--------------------------|---|
| Items | IV. Stelae |
| | 1. Florence, Museo Egizio 2567 |
| | 2. St. Petersburg, State Hermitage Museum дв-1072 |
| | v. Burial equipment |
| | 1. Leiden, Rijksmuseum van Oudheden AAL 4c, d—canopic jars |
| Comments Bibliography | Stela Florence 2567 depicts Ipy vis-à-vis his father, Amenhotep Huy (141/USC). Ipy is designated as having dedicated the stela, so it probably derives from his father's tomb (in which Ipy may have shared). Yoshimura et al. (2001), 11, tentatively suggest that Ipy might be the same man as Ipay, who had a tomb at Dahshur North. PM III/2, 704; <i>PN</i> I, 23.2; Pasquali (2012), 133–138; Pasquali/Gessler-Löhr (2011), 281–299; Yoshimura/Hasegawa (2000), 5–20; Löhr (1975), 142–144, doc. I.1. |
| [373] | <i>Ipw</i> Royal Butler |
| Title(s) | [B] wb3 nsw w ^c b ^c .wy |
| Date | Late 18th Dynasty, <i>temp</i> . Tutankhamun. |
| Items | IV. Stelae |
| Teenis | 1. Leiden, Rijksmuseum van Oudheden AP 9 |
| Bibliography | PM VIII/4, 803-045-300; <i>PN</i> I, 23.6; Giovetti/Picchi (2015), cat. v.35; Boeser (1913), 4–5, pl. 4. |
| [374] | 'Imn-m-wiz Chief Steward |
| Title(s) | [B] <i>im.y-r pr wr</i> |
| Date | New Kingdom. |
| Items | I. Reliefs / III. Architectural elements (?) |
| | 1. Present location unknown |
| Comments | Block seen in Maspero's house at Saqqara, 1881. |
| Bibliography | PM 111/2, 763; <i>PN</i> 1, 28.1. |
| [375] | Imn-m-ḥb ? |
| Title(s) | [A] w ^c ikr ♦ hs.y n.y /// |
| Date | 18th Dynasty, <i>temp</i> . Amenhotep III (?) |
| Items | IV. Stelae |
| | 1. Florence, Museo Egizio 2592 |
| Comments | The inscription naming the title of office is damaged and there- fore illegible. |

| Bibliography | РМ III/2, 740; <i>PN</i> I, 28.14; Bosticco (1965), 36–38, no. 31, fig. 31. |
|--------------|---|
| [376] | <i>Imn-m-hb</i> Overseer of Craftsmen of the Temple of Ptah |
| Title(s) | [D] im.y-r ḥmw.w n.w pr Ptḥ |
| Date | 19th Dynasty. |
| Items | ıv. Stelae |
| | 1. Leiden, Rijksmuseum van Oudheden AD 37 |
| Bibliography | <i>PN</i> 1, 28.14; Staring (2016b), 348 n. 28, 365, 367–369, 374, pl. 66; Friedman (1998), 250, cat. no. 168; Boeser (1913), 11, no. 38, pl. 23. |
| [377] | <i>Imn-ms</i> Head of the Quartermasters of the Army |
| Title(s) | [F] hr.y w ^c rtw.w n.w mš ^c |
| Date | 18th Dynasty, <i>temp</i> . Amenhotep 111. |
| Items | ıv. Stelae |
| | 1. Cairo, Egyptian Museum CG 34054 |
| Comments | Pasquali (2017), 578, no. 8780, reads the title as <i>ḥr.y <u>३</u>t.w</i> . |
| Bibliography | РМ III/2, 737; <i>PN</i> I, 29.8; Lacau (1909–1916), 95–97, pl. 32. |
| [378] | <i>Imn-ms</i> General of the King |
| Title(s) | [C] sš nsw |
| | $[F] im.y-r\ m\breve{s}^{c}\ wr\ [n.y]\ nb\ tz.wy$ |
| Date | 19th Dynasty. |
| Items | v. Burial equipment |
| | 1. Cairo, Egyptian Museum JE $25145 = CG 4330$ —canopic jar |
| Comments | According to Reisner, following the <i>Journal d'Entrée</i> , four jars |
| | were found in July 1881. One jar entered the Collection Hoff- |
| | mann, another was registered as JE 25145. |
| Bibliography | PM III/2, 770, 771; <i>PN</i> I, 29.8; Reisner (1967), 225; Legrain (1894), |
| | no. 76, fig. 76. |
| [379] | <i>Imn-ms</i> Great Scribe of the Waters in the House of Men- |
| [373] | maatre (Seti 1) in the House of Amun |
| Title(s) | [C] sš '; n.y mw m pr Imn-R' nsw $n\underline{t}$ r.w \blacklozenge sš '; n.y mw t [;] hw.t |
| | $Mn-m_3^{\circ}.t-R^{\circ}m pr'Imn$ |
| Date | 19th Dynasty, <i>temp</i> . Seti 1. |
| Items | VII. Varia |
| | 1. London, British Museum EA 12778—palette |
| Bibliography | PM 111/2, 773; PN I, 29.8; KRI I, 332 [136]; Glanville (1932), 58, |
| • | pl. 8.1; Budge (1925), 174 [middle]. |
| | |

| [380] Title(s) Date Items Bibliography | <i>Imn-Hr</i> ? 18th Dynasty (?) Iv. Stelae 1. Present location unknown PM III/2, 749. |
|--|--|
| [381] Title(s) Date Items Bibliography | <i>Imn-htp Pn-dw;</i> Scribe of the Temple of Ptah [C] sš n.y pr Pth Ramesside. III. Architectural elements 1. Cairo, Egyptian Museum TN 20.1.25.5—<i>djed</i> pillar PM III/2, 755; PN I, 30.12; 112.9; Berlandini (1988), pl. 1A; Van Dijk (1993), 158–159, no. 15; (1986), 11, no. 15, pl. 1 [2]. |
| [382] Title(s) | <i>Tunn-htp Hwy</i> Mayor of Memphis [A] r n.y nsw hn.ty Hw.t-k₃-Pth \u03c6 rh nsw m₃^c mr.y=f \u03c6 hr.y-sšt; n.y Hw.t-k₃-Pth \u03c6 hs.y ^c₃ n.y nb t₃.wy \u03c6 hs.y ^c₃ n.y ntr nfr [B] im.y-r pr \u03c6 im.y-r pr wr \u03c6 im.y-r pr m [t₃] hw.t ity \u03c6 im.y-r pr m [t₃] hw.t hm=f \u03c6 im.y-r pr m [t₃] hw.t Hr.w=f (nb=f) \u03c6 im.y-r pr m t[₃] hw.t sr \u03c6 im.y-r pr n.y Inb.w \u03c6 im.y-r pr n.y //[hw.t?] hnm.t-m₃^c.t-n.yt-Pth \u03c6 h₃.ty-^c wr m ^cht₃.ty-^c wr m Mn-nfr \u03c6 h₃.ty-^c wr m ndw.t T₃- tnn \u03c6 h₃.ty-^c wr m Hw.t-k₃-Pth \u03c6 h₃.ty-^c wr n.y Inb.w \u03c6 h₃.ty-^c wr n.y Inb.w-Pth \u03c6 h₃.ty-^c wr n.y Inb.w \u03c6 h₃.ty-^c wr n.y Inb.w-Pth \u03c6 h₃.ty-^c wr n.y Inb.w \u03c6 h₃.ty-^c wr n.y Mn-nfr |
| Date Items | [C] sš nsw ♦ sš nsw m3^c mr.y=f [D] im.y-r k3.t m pr Nb.t nh.t ♦ im.y-r k3.t m Hw.t-k3-Pth [E] sšm.w-hb n.y Mh.t-wr.t ♦ sšm.w-hb n.y Nb.t wr(.t) ♦ sšm.w-hb n.y Nb.t nh.t rsy.t 19th Dynasty, temp. Ramesses II. I. Reliefs 1. Saqqara Magazine no. unknown 2. New York, private collection—Aphrodite Ancient Art III. Architectural elements 1. Cairo, Egyptian Museum TN 7.11.24.1—pyramidion |

v. Burial equipment

- 1. Cairo, Egyptian Museum JE 59128—sarcophagus
- 2. Mit Rahineh, Mathaf Ramsis MO5, MO8—sarcophagus lid and bottom (found reused at Memphis)
- **3.** Present location unknown—anthropoid coffin from Memphis (reused)
- 4. Durham, Oriental Museum EG 518 = N 1859—wooden shabti

v111. Extra-sepulchral

- Paris, Musée du Louvre no. unknown—shabti from the Serapeum
- 2. Saqqara, Magazine—5 shabtis from the Serapeum
- **3.** Paris, Musée du Louvre N 519 = AF 450 = IM 3394—block statue from the Serapeum, *petits souterains* (room 2, Osorkon II, year 23), and thus from a secondary context
- **4.** Present location unknown—statue, excavated by A. Badawi at Memphis (or secondary context?)
- **Comments** One of the two relief-decorated blocks of this man was excavated by M. Ibrahim Aly near the Step Pyramid at Saqqara, perhaps suggestive of a tomb located in the USC.
- Bibliography PM 111/2, 770, 847; PN I, 30.12; Gräzer Ohara (2020), 252–225; Herzberg (2019a), 151–153, no. 4; Staring (2015b); Pasquali (2012), 138–149; Schulz (1992), 487–488, cat. 292, pl. 129b; Ibrahim Aly (1998); Abou-Ghazi (1987), 37; Rammant-Peeters (1983), 28–30, Doc. 27; Badawi (1944); Hamada (1935).

| [383] | <i>Imn-htp Hwy</i> Scribe of the Altar of the King |
|--------------|--|
| Title(s) | [C] sš wdh.w n.y nb t3.wy |
| | [E] sšm.w-hb n.y Wsir |
| Date | Early 19th Dynasty, <i>temp</i> . Seti 1. |
| Items | IV. Stelae |
| | 1. Naples, Museo Archeologico Nazionale di Napoli 1016 |
| | 2. Vienna, Kunsthistorisches Museum ÄS 123 |
| | 3. Vienna, Kunsthistorisches Museum ÄS 178 |
| Bibliography | PN I, 30.12; Hölzl (2007), 106–107; Hofmann (2004), fig. 37; Hölbl |
| | (1985), 18–23, pl. 8. |
| [384] | <i>Imn-ḥtp Ḥwy</i> Chief Stone Mason of the King |
| Title(s) | $[\mathbf{D}] hr.y \underline{h}r.ty-n\underline{t}r \bullet hr.y \underline{h}r.ty-n\underline{t}r n.y p_3 pr n.y pr-3 \bullet hr.y \underline{h}r.ty-n\underline{t}r$ |

 $n.y p_{3} pr n.y pr-_{3}$.w.s.

| Date Items Bibliography | Early 19th Dynasty. II. Statues 1. Leiden, Rijksmuseum van Oudheden AST 13 PM VIII/2, 609–610 (801-643-340); <i>PN</i> I, 30.12; Staring (2015a), cat. 196; Schneider (1997), 69, cat. 91; Schulz (1992), 346–347, no. 197, pl. 87 a–b; Boeser (1912), 9, no. 20, pl. 10. |
|-------------------------------|--|
| [385] | <i>Try-try</i> Head of Chamberlains of the King |
| Title(s) | [B] <i>im.y-hnt n.y nb t3.wy</i> |
| Date | 19th Dynasty, temp. Ramesses 11. |
| Items | 111. Architectural elements |
| | 1. Copenhagen, Ny Carlsberg Glyptothek ÆIN 45— <i>djed</i> pil- lar fragment |
| Comments | Pillar fragment acquired on the art market in Egypt, 1890s. |
| Bibliography | РМ III/2, 756; <i>PN</i> I, 41.9; Martin (1987а), 34, no. 84, pl. 31; Koe- |
| | foed-Petersen (1956), 58–59, no. 77, pls 78–81 (as: "Thébes?"). |
| [-00] | Variante Caralia a fala Tarra |
| [386] Title(a) | <i>Y.w-y.w</i> Guardian of the Treasury [A] <u>hrd</u> n.y k3p |
| Title(s) | $\begin{bmatrix} \mathbf{A} \end{bmatrix} \xrightarrow{n} m u n.y \kappa_{3}p$ $\begin{bmatrix} \mathbf{B} \end{bmatrix} s_{3}w.ty \diamond s_{3}w.ty pr-\underline{h}\underline{d}$ |
| Date | 18th Dynasty, <i>temp</i> . Amenhotep 111. |
| Items | II. Statues |
| | 1. Paris, Musée du Louvre A 116 = E 5343 = AF 571—quartzite |
| | dyad |
| | v. Burial equipment |
| | 1. New York, Brooklyn Museum 37.440E—wooden head rest |
| Bibliography | РМ III/2, 730–731, 774; <i>PN</i> I, 55.20; <i>NYHS Cat.</i> , 31, no. 486; James |
| | (1974), I, 90, pl. 52.207; Pierret (1874), 32–36. |
| [387] | <i>Ypw</i> Head of Sandal Makers |
| Title(s) | [D] <i>hr.y tb.w</i> |
| Date | 19th Dynasty. |
| Items | IV. Stelae |
| | 1. Marseille, Musée de la Vieille Charité 235 |
| Bibliography | РМ III/2, 745; <i>PN</i> I, 55.25; Nelson/Piérini (1978), 58, fig. 236. |
| [388] | <i>Ypw</i> [Ip] Overseer of the Treasury |
| Title(s) | [B] <i>im.y-r pr-hd</i> |
| D . | [C] sš nsw |
| Date | Late 18th/early 19th Dynasty. |

| Items | ı. Reliefs |
|-------------------|--|
| | 1. New York, Brooklyn Museum 37.1487E |
| Bibliography | РМ III/2, 752; <i>PN</i> I, 55.25; <i>NYHS Cat.</i> , 25, no. 384. |
| [0] | Way Chief of Design of the Vision |
| [389] Titla(a) | Wsy Chief of Bowmen of the King |
| Title(s) | [A] $ir.y$ -rd.wy $n.w$ nb $t_3.wy \blacklozenge hs.y \Im [n.y]$ $n\underline{t}r$ nfr |
| | [E] <u>t</u> 3y-sry.t n.y <u>h</u> 3.t-nfr.w-'Imn |
| Dete | [F] <i>hr.y-pd.t n.y nb t3.wy</i> |
| Date | 18th Dynasty, <i>temp</i> . Amenhotep 111. |
| Items | IV. Stelae |
| | 1. Munich, Staatliche Sammlung Ägyptischer Kunst Äs 11 |
| | v. Burial equipment |
| | 1. Private Collection (?)—two canopic jars |
| Comments | The element <i>Imn</i> has been erased in the title of both Wesy and |
| | his wife, the Lady of the House and Songstress (of Amun), Ipuy. |
| Bibliography | РМ III/2, 718; <i>PN</i> I, 84.17; Löhr/Müller (1972), 64, cat. 49b, pl. 34. |
| [390] | Y-• <u>d</u> -r (?) / Wsr-ph(.ti)-nsw ? |
| Title(s) | ? |
| Date | Early 18th Dynasty. |
| Items | IV. Stelae |
| items | |
| Comments | 1. New York, Brooklyn Museum 37.1353E The round-topped stela may originally have been carved for <i>Y</i> - |
| Comments | |
| | ^{c}d - r (?) and his wife P3- ntr ; later recarved, with addition of text |
| D:hl:ography | above the couple including the name $Wsr-p\dot{h}(.t\dot{t})$ -nsw. |
| Bibliography | PM 111/2, 735; NYHS Cat., 13, no. 178; James (1974), 71, pl. 44, |
| | no. 165. |
| [391] | <i>B3k-n-Mn.w</i> Stonemason |
| Title(s) | [D] kd inr |
| Date | 19th Dynasty. |
| Items | IV. Stelae |
| | 1. London, Petrie Museum of Egyptian Archaeology UC 12 |
| Comments | Bought by W.M.F. Petrie in Cairo. |
| Bibliography | PM III/2, 744; PN I, 91.1; Stewart (1976), I, 31–32, pl. 23. |
| 8 I J | |
| [392] | <i>Bwri</i> Overseer of <i>kr</i> -cargo of the House of the Aten |
| Title(s) | [B] <i>im.y-r kr.w n.y pr II</i> n |
| | $[\mathbf{F}] \underline{t}y - sry.t \ n.y \ H^{c}[w] - m - M_{3}^{c}.t$ |
| Date | Late 18th Dynasty, <i>temp</i> . Tutankhamun. |
| | J J. 1 |

| Items | II. Statues |
|--------------|--|
| | 1. Copenhagen, Ny Carlsberg Glyptotek ÆIN 53—block |
| | statue |
| | 2. Liverpool, World Museum M13980—stelophorous stat- uette |
| | IV. Stelae |
| | 1. St. Petersburg, State Hermitage Museum дв-1092 |
| Comments | The Liverpool statuette was destroyed in 1941 during World |
| Comments | War II. |
| Bibliography | Pasquali (2013), 305–323. |
| [393] | Bn-' ; Scribe of the Royal Household of the <i>hnr</i> in Memphis |
| Title(s) | [C] sš ip.t nsw ♦ sš ip.t nsw n.yt hnr m Mn-nfr ♦ sš ip.t nsw n.yt |
| | hnr m Hw.t-k3-Pth |
| Date | 19th Dynasty. |
| Items | ıv. Stelae |
| | 1. London, British Museum EA 149 |
| Comments | James (<i>HTBM</i> 9) notes that all six people depicted on this stela |
| | are also depicted on stela BM EA 167 (ex-coll. Salt, 1835) of the |
| | stable master of the residence, Ptahemwia [407]. |
| Bibliography | РМ VIII/4, 803-049-842; PN I, 96.23; HTBM 9, 27–28, pl. 23; KRI |
| | 111, 205–206. |
| [394] | <i>P3wty</i> Steward of the King |
| Title(s) | [B] <i>im.y-r pr n.y nsw</i> |
| | [C] sš nsw ♦ sš nsw m³ ^c mr.y=f |
| Date | Late 18th Dynasty, <i>temp</i> . Tutankhamun. |
| Items | 111. Architectural elements |
| | 1. Leiden, Rijksmuseum van Oudheden AM 7-с—pyrami- dion |
| Bibliography | Rammant-Peeters (1983), 37–38, doc. 34; Berlandini (1977), 32, |
| | n. 2; Boeser (1913), 2, no. 3, pls 1, 16. |
| [395] | <i>P3-n-Imn</i> Chief of Guardians of Documents of the Temple |
| Title(s) | [C] hr.y s;w.ty sš.w n.w t; hw.t |
| Date | 19th/20th Dynasty. |
| Items | IV. Stelae |
| | 1. Berlin, Ägyptisches Museum 7307 |
| Bibliography | PM III/2, 733; PN I, 106.8; Mathieu (2012), 819-852 (fragment |
| - | Daressy); Youssef (2011), 84–89; Roeder (1924), 148–150. |

| [396] Title(s) Date Items Bibliography | <i>P3-nb-p3-h3w</i> Sailor of the Bark of Amun [E] <i>w</i> ^c <i>b</i> ♦ <i>nfw n.y p3 dp.t n.yt Imn</i> 18th–19th Dynasty. IV. Stelae 1. Florence, Museo Egizio 2588 PM III/2, 349; <i>PN</i> I, 112.20; Bosticco (1965), II, 51–52, fig. 43. |
|--|---|
| [397] Title(s) | P3-nḥsỉ Overseer of the Treasury of the King [B] im.y-r pr-ḥd n.y nb t3.wy [C] sš nsw m3° mr.y=f |
| Date | Ramesside. |
| Items | v. Burial equipment |
| | 1. Florence, Museo Egizio 2237—canopic jar |
| Bibliography | РМ III/2, 772; <i>PN</i> I, 113.13; Pellegrini (1998), 89–91, nos 25–27. |
| [398] Title(s) Date Items Bibliography | <i>P;</i>-<i>R</i>⁻<i>m</i>-<i>hb</i> (and?) <i>Km;</i>(<i>.w</i>) Chamberlain; Royal Butler [B] <i>im.y-r</i> (<i>hnw.ty</i> ♦ <i>wb; nsw w</i>^c<i>b</i> (<i>.wy</i>) Late 18th Dynasty. III. Architectural elements 1. Bologna, Museo Civico Archeologico EG 1892—pillar PM 111/2, 751, 824; PN I, 114.13, 334.3; Binder (2008), 302, cat. 064; Gessler-Löhr (1989), 29–31; Martin (1979), 131–132; Curto (1961), |
| [399] Title(s) | 85, pl. 33.56; Gauthier (1935), 87–90, pl. 2. <i>P3-R^c-hr-wnm=f</i> Great scribe of the Accounting of Amun [A] hs.y n.y nb.w Hw.t-k3-Pth |
| () | [C] sš wr n.y p; ip.w 'š n.y imn ♦ sš nfr.w n.w p; ip.w 'š |
| Date | 20th Dynasty (?) |
| Items | IV. Stelae |
| Comments | 1. Cairo, Egyptian Museum JE 3299 Found by A. Mariette, 1859. The JE number implies the stela entered the Bulaq Museum in 1858. |
| Bibliography | PM III/2, 737; <i>PN</i> I, 114.17; Pasquali (2017), 565; Berlandini (1985); |
| [400] Title(s) Date | Mariette (1872), 20, pl. 61. <i>P;</i>-<i>ḥm</i>-<i>ntr</i> High Priest of Ptah [A] <i>ir</i>.<i>y</i>-<i>p</i>^{<i>c</i>}.<i>t hz</i>.<i>ty</i>-<i>c</i> [E] <i>it</i>-<i>ntr mr</i>.<i>y ntr</i> ♦ <i>wr</i>-<i>hrp</i>-<i>hmw.w</i> ♦ <i>wr</i>-<i>hrp</i>-<i>hmw.w n.w Pth</i> ♦ <i>smwr</i>-<i>hrp</i>-<i>hmw.w n.w Pth</i> Late 19th to 20th Dynasty. |
| Dale | Late 19th to 20th Dynasty. |

| Items | II. Statues |
|-------------------|--|
| | 1. Paris, Musée du Louvre A 72 = N 73 = CC 85 = Brindeau |
| | no. 85—dyad |
| Comments | - For possible monuments attributed to this man, see |
| | (158/USC). |
| | – Dyad Paris A 72 shows him with the Vizier Hori [457]. |
| | - For the problem of the multiple high priests named Pahem- |
| | neter, see Raedler (2011), 139 table 1; 140. |
| Bibliography | РМ III/2, 731 (708–709); PN I, 15.16; КRI IV, 294; Durand/ Sara- |
| | goza (2002), 73, cat. 52; Maystre (1992), 295–296; Boreux (1932), |
| | 1, 55, pl. 4. |
| | |
| [401] | <i>P3-sr</i> Scribe of the Vizier Ptahmose |
| Title(s) | [C] sš n.y <u>t</u> 3.ty Pth-ms |
| _ | $[\mathbf{D}] hrp \ ks.t \ m \ hw.t \ Nw.t \ (?)$ |
| Date | 18th Dynasty, <i>temp</i> . Amenhotep 111. |
| Items | II. Statues |
| | 1. Cairo, Egyptian Museum CG 827 |
| Bibliography | РМ III/2, 725; <i>PN</i> I, 117.12–13; Borchardt (1930), 115, pl. 153. |
| [400] | <i>P₃-sr</i> Overseer of the Royal Household |
| [402] Title(s) | [B] <i>im.y-r ip.t nsw</i> |
| fille(s) | [C] sš nsw |
| Date | Mid/late-18th Dynasty (<i>temp</i> . Amenhotep 111?) |
| Items | I. Reliefs |
| items | 1. Present location unknown (seen by Wilkinson at Saqqara, |
| | 1856) |
| | IV. Stelae |
| | 1. Paris, Musée du Louvre C 80 = N 231 |
| Bibliography | PM III/2, 763; VIII/4, 152, no. 803-050-301; <i>PN</i> I, 117.12–13 |
| 817 | |
| [403] | <i>P;-sr</i> Vizier |
| Title(s) | Titles recorded on his objects from Saqqara: |
| | [A] $ir.y-p^{c}.th_{3}.ty^{-c} \bullet hr.y-s\delta t_{3} n.y pr-nsw \bullet [hr.y-]tp n.y t_{3} [r-dr=f]$ |
| | [B] <i>im.y-r niw.t <u>t</u>3.ty</i> ♦ <i>s3b</i> ♦ <u>t3</u> <i>y.ty s3b</i> ♦ <u>t</u> 3.ty |
| | [E] $it-n\underline{t}r mr.y n\underline{t}r \bullet [hr.y-sst] n.y hw.t[-nsw.t] \bullet hrp snd.wt$ |
| | $nb.wt \diamond sm$ |
| Date | 19th Dynasty, temp. Seti I to Ramesses II, at least year 21: the ter- |
| | <i>minus ad quem</i> is presented by the appointment of the Vizier |
| | Khay in year 30 of Ramesses 11. |

| Items | VIII | Extra-sepulchral |
|--------------|------------|--|
| | 1. | Cairo, Egyptian Museum TN 1.12.81.1—miniature block |
| | | statue, faience |
| | 2. | Hildesheim, Roemer-Pelizaeus Museum 4886-minia- |
| | | ture block statuette (from the Temple Terrace animal gal- |
| | | leries) |
| | 3. | Moscow, The Pushkin State Museum of Fine Arts 1295— miniature block statue, provenance Saqqara? |
| | 4. | Cairo, Egyptian Museum JE 17470–17471 = CG 4325–4326 |
| | • | —two canopic jars |
| | 5. | Paris, Musée du Louvre N 772 = IM 3702—shabti, from Ser- |
| | U | apeum |
| | 6. | Paris, Musée du Louvre N 772 = IM 3703? = S 1424—shabti, |
| | | from Serapeum |
| | 7 · | Paris, Musée du Louvre N 773—nine shabtis |
| | 8. | Paris, Musée du Louvre E 68 = N 762 = IM 2893—pectoral, |
| | | from Serapeum |
| | 9. | Paris, Musée du Louvre E 69 = N 763 = IM 2894—pectoral, |
| | | from the Serapeum |
| | 10. | Paris, Musée du Louvre E 70 = N 725—scarab, from Ser- |
| | | apeum |
| | 11. | Paris, Musée du Louvre E 71 = AF 2434—ovoid bead amu- |
| | | let |
| | 12. | Paris, Musée du Louvre E 75 = N 760 = IM 2888—wadj |
| | | amulet, from Serapeum |
| Comments | – Fo | or a complete overview of Paser's titles, see: Raedler (2004), |
| | 30 | 09–354 (Q_4.1 to Q_4.139). |
| | | erapeum: Apis VII and IX [II and IV of D. 19] of Mariette, |
| | • | ears 16 and 30 of Ramesses 11, tomb C8 of Rhoné = tomb G |
| | | Mariette. |
| | | aser was buried in TT 106, El-Khokha. |
| | | aser's father is mentioned on statue Cairo CG 630 from the |
| | | mple of Ptah at Memphis. |
| | | eters (2017), 75–78, suggests that Paser was the brother of |
| | | atia (056/USC). |
| Bibliography | | 11/2, 771, 783, 821, 838; <i>PN</i> I, 117.12–13; K <i>RI</i> II, 366–367 [130, B |
| | . / 1 | ; Pasquali (2017), 570–571; Raedler (2012), esp. 137 ff.; 2004, |
| | 309- | -354. |

| [404] | <i>P3-grgr</i> Chief Sculptor | | |
|--------------|--|--|--|
| Title(s) | $[\mathbf{D}] hr.y \ \underline{t}\underline{3}\underline{y}-\underline{m}\underline{d}\underline{3}.t \ \bullet \ \underline{t}\underline{3}\underline{y}-\underline{m}\underline{d}\underline{3}.t$ | | |
| Date | 19th Dynasty, <i>temp</i> . Ramesses 11. | | |
| Items | II. Statues | | |
| | 1. Copenhagen, Thorvaldsens Museum H349—naos with | | |
| | statue | | |
| | 2. Leiden, Rijksmuseum van Oudheden AM 14a, 15, 16b, 17— | | |
| | 4 naoi with statues | | |
| | 111. Architectural elements | | |
| | 1. Berlin, Ägyptisches Museum 2286—column base | | |
| | 2. Leiden, Rijksmuseum van Oudheden L.XI.7—column base | | |
| | 3. Paris, Musée du Louvre D 49 = E3070—column base | | |
| | 4. Paris, Musée du Louvre D $44 = N 363 = LP 14 = Comte$ | | |
| | d'Hauterive no. 506—pyramidion | | |
| | vi. Offering tables | | |
| | 1. Copenhagen, Ny Carlsberg Glyptotek Æ1N 1554 | | |
| | 2. Leiden, Rijksmuseum van Oudheden AM 14b | | |
| Bibliography | PM III/2, 708; PN I, 120.16; Holthoer (1990), 436–463 (with fur- | | |
| | ther references); Boeser (1912), 2, no. 4, pl. 14; 5, no. 7, pl. 3; (1911), | | |
| | 10, pl. 37. | | |
| [405] | <i>Pizy</i> Scribe of the Doors in the Temple of Neith Lady of Sais | | |
| Title(s) | [C] sš sb3.w m ḥw.t-nṯr N.t nb.t š3.t | | |
| Date | New Kingdom. | | |
| Items | Unidentified object, found by A. Mariette around 1859, present | | |
| | location unknown | | |
| Bibliography | PM 111/2, 775; <i>PN</i> 1, 129.25; Mariette (1872), 20, pl. 62. | | |
| [406] | <i>Pth-m-wi</i> ; Chief of Retainers of Ptah | | |
| Title(s) | [E] '; mr.w n.y Pth | | |
| Date | Late 18th Dynasty. | | |
| Items | 111. Architectural elements | | |
| | 1. Leiden, Rijksmuseum van Oudheden AM 7 <i>bis</i> (К 3)—pyr- amidion | | |
| Bibliography | PN I, 139.18; Giovetti/Picchi (2015), cat. v.37; Rammant-Peeters | | |
| 210110814171 | (1983), 38–39, doc. 35; Boeser (1912), 1–2, pls 1, 15. | | |
| | | | |
| [407] | <i>Pth-m-wi</i> ; Stable Master of the Residence | | |
| Title(s) | [B] wpw.ty nsw r h₃s.wt nb.wt ♦ hr.y ih.w n.y hnw | | |
| | $[C] sš ip.t nsw \blacklozenge sš wdh.w$ | | |
| | | | |

| Date | 19th Dynasty, <i>temp</i> . Ramesses 11. |
|--------------|--|
| Items | ıv. Stelae |
| | 1. London, British Museum EA 167 |
| Comments | The second register of the round-topped stela depicts the High Priest of Ptah, Hori (189/USC). |
| | See also [393], stela of Bn-'3. |
| Bibliography | PM VIII/4, 803-045-446; <i>PN</i> I, 139.18; K <i>RI</i> III, 206–207; <i>HTBM</i> 9, |
| | 29–30, pl. 25. |
| [408] | Ptḥ-m-ḥȝ.t Ty High Priest of Ptah |
| Title(s) | [A] $im.y-ib n.y ntr nfr \blacklozenge ir.y-p^{c}t h_{3}ty-c \blacklozenge ir.ty n.y nsw \blacklozenge chh.wy$ |
| | bỉ.ty ♦ smr w ^c .ty ♦ s <u>d</u> 3.wty-bỉ.ty |
| | [E] sm wr-ḥrp-ḥmw.w |
| Date | Late 18th Dynasty, <i>temp</i> . Tutankhamun. |
| Items | ı. Reliefs |
| | 1. Berlin, Ägyptisches Museum 12411 (" <i>Trauerrelief</i> ") |
| | IV. Stelae |
| | 1. London, British Museum EA 972 |
| | 2. Private collection (?)—ex-coll. Amherst no. 213 |
| | v. Burial equipment |
| | 1. Paris, Musée du Louvre E 8420—lid of pottery model vase |
| | VII. Varia |
| | 1. Leiden, Rijksmuseum van Oudheden I. 89-wooden |
| | pommel of a stick |
| Comments | A pyramidion fragment found west of Horemheb $(046/usc)$ could possibly be attributed to this man; see $(131/USC)$. |
| Bibliography | PM III/2, 711–712; <i>PN</i> I, 140.1; <i>HTBM</i> 10, 10 ff., pl. 8; Gessler-Löhr |
| Dioliography | (2012), 181–187; Raedler (2011), 137, 138 table 1; Maystre (1992), |
| | 138–141, docs 70–73; Zivie (1984a), 200–203; Málek (1976), 43– |
| | 46; Roeder (1924), 179–180. |
| [409] | <i>Pth-m</i> 'y Head of Chariot Makers |
| Title(s) | [D] hr.y hmw.w wrr.t |
| Date | Late 18th Dynasty, <i>temp</i> . Amenhotep 111. |
| Items | IV. Stelae |
| | 1. Florence, Museo Egizio 2584 |
| Bibliography | PM III/2, 740; <i>PN</i> I, 140.6; Bosticco (1965), 33–35, no. 28, fig. 29. |
| [410] | Pth-m'y Guard |
| Title(s) | [F] s'š; |

| Date Items Bibliography | Late 18th Dynasty. IV. Stelae 1. Munich, Staatliches Museum Ägyptischer Kunst Äs 48 PM 111/2, 745; <i>PN</i> 1, 140.6; Löhr/Müller (1972), 64, cat. 49a, pl. 33; Dyroff/Pörtner (1904), 36–37, no. 26, pl. 18. |
|--|--|
| [411] Title(s) Date Items Comments Bibliography | <i>Ptḥ-m'y</i> Head of Trackers [?] <i>ḥr.y t'y-'</i> 19th Dynasty, <i>temp</i>. Ramesses II. Iv. Stelae Paris, Musée du Louvre C 210 = N 306 = IM 3044 The stela was found near the Serapeum, in a pit due north of the alley of sphinxes. PM 111/2, 746; PN I, 140.6; Amer (2000); Pierret (1878), 119–120. |
| [412] Title(s) | Pth-ms High Priest of Ptah [A] ir.y-p^c.t. h₃.ty-^c ◆ ir.ty n.y nsw ◆ ^c₃ m pr.w nsw ◆ ^cnh.wy n.y bi.ty ◆ wr m i₃.(w)t=f ◆ hnt.y n.y nb[=f] ◆ smr w^c.ty ◆ shtp=f nfr-hr ◆ sd₃.wty-bi.ty [E] im.y-r hm.w-ntr n.w Šm^c.w Mh.w ◆ it-ntr mr.y ntr ◆ wr-hrp-hmw.w m pr.wy ◆ hr.y-sšt₃ n.y s.t wr.t ◆ hn.ty s.t m r-st₃.w ◆ sm ◆ sm wr-hrp-hmw.w ◆ sm htp ib Pth |
| Date Items | 18th Dynasty, temp. Thutmosis IV-Amenhotep III. 11. Statues 1. Cairo, Egyptian Museum CG 584 2. Present location unknown—statuette of deceased grinding corn IV. Stelae 1. Florence Museo Egizio 2537—triangular stela III. Architectural elements 1. Berlin, Ägyptisches Museum 2276—pyramidion V. Burial equipment 1. Copenhagen, Thorvaldsens Museum H264—calcite jar with lid 2. Durham, Oriental Museum N. 1379—vessel 3. Formerly Anastasi, Lee and Amherst Collection—vessel lid 4. Leiden, Rijksmuseum van Oudheden H. 299, 305, 309, 360—vessels 5. London, British Museum EA 4640—calcite jug |

| | Paris, Musée du Louvre AF 6735—calcite lid San Jose, California Rosicrucian Museum 588—vessel Zagreb, Archaeological Museum 548, 567—two vessels VII. Varia |
|--------------|--|
| | Berlin, Ägyptisches Museum 3427—palette Leiden, Rijksmuseum van Oudheden I. 635—cubit mea- |
| | sure3. Leiden, Rijksmuseum van Oudheden 1. 519—calcite rubber |
| | 4. (*) London, British Museum EA 5472—model knife 5. (*) London, British Museum EA 56863—pestle and mortar |
| | 6. (*) London, British Museum EA 54989—vase-shaped model mace-head |
| | (*) = PM III/2, 712: "probably from this man (no indication of father) and from here." These itmes might also be linked to |
| Comments | [413], see PM III/2, 727. Ptahmose also features on the false door stela of his father, the Vizier Thutmosis [491]. |
| Bibliography | Ptahmose also features on the stela of his brother Meryptah [429], along with their father, the Vizier Thutmosis [491]. PM III/2, 712–713, 721; PN I, 140.9; Giovetti/Picchi (2015), cat. |
| bioliography | v.27–31; Raedler (2011), 138 table 1; Maystre (1992), 130–131, docs 37–58; Rammant-Peeters (1983), 3, doc. 1; Stewart (1976), 26–27, pl. 16; Bosticco (1965), 41–42, no. 34; Borchardt (1925), 139–140; Boeser (1913), 8, no. 27, pl. 15. |
| [413] | Ptḥ-ms(.w) High Priest of Ptah |
| Title(s) | $[A] ir.y-p^{c}.t \ hs.ty^{-c} \bullet smr \ w^{c}.ty \bullet s\frac{ds}{ds}.wty-bi.ty$ |
| | [E] it-ntr mr.y ntr ♦ wr nmt.t m mfl Skr ♦ hr.y-sšt; m Hw.t-k3-Pth ♦ hr.y-sšt; n.y s.t wr.t ♦ hrp n.y nb m3^c.t ♦ sm wr-hrp-hmw.w ♦ drp ntr.w wr.w |
| Date | Late 18th Dynasty, <i>temp</i> . Amenhotep 111–1V, year 5. |
| Items | II. Statues |
| Comments | Florence, Museo Egizio 1790 See also Ptahmose [412], who held the same titles. Some of the items might possibly belong to him. |
| Bibliography | PM III/2, 727; <i>PN</i> I, 140.9; Raedler (2011), 38, table 1; Kozloff et al. (1992), cat. 37, pp. 241–242, pl. 21; Maystre (1992), 234–237 (Ptahmes III), 273–277 (Doc. 69). |

| [414] | <i>Ptḥ-ms(.w)</i> God's Father of Ptah |
|--------------|---|
| Title(s) | $[E] it-n\underline{t}r \ m \ pr \ Pt h \ \bullet \ it-n\underline{t}r \ n.y \ Pt h$ |
| Date | 19th Dynasty, <i>temp</i> . Ramesses 11. |
| Items | II. Statues |
| | 1. Leiden, Rijksmuseum van Oudheden AST 23—block statue |
| Comments | - Possibly the son of Ptahmose $(027/USC)$. |
| | Given the material, basalt, this staue may in fact derive from a temple context rather than a tomb context. |
| Bibliography | PM 111/2, 728; PN I, 140.9; KRI 111, 416–417; Staring (2014), 469, |
| | 495 n. 241; Gessler-Löhr (2012), 186, with n. 162; Greco (2011a); |
| | (2010), 38; Schneider/Raven (1981), 99; Boeser (1913), 10-11, |
| | no. 24; Schiaparelli (1887), 326. |
| [415] | <i>Ptḥ-ms</i> (. <i>w</i>) Brewer of the Temple of Ptah |
| Title(s) | [B] <i>cth.w n.y hw.t-Pth</i> |
| Date | 18th Dynasty. |
| Items | IV. Stelae |
| | 1. Berlin, Ägyptisches Museum 7321 |
| Bibliography | PM III/2, 733; PN I, 140.9; Roeder (1924), 107. |
| [416] | <i>Pth-ms(.w)</i> High Priest of Ptah |
| Title(s) | $[\mathbf{A}] ir.y-p^{c}.t \ h3.ty^{-c} \bullet smr$ |
| | [E] hr.y-sšt; n.y p.t n.y t; 'Iwn Hw.t-k;-Pth ♦ sm wr-hrp-hmw.w ♦ |
| | tkn m n <u>t</u> r ;wi ^c .wy=f r /// |
| Date | 19th Dynasty. |
| Items | 111. Architectural elements |
| | 1. London, Petrie Museum of Egyptian Archaeology UC 14477—jamb fragment |
| Bibliography | PM 111/2, 759; PN I, 140.9; Stewart (1976), 53, pl. 43.2; Anthes |
| | (1936), 63 ff. |
| [417] | Pth-ms(.w) Steward |
| Title(s) | [B] <i>im.y-r pr</i> |
| | [C] sš nsw |
| Date | Late 18th Dynasty. |
| Items | 1. Reliefs |
| | 1. Mantua, Palazzo Te, Giuseppe Acerbi Egyptian Collection |
| Bibliography | PM III/2, 762; <i>PN</i> I, 140.9. |

| [418] Title(s) | Ptḥ-ms(.w) Vizier; High Priest of Ptah [A] ir.y-p ^c .t h.s.ty- ^c ♦ r Nhn ♦ r shrr m t; r dr=f ♦ hr.y-sšt; ♦ hr.y-sšt; n.y p.t n.y t; ♦ smr w ^c .ty ♦ sd;.wty-bi.ty | |
|-------------------|---|--|
| | $[\mathbf{B}] im.y-r \ niw.t \ n.yt \ t_3 \ r \ dr=f \ \bullet \ im.y-r \ niw.t \ \underline{t}_3.ty \ \bullet \ im.y-r \ hw.wt$ | |
| | wr ♦ <u>t</u> 3.ty [D] <i>im.y-r k</i> 3.t nb.t n.yt Ptḥ | |
| | $\begin{bmatrix} \mathbf{E} \end{bmatrix} \underline{i}\underline{t} - n\underline{t}r \ mr.y \ n\underline{t}r \ \blacklozenge \ hm - n\underline{t}r \ M_3^c.t \ \blacklozenge \ sm \ wr - \underline{h}rp - \underline{h}mw.w$ | |
| Date | 18th Dynasty, <i>temp</i> . Thutmosis III. | |
| Items | IV. Stelae | |
| items | 1. New York, Brooklyn Museum 37.1512E—lower part of a | |
| | seated statue | |
| | 2. Leiden, Rijksmuseum van Oudheden AM 1-a—false door | |
| | stela | |
| | v. Burial equipment | |
| | Louvre, Musée du Louvre N. 2986–2989 = Durand no. 93– 96—four canopic jars | |
| | VII. Varia | |
| | 1. Leiden, Rijksmuseum van Oudheden AD 54—cubit mea- | |
| | sure 2. Paris, Musée du Louvre N. 3026 = LP 14 = Comte d'Hau- | |
| | terive no. 483—palette | |
| Comments | For the high priests of Ptah named Ptahmose, see most re- | |
| | cently: Raedler 2001, 138 n. 15. | |
| Bibliography | РМ III/2, 773, 774; <i>PN</i> I, 140.9; Raedler (2011), 138 n. 15 and table 1 | |
| | (Ptahmose 1); Gessler-Löhr (1995), 135–143; Murnane (1994), | |
| | 187–196; Maystre (1992), 128–130, docs 36–37. | |
| [419] | <i>Pth-htp(.w)</i> Chief Jeweler of the Mansion of gold | |
| Title(s) | [D] hr.y nšdy n.y hw.t nbw | |
| Date | 19th Dynasty. | |
| Items | I. Reliefs | |
| | 1. Bologna, Museo Civico Archeologico EG 1945 | |
| Bibliography | <i>PN</i> I, 141.5; Pernigotti (1990), 1–7. | |
| [420] | <i>M</i> 'y; Steward | |
| Title(s) | [B] <i>im.y-r pr</i> | |
| Date | Ramesside. | |
| Items | ı. Reliefs | |
| | 1. Stockholm, Medelhavsmuseet NME 23 | |
| Bibliography | <i>PN</i> I, 146.7; Martin (1987a), 40–41, no. 105, pl. 38; Mogensen (1919), 38–40; Lieblein (1868), 22, no. 23. | |
| | (- <i>J</i> - <i>J</i>), <i>J</i> - + <i>J</i> , <i>L</i> (<i>J</i> - <i>J</i>), <i>L</i> (<i></i> | |

| [421] Title(s) Date Items Bibliography | M'y Overseer of Magazines of Peru-nefer [B] im.y-r šn'.w n.w Pr-nfr Mid-late-18th Dynasty, temp. Amenhotep II−III. IV. Stelae 1. Cairo, Egyptian Museum JE 8779 = CG 34050 PM III/2, 737; PN I, 146.10; Urk. IV, 1504–1506, no. 476; Pasquali (2017), 568; Lacau (1909–1916), 86–90, pl. 30. |
|--|--|
| [422] Title(s) Date Items Bibliography | M^chwy Scribe of the Temple of Ptah [C] sš n.y pr Pth 18th Dynasty, temp. Amenhotep 111. I. Reliefs 1. Boston, Museum of Fine Arts 1975.702 PM 111/2, 752; PN I, 163.25; Martin (1987a), 12, no. 15, pl. 5. |
| [423] Title(s) Date Items Bibliography | Mn-hpr Steward of the vizier [B] <i>im.y-r pr t3.ty</i> Mid to late-18th Dynasty, <i>temp</i> . Thutmosis IV–Amenhotep III. IV. Stelae 1. Leiden, Rijksmuseum van Oudheden AP 53 PM VIII/4, 803-045-305; PN I, 150.13; Urk. IV, 1176.9; Giovetti/Picchi (2015), cat. V.12; Pasquali (2011), [A.25]; Schneider (1997), 63–64, cat. no. 80; Gessler-Löhr (1995), 151; Boeser (1913), 2, no. 3, pl. 4 |
| [424] Title(s) Date Items Comments Bibliography | Mn(.w)-ms Overseer of Cattle of Amun [E] <i>im.y-r ih.w n.w Imn</i> 18th Dynasty. IV. Stelae 1. Berlin, Ägyptisches Museum 822—wooden stela According to PM: "Unidentified in East Berlin or lost". PM 111/2, 734; Staring (2014–2015), 57. no. 5; Roeder (1924), 99; Anonymous (1899), 159; Passalacqua (1826), 70–71, No. 1401. |
| [425] Title(s) Date Items Bibliography | Mn.w-ms-sw Deputy of Memphis [B] <i>idn.w n.y Mn-nfr</i> Mid-18th Dynasty. IV. Stelae 1. Florence, Museo Egizio 2538 PM 111/2, 740; PN I, 152.4; Bosticco (1965), 35–36, no. 29, fig. 28. |

| [426] | <i>Mn.w-nht</i> (. <i>w</i>) Scribe of Forms of the Temple of Re |
|---------------|--|
| Title(s) | $[\mathbf{D}] s \\ \dot{s} \\ k \\ d \\ (\dot{l} \\ . y \\ w' \\ b \\ m \\ pr \\ R' \\) \\ \bullet \\ s \\ \dot{s} \\ k \\ d \\ n. y \\ pr \\ R' \\ \bullet \\ s \\ \dot{s} \\ $ |
| Date | 18th Dynasty, <i>temp</i> . Thutmosis 111. |
| Items | VII. Varia |
| Comments | Cairo, Egyptian Museum TN 6.4.23.12—fan handle Found by L. Vassalli, 1864. Son of the Scribe of Forms of the King, Djehuty [499]. |
| Bibliography | [–] Son of the scribe of Forms of the King, Djenuty [499]. PM III/2, 774; <i>PN</i> I, 152.6; Raue (1999), 199–200; Maspero (1915), |
| bibliography | 530, no. 5337. |
| [427] | Mr-n-Pth Sem Priest |
| Title(s) | $[A] ir.y-p^{c}.t \not h_{3}.ty^{-c} \bullet smr w^{c}.ty \bullet s \underline{d}_{3}.wty-bi.ty$ |
| | [E] ḥr.y-sšt; m ḥm nb ♦ sm |
| Date | 18th Dynasty (?) |
| Items | IV. Stelae |
| | 1. Berlin, Ägyptisches Museum 7276 |
| Bibliography | PM III/2, 733; PN I, 156.22; Roeder (1924), 106–107. |
| [428] | <i>Mry-Pth</i> Chief of Goldsmiths of the King |
| Title(s) | $[A] hs.y n.y Pth nb M3^{\circ}.t$ |
| | [D] hr.y nby.w n.y nb t3.wy |
| Date | 18th Dynasty. |
| Items | IV. Stelae |
| | 1. Berlin, Ägyptisches Museum 7279 |
| Bibliography | PM 111/2, 733; PN 1, 160.14; Roeder (1924), 145–147. |
| [429] | <i>Mry-Pth</i> Steward in the Temple of Amenhotep 111 |
| Title(s) | [A] $ir.y-p^c.t$ $h_{3}.ty-c^{\circ} \bullet ir.ty$ $n.y$ $nsw \bullet cnh.wy$ $n.y$ $bi.ty \bullet mh-ib$ $n.y$ |
| | nṯr nfr ♦ [ḥr.y-sštʒ] pr-dʒ.t ♦ ḥs.y n.y nṯr nfr ♦ smr w`.ty n.y mr.wt |
| | [B] <i>im.y-r pr</i> ♦ <i>im.y-r pr n.y t</i> ; <i>hw.t Nb-m3^c.t-R^c</i> |
| | [E] wr-hrp-hmw.w m Iwnw Šm ^c .w ♦ hm-n <u>t</u> r m r-pr n.y t3 hw.t |
| | $pr-c_3$ '.w.s. \blacklozenge hm-ntr m hw.t (Nb)-m3 ^c .t-(R ^c) \blacklozenge hm-ntr [n.y t3 hw.t Nb, ma ^c t B ^c] \blacklozenge are man Dth \blacklozenge are mather [hw.t Nb, ma ^c t B ^c] |
| Data | $hw.t Nb-m_3^c.t-R^c$ $\bullet sm m pr Pth \bullet sm m t_3 [hw.t Nb-m_3^c.t-R^c]$ |
| Date Items | Late 18th Dynasty, <i>temp</i> . Amenhotep 111. 1 v. Stelae |
| 1101115 | 1. Leiden, Rijksmuseum van Oudheden AP 11 [upper half] |
| | 2. London, Petrie Museum of Egyptian Archaeology |
| | UC 14463 [lower half] |
| | |

| Comments Bibliography | Son of the Vizier Thutmosis [491]. Meryptah is depicted as a subsidiary figure in TT 55 of the Vizier Ramose, see Davies (1941), pl. 9; Urk. IV, 1787.5–6: sm m t; hw.t Nb-m;^c.t-R^c im.y-r pr Mr.y-Pth m;^c-hrw. PM III/2, 712; PN I, 160.14; Giovetti/Picchi (2015), cat. V.27; Binder (2008), 312–313, no. 104; Gessler-Löhr (1995), 145, pl. 5a; Murnane (1994), 189–192; Stewart (1976), 26–27, pl. 16; Bosse-Griffiths (1955), 56–63, pl. 14; Anthes (1936), 60–68; Boeser (1912), 8, no. 27, pl. 15. |
|--------------------------|--|
| [430] | <i>Mry-Pth</i> High Priest of Ptah |
| Title(s) | [A] ir.y-p^c.t ♦ ir.y-p^c.t hȝ.ty-^c ♦ mr.y nb=f ♦ hr.y-ib n.y ntr=f ♦ hr.y-tp iȝ.wt hnt.t ♦ hnt.y s.t m r-stȝ.w ♦ sp=f m ir.t ȝh.t ♦ smr w^c.ty ♦ stp n.y nsw m hw.t Pth hr mnh=f ♦ sdȝ.wty-bi.ty ♦ th ckȝ n.y m^cbȝ mdw.t=f nb m h.w n.y sbȝ ♦ /// iȝ.wt hn.ty [E] รȝ m hw.t Pth ♦ ck.w hr sštȝ.w n(.w) hm nb nn wn imn r=f ♦ |
| | rḥ dsr.w n.y p.t tȝ dwȝ.t Ἰwn.w Ḥw.t-kȝ-Ptḥ ♦ ḥr.y-sštȝ n.y wp-r ♦ ḥr.y-sštȝ [n.y] s.t wr.t ♦ sm Pth ♦ sm wr-ḥrp-ḥmw.w |
| Date | Late 18th Dynasty, <i>temp</i> . Tutankhamun (?)–Horemheb. |
| Items | I. Reliefs |
| | 1. Karlsruhe, Badisches Landesmuseum H.1046 |
| | II. Statue |
| | 1. Paris, Musée du Louvre A 60 = N 61 = CC 84—quartzite |
| | naophorous statue, lower part |
| | v. Burial equipment |
| | 1. Leiden, Rijksmuseum van Oudheden AST 45—limestone shabti |
| | Louvre, Musée du Louvre N 2986–2989 = Durand no. 93– 96—four canopic jars |
| | v1. Offering tables |
| | 1. Berlin, Ägyptisches Museum 2273 |
| Comments | Meryptah was also high priest of Re in Heliopolis. |
| Bibliography | PM III/2, 706; <i>PN</i> I, 160.14; Raedler (2011), 137 with n. 11, and table 1; Gessler-Löhr (2007b), 32–36, 54–55; Étienne (2006), 126, fig. 162; Gamer-Wallert/Grieshammer (1992), 89–90, no. 10, fig. 10; Maystre (1992), 80–81, 138, docs 79–81; Gamer-Wallert (1983), 99–129. |
| [431] Title(s) | <i>Mry-mry</i> Guardian of the Treasury of Memphis [B] s3w.ty pr- <u>hd</u> n.y Mn-nfr |

| Date | 18th Dynasty, <i>temp</i> . Amenhotep 111. |
|--|---|
| Items | ı. Reliefs |
| | 1. Leiden, Rijksmuseum van Oudheden AP 6-a |
| | 2. Leiden, Rijksmuseum van Oudheden AP 6-b |
| | v. Burial equipment |
| | 3. Leiden, Rijksmuseum van Oudheden AST 30a-milling |
| | statuette |
| | 4. Leiden, Rijksmuseum van Oudheden AST 30b—milling |
| | statuette |
| | 5. Leiden, Rijksmuseum van Oudheden AST 52-milling |
| | statuette |
| | 6. Leiden, Rijksmuseum van Oudheden AST 44a–b–2 |
| | shabtis |
| | 7. Leiden, Rijksmuseum van Oudheden L.VII.14—shabti |
| | (mummy on a bier) |
| | 8. Leiden, Rijksmuseum van Oudheden S. 65-papyrus- |
| | scepter amulet |
| Bibliography | PM III/2, 705–706; <i>PN</i> I, 160.20; Giovetti/Picchi (2015), cat. V.22– |
| | 23; Gessler-Löhr (2007a), 80–81; Boeser (1911), 5–6, no. 2, pls |
| | 13–20. |
| | |
| [422] | Ms ? |
| [432] Title(s) | Ms ? ? |
| Title(s) | ? |
| Title(s) Date | ? Late 18th Dynasty. |
| Title(s) | ? Late 18th Dynasty. I v. Stelae |
| Title(s) Date Items | ? Late 18th Dynasty. IV. Stelae 2. Cairo, Egyptian Museum TN 20.3.25.5 |
| Title(s) Date | ? Late 18th Dynasty. I v. Stelae 2. Cairo, Egyptian Museum TN 20.3.25.5 |
| Title(s) Date Items | ? Late 18th Dynasty. IV. Stelae 2. Cairo, Egyptian Museum TN 20.3.25.5 |
| Title(s) Date Items Bibliography | ? Late 18th Dynasty. IV. Stelae 2. Cairo, Egyptian Museum TN 20.3.25.5 <i>PN</i> I, 164.18; Radwan (1987), 227, pl. 6. |
| Title(s) Date Items Bibliography [433] | ? Late 18th Dynasty. IV. Stelae 2. Cairo, Egyptian Museum TN 20.3.25.5 <i>PN</i> I, 164.18; Radwan (1987), 227, pl. 6. <i>N3-ḥw-ḥr</i> [<i>N3-ḥrḥ</i> (?)] Chief Steward of the Ramesseum |
| Title(s) Date Items Bibliography [433] | ? Late 18th Dynasty. IV. Stelae 2. Cairo, Egyptian Museum TN 20.3.25.5 PN I, 164.18; Radwan (1987), 227, pl. 6. N3-hw-hr [N3-hrh (?)] Chief Steward of the Ramesseum [B] <i>im.y-r pr</i> ◆ <i>im.y-r pr wr</i> ◆ <i>im.y-r pr wr m</i> [t₃] <i>hw.t Wsr-m3^c.t-</i> |
| Title(s) Date Items Bibliography [433] | ? Late 18th Dynasty. IV. Stelae 2. Cairo, Egyptian Museum TN 20.3.25.5 PN I, 164.18; Radwan (1987), 227, pl. 6. N3-ḥw-ḥr [N3-ḥrḥ (?)] Chief Steward of the Ramesseum [B] im.y-r pr ♦ im.y-r pr wr ♦ im.y-r pr wr m [t₃] ḥw.t Wsr-m3^c.t- R^c-stp.n-R^c m pr Imn |
| Title(s) Date Items Bibliography [433] Title(s) | ? Late 18th Dynasty. IV. Stelae 2. Cairo, Egyptian Museum TN 20.3.25.5 PN I, 164.18; Radwan (1987), 227, pl. 6. N3-ḥw-ḥr [N3-ḥrḥ (?)] Chief Steward of the Ramesseum [B] im.y-r pr ♦ im.y-r pr wr ♦ im.y-r pr wr m [t3] hw.t Wsr-m3^c.t- R^c-stp.n-R^c m pr Imn [C] sš nsw |
| Title(s) Date Items Bibliography [433] Title(s) | ? Late 18th Dynasty. IV. Stelae 2. Cairo, Egyptian Museum TN 20.3.25.5 PN 1, 164.18; Radwan (1987), 227, pl. 6. N3- $hw-hr [N_3-hrh (?)]$ Chief Steward of the Ramesseum [B] $im.y-r \ pr \bullet im.y-r \ pr \ wr \bullet im.y-r \ pr \ wr \ m \ [t_3] \ hw.t \ Wsr-m_3`.t-R^c \ stp.n-R^c \ m \ pr \ Imn$ [C] $s \ s \ nsw$ Late 18th / early 19th Dynasty, temp. Horemheb-[early] Ra- |
| Title(s) Date Items Bibliography [433] Title(s) Date | ? Late 18th Dynasty. IV. Stelae 2. Cairo, Egyptian Museum TN 20.3.25.5 PN I, 164.18; Radwan (1987), 227, pl. 6. N3- $hw-hr [N_3-hrh (?)]$ Chief Steward of the Ramesseum [B] $im.y-r pr \diamond im.y-r pr wr \diamond im.y-r pr wr m [t_3] hw.t Wsr-m_3$ '.t- R ^c -stp.n-R ^c m pr Imn [C] $s\check{s} nsw$ Late 18th / early 19th Dynasty, temp. Horemheb–[early] Ra- messes II. |
| Title(s) Date Items Bibliography [433] Title(s) Date | ? Late 18th Dynasty. IV. Stelae 2. Cairo, Egyptian Museum TN 20.3.25.5 PN I, 164.18; Radwan (1987), 227, pl. 6. N3-ḥw-ḥr [N3-ḥrḥ (?)] Chief Steward of the Ramesseum [B] im.y-r pr ♦ im.y-r pr wr ♦ im.y-r pr wr m [t3] hw.t Wsr-m3^c.t- R^c-stp.n-R^c m pr Imn [C] sš nsw Late 18th / early 19th Dynasty, temp. Horemheb–[early] Ramesses II. IV. Stelae |
| Title(s) Date Items Bibliography [433] Title(s) Date | ? Late 18th Dynasty. IV. Stelae 2. Cairo, Egyptian Museum TN 20.3.25.5 PN I, 164.18; Radwan (1987), 227, pl. 6. N3-hw-hr [N3-hrh (?)] Chief Steward of the Ramesseum [B] im.y-r pr ◆ im.y-r pr wr ◆ im.y-r pr wr m [t₃] hw.t Wsr-m3^c.t- R^c-stp.n-R^c m pr Imn [C] sš nsw Late 18th / early 19th Dynasty, temp. Horemheb-[early] Ramesses II. IV. Stelae Private Collection; ex-coll. Michaelides (probably from Thebes) V. Burial equipment |
| Title(s) Date Items Bibliography [433] Title(s) Date | ? Late 18th Dynasty. IV. Stelae 2. Cairo, Egyptian Museum TN 20.3.25.5 PN I, 164.18; Radwan (1987), 227, pl. 6. N3-ḥw-ḥr [N3-ḥrḥ (?)] Chief Steward of the Ramesseum [B] m.y-r pr ◆ m.y-r pr wr ◆ m.y-r pr wr m [t₃] hw.t Wsr-m3^c.t-R^c-stp.n-R^c m pr 'Imn [C] sš nsw Late 18th / early 19th Dynasty, temp. Horemheb–[early] Ramesses II. IV. Stelae I. Private Collection; ex-coll. Michaelides (probably from Thebes) V. Burial equipment I. Leiden, Rijksmuseum van Oudheden cat. 3.2.1.24—shabti |
| Title(s) Date Items Bibliography [433] Title(s) Date | ? Late 18th Dynasty. IV. Stelae 2. Cairo, Egyptian Museum TN 20.3.25.5 PN I, 164.18; Radwan (1987), 227, pl. 6. N3-hw-hr [N3-hrh (?)] Chief Steward of the Ramesseum [B] <i>im.y-r pr ◆ im.y-r pr wr ◆ im.y-r pr wr m</i> [t₃] hw.t Wsr-m3^c.t- R^c-stp.n-R^c m pr Imn [C] sš nsw Late 18th / early 19th Dynasty, temp. Horemheb-[early] Ramesses II. IV. Stelae Private Collection; ex-coll. Michaelides (probably from Thebes) V. Burial equipment |

| Comments Bibliography | Nahuher was the (half-)brother of Maya (028/USC). <i>PN</i> I, 170.3; <i>KRI</i> III, 187; Staring (2014–2015), 72–73, no. 2; Mar- tin (2012), 63–65; Van Dijk (1990), 23–28; Schneider (1977), II, 63; III, pl. 21; Wente (1963), 30–36 (esp. 31–32, with fig. 1); Helck (1958), 375. |
|--------------------------|--|
| [434] Title(s) | <i>Nizy</i> Priest of Sakhmet in the Temple of Sakhmet [C] sš nsw |
| True (b) | [E] hm-ntr n.y Shm.t ♦ hm-ntr Shm.t m hw.t Shm.t |
| Date | Late 18th / early 19th Dynasty, <i>temp</i> . Horemheb–Seti I. |
| Items | I. Reliefs |
| | 1. Berlin, Ägyptisches Museum 7322—found reused in Abusir |
| | 2. Hannover, Museum August-Kestner 2933 |
| | Leipzig, Ägyptisches Museum Georg Steindorff ÄMUL 2885 |
| Bibliography | PM III/2, 707–708; <i>PN</i> I, 181.15; L <i>D</i> , <i>Text</i> , I, 138; Herzberg (2016), 35–39; Blumenthal (1997), 96, no. 78; Drenkhahn (1989), 112–113, no. 37. |
| [435] | <i>Nb-ms</i> (<i>.w</i>) Overseer of the Treasury |
| Title(s) | $[A] \underline{t}_{3y}-\underline{h}_{w} \underline{h}_{r} wnm.y (n.y) nsw$ |
| | [B] <i>im.y-r pr-ḥd</i> |
| | [C] sš nsw |
| | [E] ḥm-nṯr tp.y n.y 3s.t nb.t Ḥbyt |
| Date | 19th Dynasty. |
| Items | 111. Architectural elements |
| | 1. London, British Museum EA 1465—lintel |
| Bibliography | PM III/2, 759; PN I, 185.8; HTBM 10, 40, pl. 93; Binder (2008), 319– |
| | 320, no. 127; Budge (1909), 176, no. 635. |
| [436] | <i>Nb-nḥḥ</i> Chief of Bowmen |
| Title(s) | $[\mathbf{F}]$ <u>hr.y-pd.t</u> |
| Date | 19th Dynasty. |
| Items | II. Statue |
| | 1. Cairo, Egyptian Museum JE 22109 = CG 597—dyad |
| Bibliography | РМ III/2, 726; <i>PN</i> I, 185.23; Pasquali (2017), 574; Borchardt (1925), |
| | 150–151, pl. 107. |

| [437] Title(s) Date Items Bibliography | <i>Nb-nţr.w</i> Scribe of the Treasury [C] sš pr-hd 18th Dynasty, <i>temp</i>. Amenhotep 111. IV. Stelae 1. Leiden, Rijksmuseum van Oudheden AM 8-b—quartzite <i>PN</i> I, 185.27; Giovetti/Picchi (2015), cat. V.32; Étienne (2009), 236–237, cat. 189; Boeser (1913), 3, pl. 10.7. |
|--|---|
| [438] | <i>Nfr-rnp.t</i> Royal Scribe |
| Title(s) | [C] sš nsw |
| Date | 19th Dynasty. |
| Items | ı. Reliefs |
| | Brussels, Musées royaux d'Art et d'Histoire E 3053-3055— 3 adjoining blocks |
| Bibliography | PM 111/2, 752; <i>PN</i> 1, 197.18; Werbrouck (1938), 79, pl. 32; Speleers (1923), 39–40, no. 149. |
| | |
| [439] | Nfr-ḥr ? |
| Title(s) | ? |
| Date | Late 18th Dynasty, <i>temp</i> . Tutankhamun–Ay. |
| Items | ıv. Stelae |
| | 1. Cairo, Egyptian Museum JE 20222 |
| Bibliography | Pasquali (2017), 573; Metawi (2016); Mariette (1864), 67, no. 28. |
| [440] | <i>Nfr-ḥtp</i> Deputy in the Temple of Ptah |
| Title(s) | [B] idn.w m pr Ptḥ |
| | [C] sš n.y Pth ♦ sš n.y hd-nbw n.y Pth ♦ sš hsb hd-nbw n.y Pth ♦ sš htp-ntr n.y Pth ♦ sš htp-ntr n.y ntr.w nb.w |
| | [D] <i>im.y-r hmw.t n.yt Pth</i> |
| Date | 19th Dynasty, <i>temp</i> . Ramesses 11. |
| Items | 111. Architectural elements |
| | 1. Cairo, Egyptian Museum JE 18928 = TN 26.11.24.7—Hathor <i>djed</i> pillar |
| Bibliography | PM III/2, 755; <i>PN</i> I, 198.14; Pasquali (2017), 572; Gohary (1998), 70–72, pls 1–2; Berlandini (1988), 24, 26, pl. 1B; Kákosy (1980), 50–51, pl. 7.1–3; Maspero (1915), 183, no. 676; Perrot/Chipiez (1882), fig. 343. |
| [441] Title(s) | <i>Nfr-tm-ḥtp(.w)</i> Overseer of Gods-servants [E] <i>im.y-r ḥm.w-nṯr</i> |

| Date Items Bibliography | 19th Dynasty. 11. Statues 1. Private collection, auctioned at Sotheby's, 1956 PM 111/2, 732; PN 1, 201.1; Sotheby Sale Catalogue, May 14–15, 1956, 17. |
|--|--|
| [442] Title(s) Date Items Bibliography | <i>Nm.ty-ms</i>(.<i>w</i>) Charioteer of His Majesty [F] <i>ktn n.y hm=f</i> 19th Dynasty. IV. Stelae 1. Cairo, Egyptian Museum TN 22.1.21.1 PM 111/2, 737; Pasquali (2017), 575; Mariette (1872–1889), 30, pl. 105. |
| [443] Title(s) Date Items Bibliography | <i>Nn;</i> Servant in the Double Archive of the king [B] sdm 'š m pr.wy šfd.w n.y ntr nfr Mid-18th Dynasty. IV. Stelae 1. Munich, Staatliches Museum Ägyptischer Kunst Äs 51 PM 111/2, 745; Löhr/Müller (1972), 69, cat. 58; Dyroff/Pörtner (1904), 29–32, no. 22, pl. 14. |
| [444] Title(s) Date Items Bibliography | <i>Nḥm-y</i> Chief of Bowmen [F] <i>im.y-r hȝs.wt rs.yt ◆ hr.y ih.w ◆ hr.y-pd.t</i> 18th Dynasty, <i>temp</i> . Amenhotep III (?) IV. Stelae 1. Cairo, Egyptian Museum CG 34098 PM III/2, 737; <i>PN</i> I, 208.3; Lacau (1909–1916), 151–152, pl. 46. |
| [445] Title(s) Date Items Bibliography | <i>Nḥḥ-n-it=f</i> Servant [B] <i>sdm-rš</i> 19th Dynasty. IV. Stelae 1. Berlin, Ägyptisches Museum 7273 РМ III/2, 733; <i>PN</i> I, 209.1; Roeder (1924), 150–152. |
| [446] Title(s) Date Items | <i>Nht</i> Singer of Amun [E] <i>hs(i).w n.y 'Imn</i> 18th Dynasty. IV. Stelae 1. Uppsala, Victoriamuseum för Egyptiska Fornsaker 35 |

Bibliography PM 111/2, 747; PN I, 209.16; Lugn (1922), 10–12, pl. 9.11.

| [447] | <i>R' Wab</i> Priest of Ptah |
|-------------------|---|
| Title(s) | [E] $im.y s.t$ $rmnim h_3.t n.yt Pth \\ \bullet w'b \\ \bullet w'b \\ ``s \\ \bullet w'b n.y Pth \\ \bullet$ |
| | s; nsw n.y Pth |
| Date | 18th Dynasty, first half. |
| Items | IV. Stelae |
| | 1. Cairo, Egyptian Museum TN 20.1.21.4 |
| Bibliography | PN I, 217.7; Selim (2002), 399–411, fig. 1, pl. 42. |
| [0] | |
| [448] Title(a) | R^{c} -ms-s(w)-m-pr- R^{c} Royal Butler |
| Title(s) | $\begin{bmatrix} A \end{bmatrix} \underline{t}_{3}y - hw hr wnm.y n.y nsw$ $\begin{bmatrix} B \end{bmatrix}$ |
| | [B] <i>wb</i> ₃ <i>nsw</i> ◆ <i>wb</i> ₃ <i>nsw</i> ^c ₃ <i>n.y</i> ^c . <i>t n.yt hnk.t</i> ◆ <i>wb</i> ₃ <i>nsw</i> ^c ₃ <i>n.y</i> ^c . <i>t n.yt</i> |
| | hnk.t pr-'3 '.w.s. • wb3 nsw '3 n.y hnk.t • wb3 nsw n.y nb t3.wy |
| | ♦ wb; nsw tp.y n.y hm=f ♦ wb; nsw tp.y n.y nb t;.wy ♦ whm.w |
| D | tp.y n.y hm=f |
| Date | 19th Dynasty, <i>temp</i> . Ramesses 11–Merenptah. |
| Items | I. Reliefs |
| | 1. Private Collection (seen with a dealer in Cairo, 1972) |
| | 2. Rome, Musei di Villa Torlonia 554 (ancient Villa Albani)— |
| | frag- |
| | ment |
| | 3. Rome, Musei di Villa Torlonia 557 (ancient Villa Albani)— |
| | frag- |
| | ment |
| | 111. Architectural elements |
| | 1. Bologna, Museo Civico Archeologico NI 1913—pillar, frag- ment |
| | 2. New York, Brooklyn Museum 35.1315—lintel, fragment |
| | IV. Stelae |
| | 1. Vienne (Isère), Museé des Beaux Arts et d'Archéologie NE |
| | 1555—fragment |
| Comments | Mentioned on ostraca Cairo JE 51515 and JE 50340, from the |
| | Valley of the Kings, Thebes, dating to years 7 and 8 of Meren- |
| | ptah. |
| Bibliography | РМ III/2, 715; <i>PN</i> I, 218.11; Berlandini-Grenier (1974), 1–19, pls 1–4. |
| [449] | <i>R^c-ms-s(w)-m-hb</i> Mayor of Memphis |
| Title(s) | [B] <i>h</i> ₂ .ty- ^c wr n.y Mn-nfr |
| Date | 19th Dynasty, <i>temp</i> . Ramesses 11. |
| | |

| Items | I. Reliefs |
|------------------------------------|---|
| Bibliography | 1. Private collection—fragment Devauchelle (1992), 203–204. |
| [450] Title(s) | R ^c -ms-sw-nht(.w) General [B] <i>im.y-r pr m t</i> [3] <i>hw.t Wsr-m3^c.t-R^c-stp.n-R^c m pr Imn hr</i> <i>imnt.t W3s.t</i> |
| Date Items | [C] sš nsw [F] <i>im.y-r mš^c</i> ♦ <u>t</u>sw-p<u>d</u>.t 19th Dynasty, temp. Ramesses 11, early. 1. Reliefs |
| | Brussels, Musées royaux d'Art et d'Histore E 5183 Statues Paris, Musée du Louvre E 11523—glazed schist statue of his mother Nasha |
| Bibliography | VII. Varia 1. Turin, Museo Egizio CGT 22052 = Cat. 1755—basin <i>PN</i> I, 219.3; K <i>RI</i> III, 198–199, 848; VII, 115; Staring (2014–2015), 72, no. 1; Leblanc (2012), 81–98; Binder (2008), 327, no. 15; Barbotin (1999), 36–37, cat. 10 <i>a</i> , pl. 4; Berlandini (1979), 249–265. |
| | |
| [451] | <i>R^c</i> - <i>ms</i> - <i>s</i> (<i>w</i>)- <i>nht</i> (. <i>w</i>) Scribe of the Office of Presentation of |
| [451] Title(s) Date Items | the King [C] sš n.y '.t hnk.t pr.wy-'; '.w.s Ramesside. I. Reliefs |
| Title(s) Date | the King [C] sš n.y ^c .t hnk.t pr.wy- ^c 3 ^c .w.s Ramesside. |
| Title(s) Date Items | the King [C] sš n.y '.t hnk.t pr.wy-'; '.w.s Ramesside. I. Reliefs 1. Stockholm, Medelhavsmuseet NME 26 PM III/2, 761; PN I, 219.3; Peterson (1974), 8–10, fig. 2; Mogensen |

(1986), 15, pl. 3; (1983), 51, no. 3; Boeser (1912), 11–12, no. 26, pl. 12; Budge (1893), 78.

| [453] | <i>H₃.t-i₃y</i> Scribe of the Double Granary of the Temple of the Aten in Memphis |
|-------------------|---|
| Title(s) | [C] sš n.y šnw.ty pr Itn m Mn-nfr |
| Date | Late 18th Dynasty, <i>temp</i> . Amenhotep 111, late, or Amenhotep IV, early. |
| Items | VII. Varia |
| Comments | 1. Leiden, Rijksmuseum van Oudheden 1.86—wooden stick Peck (2011), 53: "It has been suggested that Hatiay and his fam- ily may have been reinterred at Thebes from their original tomb at Memphis." The Theban tomb was excavated by G. Daressy in |
| Bibliography | 1896. РМ III/2, 775; <i>PN</i> I, 233.2; Peck (2011), 53; Pasquali (2011), 78 [В.17]. |
| [454] | <i>H3.t-i3y</i> Overseer of Cattle of Amun |
| Title(s) | $[\mathbf{B}] im.y-r \ ih.w \ [n.w \ Imn]$ |
| Date | Late 18th Dynasty, <i>temp</i> . Amenhotep 111. |
| Items | IV. Stelae |
| | 1. Florence, Museo Egizio 2593 |
| Comments | The name of Amun has been erased from the title 'overseer of cattle [of Amun]'. |
| Bibliography | <i>PN</i> I, 233.2; Bosticco (1965), 43–44, fig. 36. |
| [455] | Hwy Chief of Bowmen |
| Title(s) | [A] t3y-sry.t n.y s3w '3 n.y Wsr-m3'.t-R'-stp.n-R' mr.y-'Imn |
| | [F] <i>hr.y-pd.t</i> (erroneously written as: <i>hr.y-nb.t</i>) |
| Date | 19th Dynasty, <i>temp</i> . Ramesses 11. |
| Items | ıv. Stelae |
| Bibliography | Cairo, Egyptian Museum JE 10080 = TN 5.11.24.9 PM VIII/4, 61–62, no. 803-048-220; I, 233.18; K<i>RI</i> III, 256; Pasquali (2017), 568; Lowle (1981), 253–258, pl. 5. |
| [456] | Hm.y Mayor of Memphis |
| [450] Title(s) | $\begin{bmatrix} B \end{bmatrix} h_{2}.ty-r n.y Mn-nfr$ |
| Date | 18th Dynasty, <i>temp</i> . Thutmosis III. |
| Items | II. Statues |
| iuno | 1. Paris, Museée du Louvre E 5336—block statue |

| Comments | In view of the material, basalt, a temple context is perhaps more likely than a tomb context. |
|--------------|--|
| Bibliography | РМ VIII/2, 801-643-495; PN I, 240.23; Gessler-Löhr (1997), 34, |
| | pl. 2.1; Schulz (1992), I, 449, no. 267; 11, pl. 118a. |
| [457] | <i>Hri</i> Vizier |
| Title(s) | $[A] ir.y-p^c.t \ hs.ty-c$ |
| | [B] <i>im.y-r niw.t <u>t</u>3.ty</i> ♦ s3b |
| | $[E] it-n\underline{t}r \blacklozenge hr.y-s\underline{s}t_{3} \blacklozenge s\underline{s}m.w-\underline{h}b n.y Imn \blacklozenge s\underline{s}m.w-\underline{h}b n.y Imn-R^{c}$ |
| | nsw-n <u>t</u> r.w |
| Date | Late 19th–20th Dynasty. |
| Items | I. Reliefs |
| | 1. Memphis Magazine, excavation no. M-2218—relief frag- ment found at Memphis |
| | II. Statues |
| | Paris, Musée du Louvre A 72 = N 73 = CC 85 = Brindeau no. 85—dyad |
| Comments | - Relief block excavated by an archaeological mission of the |
| | University Museum of the University of Pennsylvania led by |
| | Clarence Fisher, 1958–1962. |
| | - Dyad Paris A 72 represents Hori with the High Priest of Ptah, |
| | Pahemneter [400]. |
| Bibliography | РМ III/2, 731; <i>PN</i> I, 251.8; К <i>RI</i> IV, 294; Durand/Saragoza (2002), |
| | 73, cat. 52; Maystre (1992), 143 (HP Pehemneter), doc. 101; Bo- |
| | reux (1932), I, 55, pl. 4. |
| [458] | <i>Hri Wab</i> Priest and Lector Priest in the Temple of Ptah |
| Title(s) | [E] w ^c b n.y Pth ♦ w ^c b <u>h</u> r.y-hb n.y Pth |
| Date | 19th Dynasty. |
| Items | IV. Stelae |
| | 1. Leiden, Rijksmuseum van Oudheden AP 50 |
| Bibliography | <i>PN</i> I, 251.8; Weiss (2017), 216–218; Boeser (1913), 9, no. 30, pl. 20. |
| [459] | <i>Ḥrỉ ḏd.n=f R</i> ʿ First Prophet of Werethekau |
| Title(s) | [A] hs.y n.y nb tz.wy |
| | [B] <i>im.y hnt</i> |
| | [E] hm-ntr tp.y Wr.t-Hk3.w |
| Date | Late 18th/early 19th Dynasty. |
| Items | II. Statues |
| | 1. Cairo, Egyptian Museum JE 21871 = CG 806—statuette, |
| | wood |

| Bibliography | РМ III/2, 726; <i>PN</i> I, 251.8; Pasquali (2017), 573; Borchardt (1930), 102–103, pl. 149. |
|--|--|
| [460] Title(s) Date Items Bibliography | <i>H</i> ^c (<i>i</i>)- <i>m</i> - <i>w</i> 3 <i>s</i> . <i>t Ky</i> 3- <i>wi</i> 3 ? ? 19th Dynasty. IV. Stelae 1. Cairo, Egyptian Museum JE 18922 PM 111/2, 737; <i>PN</i> I, 263.18, 343.11; Pasquali (2017), 571; Hickmann (1961), 148–149, fig. 120. |
| [461] | <i>Hy</i> Chief of Guardians of the King |
| Title(s) | [B] hr.y szw.ty n.y nb tz.wy |
| Date | Late 18th / early 19th Dynasty, <i>temp</i> . Horemheb–Seti 1. |
| Items | IV. Stelae |
| | 1. Berlin, Ägyptisches Museum 7281 |
| Bibliography | рм III/2, 733; <i>pn</i> I, 265.7; Roeder (1924), 163–164. |
| | |
| [462] | <i>Hns.w-p3-w3d</i> Overseer of the Storehouse (?) |
| Title(s) | $[\mathbf{B}] im.y-r s.t (?)$ |
| Date | Early 19th Dynasty. |
| Items | 111. Architectural elements |
| | 1. London, British Museum EA 36237— <i>djed</i> pillar (four frag- ments) |
| Comments | Acquired from a French dealer in 1925. |
| Bibliography | Van Dijk (1986), 9–10, fig. 2, pl. 1.1. |
| | |
| [463] | Hnty-s;(?)-n-nb-t; ? |
| Title(s) | ? |
| Date | Late 18th /early 19th Dynasty. |
| Items | II. Statues |
| | 1. Cairo, Egyptian Museum CG 805—statuette, wood |
| Bibliography | РМ III/2, 726; Borchardt (1930), 102, pl. 149 |
| [464] | <i>S</i> Scribe of Documents of the Chief Steward |
| Title(s) | [C] $s \neq s \neq hsb b i.tyw n.y pr-hd \neq s \neq s \neq t n.yt im.y-r pr wr \neq s \neq s$ |
| (-) | š ^c .t n.yt im.y-r pr wr n.y nsw.t ♦ ir.w wstw m Mn-nfr r bw <u>h</u> ri nsw.t m s.t=f nb.t |
| Date | Late 18th Dynasty, <i>temp</i> . Amenhotep 111. |
| Luit | Late 18th Dynasty, tomp, minemiolop in. |

| Items Bibliography | IV. Stelae 1. Berlin, Ägyptisches Museum 7272 PM III/2, 734; Roeder (1924), 109–110. |
|--|---|
| [465] Title(s) Date Items Bibliography | <i>S</i>;-<i>;s.t</i> Royal Scribe [C] <i>sš nsw</i> 18th Dynasty, <i>temp</i>. Thutmosis IV–Amenhotep III. II. Statues 1. New York, Brooklyn Museum 37.125E PM III/2, 721; <i>PN</i> I, 278.21; James (1974), 120, no. 271, pl. 70; 124, no. 280, pl. 72. |
| [466] Title(s) Date | <i>S3-mw.t</i> Scribe of the Treasury [C] <i>sš pr ḥd</i> 19th Dynasty, temp. Ramesses 11–Merenptah. |
| Items Bibliography | II. Statues Leiden, Rijksmuseum van Oudheden AST 22—block statue PM VIII/2, 610 (801-643-347); PN I, 282.3; Giovetti/Picchi (2015), cat. v.59; Schulz (1992), 350, no. 200, pl. 89; Schneider/Raven (1981), 101, cat. 90; Boeser (1912), 10, no. 23, pl. 10. |
| [467] Title(s) | S3-p3-ir Overseer of the Treasury [A] ir.y-p^c.t. h3.ty-^c ◆ hw [dr?]t=f [nrw(?)] ^c53.t ◆ sdm(?) mdw=f m šny.t n.t sr.w hr nsw ◆ ir(i) ^ch [nsw] r ir.t shr t3.w ir(r.w) hr mw ir(r.w) hr t3 ◆ mti m3^c (?) mh3.t nb t3.wy ◆ htm.t nb.t n.t nsw hr db^c.t=f ◆ s^cb t-nt-htr m hd nbw hsbd mfk3.t ^c3.t nb.t šps.t ◆ s^cry n(?) smr.w n nsw ◆ th ^ch nsw [B] im.y-r ^chnw.ty ◆ im.y-r pr.wy-hd ◆ im.y-r ry.t m p3 hbny ◆ im.y-r ry.t m p3 hbny n.y pr nsw ◆ im.y-r pr(?) hd-nbw ◆ im.y- r s.t n.yt ^ct irp ◆ hr.y šsp b3.t t3.wy hrp.wt Šm^c.w T3-mh.w ◆ hrd n.y k3p ◆ t3y-3bw n.y nb t3.wy [C] sš nsw ◆ sš nsw n.y mr(.wt)=f [F] mdw n.y mš^c ◆ hr.y ih.w n.y hm=f |
| Date Items | Interview R.y they they they they they they they the |

| Comments Bibliography | Limestone pyramidion fragment/niche Berlin ÄM 7781 was acquired in 1878 and was lost during World War II. The <i>Erwerbungsbuch</i> describes the item as a <i>"Bruchstück eines Grabsteins"</i>. R. Hay and J. Gardner Wilkinson copied the text of the second fragment at Saqqara in the first half of the 19th century. PM III/2, 732; <i>PN</i> I, 281.24; Staring (2021a), 39–40; Málek (1989a), 61–76 (date: early 18th Dynasty, <i>temp</i>. Ahmose); Roeder (1924), 231–232. |
|--------------------------|---|
| [468] | <i>S₃k₃</i> /// of the Treasury in the Temple of Ramesses Meri- |
| [400] | amun in the House of Osiris |
| Title(s) | [B] /// pr.w-hd m t; hw.t R ^c -ms-sw mr.y-Imn m pr Wsr |
| Date | 19th Dynasty, <i>temp</i> . Ramesses 11 or later. |
| Items | IV. Stelae |
| | 1. Present location unknown—seen by Lepsius at Massara's |
| | in Cairo, on 07.11 1842 |
| Bibliography | РМ III/2, 748–749; L <i>D Text</i> , I, 17. |
| [469] | Swtw ? |
| Title(s) | ? |
| Date | Ramesside. |
| Items | IV. stelae |
| | 1. Cairo, Egyptian Museum TN 14.3.25.6 |
| Bibliography | Radwan (1987), 226, pl. 5. |
| [470] | <i>Sb</i> ; Overseer of Works |
| Title(s) | [C] sš nsw |
| | $[\mathbf{D}] im.y-r \ k_3.t$ |
| Date | 19th Dynasty. |
| Items | II. Statues |
| | 1. Munich, Staatliches Museum Ägyptischer Kunst Gl. wAF |
| D'h l' | |
| ыбподгарпу | РМ 111/2, 729; <i>PN</i> 1, 303.9; Löhr/Müller (1972), 80–81, cat. 71, pl. 43. |
| [471] | <i>Sb;</i> Scribe of Divine Offerings of the House of Ptah |
| Title(s) | [A] $w^{c} i kr [hr] bi.t=f \blacklozenge hs.y^{c} n.y Pth nb M3^{c}.t$ |
| (-) | [C] sš pr-hd n.y nb M₃^c.t ♦ sš n.y pr.wy-hd n.y Pth ♦ sš htp.w-ntr n.w pr Pth |

| Date Items Bibliography | Late 18th/early 19th Dynasty. IV. Stelae 1. Berlin, Ägyptisches Museum 7315 PM III/2, 734; <i>PN</i> I, 303.9; Roeder (1924), 172–173. |
|--|--|
| [472] Title(s) Date Items Bibliography | Sbk-msi(.w) Scribe of the West of [the Aten] [C] sš n.y t; imn.tyt [n.y Itn] Late 18th Dynasty, temp. Tutankhamun. I. Reliefs 1. Bologna, Museo Civico Archeologico EG 1893 PN I, 304.13; Bresciani (1975), 42–43, pl. 18; Curto (1961), 86, no. 59, pl. 35. |
| [473] Title(s) Date Items Bibliography | Sbk-htp(.w) Guardian of the Temple of Thutmosis I [A] hs.y n.y ntr nfr [B] szw(.ty) '; n.y hz.ty ◆ szw.ty n.y pr ';-hpr-k;-R' Late 18th Dynasty, temp. Amenhotep 111. IV. Stelae 1. Florence, Museo Egizio 2589 PM 111/2, 740; PN 1, 305.6; Urk IV, 129, no. 50; Gessler-Löhr (2007a), 87 n. 44; Bryan (1990), 74–75; Bosticco (1965), 29–31, no. 22, fig. 22. |
| [474] Title(s) | Skħ Mayor of Memphis [A] ir.ty n.y nsw m t; pn r dr=f ◆ im.y-ib n.y Hr m Inb.w-ħd ◆ wħm.w nsw ◆ [nb] mr.wt ħr bỉ.t=f nfr.w ◆ nb ħs.wt ħr mdw.t r=f [B] ħ:ty-c n.y Mn-nfr |
| Date Items Bibliography | Late 18th Dynasty, <i>temp</i>. Tutankhamun–Ay[–Horemheb?] I. Reliefs 1. Vienna, Kunsthistorisches Museum Äs 5816 2. Leipzig, Ägyptisches Museum Georg Steindorff ÄMUL 1827 PM 111/2, 761; PN I, 321.9; Herzberg (2016), 47–52, figs. 7–8; Gessler-Löhr (1997), 57–58, pl. 10; Satzinger (1994), 86–87, fig. 58; Reinisch (1865), 256, no. 21, pl. 39D; Von Bergmann/De- |
| [475] Title(s) | dekind (1894), 36, no. 8. Swty Head of Sailors of Maat [E] hr.y nfw.w n.w M3 ^c .t |

| Date Items Bibliography | 19th Dynasty, <i>temp</i> . Ramesses II, after year 30. IV. Stelae 1. Cairo, Egyptian Museum JE 8781 = TN 14.3.25.6 PM III/2, 737; <i>PN</i> I, 321.17; Pasquali (2017), 568; Gaballa (1979a), 42–44, fig. 1, pl. 1. |
|------------------------------------|---|
| [476] Title(s) Date Items | K3.y Head of Door Keepers of the Residence [B] hr.y 3 ♦ hr.y wn.w n.y hnw Ramesside. v. Burial equipment 1. Cairo, Egyptian Museum JE 20197–20199 = CG 4221–4224 —three faience canopic jars with lids |
| Comments | According to the <i>Journal d'Entrée</i> , a fourth jar was found, bro- ken. |
| Bibliography | PM 111/2, 771; <i>PN</i> 1, 341.19; Pasquali (2017), 572; Reisner (1967), 154–158, pls 33–34. |
| [477] | <i>Km</i> Sectional Chief of the New Poultry-yards of [the Temple of] Ptah |
| Title(s) | [B] '; n.y k'h n.y t; mnl.wt n.y Pth |
| Date | Ramesside. |
| Items | ıv. Stelae |
| | 1. Berlin, Ägyptisches Museum 7289 |
| Bibliography | PM 111/2, 733; PN 1, 344.28; Roeder (1924), 164–165. |
| [478] | <i>K</i> ₃ s ₃ Guardian of the Stone Door |
| Title(s) | [B] <i>ir.y-</i>³; <i>n.y</i> pr ³; <i>.w.s.</i> ♦ <i>ir.y-</i>³; <i>n.y</i> p³ sb³; <i>n.y inr</i> ♦ s³w.ty <i>n.y</i> p³ sb³; <i>n.y inr</i> |
| Date | 19th Dynasty. |
| Items | ıv. Stelae |
| | Cairo, Egyptian Museum JE 8778—triangular stela v. Burial equipment |
| | Cairo, Egyptian Museum JE 6499 = CG 47618 |
| Bibliography | PM 111/2, 737; <i>PN</i> 1, 348.13; Pasquali (2017), 568, with n. 32; Bakry (1962), 10–14, pls 2–3. |
| [479] Title(s) | K353 General of the Army [C] sš nsw ♦ sš nsw wr n.y nb t3.wy ♦ sš nsw m3^c mr.y=f [F] im.y-r mš^c ♦ im.y-r mš^c wr ♦ im.y-r mš^c wr n.y nb t3.wy ♦ im.y-r mš^c n.y nb t3.wy |

| Date | Early 19th Dynasty, <i>temp</i> . Ramesses 1–Seti 1. |
|--------------|---|
| Items | IV. Stelae |
| | 1. Marseille, Musée de la Vieille Charité 240–243—four ste- lae |
| | v. Burial equipment |
| | 1. Marseille, Musée de la Vieille Charité 369/1–369/3—three |
| | shabtis |
| | 2. Paris, "Emmacha" collection—shabti |
| | 3. London, British Museum EA 33957—shabti |
| | London, British Museum EA 22932–22934—three calcite |
| | canopic jars (a fouth one lost) |
| | 5. Moscow, The Pushkin State Museum of Fine Arts I 1a 1711 |
| | (?) |
| | VIII. Extra-sepulchral |
| | 1. Hannover, Museum August-Kestner 1935.200.196 (sand- |
| | stone; from Upper Egypt?) |
| | 2. Private collection—shabti (sandstone) |
| | 3. Private collection—votive shabti (sandstone), probably |
| | from Giza of Saqqara (Rosetau) |
| Bibliography | PM 111/2, 745; PN I, 348.13; Warmenbol (2019); Calmettes/Farout |
| | (2019); Taylor (2010), 120–121, cat. 52–53 (Marseille inv. nos 240, |
| | 242); Nelson/Piérini (1978), 72, figs 300–303; Berlandini (1977), |
| | 38–44, pls 7–14; Maspero (1889), 25–27 [40–43]; Naville (1880). |
| | |
| [480] | <i>T₃-y₃</i> Overseer of the Builders of the King |
| Title(s) | [A] hs.y n Wnn-nfr |
| | [D] im.y-r kd.w n.w p; pr-'; `.w.s. |
| Date | Early 19th Dynasty, <i>temp</i> . Seti 1–Ramsesses 11. |
| Items | 111. Architectural elements |
| | 1. Paris, Musée du Louvre D 20 = N 361—pyramidion |
| Bibliography | PM III/2, 770; PN I, 140.9; Rammant-Peeters (1983), 58–59, doc. |
| | 54; Berlandini (1977), 32, n. 2. |
| | |
| [481] | <i>Tn</i> ; Scribe of the Army of the King |
| Title(s) | [C] sš ms ^c n.y nb t ² .wy |
| Date | Ramesside. |
| Items | v11. Varia |
| | 1. Berlin, Ägyptisches Museum 8042—palette |
| Bibliography | рм III/2, 773; Roeder (1924), 304. |
| | |

| [482] Title(s) | Tnr (Tl) Scribe of Forms [D] sš kd.wt |
|-------------------|---|
| Date | 18th Dynasty, <i>temp</i> . Thutmosis IV/Amenhotep III. |
| Items Comments | IV. Stelae 1. Cairo, Egyptian Museum JE 18924 = TN 20.1.21.3 A shabti held in a private collection in Leiden is also inscribed for a <i>sš kd.wt</i> named Tnr/Tl : Handoussa (1981). |
| Bibliography | <i>PN</i> I, 381.18; Metawi (2018). |
| [483] Title(s) | Tnr (Tl) Mayor of Memphis [A] ir.y-p ^c .t h3.ty- ^c ◆ smr ^c 3 n.y mr.wt [B] mn ^c msw nsw.t ◆ h3.ty- ^c n.y Mn-nfr |
| Date | 18th Dynasty, <i>temp</i> . Amenhotep 111. |
| Items | Statues Leiden, Rijksmuseum van Oudheden AST 15—sah statue Leiden, Rijksmuseum van Oudheden AST 14—sah statue of Ipay, wife of Tjel |
| | v. Burial equipment |
| | 1. Vatican, Museo Gregoriano Egizio 19163—model sar- cophagus |
| | 2. Vatican, Museo Gregoriano Egizio 19163–19164—two shabtis |
| | 3. Private collection, Russia—shabti |
| | 4. Present location unknown—shabti |
| Bibliography | <i>PN</i> I, 381.18; Giovetti/Picchi (2015), cat. v.33 (Tjel); Gessler-Löhr (1997), 38–51, pls 3–5, 7; Grenier (1996), 92–94, no. 132, pls 58; no. 131, pl. 57; Aubert/Aubert (1974), 69, no. 385; Boeser (1912), 12, no. 29, pl. 11; 13, no. 30, pl. 11. |
| [484] | <i>Tti</i> Mayor of 'Anu |
| Title(s) | $[\mathbf{B}] h_2.ty-`n.y`n.t$ |
| Date | Ramesside. |
| Items | v. Burial equipment 2. Berlin, Ägyptisches Museum 7171—canopic jar |
| Comments | 3. Berlin, Ägyptisches Museum 7173—canopic jar Gauthier (1925–1931), I, 151: <i>n</i> .t is a village in the southern district of the Memphite nome. |
| Bibliography | РМ III/2, 773; <i>PN</i> I, 384.4; Müller (1974), 187. |

| [485] Title(s) Date Items Bibliography | <i>T</i>3y ? Iate 18th/early 19th Dynasty. II. Statues Cairo, Egyptian Museum JE 19181 = CG 628—dyad, now on display in the Alexandria National Museum PM 111/2, 726; <i>PN</i> I, 388.11; Pasquali (2017), 572; Borchardt (1925), 175–176, pl. 115. |
|--|--|
| [486] | <u><i>Tt</i></u> Steward in the House of Ay |
| Title(s) | [B] <i>im.y-r pr m pr Hpr-hpr.w-R^c iri-M</i> 3 ^c .t |
| | $[C] sš nsw m3^{c} mr.y=f$ |
| Date | Late 18th Dynasty. |
| Items | IV. Stelae |
| | 1. London, British Museum EA 211 |
| Bibliography | РМ 111/2, 742; <i>PN</i> 1, 395.22; <i>Urk</i> . IV., 2111, по. 821; <i>НТВМ</i> 7, pl. 35; |
| 817 | Gessler-Löhr (2012), 176, no. 10, fig. 5. |
| | |
| [487] | <i>Dhw.ty</i> General |
| Title(s) | [A] $im.y.ib$ '; n.y nb t; wy \blacklozenge ir.y-p'.t h; ty-' \blacklozenge ir.ty nsw \blacklozenge mh-ib '; |
| 1110(0) | [11] andy as ying its symplet any placing of any hard indication y n.y nb t3.wy ♦ mh-ib mnh n.y nb t3.wy ♦ mh-ib n.y nsw m t3 ntr ♦ mh-ib n.y nsw hr h3s.t nb.t ♦ mh wd3w m hsbd hd-nbw ♦ rh nsw ♦ hs.y n.y ntr nfr ♦ /// iw.w hr.yw ib n.w w3d-wr [B] im.y-r h3s.t ♦ im.y-r h3s.t mh.tyt ♦ im.y-r 3 n.y h3s.t mht.t [C] sš ♦ sš nsw ♦ sš nsw m3° mr.y=f [E] it-ntr mr.y ntr [F] im.y-r iw^c.yt ♦ im.y-r mš^c ♦ šms.w nb=f ♦ šms.w nsw hr h3s.t nb.t ♦ kny |
| Date | 18th Dynasty, <i>temp</i> . Thutmosis 111. |
| Items | II. Statues |
| | London, British Museum EA 69863—lower half of a scribe's statuette, granite |
| | v. Burial equipment |
| | 1. London, British Museum EA 71492—gold finger-ring |
| | 2. Florence, Museo Egizio 2207—canopic lid |
| | 3. Florence, Museo Egizio 2222–2225—canopic jars with lids |
| | 4. Turin, Museo Egizio cat. 3225—small bag-shaped oint- ment jar |
| | 5. Turin, Museo Egizio cat. 3226—large bag-shaped oint- ment jar with lid |

- 6. Turin, Museo Egizio cat. 3227—two-handled ointment jar with lid
- 7. Turin, Museo Egizio cat. 3228—jug-shaped ointment jar
- 8. Paris, Musée du Louvre N 1127 = Drovetti no. 238—twohandled ointment jar
- **9.** Leiden, Rijksmuseum van Oudheden AAL 37—jugshaped ointment jar
- 10. Leiden, Rijksmuseum van Oudheden L.VIII.20—bagshaped ointment jar with lid
- 11. Leiden, Rijksmuseum van Oudheden AO 1a—heart scarab
- **12.** Darmstadt, Hessisches Landesmuseum Ae: 1,6—metal dagger with wood inlaid handle
- **13.** Paris, Musée du Louvre E 4886 = Anastasi no. 956—decorated bowl fragment
- 14. Paris, Musée du Louvre N 713 = Drovetti no. 260—decorated bowl
- **15.** Leiden, Rijksmuseum van Oudheden AO 2b—inscribed *msktw* bracelet
- **16.** Leiden, Rijksmuseum van Oudheden AO 1b—inlaid lotus clasp
- 17. Leiden, Rijksmuseum van Oudheden AO 3a—necklace, sixteen inlaid mandrake/persea-fruit pendants
- 18. London, British Museum EA 3076—nine inlaid mandrake/persea-fruit pendants
- 19. Florence, Museo Egizio 2929–2937, 2788—broad-collar elements, pendants and ring
- 20. Paris, Musée du Louvre AF 12653 = Drovetti no. 257 = N 1854—broad-collar elements, pendants
- **21.** Paris, Musée du Louvre AF 12654 = N 1854 = Drovetti no. 257 = AF 2799—broad-collar elements, pendants
- 22. Paris, Musée du Louvre AF 12655 = AF 2799 = N 1854 = Salt no. 991 = N 1859 = Drovetti no. 257 = N 1858—broad-collar elements, pendants
- **23.** Leiden, Rijksmuseum van Oudheden 341?, 347–349, 353, 131–133, 135, 137–138, 140, AO 4, 143–147—broad-collar elements, rings, and pendants
- 24. Paris, Musée du Louvre N 1852 = Drovetti no. 256—twostrand necklace with fish and lotus pendants
- **25.** Paris, Musée du Louvre N 1851—chain and "clasp" with three fish pendants

| 460 | CATALOGUE OF NEW KINGDOM TOMBS AT SAQQARA |
|---|---|
| | 26. Leiden, Rijksmuseum van Oudheden XLII 110—inscribed bag-shaped jar |
| | 27. Leiden, Rijksmuseum van Oudheden XLII 109—inscribed shoulder jar |
| | v11. Varia |
| | 1. Leiden, Rijksmuseum van Oudheden AD 39—palette |
| | 2. Turin, Museo Egizio cat. 6227—palette |
| | 3. Bologna, Museo Civico Archeologico EG 3136—inscribed scribe's palette |
| Bibliography | <i>PN</i> I, 407.13; Reeves (1993), 259–261; Lilyquist (1988), 5–68. |
| [488] | <i>Dhw.ty</i> Overseer of Cattle of Amun |
| Title(s) | $\begin{bmatrix} \mathbf{A} \end{bmatrix} hs.y \ n.y \ nb=f$ |
| | [B] <i>im.y-r ih.w n.w Imn</i> |
| Dete | [C] sš |
| Date | Late 18th / early 19th Dynasty. 1 v. Stelae |
| Items | Leiden, Rijksmuseum van Oudheden AP 56 |
| Bibliography | <i>PN</i> I, 407.13; Giovetti/Picchi (2015), cat. v.54; Affara (2010), 147– |
| bibliography | 157; Van Dijk (1990), 24; Boeser (1913), 11, no. 40, pl. 22. |
| | 137, van Dijk (1990), 24, Deeser (1915), 11, 110, 40, pr. 22. |
| [489] | <i>Dhw.ty-ms</i> (.w) Head of Guardians of the Gate in Memphis |
| Title(s) | $\begin{bmatrix} \mathbf{B} \end{bmatrix} hr.y s_3w.ty n.y s_b m Mn-nfr$ |
| Date | 18th Dynasty, <i>temp</i> . Amenhotep 111. |
| Items | IV. Stelae |
| | 1. London, British Museum EA 155 |
| Comments | The Field Museum, Chicago, holds a naos-shaped stela (acc. |
| | no. 257; cat. no. 31288) inscribed for a homonymous <i>s</i> ; <i>w</i> . <i>t</i> y and |
| | sȝw.ty n.y pȝ bʰ, temp. Amenhotep 111. |
| Bibliography | рм III/2, 742; <i>pn</i> I, 408.5; <i>нтвм</i> 8, 47–49, pl. 39. |
| [490] | |
| | <pre>Dhw.ty-ms(.w) Head of the Storeroom</pre> |
| Title(s) | [B] hr.y .t hnk.t |
| Title(s) Date | [B] hr.y .t hnk.t New Kingdom. |
| Title(s) | [B]hr.y `.t hnk.tNew Kingdom.IV. Stelae |
| Title(s) Date Items | [B] hr.y f. hnk.t New Kingdom. IV. Stelae Present location unknown |
| Title(s) Date | [B]hr.y `.t hnk.tNew Kingdom.IV. Stelae |
| Title(s) Date Items Bibliography | [B] hr.y ^c.t hnk.t New Kingdom. IV. Stelae 1. Present location unknown PM III/2, 749; PN I, 408.5. |
| Title(s) Date Items | [B] hr.y f. hnk.t New Kingdom. IV. Stelae Present location unknown |

| Date Items Comments Bibliography | Late 18th Dynasty, <i>temp</i> . Thutmosis IV–Amenhotep III. IV. Stelae 1. Florence, Museo Egizio 2565 Father of Ptahmose [412] and Meryptah [429]. All three are depicted on stela Leiden AP 11 + London UC 14463. Thutmosis and his son Ptahmose are both depicted on stela Florence 2565. <i>PN</i> I, 408.5; Gessler-Löhr (1995), 144–149, no. 5, pl. 6; Murnane (1994), 189; Bosticco (1965), 39–41, no. 33. |
|--|--|
| [492] | <u>D</u> hw.ty-ms(.w) Vizier |
| Title(s) | $\begin{bmatrix} \mathbf{A} \end{bmatrix} ir.y - p^r.t \blacklozenge h_3.ty^{-r}$ |
| | [B] <i>im.y-r niw.t tʒ.ty</i> ♦ sʒb [E] <i>it-ntr mr.y-ntr</i> ♦ r nhn ♦ hm-ntr n.y M3^c.t |
| Date | Early-mid 18th Dynasty, <i>temp</i> . Amenhotep 11. |
| Items | IV. Stelae |
| | Present location unknown |
| Bibliography | <i>PN</i> 1, 408.5; Gessler-Löhr (1995), 143, pl. 5b; Blackman (1917), 40– |
| | 41, pl. 10.2. |
| [493] Title(s) Date Items Comments | <i>Wsr-ḥȝ.t</i> One with Access to the Lords of Thinis/Abydos [E] ½(.w) n nb.w Tȝ-wr Late 18th Dynasty. II. Statues 1. Cairo, Egyptian Museum CG 457—socle of a wooden statue Possibly the same man as Userhat Hatiay, the late 18th / early |
| | 19th Dynasty chief sculptor. His brother is Sa (350/TPC). |
| Bibliography | PM V, 94 (as Abydos); <i>PN</i> I, 85.24; Pasquali (2017), 567, IM 6057; Mariette (1872), 26, pl. 77j. |
| [494] | <i>P3-sr</i> Chief of Provisioning Quarters |
| Title(s) | [B] $hr.y \delta n^c$ |
| Date | Mid-late 18th Dynasty, <i>temp</i> . Thutmosis IV–Amenhotep III. |
| Items | IV. Stelae |
| - | 1. Cairo, Egyptian Museum JE 15114 = CG 34038 |
| Bibliography | РМ V, 59 (as Abydos); <i>PN</i> I, 117.12–13; Pasquali (2017), 570. |
| [495] Title(s) Date | <i>Nfr-ḥr</i> Guardian of the Troops of Ptah (?) <i>"gardien des troupeaux de Ptah"</i> 19th Dynasty. |

| Items | IV. Stelae |
|-------------------|---|
| | 1. Cairo, Egyptian Museum JE 18923 |
| Bibliography | Pasquali (2017), 571. |
| [496] | <i>Sn.t-rwiw</i> Royal Nurse |
| [490] Title(s) | [A] hs.yt n Mw.t nb.t p.t |
| The (3) | $\begin{bmatrix} \mathbf{B} \end{bmatrix} mn^c.t nsw.t$ |
| Date | Mid/late 18th Dynasty, <i>temp</i> . Thutmosis IV(–Amenhotep III?) |
| Items | IV. Stelae |
| | 1. Cairo, Egyptian Museum JE 20221 |
| Comments | The stela depicts <i>Sn.t-rwiw</i> breast-feeding prince <i>Imn-m-ip.t</i> , |
| | most likely a son of Amenhotep II. |
| Bibliography | Pasquali (2017), 573; Dodson (2014), 13; Dodson/Hilton (2004), |
| 817 | 137; Bryan (1991), 65–66, pl. 2 (figs 6a–b); Berlandini (1997), 101, |
| | 107, (n. 31), 110 (fig. 6). |
| | |
| [497] | <i>Twy</i> Scribe of the Altar of the King |
| Title(s) | $[A] \underline{t} y - hw hr wnm.y n.y nsw.t$ |
| | [B] <i>sš w<u>d</u>h.w n.y nb t3.wy</i> |
| Date | 19th Dynasty. |
| Items | v. Funerary equipment |
| | 1. Cairo, Egyptian Museum JE 4950–4953 = CG 47216, 47207, 47121, 47653 |
| Comments | The items were initially published as deriving from Abydos. |
| Bibliography | Pasquali (2017), 574; Newberry (1937–1957), pls 19, 21, 27; Mari- |
| 017 | ette (1880), 70–71, no. 434. |
| | |
| [498] | Wsr-m3 ^c .t-R ^c -m-ḥb/Ḫ ^c ? |
| Title(s) | ? |
| Date | 19th Dynasty. |
| Items | 111. Architectural elements |
| | 1. Cairo, Egyptian Museum TN 6.11.26.1–2—two door jambs |
| Bibliography | Pasquali (2017), 575; Mariette (1864), 248–249, nos 62, 65. |
| | |
| [499] | <i>Dhw.ty</i> Scribe of Forms of the King |
| Title(s) | [D] sš kd n.y nb t3.wy |
| Date | Mid-18th Dynasty, <i>temp</i> . Thutmosis 111. |
| Items | VII. Varia |
| | 1. Cairo, Egyptian Museum JE 95539 = CG 69023—wooden scribe's palette |

| Comments Bibliography | Thought to have been found at Abydos. Djehuty is the father of the Scribe of Forms of the temple of Re <i>Mn.w-nht</i> [426]. <i>PN</i> I, 407.13; Pasquali (2017), 567, IM 6022; Raue (1999), 199–200; Mariette (1880), 584, no. 1486. |
|--------------------------|---|
| [500] | H ^c (<i>i</i>)- <i>m</i> - <i>p.t</i> Wab Priest of the Front of Ptah |
| | [D] ^c k.w m hw.t-nbw m pr Pth |
| ., | [E] w b n.y h.t Pth |
| Date | 19th/20th Dynasty. |
| Items | ıv. Stelae |
| Bibliography | 1. Paris, Musée du Louvre C 91 = N 242 = N 3937 (faience) <i>PN</i> 1, 263.22; Raven (2020b), 1311–1312; Staring (2016b), 347, 348, 365–366, table 1; Caubet/Bonnefois (2005), 88, cat. no. 246. |
| [501] | <i>'n-<u>h</u>r-iȝw.t=f</i> Royal Scribe of the King |
| Title(s) | [C] sš nsw.t n.y nb t3.wy |
| Date | 19th Dynasty, temp. Ramesses 11. |
| Items | II. Statues |
| | 1. Leiden, Rijksmuseum van Oudheden L.X.1 |
| Bibliography | <i>PN</i> 1, 61.29; Boeser (1912), 17, pl. 9, 16. |

Above Abusir Village: Tombs

| 502/AVV Tomb Title(s) Date Comments | <i>P3-n-'Imn</i> Overseer of Embalmers? SCA expedition, 2000 [E] <i>im.y-r3 wt.w</i> (?) 19th Dynasty, <i>temp</i>. Ramesses II. The title(s) of the tomb owner is/are not mentioned in the tomb's publication; only preliminary notes and tomb-plan have been published. A full publication by the sCA expedition is forthcoming. |
|---|---|
| Bibliography | One inscription mentions a number of officials (left doorjamb to entrance of tomb): sd3.wty ntr n.y pr.wy-nfr nb mhy.t Hsy; hm-ntr n.y hw.t-Pth Imn-m-hb m3^c-hrw; hm-ntr B3st.t Š3y m3^c-hrw; ir(i) n.y nb.t-pr Kwy. Say might be the same man as the son of the High Priest of Ptah, Ptahemhat-Ty [408]. Unpublished |
| 503/AAV Tomb Title(s) Date Bibliography | <i>Nht-Mn(.w)</i> Royal Messenger to All Foreign LandsSCA expedition, 1993[B] <i>wpw.ty nsw r h3s.t nb.t</i> [F] <i>im.y-r ssm.wt</i> \blacklozenge <i>ktn tp.y n.y hm=f (?)</i> 19th Dynasty, <i>temp.</i> Ramesses II. <i>PN</i> I, 210.17; Daoud et al. (2016); Daoud (2011), 7–9; Youssef(2011), 84–89; <i>EA</i> 3 (1993), 44 with fig. in 'Notes and News fromEgypt'; Willeitner (1993), 258. |

Bibliography

- Abbey, E. (2015), "Temporality and the Boundary Between Present and Future", in: Simão, L.M., Guimarães, D.S., Valsiner, J. (eds), *Temporality: Culture in the Flow of Human Experience*, Charlotte: Information Age Pub., 41–54.
- Abdalaal, A.M. (2008), "Three Unpublished Stelae from the Egyptian Museum, Cairo", in: Hawass, Z.A., Daoud. K.A., Abd El-Fattah, S. (eds), *The Realm of the Pharaohs: Essays in Honor of Tohfa Handoussa*, CASAE 37, Cairo: SCA, 45–55.

Abdel-Aal, S.S. (2000), "A Memphite Family from the Ramesside Period", MDAIK 56: 1-4.

- Abdel-Aal, S.S. (2009), "Some Blocks Belonging to the Tias from Kafr el-Gebel", in: Rößler-Köhler, U., Tawfik, T. (eds), *Die ihr vorbeigehen werdet … Wenn Gräber, Tempel und Statuen sprechen: Gedenkschrift für Prof. Dr. Sayed Tawfik Ahmed*, SDAIK 16, Berlin: De Gruyter, 1–4.
- Abdel-Aal, S.S., Bács, T. (forthcoming), *The Ramesside Monuments of Kafr el-Gabal: A Contribution to the History of the Giza Area in the New Kingdom.*
- Abd el-Raziq, M., Krekeler, A. (1986), "1. Vorbericht über die Arbeiten des Ägyptischen Antikendienstes im nördlichen Teti-Friedhof in Saqqara im Jahre 1986", *MDAIK* 43: 215–223.
- Abolataa, M. (2008), "An Unpublished Stela from Saqqara", in: Hawass, Z.A., Daoud. K.A., Abd El-Fattah, S. (eds), *The Realm of the Pharaohs: Essays in Honor of Tohfa Handoussa*, CASAE 37, Cairo: SCA, 41–44.
- Abou-Ghazi, D. (1987), "The Field of Egypt Antiquities Service in Memphis and Saqqarah", *ASAE* 66: 1–73.
- Affara, M. (2010), "A New Kingdom Stela in the National Museum of Antiquities, Leiden", *JARCE* 46: 147–157.
- Albrecht, J., Degelmann, C., Gasparini, V., Gordon, R., Patzelt, M., Petridou, G., Raja, R., Rieger, A.-K., Rüpke, J., Sippel, B., Rubens Urciuoli E., and Weiss, L. (2018), "Religion in the Making: The Lived Ancient Religion Approach", *Religion* 48/4: 568–593. https:// doi.org/10.1080/0048721X.2018.1450305.
- Alonso, G., Medici, M. (2014), Unesco Culture for Development Indicators: Methodology Manual, Paris: UNESCO.
- Al-Tayeb, H. (2015), "The False-door of Rashepses from Saqqara LS 16 (QS 902)", in: Legros. R. (ed.), *Cinquante ans d'eternité: Jubilé de la Mission archéologique française de Saqqâra*, Mission archeologique de Saqqarah v, Cairo: 1FAO, 239–248.
- Altenmüller, H., Moussa, A.M. (1974), "Eine wiederentdeckte Statue des Vezirs Rahotep", MDAIK 30: 1–14.
- Amer, A.A.M.A. (2000), "The Scholar-scribe Amenwahsu and His Family", *ZÄS* 127:1–5.
- Angenot, V. (2008), "A Horizon of Aten in Memphis?", JSSEA 35: 7-26.

- Anonymous (1899), Ausführliches Verzeichnis der Ägyptischen Altertümer und Gipsabgüsse der königlichen Museen zu Berlin, 2, Berlin: W. Spemann.
- Anthes, R. (1936), "Die hohen Beamten names Ptahmose in der 18. Dynastie", *ZÄS* 72: 60–68.
- Anthes, R. (1940), "Das Bild einer Gerichtsverhandlung und das Grab des Mes aus Sakkara", *MDAIK* 9: 91–119.
- Anthes, R. (1965), *Mit Rahineh 1956*, Museum Monographs, Philadelphia: University Museum.
- Antrop, M. (2007), *Perspectieven op het landschap: Achtergronden om landschappen te lezen en te begrijpen*, Ghent: Academia Press.
- Appadurai, A. (1986), "Introduction: Commodities and the Politics of Value", in: Appadurai, A. (ed.), *The Social Life of Things: Commodities in Cultural Perspective*, Cambridge: Cambridge University Press, 3–63.
- Arnst, C.-B. (1989), "Das Inselheiligtum im Gartenteich: zu einer Bestattungsszene in Privatgräbern des Neuen Reiches", *AoF* 16/2: 203–215.
- Assem, R. (2006), "Stela of Ameneminet (TN. 10/6/24/8)", MDAIK 62: 63-66.
- Assem, R. (2012a), "Hathor's Cult in Memphis", in: Evans, L. (ed.), Ancient Memphis 'Enduring is the Perfection': Proceedings of the International Conference Held at Macquarie University, Sydney on August 14–15, 2008, OLA 214, Leuven: Peeters, 9–26.
- Assem, R. (2012b), "Stela JE 34542, Cairo Museum", JARCE 48: 185-190.
- Assmann, J. (1969), Liturgische Lieder an den Sonnengott: Untersuchungen zur altägyptischen Hymnik 1, Berlin: B. Hessling.
- Assmann, J. (1987), "Sepulkrale Selbstthematisierung im alten Agypten", in: Hahn, A., Knapp, V. (eds), *Selbstthematisierung und Selbstzeugnis: Bekenntnis und Geständnis*, Frankfurt: Suhrkamp, 208–232
- Assmann, J. (2005), *Death and Salvation in Ancient Egypt*, Ithaca: Cornell University Press.
- Aston, B.G. (1988), "The Pottery, 1987–8", in: Martin, G.T., Raven, M.J., Greene Aston, B., Van Dijk, J., "The Tomb of Maya and Meryt: Preliminary Report on the Saqqâra Excavations, 1987–8", *JEA* 74: 1–14.
- Atkinson, D. (2005), *Cultural Geography: A Critical Dictionary of Key Concepts*, London: Tauris.
- Aubert, J.-F., Aubert, L. (1974), Statuettes Égyptiennes: Chouabtis, ouchebtis, Paris: Maisonneuve.
- Auenmüller, J.S.G. (2013), Die Territorialität der Ägyptischen Elite(n) des Neuen Reiches. Eine Studie zu Raum und räumlichen Relationen im textlichen Diskurs, anhand prosopografischer Daten und im archäologischen Record, PhD thesis, Freie Universität Berlin, Berlin.
- Ayers, N. (2020), "New Kingdom Intrusive Burials at Saqqara: Cultural Complexity in Material and Practice", Paper at *The 71st American Research Center in Egypt Annual Meeting*, Toronto (online), 05.04.2020.

- Bács, T. (2018), "Tombs and Their Owners: Art and Identity in Late Ramesside Thebes", in: Kubisch, S., Rummel, U. (eds), *The Ramesside Period in Egypt: Studies into Cultural and Historical Processes of the 19th and 20th Dynasties*, Berlin: De Gruyter, 15–32.
- Bács, T. (2019), "Early Ramesside Royalty at Rosetau", Saqqara Newsletter 17: 32-45.
- Badawi, A.M. (1943), "Die neue historische Stele Amenophis' II.", ASAE 42: 1-23
- Badawi, A. (1944), "Zwei Denkmäler der grossen Gaugrafen von Memphis Amenophis *Hwjj*", *ASAE* 44: 181–206.
- Badawi, A. (1948), Memphis als zweite Landeshauptstadt im Neuen Reich, Cairo: IFAO.
- Baer, W. (1976), "On the Death of Cities", The Public Interest, Fall: 3-19.
- Bakry, H.S.K. (1958), "The stela of Nfr-Shrw, Artisan of Ptah at Saqqarah", ASAE 55: 67–71.
- Bakry, H.S.K. (1962), "Two New Kingdom Stelae", ASAE 57: 9-14.
- Barbotin, C. (1999), "Catalogue des œuvres exposées", in: Barbotin, C., Leblanc, C. (eds), Les monuments d'éternité de Ramsès 11: Nouvelles fouilles thébaines, Paris: Réunion des Musées Nationaux, 20–48.
- Barbotin, C. (2005), La voix des hiéroglyphes: Promenade au Département des antiquités égyptiennes du musée du Louvre, Paris: Musée du Louvre.
- Bareš, L., Bárta, M., Smoláriková, K., Strouhal, E. (2003), "Abusir-Spring 2002: Preliminary Report", 147–159.
- Barsanti, A. (1914), "Un monument du culte de Teti", ASAE 13: 255-256.
- Bárta, M. (2013), "In Mud Forgotten: Old Kingdom Palaeoecological Evidence from Abusir", *Studia Quaternia* 30/2: 75–82.
- Bárta, M., Varadzin, L., Janák, J., Mynářová, J. (2018), "The Temple of Ramesses 11 in Abusir", *EA* 52: 10–14.
- Barwik, M. (2007), "Overseer of the Treasury Tia at Deir el-Bahari", Memnonia 18: 67-70.
- Baud, M., Drioton, É. (1928), Le tombeau de Roÿ (tombeau no. 255), Cairo: IFAO.
- Bělohoubková, D., Pieke, G., Staring, N. (2021), "Continuity, Discontinuity and Change in Non-royal Tombs at Memphis, Amarna, and Thebes: Towards a Synthesis", in: Coppens, F. (ed.), *Continuity, Discontinuity and Change: Perspectives from the New Kingdom to the Roman Era*, Prague: Charles University, Faculty of Arts, 193–207.
- Bender, B. (1993), Landscape: Politics and Perspectives, Providence: Berg.
- Bergson, H. (2013 [1910]), *Time and Free Will: An Essay on the Immediate Data of Consciousness*, London: Routledge.
- Berlandini-Grenier, J. (1973), La Nécropole Memphite du Nouvel Empire: de l'époque postamarnienne à la fin de la xix^e dyn., Unpublished PhD thesis, Sorbonne Unversité, Paris.
- Berlandini-Grenier, J. (1974), "Le dignitaire Ramsès-em-per-Rê", BIFAO 74: 1-19.
- Berlandini-Grenier, J. (1976), "Varia Memphitica I (I)", BIFAO 76: 301–316.
- Berlandini, J. (1977), "Varia Memphitica II (II-III)", BIFAO 77: 29-44.

- Berlandini, J. (1978), "La pyramide "ruinée" de Saqqara-Nord et Menkauhor", *BSFE* 83: 24–35.
- Berlandini, J. (1979), "Varia Memphitica III: Le général Ramsès-nakht", *BIFAO* 79: 249–265.
- Berlandini, J. (1981), "Varia Memphitica IV: Un monument d'Imeneminet/Iny à Hathor", *BIFAO* 81: 9–20.
- Berlandini, J. (1982), "Varia Memphitica v: Monuments de la chapelle funéraire du gouverneur Ptahmès", *BIFAO* 82: 85–103.
- Berlandini, J. (1985), "Varia Memphitica VI: La stèle de Parâherounemyef", *BIFAO* 85: 41–62.
- Berlandini, J. (1988), "Contribution à l'étude du pilier-djed memphite", in: Zivie, A.-P. (ed.), Memphis et ses necropoles au Nouvel Empire: Nouvelles données, nouvelles questions. Actes du Colloque International CNRS, Paris, 9 au 11 octobre 1986, Paris: CNRS, 23–33.
- Berlandini, J. (1997), "Contribution aux 'Princes du Nouvel Empire à Memphis': le prince Thoutmès, fils d'Amenhotep III. Le prince Senakhtenamon, fils de Ramsès II", in: Berger, C., Mathieu, B. (eds), Études sur l'Ancien Empire et la nécropole de Saqqâra dédiées à Jean-Philippe Lauer, Vol. 1, OM 9, Montpellier: Université Paul Valéry, 99–112.
- Berlandini-Keller, J. (2011), "Un secteur de Saqqâra prospecté avant Lepsius: Les stèles Perrot de Iourekhy et de Mentouy, musée Calvet, Avignon", EAO 62: 31–46.
- Bianchi, R.S. (2011), Ancient Egypt—Art and Magic: Treasures from the Fondation Gandur pour l'art. St. Petersburg, Fl.: Museum of Fine Arts.
- Bickel, S. (2002), "Aspects et fonctions de la déification d'Amenhotep III", *BIFAO* 102: 63–90.
- Bickel, S. (2016), "Konstruktion und Praxis einer Sakrallandschaft: das Beispiel Tal der Könige", in: Beck, S., Backes, B., Liao, I-T., Simon, H., Verbovsek, A. (eds), Gebauter Raum: Architektur—Landschaft—Mensch. Beiträge des fünften Münchner Arbeitskreises Junge Aegyptologie (MAJA 5), 12.12. bis 14.12.2014, Wiesbaden: Harrassowitz, 11–26.
- Bierbrier, M.L. (2000), "Pamerihu Finds a Home", GM 179: 7-8.
- Bierbrier, M.L. (2019), Who Was Who in Egyptology, 5th rev. ed., London: EES.
- Bietak, M. (1975), *Tell el-Daba'a* 11: *Der Fundort im Rahmen einer archäologisch-geographischen Untersuchung über das ägyptische Ostdelta*, Vienna: Verlag der Österreichischen Akademie der Wissenschaften.
- Binder, S. (2008), *The Gold of Honour in New Kingdom Egypt*, ACE Studies 8, Oxford: Aris & Phillips.
- Binder, S. (2014), "The Diary of Max Weidenbach in the South Australian Museum: A New Source on the Prussian Expedition to Egypt 1842–1845", *BACE* 35: 9–29.
- Binder, S., Ockinga, B.G. (2017), "The Diary of Max Weidenbach: Encounters with Scholars and Travellers during the Prussian Scientific Expedition to Egypt 1842–45", in:

Cooke, N., Daubney, V. (eds), *Lost and Found: Explorers, Diplomats and Artists in Egypt and the Near East*, Oxford: ASTENE and Archaeopress Publishing Ltd., 1–24.

- Binelli, M. (2012), *Detroit City is the Place to Be: The Afterlife of an American Metropolis*, New York: Metropolitan Books.
- Blackman, A.M. (1917), "The Nugent and Haggard Collections of Egyptian Antiquities", JEA 4: 39–47.
- Blackman, W.S. (2000 [1927]), *The Fellahin of Upper Egypt*, Cairo: American University in Cairo Press.
- Blok H.P. (1932), "Fünf Grabreliefs aus dem Neuen Reich", AcOr 10: 81-94.
- Blumenthal, E. (1997), "Grabrelief des Niai", in: Krauspe, R. (ed.), *Das ägyptische Museum der Universität Leipzig*, Mainz: Von Zabern, 96.
- Boeser, P.A.A. (1911), Beschrijving van de Egyptische verzameling in het Rijksmuseum van Oudheden te Leiden: De monumenten van het Nieuwe Rijk. Eerste afdeeling: Graven, The Hague: Nijhoff.
- Boeser, P.A.A. (1912), Beschrijving van de Egyptische verzameling in het Rijksmuseum van Oudheden te Leiden: De monumenten van het Nieuwe Rijk. Tweede afdeeling: Pyramiden, Lijkenvazenkist, Offertafels, Beelden, The Hague: Nijhoff.
- Boeser, P.A.A., (1913), Beschrijving van de Egyptische verzameling in het Rijksmuseum van Oudheden te Leiden: De monumenten van het Nieuwe Rijk. Derde afdeeling: Stèles, The Hague: Nijhoff.
- Bohleke, B. (1991), *The Overseers of Double Granaries of Upper and Lower Egypt in the Egyptian New Kingdom, 1570–1085 B.C.*, PhD thesis, Yale University, New Haven, Ann Arbor: UMI.
- Bohleke, B. (2002), "Amenemopet Panehsi, Direct Successor of the Chief Treasurer Maya", *JARCE* 39: 157–172.
- Bonomi, J. (1843), "On an Ancient Signet Ring of Gold", *Transaction of the Royal Society* of Literature of the United Kingdom ser. 2,1: 108–112.
- Borchardt, L. (1892), "Zur Baugeschichte der Stufenpyramide bei Sakkara", *ZÄS* 30: 87–94.
- Borchardt, L. (1897), *Die ägyptische Pflanzensäule: ein Kapitel zur Geschichte des Pflanzensnents*, Berlin: Ernst Wasmuth.
- Borchardt, L. (1925), *Statuen und Statuetten von Königen und Privatleuten im Museum von Kairo, Teil 2: Text und Tafeln zu Nr. 381–653*, CGC nos 1–1294, Berlin: Reichsdruckerei.
- Borchardt, L. (1930), *Statuen und Statuetten von Königen und Privatleuten im Museum von Kairo, Teil 3: Text und Tafeln zu Nr. 654–95*0. CGC nos 1–1294, Berlin: Reichsdruckerei.
- Borchardt, L. (1934), *Statuen und Statuetten von Königen und Privatleuten 4*, CGC nos 1– 1294, Berlin: Reichsdruckerei.

- Boreux, C. (1932), Musée du Louvre: département des antiquités égyptiennes. Guidecatalogue sommaire, Paris: Musées Nationaux.
- Borrego Gallardo, F.L. (2018), "Ankhtawy: Notes on Its Nature and Location Between the Old and New Kingdoms", *Isimu: Revista sobre Oriente Próximo y Egipto en la Antigüedad* 20–21: 479–532.
- Bosse-Griffiths, K. (1955), "The Memphite Stela of Merptah and Ptahmose", *JEA* 41: 56–63.
- Bosticco, S. (1965), *Museo Archeologico di Firenze: Le Stele Egiziane del Nuovo Regno*, Rome: Instituto Poligrafica dello Stato.
- Botti, G., Romanelli, P. (1951), *Le sculture del Museo Gregoriano Egizio*, Vatican City: Tipografia Poliglotta Vaticana.
- Bourriau, J. (1991), "Relations between Egypt and Kerma during the Middle and New Kingdoms", in: Davies, W.V. (ed.), *Egypt and Africa: Nubia from Prehistory to Islam*, London: British Museum Press, 129–144.
- Bourriau, J., Aston, D.A., Raven, M.J. (2005), *The Memphite Tomb of Horemheb, Commander-in-chief of Tut'ankhamūn, 111: The New Kingdom Pottery*, EES EM 71, London: EES.
- Bradley, R. (1993), Altering the Earth: The Origins of Monuments in Britain and Continental Europe, Edinburgh: Society of Antiquaries of Scotland.
- Braudel, (1949 [1976]), La Méditerranée et le monde méditerranéen à l'époque de Philippe II (3rd ed.), Paris: Erato.
- Bresciani, E. (1975), La collezione egizia nel Museo Civico di Bologna, Ravenna: Longo.
- Bresciani, E. (1988), *Tomba di Bakenrenef (L. 24): actività del Centiere Scuola 1985–1987,* Pisa: Giardini.
- Bresciani, E. (2013), "Girolamo Segato e l'esplorazione della piramide di Gioser a Saqqara (dicembre 1820–marzo 1821)", in: Betrò, M., Miniaci, G. (eds), *Talking along the Nile: Ippolito Rosellini, Travelers and Scholars of the 19th Century in Egypt. Proceedings of the International Conference Held on the Occasion of the Presentation of Progetto Rosellini. Pisa, June 14–16, 2012*, Pisa: Pisa University Press, 59–67.
- Brugsch, H. (1876), "Der Traum Königs Thutmes IV bei der Sphinx", zäs 14: 89–95.
- Brunton, G. (1937), Mostagedda and the Tasian Culture, London: Bernard Quaritch.
- Bryan, B.M. (1990), "Private Relief Sculpture Outside Thebes and Its Relationship to Theban Relief Sculpture", in: Berman, L.M. (ed.), *The Art of Amenhotep 111: Art Historical Analysis. Papers Presented at the International Symposium Held at The Cleveland Museum of Art, Cleveland, Ohio*, 20–21 November 1987, Cleveland: Cleveland Museum of Art; Indiana University Press, 65–81.
- Bryan, B. (1991), The Reign of Thutmose IV, Baltimore: Johns Hopkins University Press.
- Budge, E.A., Wallis (1893), A Catalogue of the Egyptian Collection in the Fitzwilliam Museum Cambridge, Cambridge: University Press.
- Budge, E.A., Wallis (1896), Some Account on the Collection of Egyptian Antiquities in the Possession of Lady Meux of Theobald's Park, Waltham Cross, London: Harrison.

- Budge, E.A., Wallis (1909), A Guide to the Egyptian Galleries (Sculpture) [of the] British Museum, London: British Museum.
- Budka, J. (2019a), "Re-awakening Osiris at Umm el-Qaab. New Evidence for Votive Offerings and Other Religious Practices", in: Staring, N., Twiston Davies, H., Weiss, L. (eds), *Perspectives on Lived Religion: Practices—Transmission—Landscape*, PALMA 21, Leiden: Sidestone Press, 15–25.
- Budka, J. (2019b), "Towards Middle Nile Biographies: The Munich University Attab to Ferka Survey Project", with contributions by G. d'Ercole, C. Geiger, V. Hinterhuber & M. Scheiblecker, Sudan & Nubia 23: 13–26.
- Budka, J. (2020), "Cultural Diversity in the Middle Nile: New Approaches Towards 'Contact Space Biographies'", PRJ 4: 20–23.
- Bunbury, J. (2019), *The Nile and Ancient Egypt: Changing Land- and Waterscapes, from the Neolithic to the Roman Era*, Cambridge: Cambridge University Press.
- Bunbury, J., Jeffreys, D. (2011), "Real and Literary Landscapes in Ancient Egypt", *CAJ* 21/1: 65–75.
- Bunbury, J., Tavares, A., Pennington, B., Gonçalves, P. (2017), "Development of the Memphite Floodplain Landscape and Settlement Symbiosis in the Egyptian Capital Zone", in: Willems, H., Dahms, J.-M. (eds), *Natural and Cultural Landscape in Egypt*, Bielefeld: Transcript, 71–96.
- Cahail, K. (2022), "May Your Sight be Open to Witness Osiris: The Interaction of Monument, Ritual and Landscape at Abydos from the First Intermediate Period to the New Kingdom", in: Weiss, L., Staring, N., Twiston Davies, H. (eds), *Perspectives of Lived Religion 2*, PALMA 27, Leiden: Sidestone Press, 125–138.
- Calmettes, M.-A., Farout, D. (2019), "Les stèles du général Kasa, un inconnu célèbre", *EAO* 92: 35–42.
- Caminos, R.A. (1954), *Late Egyptian Miscellanies*, BEStud 1, London: Geoffrey Cumberledge.
- Cannata, M. (2007), "Social Identity at the Anubieion: A Reanalysis", AJA 111/2: 223–240.

Capart, J. (1907), Une rue de tombeaux a Saqqara, Brussels: Vromant.

- Cardarelli, F. (1997), *Scientific Unit Conversion: A Practical Guide to Metrication*, London: Springer.
- Caro, R.A. (1974), *The Power Broker: Robert Moses and the Fall of New York*, New York: Knopf.
- Carpano, V. (1994), "Une collection particulière", BIFAO 94: 43-78.
- Casey, I. (1999), "Settlements at South Saqqara", EA 15: 24–25.
- Caubet, A., Pierrat Bonnefois, G. (2005), Faïences de l'antiquité: de l'Égypte à l'Iran, Paris: Musée du Louvre.
- Černy, J., Gardiner, A.H. (1957), Hieratic Ostraca, Oxford: Oxford University Press.
- Châban, M., Effendi (1901), "Un tombeau de la XIXe dynastie à El-Khawaled", *ASAE* 2: 137–140.

Christophe L.-A. (1956), "Quatre enquêtes ramessides", BIE 37: 5-37.

- Chrysikopoulos, V. "A l'aube de l'égyptologie hellénique et de la constitution des collections égyptiennes: des nouvelles découvertes sur Giovanni d'Anastasi et Tassos Néroutsos", in: Kousoulis, P., Lazaridis, N. (eds), *Proceedings of the Tenth International Congress of Egyptologists: University of the Aegean, Rhodes, 22–29 May 2008,* OLA 241, Leuven: Peeters, 1–16.
- Compton, W., Spiegelberg, W., Newberry, P.E. (1908), *Report on Some Excavations in the Theban Necropolis during the Winter of 1898–9*, London: Constable.
- Cooke, A. (2020), *The Architecture of Mastaba Tombs in the Unas Cemetery*, The Munro Archive Project: Studies on the Unas Cemetery in Saggara 1, Leiden: Sidestone Press.
- Cosgrove, D. (1994), "Cultural Geography", in: Johnston, R.J., Gregory, D., Smith, D.M. (eds), *The Dictionary of Human Geography* (3rd ed.), Oxford: Blackwell.
- Cornejo, C., Olivares, H. (2015), "Living and Observing. Two Modes of Understanding Time", in Simão, L.M., Guimarães, D.S., Valsiner, J. (eds), *Temporality: Culture in the Flow of Human Experience*, Charlotte: Information Age Publishers, 95–114.
- Crocker P. (1990), "The Egyptian Collection at Ancient Times House", in: Merrilees, R.M. (ed.), *Living with Egypt's Past in Australia*, Melbourne: Museum of Victoria, 65–70.
- Curto, S. (1961), *L'Egitto antico nelle collezioni dell'Italia settentrionale*, Bologna: Commune di Bologna.
- Čwiek, A. (2021), "Gisr el-Mudir: Past and Future", in: Bárta, M., Coppens, F., Krejčí, J. (eds), *Abusir and Saqqara in the Year 2020*, Prague: Faculty of Arts, Charles University, 31–46.
- Daoud, K. (1993), "An Early Ramesside Stela of a Chief of Hour Watchers in the Memphite Temple of Ptah", *JEA* 79: 261–265.
- Daoud, K. (1994), "Ramose, an Overseer of the Chamberlains at Memphis", *JEA* 80: 202–208.
- Daoud, K. (2011), "The Tomb of the Royal Envoy Nakht-Min", EA 38: 7-9.
- Daoud, K., Farag, S., Eyre, C. (2016), "Nakht-Min: Ramesses II's Charioteer and Envoy", *EA* 48: 9–13.
- Daressy, G. (1906), Statues de divinités, CGC nos 38001-39384, Cairo: IFAO.
- Daressy, G. (1920), "Stèle fragmentée d'Abousir", ASAE 19: 127-130.
- Davies, N. de G. (1903), *The Rock Tombs of El-Amarna. Part I.—The Tomb of Meryra*, ASE 13, London: EEF.
- Davies, N. de G. (1908a), *The Rock Tombs of El-Amarna. Part v.—Smaller Tombs and Boundary Stelae*, ASE 17, London: EEF.
- Davies, N. de G. (1908b), *The Rock Tombs of El-Amarna. Part VI.*—Tombs of Parennefer, *Tutu, and Aÿ*, ASE 18, London: EEF.
- Davies, N. de G. (1943), The Tomb of Rekh-mi-re^c at Thebes, РММА 11, New York: ММА.
- Davies, N. de G. (1948), *Seven Private Tombs at Kurnah*, Mond Excavations at Thebes 2, London: EES.

- De Certeau, M. (1984), *The Practice of Everyday Life* (transl. S. Rendall), Berkeley: University of California Press.
- Del Vesco, P., Greco, C., Müller, M., Staring, N., Weiss, L. (2019), "Current Research of the Leiden-Turin Archaeological Mission at Saqqara: A Preliminary Report on the 2018 Season", *RiME* 3: 1–25.
- Del Vesco, P., Greco, C., Soliman, D., Staring, N., Weiss, L. (2020), "The Leiden-Turin Archaeological Expedition to Saqqara: Preliminary Results of the 2019 Fieldwork Season", *RiME* 4: 62–93.
- De Meulenaere, H., (1960), "Les monuments du culte des rois Nectanébo", *CdÉ* 35 (69–70): 92–107.
- De Morgan, J. (1897), Carte de la nécropole Memphite: Dahchour, Sakkarah, Abou-Sir, Cairo: 1FAO.
- Den Doncker, A. (2012), "Theban Tomb Graffiti during the New Kingdom: Research on the Reception of Ancient Egyptian Images by Ancient Egyptians", in: Kothay, K.A. (ed.), Art and Society: Ancient and Modern Contexts of Egyptian Art. Proceedings of the International Conference Held at the Museum of Fine Arts, Budapest, 13–15 May 2010, Budapest: Museum of Fine Arts, 23–34.
- Der Manuelian, P. (1987), *Studies in the Reign of Amenophis II*, HÄB 26, Hildesheim: Gerstenberg.
- Der Manuelian, P. (2006), "A Re-examination of Reisner's Nucleus Cemetery Concept at Giza", in: Bárta, M. (ed.), *The Old Kingdom Art and Archaeology: Proceedings of the Conference Held in Prague, May 31–June 4, 2004. Preliminary Remarks on Cemetery G 2100*, Prague: Publishing House of the Academy of Sciences of the Czech Republic, 221–230.
- Der Manuelian, P. (2017), "Nel mezzo di un'era imperialista: una panoramica del regno di Amenofi II", in: Piacentini, P., Orsenigo, C. (eds), *Egitto: La straordinaria scoperta del Faraone Amenofi II*, Milan: 24 Ore Cultura, 27–37.
- De Rougé, E. (1863–1864), *Album photographique de la mission remplie en Égypte*, Paris: L. Samson.
- De Rougé, J. (1877), Inscriptions hiéroglyphiques copiées en Égypte pendant la mission scientifique de M. le vicomte Emmanuel de Rougé, Paris: Vieweg.
- Devauchelle, D. (1992), "Deux fragments memphites du Nouvel Empire", *RdE* 43: 203–204.
- Dewachter, M. (1985), "L'Égypte dans les musées, châteaux, bibliothèques et sociétés savantes de province", *BSFE* 103: 27–39.
- Díaz Iglesias-Llanos, L. (2017), Naref and Osiris Naref: A Study in Herakleopolitan Religious Traditions, zäs Beiheft 3, Berlin: De Gruyter.
- Dietler, M., Herbich, I. (1993), "Living on Luo Time: Reckoning with Sequence, Duration, History and Biography in a Rural African Society", *WA* 25/2: 248–260.
- Djuževa, O. (2000), "Das Grab des Generals Ameneminet in Saqqara", in: Bartá, M.,

Krejčí, J. (eds), *Abusir and Saqqara in the Year* 2000, Prague: Charles University, 77–98.

- Dobrev, V. (2004), "A New Necropolis from the New Kingdom at South Saqqara", in: Bárta, M. (ed.), *The Old Kingdom Art and Archaeology: Proceedings of the Conference Held in Prague, May 31–June 4, 2004*, Prague: Czech Institute of Egyptology, Faculty of Arts, Charles University, 127–131.
- Dobrev, V. (2006), "Old Kingdom Tombs at Tabbet el-Guesh (South Saqqara)", in: Bárta, M., Coppens, F., Krejčí, J. (eds), *Abusir and Saqqara in the Year 2005: Proceedings of the Conference Held in Prague (June 27–July 5, 2005)*, Prague: Czech Institute of Egyptology, Faculty of Arts, Charles University, 229–235.
- Dobrev, V. (2017), "A Necropolis from the First Intermediate Period at Tabbet el-Guesh (Saqqara South)", in: Bárta, M., Coppens, F., Krejčí, J. (eds), *Abusir and Saqqara in the Year 2015*, Prague: Faculty of Arts, Charles University, 53–61.
- Dobrev, V., Laville, D., Onézime, O. (2016), "Nouvelle découverte à Tabbet el-Guech (Saqqâra-sud): deux tombes de prêtres égyptiens de la VIe dynastie", *BIFAO* 115: 111–143.
- Dodson, A. (2002), "Review of: G.T. Martin, The Tomb of Tia and Tia: A Royal Monument of the Ramesside Period in the Memphite Necropolis [London, 1997]", *JEA* 88: 270–271.
- Dodson, A. (2014), *Amarna Sunrise: Egypt from Golden Age to Age of Heresy*, Cairo: AUC Press.
- Dodson, A. (2016), "Go West: On the Ancient Means of Approach to the Saqqara Necropolis", in: Price, C., Forshaw, R., Chamberlain, A., Nicholson, P.T. (eds), *Mummies, Magic, and Medicine in Ancient Egypt: Multidisciplinary Essays for Rosalie David*, Manchester: University Press, 3–18.
- Dodson, A. (2018), Amarna Sunset: Nefertiti, Tutankhamun, Ay, Horemheb, and the Egyptian Counter-Reformation, revised edition, Cairo: AUC Press.
- Dodson, A., Hilton, D. (2004), *The Complete Royal Families of Ancient Egypt*, London: Thames & Hudson.
- Dorman, P.F. (2003), "Family Burial and Commemoration in the Theban Necropolis", in: Strudwick, N., Taylor, J.H. (eds), *The Theban Necropolis: Past, Present and Future,* London: The British Museum Press, 30–41.
- Dorman, P.F., Bryan, B.M. (eds) (2007), *Sacred Space and Sacred Function in Ancient Thebes*, SAOC 61, Chicago: Oriental Institute of the University of Chicago.
- Drenkhahn, R. (1989), *Ägyptische Reliefs im Kestner-Museum Hannover*, Hannover: Kestner-Museum.
- Duell, P. (1938), *The Mastaba of Mereruka, Part 1: Chambers A 1–10, Plates 1–103*, The Saqqara Expedition, 01P 31, Chicago: The University of Chicago Press.
- Dunham, D. (1935), "Four New Kingdom Monuments in the Museum of Fine Arts, Boston", *JEA* 21: 147–151.

- Durand, M., Saragoza, F. (2002), Égypte, la trame de l'histoire: Textiles pharaoniques, coptes et islamiques, Paris: Somogy Éditions d'Art.
- Dyroff, K., Pörtner, B. (1904), Ägyptische Grabsteine und Denksteine aus süddeutschen Sammlungen 2: München, Strasbourg: Schlesier & Schweikhardt.
- Earl, E. (2010), *The Lake of Abusir, Northern Egypt*, Unpublished PhD thesis, Cambridge University, Cambridge.
- Eaton, K.J. (2006), "The Festivals of Osiris and Sokar in the Month of Khoiak: The Evidence from Nineteenth Dynasty Royal Monuments at Abydos", *SAK* 35: 75–101.
- Eaton, K. (2007), "Memorial Temples in the Sacred Landscape of Nineteenth Dynasty Abydos: An Overview of Processional Routes and Equipment", in: Hawass, Z.A., Richards, J.E. (eds), *The Archaeology and Art of Ancient Egypt: Essays in Honor of David B. O'Connor*, vol. 1, Cairo: SCA, 231–250.
- Edwards, I.E.S. (1986), "The Shetayet of Rosetau", in: Lesko, H. (ed.), *Egyptological Studies in Honor of Richard A. Parker: Presented on the Occasion of His* 78th Birthday December 10, 1983, Hanover, N.H.: University Press of New England, 27–36.

Eisinger, P. (2013), "Is Detroit Dead?", JUA 36/1: 1–12.

- Effland, A., Effland, U. (2010), ""Ritual Landscape" und "Sacred Space": überlegungen zu Kultausrichtung und Prozessionsachsen in Abydos", *MOSAIKjournal* 1: 127– 158.
- Effland, U., Budka, J., Effland, A. (2010), "Studien zum Osiriskult im Umm el-Qaab/Abydos: ein Vorbericht", *MDAIK* 66: 19–91.
- El-Aguizy, O. (2007a), "A Preliminary Report on Three Seasons of Excavations at Saqqara: 2005–2007", *BEM* 4: 41–50.
- El-Aguizy, O. (2007b), "Une nouvelle stèle-borne au nom de Djoser", BIFAO 107: 1-4.
- El-Aguizy, O. (2015), "Une stèle de famille à Saqqara: Reconsideration", *Nova Studia Aegyptiaca* 9: 1–16.
- El-Aguizy, O. (2017), "The Position of the Devéria Doorway", *Saqqara Newsletter* 15: 43–54.
- El-Aguizy, O. (2018), "The Khetem of Tjaru: New Evidence", NeHeT 6: 1-7.
- El-Aguizy, O. (2019), "À Saqqâra, la tombe de Iwerkhy, general de l'armée", *Les dossiers d'archéologie* 393: 64–67.
- El-Aguizy, O. (2020a), "The Tomb of the Army General *Twrkhy*: Genealogical Problems", *Saqqara Newsletter* 18: 42–51.
- El-Aguizy, O. (2020b), "The Discovery of the Tomb of the "Head of the Army Archives", Paser, at Saqqara: A Preliminary Report", in: Kamrin, J., Bárta, M., Ikram, S., Lehner, M., Megahed, M. (eds), *Guardian of Ancient Egypt: Studies in Honor of Zahi Hawass*, Vol. 1, Prague: Charles University, Faculty of Arts, 125–131.
- El-Aguizy, O. (2022), "Latest Discoveries at Saqqara", EA 60: 45–49.
- El-Daly, O. (2005), *Egyptology: The Missing Millennium. Ancient Egypt in Medieval Arabic Writings*, London: UCL.

- El-Ghandour (1997a), "Report on Work at Saqqara South of the New Kingdom Cemetery: Seasons 1994, 1996, 1997", *GM* 161: 5–25.
- El-Ghandour (1997b), "The Anthropoid Coffin of Senqed from Saqqara", in: Ockinga, B.G., *A Tomb from the Reign of Tutankhamun at Akhmim*, ACER 10, Warminster: Aris & Phillips, 49–53.
- El-Ghandour, M., Alexanian, N. (2005), "An Old Kingdom Cemetery in Southern Dahshur", *MDA1K* 61: 191–206.
- Elias, N. (1992), Time: An Essay, Oxford: Blackwell.
- El-Khouli, A., Kanawati, N. (1988), *Excavations at Saqqara North-West of Teti's Pyramid, Volume* 11, Sydney: The Ancient History Documentary Research Centre, Macquarie University.
- El-Sayed, R. (1982), "Au sujet du célèbre Amenhotep, grand intendant de Memphis", *ASAE* 68: 123–127.
- Erbkam, G.G. (1842–1843), *Tagebuch meiner egyptischen Reise*, https://www.deutschest extarchiv.de/book/show/erbkam_tagebucho1_1842 (Berlin-Brandenburgische Akademie der Wissenschaften).
- Erman, A. (1895), "Aus dem Grabe eines Hohenpriesters von Memphis", ZÄS 33: 18-24.
- Étienne, M. (2006), *Journey to the Afterlife: Egyptian Antiquities from the Louvre*, Sydney: Art Exhibitions Australia.
- Étienne, M. (2009), *Les Portes du Ciel: Visions du monde dans l'Égypte ancienne*, Paris: Musée du Louvre.
- Evetts, B.T.A. (ed.) (1895), *The Churches and Monasteries of Egypt and Some Neighbouring Countries, Attributed to Abû Sâlih, the Armenian*, Oxford: Clarendon Press.
- Eyre, C. (1996), "Hieratic Dockets on Pottery Vessels", in: Schneider, H.D., *The Memphite Tomb of Horemheb, Commander-in-Chief of Tuťankhamūn*, 11: *A Catalogue of the Finds*, EES EM 61, London: EES, 10–13.
- Fabretti, A., Rossi, F., Lanzone, R. (1882), *Regio Museo di Torino: Catalogo generale dei Musei di Antichità*, Turin: Stamperia Reale.
- Farout, D. (2007), "A Steward of the Ramesseum in Edfou? The Block Statue of Pashedu Son of Djeserka", *Memnonia* 18: 71–76.
- Firth, C.M., Gunn, B. (1926), *Teti Pyramid Cemeteries: Excavations at Saqqara*, Cairo: IFAO.
- Fischer, H.G. (1967), "Egyptian Art", in "Report of the Departments", *MMAB* 26/3: 62–64.
- Fontijn, D.R. (2002), Sacrificial Landscapes: Cultural Biographies of Persons, Objects and 'Natural' Places in the Bronze Age of the Southern Netherlands, c. 2300–600 BC, PhD thesis, Leiden University, Leiden.
- Fontijn, D.R. (2013), "Epilogue: Cultural Biographies and Itineraries of Things—Second Thoughts", in Hahn, H.P., Weiss, H. (eds), *Mobility, Meaning and Transformation of Things: Shifting Contexts of Material Culture through Time and Space*, Oxford: Oxbow Books, 183–195.

- Franzmeier, H. (2013), "Neues von (Pa-)Rahotep: Die Funde aus dem Grab des Wesirs im Oriental Institute Museum, Chicago", in: Neunert, G., Gabler, K., Verbovsek, A. (eds), Nekropolen: Grab—Bild—Ritual. Beiträge des zweiten Münchner Arbeitskreises Junge Aegyptologie (MAJA 2) 2. bis 4.12.2011, GOF IV/54, Wiesbaden: Harrassowitz, 63–64.
- Franzmeier, H. (2014), "News from Parahotep: The Small Finds from His Tomb at Sedment Rediscovered", *JEA* 100:151–179.
- Franzmeier, H. (2017), Die Gräberfelder von Sedment im Neuen Reich: Materielle und kulturelle Variation im Bestattungswesen des ägyptischen Neuen Reiches, PdÄ, 34/1, Leiden: Brill.
- Freier, E. (2013), »Wer hier hundert Augen hätte …«. Georg Gustav Erbkams Reisebriefe aus Ägypten und Nubien, Berlin: Kulturverlag Kadmos.
- Frood, E. (2016), "Role-play and Group Biography in Ramessid Stelae from the Serapeum", in: Landgráfová, R., Mynářová, J. (eds), *Rich and Great: Studies in Honour of Anthony J. Spalinger on the Occasion of his 70th Feast of Thoth*, Prague: Charles University, Faculty of Arts, 69–87.
- Gaballa, G.A. (1974), "Two Dignitaries of the XIXth Dynasty", MDAIK 30: 15-24.
- Gaballa, G.A. (1977a), The Memphite Tomb-chapel of Mose, Warminster: Aris & Phillips.
- Gaballa, G.A. (1977b), "Three Acephalous Stelae", JEA 63: 122–126.
- Gaballa, G.A. (1979a), "False Door Stelae of Some Memphite Personnel", SAK 7: 41-52.
- Gaballa, G.A. (1979b), "Monuments of Prominent Men of Memphis, Abydos and Thebes", in: Ruffle, J., Gaballa, G.A., Kitchen, K.A. (eds), *Glimpses of Ancient Egypt: Studies in Honour of H.W. Fairman*, Warminster: Aris & Phillips, 42–49.
- Gaballa, G.A. (1979c), "Three Funerary Stelae from the New Kingdom", MDAIK 35: 75-85.
- Gaballa, G.A., Kitchen, K.A. (1969), "The Festival of Sokar", Orientalia 38: 1-76.
- Gabolde, M. (1998), *D'Akhenaton à Toutânkhamon*, Lyon: Institut d'archéologie et d'histoire de l'antiquité.
- Gabus J. (1967), 175 ans d'ethnographie à Neuchâtel, Neuchâtel: Musée d'ethnographie.
- Galán, J.M., Jiménez-Higueras, A. (2015), "Three Burials of the Seventeenth Dynasty in Dra Abu El-Naga", in: Miniaci, G., Grajetzki, W. (eds), *The World of Middle Kingdom Egypt* (2000–1550 BC): Contributions on Archaeology, Art, Religion, and Written *Sources*, MKS 1, London: Golden House Publications, 101–119.
- Gamer-Wallert, I. (1983), "Das Grab des Hohenpriesters des Ptah, *Mrj-Ptḥ*, in Saqqara", *WdO* 14: 99–129.
- Gamer-Wallert, I., Grieshammer, R. (1992), Ägyptische Kunst, Karlsruhe: Badisches Landesmuseum.
- Gardiner, A.H. (1913), "The Inscription of Amenhotep", in: Petrie, W.M.F., *Tarkhan* 1 and *Memphis* V, BSAE/ERA 23, London: School of Archaeology in Egypt, 33–36.
- Gardiner, A.H. (1937), *Late Egyptian Miscellanies*, BAe 7, Brussels: Édition de la Fondation Égyptologique Reine Élisabeth.
- Gardiner, A. (1953), "The Coronation of King Haremhab", JEA 39: 13-31.

- Garnett, A. (2011), "'The Like of Which Never Existed': The Memphite Building Programme of Amenhotep III", in: Corbelli, J., Boatright, D., Malleson, C. (eds), Current Research in Egyptology 2009: Proceedings of the Tenth Annual Symposium which Took Place at the University of Liverpool, 7–9 January 2009, Oxford: Oxbow Books, 53–66.
- Gasparini, V. (2020), "Introduction to Chapter 3", in: Gasparini, V., Patzelt, M., Raja, R., Rieger, A-K., Rüpke, J., Urciuoli, E.R. (eds), Lived Ancient Religion in the Ancient Mediterranean World: Approaching Religious Transformations from Archaeology, History and Classics, Berlin: De Gruyter, 309–318.
- Gatty, C.T. (1877), *Catalogue of the Mayer Collection*, I: *The Egyptian Antiquities*, Liverpool: Liverpool Free Public Library, Museum, and Gallery of Art.
- Gauthier, H. (1906), "Notes et remarques historiques", BIFAO 5: 41-47.
- Gauthier, H. (1928), Dictionnaire des noms géographiques contenus dans les textes hiéroglyphiques, 5, Osnabrück: Zeller.
- Gauthier, H. (1935), "Un pilier 🛉 au Musée du Caire", ASAE 35: 81–96.
- Gautschy, R. (2014), "A Reassessment of the Absolute Chronology of the Egyptian New Kingdom and Its 'Brotherly' Countries", $\ddot{A} \& L$ 24: 141–158.
- German Institute of Archaeology (1998), *Elephantine: The Ancient Town. Official Guidebook*, Cairo: German Institute of Archaeology.
- Gessler-Löhr, B. (1989), "Bemerkungen zur einigen *wb3w njswt* der Nach-Amarnazeit", *GM* 112: 27–34.
- Gessler-Löhr, B. (1991), "Die Totenfeier im Garten", in: Assmann, J., *Das Grab des Amenemope TT 41*, Theben 3, Mainz: Von Zabern, 172–174.
- Gessler-Löhr, B. (1995), "Bemerkungen zur Nekropole des Neuen Reiches von Saqqara vor der Amarna-Zeit, I: Gräber der Wesire von Unterägypten", in: Kessler, D., Schulz, R. (eds), *Gedenkschrift für Winfried Barta: htp dj n hzj*, Frankfurt: Lang, 133– 157.
- Gessler-Löhr, B. (1997), "Bemerkungen zur Nekropole des Neuen Reiches von Saqqara vor der Amarna-Zeit, II: Gräber der Bürgermeister von Memphis", *OMRO* 77: 31–61.
- Gessler-Löhr, B. (2007a), "Pre-Amarna Tomb Chapels in the Teti Cemetery North at Saqqara", *BACE* 18: 65–108.
- Gessler-löhr, B. (2007b), "Reliefblock aus dem Grab des Hohenpriesters Meri-Ptah", in: Albersmeier, S. (ed.), *Ägyptische Kunst: Bestandskatalog Badisches Landesmuseum Karlsruhe*, Munich: Minerva.
- Gessler-Löhr, B. (2012), "Pre-Amarna or Post-Amarna? The tomb of the God's Father Hatiay at Saqqara", in: Evans, L. (ed.), *Ancient Memphis 'Enduring is the Perfection': Proceedings of the International Conference Held at Macquarie University, Sydney on August 14–15*, 2008, OLA 214, Leuven: Peeters, 147–191.
- Giddy, L. (1992), The Anubieion at Saqqâra II: The Cemeteries, EES EM 56, London: EES.
- Giddy, L. (1994), "Memphis and Saqqara during the Late Old Kingdom: Some Topo-

graphical Considerations", in: Berger, C., Clerc, G., Grimal, N.-C. (eds), *Hommages* à *Jean Leclant* 1: Cairo: IFAO, 189–200.

- Giles F.J. (2001), The Amarna Age: Egypt, ACE Studies 6, Warminster: Aris & Phillips.
- Giovetti P., Picchi, D. (eds), *Egitto: Splendore millenario. La collezione di Leiden a Bologna*, Milan: Skira.
- Gnirs, A.M. (1996), *Militär und Gesellschaft: Ein Beitrag zur Sozialgeschichte des Neuen Reiches.* SAGA 17, Heidelberg: Heidelberger Orientverlag.
- Gnirs-Loprieno, A. (2021), *Life Histories of Theban Tombs: Transdisciplinary Investigations of a Cluster of Rock-cut Tombs at Sheikh 'Abd el-Qurna*, Cairo: The American University in Cairo Press.
- Gohary, S. (1991a), "A Monument of the Royal Scribe Tjuroy", BIFAO 91: 191–194.
- Gohary, S. (1991b), "The Tomb-chapel of the Royal Scribe Amenemone at Saqqara", *BIFAO* 91: 195–205.
- Gohary, S. (1998), "A Staff Member of the God Ptah in Memphis", ASAE 73: 70-72.
- Gohary, S. (2009), *The Twin Tomb Chapel of Nebnefer & His Son Mahu at Sakkara*, Cairo: scA.
- Gohary, S. (2010), "The Cult-chapel of the Fortress Commander Huynefer at Saqqara", in: Woods, A., McFarlane, A., Binder, S. (eds), *Egyptian Culture and Society: Studies in Honour of Naguib Kanawati, Vol.* 1, SASAE 38, Cairo: SCA, 159–163.
- Goldscheider, C. (1967), *Rodin collectionneur: Musée Rodin, Paris, 1967–1968*, Paris: Musée Rodin.
- Gomaà, F. (1973), *Chaemwese: Sohn Ramses' 11. und Hoherpriester von Memphis*, ÄA 27, Wiesbaden: Harrassowitz.
- Goneim, Z. (1957), *Horus Sekhem-khet: The Unfinished Step Pyramid at Saqqara, Volume* I, Excavations at Saqqara, Cairo: IFAO.
- Gorringe, H.H. (1885), Egyptian Obelisks, London: Nimmo.
- Gosden, C., Marshall, Y. (1999), "The Cultural Biography of Objects", WA 31/2: 169-178.
- Gourlay, Y.J.-L. (1979), "Trois stèles memphites au musée de Grenoble", BIFAO 79: 87-94.
- Graefe, E. (1975), "Das Grab des Schatzhausvorstehers und Bauleiters Maya in Saqqara", *MDAIK* 31: 187–220.
- Graefe, E. (1988), "Das Grab des Vorstehers der Kunsthandwerker und Vorsteher der Goldschmiede, Ameneminet, in Saqqara", in: Zivie, A.P. (ed.), *Memphis et ses nécropoles au Nouvel Empire, nouvelles données, nouvelles questions*, Paris: CNRS, 49–53.
- Grajetzki, W. (2001–2002), "Das Grab des KII-IRI in Saqqara", JEOL 37: 111–125.
- Gräzer Ohara, A. (2020), Treasures from the Lost City of Memphis. Objects from the Museum Sculpture Garden, Boston: AERA.
- Grdseloff, B. (1939), "Le roi Iti divinisé", ASAE 39: 393-396.
- Greco, C. (2010), "Het verloren graf van Ptahmes: Grafvondst in Egypte ook voor Leids onderzoek van groot belang", *AM* 2010/4: 34–38.
- Greco, C. (2011a), "Qualche considerazione sulla statua cubica AST 23 di Ptahmes, *it ntr*

*n Pt*h, conservata a Leiden", in: Pernigotti, S., Buzi, P. (eds), *Lo scriba ed il suo re, Atti del v colloquio di Egittologia ed Antichità copte, Bologna 5–6 luglio 2010*, Imola: La Mandragora, 101–109.

- Greco, C. (2011b), "The Lost Tomb of Ptahmes", in: Buzi, P., Picchi, D., Zecchi, M. (eds), *Aegyptiaca et Coptica: Studi in onore di Sergio Pernigotti*, BAR IS 2264, Oxford: Archaeopress, 195–204.
- Grenier, J.-C. (1996), *Les statuettes funéraires du Museo Gregoriano Egizio*, Rome: Monumenti Musei e Gallerie Pontificie.
- Grossmann, P. (1971), "Reinigungsarbeiten im Jeremiaskloster bei Saqqara: vorläufiger Bericht (1981)", *MDAIK* 27: 173–180.
- Grossmann, P. (2007), "Sakkara: Jeremias-Kloster", in: Dreyer, G., Polz, D. (eds), Begegnung mit der Vergangenheit—100 Jahre in Ägypten: Deutsches Archäologisches Institut Kairo 1907–2007, Mainz: Von Zabern, 150–153.
- Grossmann, P. (2009), "Reinigungsarbeiten im Jeremiaskloster bei Saqqara: fünfter vorläufiger Bericht (1981)", *MDAIK* 65: 49–81.
- Guichard, H., Rigault, P., Rondot, V. (2021), "Reprise des fouilles archéologiques dans les Petits Souterrains du Sérapéum de Memphis", paper presented at *Mariette, deux siècles après: colloque international*, Université Littoral Côte d'Opale, Boulogne-sur-Mer, 09.09.2021.
- Haarmann, Y. (1995), "Sakkāra", Encyclopaedia of Islam, Leiden: Brill, 894-895.
- Hagen, F. (2013), "Constructing Textual Identity: Framing and Self-Reference in Egyptian Texts", in: Enmarch, R., Lepper, V.M. (eds), *Ancient Egyptian Literature: Theory and Practice*, PBA 188: Oxford: Oxford University Press, 185–209.
- Hagen, F. (2016), "On Some Movements of the Royal Court in the New Kingdom", in: Van Dijk, J. (ed.), *Another Mouthful of Dust: Egyptological Studies in Honour of Geoffrey Thorndike Martin*, OLA 246, Leuven: Peeters, 155–181.
- Haikal, F. (2011), "Echoes from Ancient Egypt", in: Hawass, Z., Daoud, K.A., Hussein, R.B. (eds), Scribe of Justice: Egyptological Studies in Honour of Shafik Allam, Cairo: Ministry of State for Antiquities, 179–189.
- Haikal, F. (2014), "'Les Égyptes': transmission d'une culture à travers les âges", in: Quentin, F. (ed.), *Le livre des Égyptes*, Paris: Robert Laffont, 891–914.
- Hamada, A. (1935), "A Sarcophagus from Mit-Rahîna (with 2 plates)", *ASAE* 35: 122–131.
- Handoussa, T. (1981), "A Funerary Statuette from a Private Collection", *MDA1K* 37: 203–206.
- Handoussa, T. (1986). "A Newly Found Tomb-stela from the Ramesside Period in Saqqara", in: Université Paul Valéry, Institut d'égyptologie (ed.), *Hommages à François Daumas*, 11, Montpellier: Institut d'égyptologie, Université Paul Valéry, 409–419.
- Handoussa, T. (1998), "Preliminary Report on the Tomb of *Wsr-m3^c.t-R^c-nht* in Saqqara", in: Eyre, C. (ed.), *Proceedings of the Seventh International Congress of Egyptologists, Cambridge, 3–9 September 1995*, OLA 82, Leuven: Peeters, 533–538.

- Hari, R. (1985), *La tombe Thébaine du Père Divin Neferhotep* (*TT50*), Collection Epigraphica, Geneva: Éd. de Belles-Lettres.
- Haring, B.J.I. (1997), Divine Households: Administrative and Economic Aspects of the New Kingdom Memorial Temples in Western Thebes, EU 12, Leiden: NINO.
- Harpur, Y., Scremin, P. (2006), *The Chapel of Kagemni: Scene Details*, Oxford: Oxford Expedition to Egypt.
- Harrelll, J.A. (2016), "Mapping the Tura-Massara Limestone Quarries", *JARCE* 52: 199–214.
- Hassan, A. (1976), *Stöcke und Stäbe im Pharaonischen Ägypten bis zum Ende des Neuen Reiches*, MÄU 33, Munich: Deutscher Kunstverlag.
- Hassan, F.A. (2010), "Climate Change, Nile Floods and Riparia", in: Hermon, E. (ed.), *Riparia dans l'empire romain pour la definition du concept: Proceedings of the Quebeq Seminar*, 29–31 octobre 2009, BAR IS 2066, Oxford: J. and E. Hedges Ltd., 131–152.
- Hassan, F.A., Hamdan, M.A., Flower, R.J., Shallaly, N.A., Ebrehem, E. (2017), "Holocene Alluvial History and Archaeological Significance of the Nile Floodplain in the Saqqara-Memphis Region, Egypt", *Quaternary Science Reviews* 176: 51–70.
- Hassan, Bey, S. (1938), "Excavations at Saqqara 1937–1938", ASAE 38: 503–521.
- Hassan, S. (1953), Excavations at Gîza 8: 1936–1937: The Great Sphinx and Its Secrets. Historical Studies in the Light of the Recent Excavations, Cairo: Egyptian University Faculty of Arts.
- Hawass, Z. (2000), "Recent Discoveries in the Pyramid Complex of Teti at Saqqara", in: Bartá, M., Krejčí, J. (eds), *Abusir and Saqqara in the Year 2000*, Prague: Charles University, 413–444.
- Hawass, Z.A. (2003), Secrets from the Sand: My Search for Egypt's Past, New York: Abrams.
- Hawass, Z. (2010), "The Excavation of the Headless Pyramid, Lepsius XXIX", in: Hawass, Z., Der Manuelian, P., Hussein, R.B. (eds), *Perspectives on Ancient Egypt: Studies in Honor of Edward Brovarski*, ASAE Cahier 40, Cairo: SCA, 153–164.
- Hawass, Z. (2011), "The Discovery of the Pyramid of Queen Sesheshet(?) at Saqqara", in: Callender, V.G., Bareš, L., Bárta, M., Janák. J., Krejčí, J. (eds), *Times, Signs and Pyramids: Studies in Honour of Miroslav Verner on the Occasion of His Seventieth Birthday*, Prague: Faculty of Arts, Charles University in Prague, 173–189.
- Hawass, Z. (2021a), "Discovery of the Lost Golden City: "The Dazzling Aten" of Amenhotep 111", *EA* 59: 4–7.
- Hawass, Z., (2021b), "Excavating in Western Thebes, 2021: The Discovery of the Golden Lost City, A Preliminary Report", *JARCE* 57: 83–110.
- Hawass, Z., Kasem, M., Shehab, E., (2021), "Discoveries Near the Pyramid of Teti at Saqqara", *JARCE* 57: 111–122.
- Hayes, W.C. (1938), "A Writing-palette of the Chief Steward Amenhotep and Some Notes on Its Owner", *JEA* 24: 9–24.

- Hays, H.M. (2011), "On the Architectural Development of Monumental Tombs South of the Unas Causeway at Saqqara from the Reigns of Akhenaten to Ramses 11", in: Bárta, M., Coppens, F., Krejčí, J. (eds), *Abusir and Saqqara in the Year 2010*, Vol. 1, Prague: Charles University, 84–105.
- Heidegger, M. (1927), Sein und Zeit, Halle: M. Niemeyer.
- Helck, W. (1958), Zur Verwaltung des Mittleren und Neuen Reichs, PdÄ 3, Leiden: Brill.
- Helck, W. (1964), "Feiertage und Arbeitstage in der Ramessidenzeit", JESHO 7: 136-166.
- Herzberg, A. (2016), "Zu den memphitischen Grabreliefs in der Sammlung des Ägyptischen Museums—Georg Steindorff—der Universität Leipzig", *ZÄS* 143/1: 34–59.
- Herzberg, A. (2019a), "Das Uschebti H 219 im Badischen Landesmuseum und die Chronologie der memphitischen Bürgermeister der 19. Dynastie", *ZÄS* 146/2: 144–156.
- Herzberg, A. (2019b), "Prosopographia Memphitica. Analysing Prosopographical Data and Personal Networks from the Memphite Necropolis", in: Staring, N., Twiston Davies, H., Weiss, L. (eds), *Perspectives on Lived Religion. Practices—Transmission— Landscape*, PALMA 21, Leiden: Sidestone Press, 39–57.
- Herzberg, A. (2022, in press), *Prosopographia Memphitica. Individuelle Identitäten und Kollektive Biographien einer Residenzstadt des Neuen Reiches*, Zeitschrift für Ägyptische Sprache und Altertumskunde, Beihefte.
- Hickmann, H. (1961), *Musikgeschichte in Bildern, Band 11—Musik des Altertums, Lieferung 1: Ägypten*. Leipzig: VEB Deutscher Verlag für Musik.
- Hicks, D. (2016), "The Temporality of the Landscape Revisited", NAR 49/1: 5-22.
- Hodjash S., Berlev, O. (1982), *The Egyptian Reliefs and Stelae in the Pushkin Museum of Fine Arts, Moscow*, St. Petersburg: Aurora Art Publishers.
- Höflmayer, F., Hassler, A., Kutschera, W., Wild, E.M. (2013), "Radiocarbon Data for Aegean Pottery in Egypt: New Evidence from Saqqara (Lepsius) Tomb 16 and its Importance for LM IB/LH IIA", in: Shortland, A.J., Bronk Ramsey, C. (eds), *Radiocarbon and the Chronologies of Ancient Egypt*, Oxford: Oxbow Books, 110–120.
- Hofmann, E. (2004), Bilder im Wandel: Die Kunst der Ramessidischen Privatgräber, Theben 17, Mainz: Von Zabern.
- Hölbl, G. (1985), *Le stele funerarie della Collezione Egizia*, Rome: Instituto Poligrafico e Zecca dello Stato.
- Holthoer, R. (1990), "The Monument of Pagerer: membra disjecta", in: Israelit-Groll, S. (ed.), *Studies in Egyptology Presented to Miriam Lichtheim*, Vol. 1, Jerusalem: Magnes Press, 436–463.
- Holtorf, C. (2015), "What Future for the Life-History Approach to Prehistoric Monuments in the Landscape?", in: Kolen, J., Renes, H., Hermans, R. (eds), Landscape Biographies: Geographical, Historical, and Archaeological Perspectives on the Production and Transmission of Landscapes, Amsterdam: University Press, 167–181.
- Holwerda, A.E.J., Boeser, P.A.A. (1905), *Beschrijving van de Egyptische verzameling* 1: *De monumenten van het Oude Rijk*, Leiden: Brill.

- Hölzl, R. (2007), *Meisterwerke der Ägyptisch-Orientalischen Sammlung*, Vienna: Kunsthistorisches Museum.
- Hornung, E. (1971), Das Grab des Haremhab im Tal der Könige, Bern: Francke Verlag.
- Hornung, E., Krauss, R., Warburton, D.A. (2006), *Ancient Egyptian Chronology*, HdO 83, Leiden: Brill.
- Humphreys, A., Farfour, G., Jenkins, S., Sattin, A. Fletcher, J. (2004), *Lonely Planet: Egypt*, [n.p.]: Lonely Planet.
- Hussein, Abd-el-Salam M. (1943), Fouilles sur la chaussée d'Ounas (1941–1943), *ASAE* 43: 439–442.
- Hussein, R.B. (2020), "The Saqqara Saite Tombs Project: An Overview March 2016-December 2019", in: Kamrin, J., Bárta, M., Ikram, S., Lehner, M., Megahed, M. (eds), *Guardian of Ancient Egypt: Studies in Honor of Zahi Hawass*, Prague: Charles University, Faculty of Arts, 627–682.
- Ibrahim Aly Sayed, M. (1991), Les petits souterrains du Sérapéum de Memphis: étude d'archéologie, religion, et histoire: textes inédits, PhD thesis, Université Lumière— Lyon 2, Lyon.
- Ibrahim Aly, M. (1998), "Unpublished Blocks from Saqqara", MDAIK 54: 219–226.
- Ibrahim Aly, M. (2000), "New Kingdom Scattered Blocks from Saqqara", *MDAIK* 56: 223–237.
- Ingold, T. (1993), "The Temporality of the Landscape", WA 25/2: 152-174.
- Jackson, P.A. (1989), *Maps of Meaning: An Introduction to Cultural Geography*, London: Unwin Hyman.
- Jacobs, J. (1961), The Death and Life of Great American Cities: New York: Vintage Books.
- James, T.G.H. (1953), The Mastaba of Khentika called Ikhekhi, ASE 30, London: EES.
- James, T.G.H. (1974), *Corpus of Hieroglyphic Inscriptions in the Brooklyn Museum*, Brooklyn: Brooklyn Museum.
- Jánosi, P. (2006), "Old Kingdom Tombs and Dating: Problems and Priorities. The Cemetery en Èchelon at Giza", in: Bárta, M. (ed.), *The Old Kingdom Art and Archaeology. Proceedings of the Conference Held in Prague, May 31–June 4, 2004. Preliminary Remarks on Cemetery G 2100*, Prague: Publishing House of the Academy of Sciences of the Czech Republic, 175–183.
- Jauhiainen, H. (2009), "Do Not Celebrate Your Feast without Your Neighbours": A Study of References to Feasts and Festivals in Non-Literary Documents from Ramesside Period Deir el-Medina, PhD thesis, University of Helsinki, PIAAS 10, Helsinki.
- Jeffreys, D. (1999), Written and Graphic Sources for an Archaeological Survey of Memphis, Egypt: from 500 BC to 1900 CE, with Special Reference to the Papers of Joseph Hekekyan, Ph.D. thesis, University of London, London.
- Jeffreys, D. (2012), "Climbing the White Walls: Recent Experiences of the Memphis Survey", in: Evans, L. (ed.), *Ancient Egypt: Enduring is the Perfection'*. *Proceedings of the International Conference Held at Macquarie University, Sydney on August 14–15, 2008*, OLA 214, Leuven: Peeters, 221–236.

- Jeffreys, D., Bourriau, J., Johnson, W.R. (2000), "Fieldwork, 1999–2000: Memphis, 1999", *JEA* 86: 5–12.
- Jeffreys, D.G., Smith, H.S. (1988), *The Anubieion at Saqqâra* 1: *The Settlement and the Temple Precinct*, London: EES.
- Jeffreys, D., Tavares, A. (1994), "The Historic Landscape of Early Dynastic Memphis", MDAIK 50: 143-173.
- Jéquier, G. (1925), "Le Mastabat-el-Faraoun et le culte funéraire de Shepseskaf", *CRAIBL* 69/4: 251–261.
- Jéquier, G. (1928), Le Mastabat Faraoun, Fouilles à Saqqara, Cairo: IFAO.
- Jéquier, G. (1929), Tombeaux de particuliers contemporains de Pepi II, Cairo: IFAO.
- Jéquier, G. (1935), La pyramide d'Aba, Fouilles à Saqqarah. Cairo: IFAO.
- Jiménez Higueras, Á. (2020), *The Sacred Landscape of Dra Abu el-Naga During the New Kingdom: People Making Landscape Making People*, CHANE 113, Leiden: Brill.
- Johnson, W.R. (1990), "Images of Amenhotep III at Thebes: Styles and Intentions", in: Berman, L.M. (ed.), *The Art of Amenhotep III: Art Historical Analysis: Papers Presented at the International Symposium Held at the Cleveland Museum of Art, Cleveland, Ohio, 20–21 November 1987,* Cleveland: Cleveland Museum of Art, 26– 46.
- Johnson, W.R. (1998), "Monuments and Monumental Art under Amenhotep III: Evolution and Meaning", in: O'Connor, D.B., Cline, E.H. (eds), *Amenhotep III: Perspectives on His Reign*, Ann Arbor: The University of Michigan Press, 63–94.
- Johnson, W.R., Hawass, Z. (2016), "The Abusir Tutankhamun Relief Blocks: Origin and Context", in: Van Dijk, J. (ed.), *Another Mouthful of Dust: Egyptological Studies in Honour of Geoffrey Thorndike Martin*, OLA 246, Leuven: Peeters, 323–334.
- Jørgensen, M. (1998), Ny Carlsberg Glyptotek: Catalogue Egypt 11 (1550–1080 B.C.), Copenhagen: Ny Carlsberg Glyptotek.
- Joy, J. (2009), "Reinvigorating Object Biography: Reproducing the Drama of Object Lives", WA 41/4: 540–556.
- Jurman, C. (2010), "Running with Apis: The Memphite Apis Cult as a Point of Reference for Social and Religious Practice in Late Period Elite Culture", in: Bareš, L., Coppens, F., Smoláriková, K. (eds), Egypt in Transition: Social and Religious Development of Egypt in the First Millennium BCE. Proceedings of an International Conference, Prague, September 1–4, 2009, Prague: Czech Institute of Egyptology, Charles University in Prague, 224–267.
- Jurman, C. (2020), *Memphis in der Dritten Zwischenzeit: eine Studie zur (Selbst-)Reprä*sentation von Eliten in der 21. Und 22. Dynastie, Hamburg: Widmaier.
- Kákosy, L. (1980), "A Memphite Triad", JEA 66: 48-53.
- Kamal, A. Bey (1905), "Sur une stèle aujourd'hui perdue", RT 27: 29-31.
- Kamal, A. Bey (1909), Tables d'offrandes I, CGC nos 23001–23256, Cairo: IFAO.
- Kamal El-Din, N. (2010), "Ein Sarg des Schatzhausmeisters Suti", MDAIK 66: 131-142.

- Kampp, F. (1996), Die thebanische Nekropole: Zum Wandel des Grabgedankens von der *xv111. bis zur xx. Dynastie*, Theben 13, Mainz: Von Zabern.
- Kanawati, N. (2006), *Teti Cemetery Saqqara 8: Tomb of Inumin*, ACER 24, Oxford: Aris & Phillips.
- Kanawati, N., Abd el-Raziq, M. (2001), *The Tomb of Shepsipuptah, Merere (Merinebti), Hefi and Others*, ACER 17, Warminster: Aris & Phillips.
- Kanawati, N., Abd el-Raziq, M., McFarlane, A. (1998), *The Tombs of Neferseshemre and Seankhuiptah*, ACER 11, Warminster: Aris & Phillips.
- Kanawati, N., El-Khouli, A., McFarlane, A., Maksoud, N.V. (1984), *Excavations at Saqqara North-West of Teti's Pyramid*, vol. 1., Sydney: The Ancient History Documentary Research Centre, Macquarie University.
- Kanawati, N., Hassan, A. (1996), *The Teti Cemetery at Saqqara*, vol. 1: *The Tombs of Nedjet-em-pet, Ka-aper, and Others*, ACER 8, Sydney: Australian Centre for Egyptology.
- Kanawati, N., Woods, A., Shafik, S., Alexakis, E., Victor, N., McFarlane, A., Mourad, A.L. (2010), *The Tomb of Mereruka*, ACER 30, Warminster: Aris & Phillips.
- Kāțir, A. (1960), Le régime juridique des fouilles et des antiquités en Égypte, Cairo: IFAO.
- Kawai, N. (2010), "Ay versus Horemheb: The Political Situation in the Late Eighteenth Dynasty Revisited", *JEH* 3/2: 261–292.
- Kawai, N. (2011), "An Early Cult Centre at Abusir-Saqqara? Recent Discoveries at a Rocky Outcrop in North-West Saqqara", in: Friedman, R.F., Fiske, P.N. (eds), *Egypt at Its Origins* 3: *Proceedings of the Third International Conference "Origin of the State: Predynastic and Early Dynastic Egypt", London, 27th–1st August 2008*, OLA 205, Leuven: Peeters, 801–828.
- Kawai, N. (2014), "The New Kingdom Tomb Chapel of Isisnofret at Northwest Saqqara", in: Kondo, J. (ed.), *Quest for the Dream of the Pharaohs. Studies in Honour of Sakuji Yoshimura*, SASAE 43, Cairo: Ministry of Antiquities, 69–90.
- Kawai, N. (2020), "Exploring the New Kingdom Tombs at North Saqqara", Saqqara Newsletter 18: 52–67.
- Kawai, N. (2021a), "Exploring New Kingdom Tombs at North Saqqara: Preliminary Results of the Archaeological Survey at North Saqqara: The 2016 and 2017 Seasons", in: Bárta, M., Coppens, F., Krejčí, J. (eds), *Abusir and Saqqara in the Year* 2020, Prague: Charles University, 245–261.
- Kawai, N. (2021b), "A Newly Discovered Roman Catacomb at North Saqqara: Recent Results and Future Prospects", in: Bárta, M., Coppens, F., Krejčí, J. (eds), *Abusir and Saqqara in the Year 2020*, Prague: Charles University, 331–346.
- Keimer, L. (1929), "Sur un bas-relief en calcaire représentant la déesse dans le sycomore et la déesse dans le dattier", *ASAE* 29: 81–88.
- Kelsey Museum (2018), "Curator Interview. Urban Biographies, Ancient and Modern", *The Kelsey Museum of Archaeology Newsletter, Spring*: 4–6.

- Kemp, B.J. (2006), *Ancient Egypt: Anatomy of a Civilization* (2nd ed.), London: Routledge.
- Kemp, B.J. (2012), *The City of Akhenaten and Nefertiti: Amarna and Its People*, London: Thames & Hudson.
- Kemp, B.J. (2018), *Ancient Egypt: Anatomy of a Civilization* (3rd ed.), London: Routledge.
- Kemp, B.J., Stevens, A. (2010), Busy Lives at Amarna: Excavations in the Main City (Grid 12 and the House of Ranefer, N.49.18), Volume 1: The Excavations, Architecture and Environmental Remains, EM 90, London: EES.
- Kitchen, K.A. (1979), "Memphite Tomb-chapels in the New Kingdom and Later", in: Görg, M., Pusch, E. (eds), *Festschrift Elmar Edel*, ÄAT 1, Bamberg: [s.n.], 273–284.
- Kitchen, K.A. (1991), "Towards a Reconstruction of Ramesside Memphis", in: Bleiberg, E., Freed, R. (eds), *Fragments of a Shattered Visage: The Proceedings of the International Symposium of Ramesses the Great, Memphis*, MIEAA 1, Memphis: Memphis State University, 87–104.
- Kluiving, S.J., Guttmann-Bond, E. (2012), "LAC2010: First International Landscape Archaeology Conference", in: Kluiving, S.J., Guttmann-Bond, E. (eds), Landscape Archaeology Between Art and Science: From a Multi- to an Interdisciplinary Approach, Landscape & Heritage Studies Proceedings, Amsterdam, Amsterdam University Press, 11–30.
- Knoblauch, C. (2012), "The Memphite Area in the Late First Intermediate Period and the Middle Kingdom, in: Evans", L. (ed.), Ancient Memphis: 'Enduring is the Perfection'. Proceedings of the International Conference Held at Macquarie University, Sydney on August 14–15, 2008, OLA 214, Leuven: Peeters, 267–278.
- Koefoed-Petersen, O. (1948), Les stèles égyptiennes, Copenhagen: Bagges.
- Koefoed-Petersen, O. (1956), *Catalogue des bas-reliefs et peintures égyptiens*, Copenhagen: Glyptothèque Ny Carlsberg.
- Kolen, J. (2005), *De biografie van het landschap: Drie essays over landschap, geschiedenis, en erfgoed*, PhD thesis, Vrije Universiteit Amsterdam, Amsterdam.
- Kolen, J., Renes, J. (2015), "Landscape Biographies: Key Issues", in: Kolen, J., Renes, J., Hermans, R. (eds), Landscape Biographies: Geographical, Historical and Archaeological Perspectives on the Production and Transmission of Landscapes, Amsterdam: Amsterdam University Press, 21–47.
- Kołodko, M. (1979), "Stele Nowego Państwa w zbiorach Muzeum Narodowego w Warszawie", *Rocznik Muzeum Narodowego w Warszawie* 23: 7–39.
- Kopytoff, I. (1986), "The Cultural Biography of Things: Commoditization as Process", in: Appadurai, A. (ed.), *The Social Life of Things: Commodities in Cultural Perspective*, Cambridge: Cambridge University Press, 64–91.
- Koren, D. (2015), "Shanghai: The Biography of a City", in: Kolen, J., Renes, J., Hermans, R. (eds), *Landscape Biographies: Geographical, Historical and Archaeological Perspec*-

tives on the Production and Transmission of Landscapes, Amsterdam: Amsterdam University Press, 253–282.

- Kozloff, A.P., Bryan, B.M., Berman, L.M. (1992), *Egypt's Dazzling Sun: Amenhotep 111 and His World*, Cleveland: Cleveland Museum of Art.
- Krauss, R. (1986), "Der Oberbildhauer Bak und sein Denkstein in Berlin", *Jahrbuch der Berliner Museen* 28: 5–46.
- Kruijf, F.M. (2018), "Imagining the Lost Tomb of Hormin (LS 29): Some Preliminary Results", *Saqqara Newsletter* 16: 47–58.
- Kruijf, F. (2018–2019), "Het verloren Memphitische graf van Hormin", *Ta-Mery* 11: 48–66.
- Kueny, G., Yoyotte. J. (1979), *Grenoble: musée des Beaux-Arts Collection égyptienne*, Paris: Éd. De la Réunion des musées nationaux.
- Kuraszkiewicz, K. (2005), "Eine geheimnisvolle Rampe und Platform an der Westseite der Pyramide des Djoser", *Sokar* 11: 6–7.
- Kuraszkiewicz, K.O (2011), "An Afterworld for Netjerikhet", in: Strudwick, N., Strudwick, H. (eds), *Old Kingdom, New Perspectives: Egyptian Art and Archaeology* 2750–2150 BC, Oxford: Oxbow Books, 139–142.
- Kuraszkiewicz, K. (2018), "Polish Research West of the Step Pyramid Enclosure", *Saqqa-ra Newsletter* 16: 11–22.
- Labrousse, A., Lauer, J.-P. (2000), *Les complexes funéraires d'Ouserkaf et de Néferhétepes*, Cairo: 1FAO.
- Labrousse, A., Lauer, J.-P., Leclant, J. (1977), Mission archéologique de Saqqara II: le temple haut du complexe funéraire du roi Ounas, BibEt 73, Cairo: IFAO.
- Lacau, P. (1909–1916), Stèles du Nouvel Empire, CGC nos 34001–34064, 34065–34189, Cairo: 1FAO.
- Lacau, P. (1957), Stèles de la XVIIIe dynastie, Cairo: IFAO.
- Lacher-Raschdorff, C.M. (2011), "The Tomb of King Ninetjer and Its Reuse in Later Periods", in: Bárta, M., Coppens, F., Krejčí, J. (eds), *Abusir and Saqqara in the Year 2010*, Vol. 2, Prague: Charles University, 537–550.
- Lacher-Raschdorff, C.M. (2014), Das Grab des Königs Ninetjer in Saqqara: architektonische Entwicklung frühzeitlicher Grabanlagen in Ägypten, Wiesbaden: Harrassowitz.
- Lane, E.W. (2000), Description of Egypt: Notes and Views in Egypt and Nubia, Made during the Years 1825, -26, -27, and -28: Chiefly Consisting of a Series of Descriptions and Delineations of the Monuments, Scenery, & c. of those Countries; The Views, with Few Exceptions, Made with the Camera-lucida, Edited with an Introduction by Jason Thompson, Cairo: AUC Press.
- Lapp, G. (2015), *Die Vignetten zu Spruch 15 auf Totenbuch-Papyri des Neuen Reiches*, BAÄ 6, Basel: Orientverlag.
- Lauer, J.-P. (1955), "Le temple haut de la pyramide du roi Ouserkaf à Saqqarah", ASAE 53: 119–133.

- Lauer, J.-P. (1956), "Travaux à Saqqara et à Karnak (décembre 1954-mai 1956)", *BSFE* 22: 53–64.
- Lauer, J.-P. (1961), "Mariette à Saqqarah: du Sérapéum à la direction des antiquités", in: Sainte Fare Garnot, J. (ed.), *Mélanges Mariette*, BdE 32, Cairo: 1FAO, 5–55.
- Lauer, J.-P. (1966), "Travaux dans la nécropole de Saqqarah (Campagne 1965–1966)", BSFE 47: 20–35.
- Lauer, J.-P. (1976), *Saqqara, the Royal Cemetery of Memphis: Excavations and Discoveries Since 1850*, London: Thames and Hudson.
- Lauer, J.-P., Leclant, J. (1972), *Le temple haut de complexe funéraire du roi Téti*, Mission archéologique de Saqqarah I, Cairo: IFAO.
- Leahy, A. (1989), "A Protective Measure at Abydos in the Thirteenth Dynasty", *JEA* 75: 41–60.
- Lebée, T. (2013), *Le musée d'antiquités égyptiennes de Būlāq (1858–1889): Faire connaître et aimer l'Égypte ancienne au XIX^e siècle*, Mémoire d'étude, École du Louvre.
- Leblanc, C. (1993), "Isis-nofret, grande épouse de Ramsès II, la reine, sa famille et Nofretari", *BIFAO* 93: 313–333.
- Leblanc, C. (2012), "L'administration du Ramesseum: de la gloire à la décadence d'un temple de millions d'années des fonctionnaires au service de l'institution royale", *Memnonia* 23: 81–98.
- Leclant, J. (1956), "Fouilles et travaux en Égypte et au Soudan, 1954–55", *Orientalia* 25, 1–24.
- Leclant, J. (1966), "Récentes recherches à la pyramide de Téti à Saqqarah", BSFE 46: 9-16.
- Leclant, J. (1967), "Fouilles et travaux en Égypte et au Soudan, 1965–1966", *Orientalia* 36: 181–227.
- Leclant, J. (1968), "Fouilles et travaux en Égypte et au Soudan, 1966–1967", *Orientalia* 37: 94–140.
- Leclant, J., (1978), "Fouilles et travaux en Égypte et au Soudan, 1976–1977", *Orientalia* 47: 266–320.
- Legrain, G. (1894), *Collection H. Hoffmann: Catalogue des antiquités égyptiennes*, Paris: Rollin et Feuardent.
- Legrain, G. (1903), "La grande stèle d'Amenôthès II à Karnak", ASAE 4: 126-132.
- Lehner, M. (2006), "Capital Zone Walk-About 2006: Spot Heights on the Third Millennium Landscape", *GOP* 3: 97–151.
- Lieblein, J.A.C. (1868), *Katalog öfver Egyptiska fornlemningar i National-Museum*, Stockholm: Hæggström.
- Lilyquist, C. (1988), "The Gold Bowl Naming General Djehuty: A Study of Objects and Early Egyptology", *MMJ* 23: 5–68.
- Löhr, B. (1975), "Aḥanjāti in Memphis", SAK 2: 139–187.
- Löhr, B., Müller, H.W. (1972), *Staatliche Sammlung Ägyptischer Kunst*, Munich: Krauss-Maffei.

Loret, V. (1880), "Monuments égyptiens du musée d'antiquités de Rouen", RT 2: 151–158.

- Loret, V. (1899), "Fouilles de la nécropole memphite (1897–1899)", *BIE* série 3, no. 10: 85–100.
- Love, S. (2003), "Questioning the Location of the Old Kingdom Capital of Memphis, Egypt", *PIA* 14: 70–84.
- Love, S. (2006), "Stones, Ancestors, and Pyramids: Investigating the Pre-pyramid Landscape of Memphis", in: Bárta, M. (ed.), *The Old Kingdom Art and Archaeology. Proceedings of the Conference Held in Prague, May 31–June 4, 2004*, Prague: Charles University, 209–219.
- Low, S.M. (2003), "Embodied Space(s): Anthropological Theories of Body, Space, and Culture", *Space & Culture* 6/1: 9–18.
- Lowle, D.A. (1981), "A Funerary Stela of the Troop-Commander of the Army and Standard Bearer Huy", *SAK* 9: 253–258.
- Lucarelli, R. (2010), "Demons (Benevolent and Malevolent)", in: Dieleman, J., Wendrich, W. (eds), *UCLA Encyclopedia of Egyptology*, Los Angeles, DOI: http://digital2 .library.ucla.edu/viewItem.do?ark=21198/zz0025fks3.
- Lucas, G. (2010), "Time and the Archaeological Archive", *Rethinking History* 14/3: 343–359.
- Luft, U. (1988), "Lepsius und der Verkauf der Sammlung d'Anastasi in den Jahren 1838/39", in: Freier, E., Reineke, W.F. (eds), *Karl Richard Lepsius (1810–1884). Akten der Tagung anlässlich seines 100. Todestages, 10.–12.7.1984 in Halle,* Schriften zur Geschichte und Kultur des Alten Orients 20, Berlin: De Gruyter, 292–313.
- Lugn, P. (1922), Ausgewählte Denkmäler aus ägyptischen Sammlungen in Schweden, Leipzig: J.C. Hinrichs.
- Lunsingh-Scheurleer, C.W. (1940), "Gemeentemuseum te 's-Gravenhage: Egyptische Oudheden", *JEOL* 7: 549–557.
- Lynch, K. (1972), What Time is This Place?, Cambridge: The MIT Press.
- Macramallah, R. (1940), *Un cimetiere archaique de la classe moyenne du peuple a Saqqarah*, Cairo: Impr. Nationale Boulâq.
- Maggetti, M., Gilardi, F., Radaelli, C.M. (2015), "Temporality", in: Maggetti, M., Gilardi, F., Radaelli, C.M., (eds), *Designing Research in the Social Sciences*, Los Angles: SAGE, 93– 114. DOI: https://dx.doi.org/10.4135/9781473957664
- Málek, J. (1976), "The Second Stela of the High Priest of Memphis Ptahemhet Ty (Amherst 213)", *GM* 22: 43–46.
- Málek, J. (1981), "Review Article: Two Problems Connected with New Kingdom Tombs in the Memphite Area", *JEA* 67: 156–165.
- Málek, J. (1982), "The Special Features of the Saqqara King-list", JSSEA 12: 21-28.
- Málek, J. (1985), "The Tomb-chapel of Hekamaetre-Neheh at Northern Saqqara", *SAK* 12: 43–60.
- Málek, J. (1986), "El-Ma'şara and Masarra", OLP 17: 5-16.

- Málek, J. (1987), "The Saqqara Statue of Ptahmose, Mayor of the Memphite Suburbs", *RdE* 38: 117–137.
- Málek, J. (1988), "The Royal Butler Hori at Northern Saqqara", JEA 74: 125-136.
- Málek, J., (1989a), "An Early Eighteenth Dynasty Monument of Sipair from Saqqâra", *JEA* 75: 61–76.
- Málek, J. (1989b), "New Kingdom Personnel in Teti Pyramid Cemeteries III: A Preliminary List", *NKNM* 2: 4–7.
- Málek, J. (1992), "A Meeting of the Old and New: Saqqâra during the New Kingdom", in: Lloyd, A.B. (ed.), *Studies in Pharaonic Religion and Society in Honour of J. Gwyn Griffiths*, EES OP 8, London: EES, 57–76.
- Málek, J. (1997), "The temples at Memphis: Problems Highlighted by the EES Survey", in: Quirke, S. (ed.), *The Temple in Ancient Egypt: New Discoveries and Recent Research*, London: British Museum Press, 90–101.
- Málek, J. (2000), "Old-Kingdom Rulers as "Local Saints" in the Memphite Area during the Middle Kingdom", in: Bartá, M., Krejčí, J. (eds), *Abusir and Saqqara in the Year* 2000, Prague: Charles University, 241–258.
- Malinine, M., Posener, G., Vercoutter, J. (1968), *Catalogue des stèles du Sérapeum de Memphis*, Paris: Impr. Nationale.
- Mariette, A. (1857), Le Sérapeum de Memphis, Paris: Gide.
- Mariette, A. (1864), "La table de Saqqarah", Revue Archéologique 10: 169-186.
- Mariette, A. (1872–1889), *Monuments divers recueillis en Égypte et en Nubie*, Paris: Franck.
- Mariette, A. (1880), *Catalogue général des monuments d'Abydos découverts pendant les fouilles de cette ville*, Paris: L'imprimerie nationale.
- Mariette, A. (1885), Les Mastabas de l'Ancien Empire, Paris: F. Vieweg.
- Marković, N. (2016), "A Look through His Window: The Sanctuary of the Divine Apis Bull at Memphis", *JAEA* 1: 57–70.
- Marković, N. (2017), "The Majesty of Apis has Gone to Heaven: Burial of the Apis Bull in the Sacred Landscape of Memphis during the Late Period (664–332 BCE)", in: Kóthay, K.A. (ed.), Burial and Mortuary Practices in Late Period and Graeco-Roman Egypt: Proceedings of the International Conference Held at the Museum of Fine Arts, Budapest, 17–19 July 2014, Budapest: Museum of Fine Arts, 145–154.
- Marković, N. (2018), "Changes in Urban and Sacred Landscapes of Memphis in the Third to the Fourth Centuries AD and the Eclipse of the Divine Apis Bulls", *JEA* 104/2: 195–204.
- Martin, C.J. (2009), Demotic Papyri from the Memphite Necropolis in the Collections of the National Museum of Antiquities in Leiden, the British Museum and the Hermitage Museum, PALMA 5, Turnhout: Brepols.
- Martin, G.T. (1977), "Excavations at the Memphite Tomb of Horemheb, 1976: Preliminary Report", *JEA* 63: 13–19.

- Martin, G.T. (1978), "Excavations at the Memphite Tomb of Horemheb, 1977: Preliminary Report", *JEA* 64: 5–9.
- Martin, G.T. (1979), *The Tomb of Hetepka and Other Reliefs and Inscriptions from the Sacred Animal Necropolis in North Saqqâra*, Excavations at North Saqqâra 4, London: EES.
- Martin, G.T. (1981), "A New Kingdom Dyad from the Memphite Necropolis", *MDAIK* 37: 307–314.
- Martin, G.T. (1982), "Queen Mutnodjmet at Memphis and El-'Amarna", in: *l'Égyptologie en 1979: axes prioritaires de recherches*, Vol. 2, Paris: Éditions du Centre national de la Recherche scientifique, 275–278.
- Martin, G.T. (1985), *The Tomb-chapels of Paser and Ra'ia at Saqqâra*, EES EM 52, London: EES.
- Martin, G.T. (1987a), Corpus of Reliefs of the New Kingdom from the Memphite Necropolis and Lower Egypt, Studies in Egyptology, London: KPI.
- Martin, G.T. (1987b), "The Saqqâra New Kingdom Necropolis Excavations, 1986: Preliminary Report", *JEA* 73, 1–9.
- Martin, G.T. (1989), *The Memphite Tomb of Horemheb, Commander-in-chief of Tut'ankhamūn, 1: The Reliefs, Inscriptions, and Commentary*, EES EM 55, London: EES.
- Martin, G.T. (1991), *The Hidden Tombs of Memphis: New Discoveries from the Time of Tutankhamun and Ramesses the Great*, London: Thames and Hudson Ltd.
- Martin, G.T. (1995), "Reliefs and Architectural Fragments from New Kingdom Tombs in the Cairo Museum, Principally from the Memphite Necropolis", *NKNM* 4: 5–33.
- Martin, G.T. (1997), *The Tomb of Tia and Tia: A Royal Monument of the Ramesside Period in the Memphite Necropolis*, EES EM 58, London: EES.
- Martin, G.T. (2000), "Memphis: The Status of a Residence City in the Eighteenth Dynasty", in: Bárta, M., Krejčí, J. (eds), *Abusir and Saqqara in the Year 2000*, Prague: Charles University, 99–120.
- Martin, G.T. (2001a), *The Tombs of Three Memphite Officials: Ramose, Khay and Pabes*, EES EM 66, London: EES.
- Martin, G.T. (2001b), "Wall Paintings in Memphite Tombs of the New Kingdom", in: Davies, W.V. (ed.), *Colour and Painting in Ancient Egypt*, London: British Museum Press, 101–105.
- Martin, G.T. (2009), "Ra'y, Head of the Bakery of the Lord of Truth", in: Rößler-Köhler, U., Tawfik, T. (eds), *Die ihr vorbeigehen werdet … Wenn Gräber, Tempel und Statuen sprechen: Gedenkschrift für Prof. Dr. Sayed Tawfik Ahmed*, SDAIK 16, Berlin: De Gruyter, 145–149.
- Martin, G.T. (2012), *The Tomb of Maya and Meryt*, I: *The Reliefs, Inscriptions, and Commentary*, EES EM 99, London: EES.
- Martin, G.T. (2016), *Tutankhamun's Regent: Scenes and Texts from the Memphite Tomb of Horemheb for Students of Egyptian Art, Iconography, Architecture, and History*, EES EM 111, London: EES.

- Martin, G.T. (2017), "The Bestower and the Recipient: On a Controversial Scene in the Memphite Tomb of Horemheb", in: Verschoor, V., Stuart, A.J., Demarée, C., (eds), *Imaging and Imagining the Memphite Necropolis. Liber Amicorum René van Walsem*, EU 30, Leiden/Leuven: NINO/Peeters, 47–55.
- Martin, G.T., Lehner, M. (1989), *The Royal Tomb at El- 'Amarna*, 11: *The Reliefs, Inscriptions, and Architecture. With Plan and Sections*, ASE 39, London: EES.
- Martin, G.T., Raven, M.J., Greene Aston, B., Van Dijk, J. (1988), "The Tomb of Maya and Meryt: Preliminary Report on the Saqqâra Excavations, 1987–8", *JEA* 74: 1–14.
- Maspero, G. (1882), "Notes sur quelques points de grammaire et d'histoire", ZÄS 20: 120–135.
- Maspero, G. (1883), Guide du visiteur au musée de Boulaq, Boulaq: Musée.
- Maspero, G. (1889), *Catalogue du Musée égyptien de Marseille*, Paris: Imprimerie Nationale.
- Maspero, G. (1912), Guide du visiteur au Musée du Caire (deuxième édition), Cairo: IFAO.
- Maspero, G. (1915), Guide du visiteur au Musée du Caire (quatrième édition), Cairo: IFAO.
- Mathieson, I., Dittmer, J. (2007), "The Geophysical Survey of North Saqqara, 2001–7", *JEA* 93: 79–93.
- Mathieu, B. (2012), "Réflections sur le "Fragment Daressy" et ses hommes illustres", Zivie-Coche, C., Guermeur, I. (eds), *"Parcourir l'éternité": hommages à Jean Yoyotte*, Vol. 2, BEHE SHP 156, Turnhout: Brepols, 819–852.
- Maystre, C. (1992), *Les grands prêtres de Ptah de Memphis*, ово 113, Freiburg: Universitätsverlag.
- McFarlane, A. (2003), Mastabas at Saqqara: Kaiemheset, Kaipunesut, Kaiemsenu, Sehetepu and Others, ACER 20, Oxford: Aris & Phillips.
- Meinig, D.W. (1979), "The Beholding Eye: Ten Versions of the Same Landscape", in: Meinig, D.W. (ed.), *The Interpretation of Ordinary Landscapes: Geographical Essays*, New York: Oxford University Press, 33–48.
- Mercer, S.A.B. (1914), "The Gorringe Collection of Egyptian Antiquities", *RT* 36: 176–178.
- Meskell, L. (2008), "Memory Work and Material Practices", in: Mills, B.J., Walker, W.H. (eds), *Memory Work: Archaeologies of Material Practices*, Santa Fe: School for Advanced Research Press, 223–243.
- Meskell, L. (2012), "The Social Life of Heritage", in: Hodder, I. (ed.), *Archaeological Theory Today* (2nd ed.), Cambridge: Polity, 229–250.
- Metawi, D. (2015), "Mery-Maat, an Eighteenth Dynasty *iry* '*; n pr pt*^{*h*} from Memphis and His Hypothetical Family", *JEA* 101: 281–295.
- Metawi, D. (2016), "A Late Eighteenth Dynasty Memphite Stela (Cairo Museum JE 20222)", *SAK* 45: 227–235.
- Metawi, D. (2018), "The Stela of the Outline Draftsman Trr and His Family (Cairo Museum JE 18924)", JNES 77/1: 31–40.

- Michaels, A. (2006), "Sakrale Landschaften und religiöse Raumgefühle", *Archäologischer Anzeiger 1. Halbband 2006: Holy Places, Sacred Landscapes*: 275–284.
- Miller, R. (2003), "Biographical Method", in: Miller, R.L., Brewer, J. (eds), *The A-Z of Social Research*, London: SAGE Publications, 15–17.
- Moeller, N. (2010), "Tell Edfu: Preliminary Report on Seasons 2005–2009", *JARCE* 46: 81–111.
- Moeller, N. (2016), *The Archaeology of Urbanism in Ancient Egypt: From the Predynastic Period to the End of the Middle Kingdom*, Cambridge: Cambridge University Press.
- Mogensen, M. (1919), *Stèles égyptiennes au musée national de Stockholm*, Copenhagen: Höst.
- Moje, J. (in preparation), Josef Passalacqua: Ausgräber—Autodidakt—Museumsägyptologe. Eine Biographie für den ersten Direktor des Ägyptischen Museums Berlin. Mit einem Katalog der ehemaligen "Sammlung Passalacqua".
- Mond, R., Myers, O.H. (1940), *Temples of Armant: A Preliminary Survey*, MEEF 43, London: EES.
- Morales, A.J. (2006), "Traces of Official and Popular Veneration to Nyuserra Iny at Abusir: Late Fifth Dynasty to the Middle Kingdom", in: Barta, M., Coppens, F., Krejči, J. (eds), *Abusir and Saqqara in the Year 2005: Proceedings of the Conference Held in Prague (June 27–July 5, 2005)*, Prague: Czech Institute of Egyptology, Faculty of Arts, Charles University, 311–341.
- Moreno Garcia, J.C. (2012), "Households", in: Wendrich, W. (ed.), *UCLA Encyclopedia of Egyptology*, Los Angeles: UCLA, 1–12. DOI: http://escholarship.org/uc/item/2bn8c9gz
- Moreno Garcia, J.C. (2013), Ancient Egyptian Administration, HdO 104, Leiden: Brill.
- Moret, A. (1919), "Monuments égyptiens de la collection du comte de Saint-Ferriol", *Revue Egyptologique n.s.* 1: 166–169.
- Morkot, R.G. (1990), "Nb-M3"t-R"-United-with-Ptah", JNES 49: 323-337.
- Moursi, M. (1981), "Die Stele des Veziers Re-hotep (Kairo JE 48845)", MDAIK 37: 321-329.
- Moussa, A.M. (1981), "Excavations in the Valley Temple of King Unas at Saqqara", *ASAE* 64: 75–77.
- Moussa, A.M. (1984–1985), "A Limestone Lintel of *Imn-m-ipt* from Saqqara", *ASAE* 70: 35.
- Müller, I. (1974), "Die Eingeweidekrüge des Berliner Ägyptischen Museums", in: Luft, U. (ed.), *Festschrift zum 150järigen Bestehen des Berliner Ägyptischen Museums*, Berlin: Akademie-Verlag, 183–193.
- Munro, P. (1988), "Some Ramesside Monuments from the Area of Ny-neter in the Ounas Cemetery, Saqqara", in: Zivie, A.-P. (ed.), *Memphis et ses necropoles au Nouvel Empire: Nouvelles données, nouvelles questions. Actes du Colloque International CNRS, Paris, 9 au 11 octobre 1986*, Paris: CNRS, 73–79.
- Munro, P. (1993), Der Unas-Friedhof Nord-West. 1: Topographisch-historische Einleitung. Das Doppelgrab der Königinnen Nebet und Khenut, 1, Mainz: Von Zabern.

- Munro, P. (2001), "Report on the Work Carried Through by the Mission during Their 16th Campaign in the Ounas Cemetery Area of King Ny-neter, Saqqara, Spring 2001", Fieldwork Report for the SCA/EAO, unpublished.
- Murnane, W.J. (1994), "Too Many High Priests? Once Again the Ptahmoses of Ancient Memphis", in: Silverman, D.P. (ed.), For His Ka: Essays Offered in Memory of Klaus Baer, SAOC 55, Chicago: The Oriental Institute of the University of Chicago 187–196.
- Murnane, W.J. (1998), "The Organization of Government under Amenhotep 111", in: O'Connor, D., Cline, E.H. (eds), *Amenhotep 111: Perspectives on His Reign*, Ann Arbor: The University of Michigan Press, 173–222.
- Mynářová, J. (2006), "Abusir—New Evidence for the New Kingdom: LA 5, Tomb A, Shaft 1—Blue Painted Pottery", in: Bárta, M., Coppens, F., Krekjčí, J. (eds), *Abusir and Saqqara in the Year 2005: Proceedings of the Conference Held in Prague (June 27– July 5, 2005)*, Prague: Czech Institute of Egyptology, Faculty of Arts, Charles University, 74–82.
- Mynářová-Kořínková, J. (2006), "Abusir in the New Kingdom: Current Research by the Czech Institute of Egyptology", in: Dann, R.J. (ed.), *Current Research in Egyptology* 2004: Proceedings of the Fifth Annual Symposium which Took Place at the University of Durham January 2004, Oxford: Oxbow, 112–117.
- Myśliwiec, K. (1978), "Zwei Pyramidia der XIX. Dynastie aus Memphis", SAK 6: 139-155.
- Myśliwiec, K. (2018), "The "Dry Moat": A New Project", in: Kuraszkiewicz, K.O., Kopp, E., Takács, D. (eds), "The Perfection that Endures ...": Studies on Old Kingdom Art and Archaeology, Warsaw: Zakład Egiptologii, Wydział Orientalistyczny, Uniwersytet Warszawski, 227–332.
- Naville, E. (1880), "Les quatre stèles orientées du musée de Marseille", in: *Congrès provincial des orientalistes: compte rendu de la troisième session, Lyon, 18*78, vol. 1, Lyon: Imprimerie Pitrat Ainé, 275–293.
- Naville, E. (1886), Das aegyptische Todtenbuch, Berlin: Asher.
- Naville, E. (1987), "Le roi Teta Merenptah", ZÄS 16: 69–72.
- Navrátilová, H. (2013), "New Kingdom Graffiti in Dahshur, Pyramid Complex of Senwosret III: Preliminary Report. Graffiti Uncovered in Seasons 1992–2010", *JARCE* 49: 113–141.
- Navrátilová, H. (2015), Visitors' Graffiti of Dynasties 18 and 19 in Abusir and northern Saqqara: With a Survey of the Graffiti at Giza, Southern Saqqara, Dahshur and Maidum (2nd. rev. edn), Wallasey: Abercromby.
- Navrátilová, H. (2016), "Khaemwaset in Dahshur: The Prince and the Stones", in: Landgráfová, R., Mynářová, J. (eds), *Rich and Great: Studies in Honour of Anthony J. Spalinger on the Occasion of his 70th Feast of Thoth*, Prague: Charles University, Faculty of Arts, 259–266.
- Navrátilová, H. (2017), "Thutmoside Graffiti and Thutmoside Traditions: A View from Memphis", in: Gillen, T. (ed.), (*Re*)productive Traditions in Ancient Egypt: Proceed-

ings of the Conference Held at the University of Liège, 6th–8th February 2013, Liège: Presses universitaires de Liège, 537–561.

- Needler, W. (1953), "A Thirty-square Draught-board in the Royal Ontario Museum", *JEA* 39: 60–75.
- Nehls, H. (1991), "Der Altertumsforscher Nicolaus Johann Heinrich Benjamin Freiherr von Minutoli (1772–1846)", *FuB* 31: 159–168.
- Nelson, M., Piérini, G. (1978), *Catalogue des antiquités égyptiennes: Collection des musées d'archéologie de Marseille*, Marseille: Musées d'archéologie.
- Newberry, P.E. (1906), *Scarabs: An Introduction to the Study of Egyptian Seals and Signet Rings*, London: Archibald Constable.
- Newberry, P.E. (1937–1957), *Funerary Statuettes and Model Sarcophagi*, CGC nos 46530–48575, Cairo: IFAO.
- Nicholson, C. (1891), Aegyptiaca: Comprising a Catalogue of the Egyptian Antiquities Collected in the Years 1856, 1857, and now Deposited in the Museum of the University of Sydney, London: Harrison and Sons.
- Nicholson, P.T. (2016), "The Sacred Animal Necropolis at North Saqqara: Narrative of a Ritual Landscape", in Price, C., Forshaw, R., Chamberlain, A., Nicholson, P.T. (eds), *Mummies, Magic and Medicine in Ancient Egypt: Multidisciplinary Essays for Rosalie David*, Manchester: Manchester University Press, 19–31.
- Nicholson, P.T., Harrison, J., Ikram, S., Earl, E., Qin, Y. (2013), "Geoarchaeological and Environmental Work in the Sacred Animal Necropolis", *Studia Quaternaria* 30: 83– 89.
- Nielsen, A.P., Groes, L. (2014), "Ethnography Inside the Walls: Studying the Contested Space of the Cemetery", *EPIC* 2014/1:109–118.
- Nizzoli, A. (1841), *Memorie sull' Egitto e specialmente sui costume delle donne orientale e gli harem, scritte durente il suo soggiorno in quel paese (1819–1828)*, Milan: Tipografia e Libreria Pirotta e C.
- Nizzoli, G. (1880), "Relative al gabinetto di antichità", in: Zannoni, G.-B., *Museo Nizzoli, a. 1824: catalogo ed inventario*, Documenti inediti per servire alla storia dei musei d'Italia, Florence, 371–376.
- Nolte, B. (1971), "An Egyptian Glass Vessel in the Metropolitan Museum of Art", *MMJ* 4: 167–171.
- Nora, P. (1997), Les lieux de mémoire, Paris: Gallimard.
- Norton, R.D. (1979), *City Life-cycles and American Urban Policy*, New York: Academic Press.
- Nouh, H. (2010), "The Sarcophagus of the Vizier Nfr-rnpt at Saqqara", in: El-Aguizy, O., Sherif Ali, M. (eds), *Echoes of Eternity: Studies Presented to Gaballa Aly Gaballa*, Wiesbaden: Harrassowitz, 117–126.
- Nouh, H.M. (2015), "A Religious Scene from the Royal Scribe *Hwy-nfr* at Saqqara", in: Haikal, H. (ed.), *Mélanges offerts à Ola el-Aguizy*, BdÉ 164, Cairo: IFAO, 325–329.

- Ockinga, B. (1997), *A tomb from the Reign of Tutankhamun at Akhmim*, Warminster: Aris & Phillips.
- Ockinga, B.G. (2000), "The Saqqara Tomb of the Overseer of Craftsmen and Chief Goldworker, Amenemone", in: Bartá, M., Krejčí, J. (eds), *Abusir and Saqqara in the Year* 2000, Prague: Academy of Sciences of the Czech Republic, Oriental Institute, 121– 132.
- Ockinga, B.G., (2004), Amenemone the Chief Goldsmith: A New Kingdom Tomb in the Teti Cemetery at Saqqara, ACER 22, Oxford: Aris & Phillips.
- Ockinga, B.G. (2007), "Use, Reuse, and Abuse of "Sacred Space": Observations from Dra Abu al-Naga", in: Dorman, P.F., Bryan, B.M. (eds), *Sacred Space and Sacred Function in Ancient Thebes*, SAOC 61, Chicago: Oriental Institute of the University of Chicago, 139–162.
- Ockinga, B.G. (2011), "In Search of the New Kingdom Tombs in the Teti Pyramid Cemetery North: Preliminary Results of the 2009 and 2010 Seasons Conducted by Macquarie University", in: Bárta, M., Coppens, F., Krejčí, J. (eds), *Abusir and Saqqara in the Year 2010*, Vol. 1, Prague: Charles University, 119–138.
- Ockinga, B.G. (2012), "Evidence for New Kingdom Tomb Structures in the Teti Pyramid Cemetery North: Insights from the Macquarie Excavations", in: Evans, L. (ed.), *Ancient Memphis Enduring is the Perfection': Proceedings of the International Conference Held at Macquarie University, Sydney on August 14–15, 2008*, OLA 214, Leuven: Peeters, 371–395.
- Ockinga, B.G., Binder, S. (2013), "Fragments of an Amarna-age Stele in the Teti Pyramid Cemetery North", *Études et Travaux* 26: 502–516.
- O'Connor, D. (1985), "The "Cenotaphs" of the Middle Kingdom at Abydos", in: Posener-Kriéger, P. (ed.), *Mélanges Gamal eddin Mokhtar*, Vol. 2, Cairo: IFAO, 161–177.
- O'Connor, D. (2009), *Abydos: Egypt's First Pharaohs and the Cult of Osiris*, London: Thames & Hudson.
- Oeters, V. (2012), *Images of Saqqara: Thirty-Eight Years of (Anglo-)Dutch Excavations*, Leiden: Friends of Saqqara.
- Oeters, V., (2017), "The Tomb of Tatia, *Wab*-Priest of the Front of Ptah and Chief of the Goldsmiths", in: Verschoor, V., Stuart, A.J., Demarée, C., (eds), *Imaging and Imagining the Memphite Necropolis: Liber Amicorum René van Walsem*, EU 30, Leiden/Leuven: NINO/Peeters, 57–80.
- Olafson, F.A. (1987), *Heidegger and the Philosophy of Mind*, New Haven: Yale University Press.
- Olivier, L. (2001), "Duration, Memory and the Nature of the Archaeological Record", in: Karlsson, H. (ed.), It's About Time: The Concept of Time in Archaeology, Göteborg: Bricoleur Press, 61–70.
- Olivier, L. (2004), "The Past of the Present: Archaeological Memory and Time", *Archaeological Dialogues* 10/2: 204–213.

- Olsen, R.R. (2018), Socioeconomic Aspects of Ancient Egyptian Private Tomb Construction: A Study on New Kingdom Tomb Volumetrics as Economic Markers, PhD thesis, Det Humanistiske Fakultet, Københavns Universitet, Copenhagen.
- Olwig, K.R. (1993), "Sexual Cosmology: Nation and Landscape at the Conceptual Interstices of Nature and Culture, or: What Does Landscape Really Mean?", in: Bender, B. (ed.), *Landscape: Politics and Perspectives*, Providence: Berg, 307–343.
- Onderka, P., Bělohoubková, D., Peterková Hlouchová, M. (2020), Slunecní Králové. Průvodce k výstavě Národní muzeum (Kings of the Sun. Exhibition Guide National Museum), Prague: National Museum.
- Orsenigo, C. (2013), "A Newly Identified Relief from the Tomb-chapel of Mose at Saqqara", ZÄS 140/2: 167–171.
- Papmehl-Dufay, L. (2015), "Places that Matter", in: Kolen, J., Renes, H., Hermans, R. (eds), Landscape Biographies: Geographical, Historical and Archaeological Perspectives on the Production and Transmission of Landscapes, Amsterdam: Amsterdam University Press, 143–165.
- Parker, R. (2017), "An Undisturbed Minor Burial in the Teti Cemetery", in: Bárta, M., Coppens, F., Krejčí, J. (eds), *Abusir and Saqqara in the Year 2015*, Prague: Czech Institute of Egyptology, Faculty of Arts, Charles University, 545–556.
- Parker Pearson, M. (1993), "The Powerful Dead: Archaeological Relationships between the Living and the Dead", *CAJ* 3/2: 203–229.
- Parkinson, R.B. (1997), The Tale of Sinuhe and Other Ancient Egyptian Poems 1940– 1640 BC, Oxford: Clarendon Press.
- Pasquali, S. (2008), "Le dépôt extra-sépulchral trouvé par Fl. Petrie à Gîza-Sud", *RdE* 59: 357–368.
- Pasquali, S. (2011), Topographie cultuelle de Memphis 1, a- Corpus: Temples et principaux quartiers de la XVIIIe dynastie, CENiM 4, Montpellier: Université Montpellier III.
- Pasquali, S. (2012), "Trois fonctionnaires memphites du Nouvel Empire", *ENiM* 5: 133–149.
- Pasquali, S. (2013), "La tombe perdue de Bouri, employé du domaine d'Aton à Memphis", *BIFAO* 113: 305–323.
- Pasquali, S. (2017), "Les Fouilles d'Auguste Mariette à Saqqara (1858–1875): les tombeaux du Nouvel Empire", in: Bárta, M., Coppens, F., Krejčí, J. (eds), *Abusir and Saqqara in the Year 2015*, Prague: Charles University, 557–582.
- Pasquali, S. (2021), "Retour à Ro-Setaou, l'antre de Sokar: autour d'une représentation ramesside du devenir *post mortem*", in: Collombert, P., Coulon, L., Guermeur, I., Thiers, C. (eds), *Questionner le Sphinx: Mélanges offerts à Christiane Zivie-Coche*, Vol. 1, BibEt 178, Cairo: 1FAO, 379–390.
- Pasquali, S., Gessler-Löhr, B. (2011), "Un nouveau relief du grand intendant de Memphis, Ipy, et le temple de Ptah du terrain-*b^cḥ*", *BIFAO* 111: 281–299.

- Passalacqua, J. (1826), *Catalogue raisonné et historique des antiquités découvertes en Égypte*, Paris: À la Galerie d'antiquités égyptiennes.
- Peck, W.H. (2011), *Egypt in Toledo: The Ancient Egyptian Collection at the Toledo Museum of Art*, Toledo: Toledo Museum of Art.
- Pellegrini, A. (1898), "I Canopi del Museo Archeologico di Firenze", *Giornale della Società Asiatica Italiana* 11: 73–95.
- Pernigotti, S. (1990), "Il rilievo Bologna кs 1945", SEAP 7: 1-7.
- Pernigotti, S. (1991), "Amalia Nizzoli e le sue "Memorie sull'Egitto"", in: Pernigotti, S. (ed.), *Aegyptiaca Bononiensia*, Pisa: Giardini, 3–84.
- Pernigotti, S. (2001–2002), "Materiali per il dossier di Hormin", Ocnus: Quaderni della scuola di specializzazione in archeologia 9–10: 155–167.
- Perring, J. (1842), *The Pyramids to the South-ward of Gizeh, Part III of Work Entitled Pyramids of Gizeh*, London: Fraser.
- Perrot, G., Chipiez, C. (1882), *Histoire de l'art dans l'antiquité, 1: l'Égypte*, Paris: Hachette.
- Peterson, B.J. (1969), "Some Reliefs from the Memphite Necropolis", MB 5: 5-15.
- Peterson, B.J. (1974), "Ramesside Mannerism", MB 9: 5-12.
- Petrie, W.M.F. (1902), Abydos Part I, MEEF 22, London: EEF.
- Petrie, W.M.F. (1909), *Memphis* I, BSAE/ERA 14, London: SAE.
- Petrie, W.M.F. (1913), Tarkhan 1 and Memphis V, BSAE/ERA 23, London: SAE.
- Petrie, W.M.F. (1935), Shabtis, Illustrated by the Egyptian Collection in University College, London, with Catalogue of Figures from Many Other Sources, BSAE/ERA 57, London: BSAE.
- Petrie, W.M.F., Brunton, G. (1924), Sedment II, BSAE/ERA 27, London: BSAE.
- Phelps, D.O., "Intentionally Forgetting the Amarna Royal Family—Inalienable Artifacts Amongst Tutankhamun's Burial Assemblage", Paper at *The 71st American Research Center in Egypt Annual Meeting*, Toronto (online), 03.04.2020.
- Piacentini, P., Orsenigo, C. (2009), "The Discovery of the Tomb of Mose and Its "Juridical" Inscription", in: Piacentini, P., Orsenogo, C. (eds), *Egyptian Archives: Proceedings* of the First Session of the International Congress Agyptian Archives / Egyptological Archives Milano, September 9–10, 2008, Milan: Cisalpino, 83–102.
- Picardo, N. (2015), "Hybrid Households: Institutional Affiliation and Household Identity in the Town of Wah-sut (South Abydos)", in: Müller, M. (ed.), *Household Studies in Complex Societies:* (*Micro*) Archaeological and Textual Approaches, Chicago: Oriental Institute, University of Chicago, 243–287.
- Piccirillo, M. (1983), *Studium Biblicum Franciscanum Jerusalem, Museum*, Jerusalem: Franciscan Printing Press.
- Pieke, G. (2013), "Neue Reliefs aus dem Grab des Mereruka in der Berliner Abklatschsammlung", in: Budka, J., Gundacker, R., Pieke, G. (eds), *Florilegium Aegyptiacum eine wissenschaftliche Blütenlese von Schülern und Freunden für Helmut Satzinger zum 75. Geburtstag am 21. Jänner 2013*, Göttingen: Seminar für Ägyptologie und Koptologie der Universität Göttingen, 295–311.

- Pieke, G. (2016), ""Der Blick zurück nach vorn": Anmerkungen zur Grabdekoration des Mes in Saqqara", in: Franzmeier, H., Rahren, T., Schulz, R. (eds), *Mit archäologischen Schichte schreiben: Festschrift für Edgar B. Pusch zum 70. Geburtstag*, Hildesheim: Gebrüder Gerstenberg, 219–243.
- Pieke, G. (2021), "Finding a New Balance: Non-royal Tombs of the Post-Amarna Period in Western Thebes", in: Coppens, F. (ed.), Continuity, Discontinuity and Change: Perspectives from the New Kingdom to the Roman Era, Prague: Charles University, Faculty of Arts, 109–191.
- Pierret, P. (1874), *Recueil d'inscriptions inédits du musée Égyptien du Louvre*, I, Paris: Franck.
- Pierret, P. (1878), *Recueil d'inscriptions inédits du musée Égyptien du Louvre*, Hildesheim: G. Olms.
- Pischikova, E. (2015), "Tombs of Karakhamun (TT 223) and Karabasken (TT 391) as Part of the Theban Sacred Landscape in the Kushite Period", in: Thiers, C. (ed.), *Documents de theologies thébaines tardives* (*D*3*T* 3), Montpellier: Université Paul Valéry, 141–157.
- Polkowski, P. (2015), "The Life of Petroglyphs: A Biographical Approach to Rock Art in the Dakhleh Oasis, Egypt", *AIRA* 41: 43–55.
- Polz, D., (1995), "Dra' Abu el-Naga: Die thebanische Nekropole des frühen Neuen Reiches", in: Assmann, J. (ed.), Thebanische Beamtennekropolen: neue Persektiven archäologischer Forschung. Internationales Symposion, Heidelberg, 9.–13.6.1993, SAGA 12, Heidelberg: Heidelberger Orientverlag, 25–42.
- Polz, D. (2007), Der Beginn des Neuen Reiches: zur Vorgeschichte einer Zeitenwende, SDAIK 31, Berlin: De Gruyter.
- Pörtner, B. (1908), *Aegyptische Grabsteine und Denksteine aus Athen und Konstantinopel*, Strasbourg: Verl. Von Schlesier & Schweikhardt.
- Posener-Kriéger, P. (1981), "Construire une tombe à l'Ouest de Mn-nfr (P Caire 52002)", *RdE* 33: 47–58.
- Posener-Kriéger, P. (1996), "Au plaisir des paléographes Papyrus Caire JE 52003", in: Der Manuelian, P. (ed.), *Studies in Honor of William Kelly Simpson*, Boston: Museum of Fine Arts, 655–664.
- Pouls Wegner, M.-A. (2020), "Reading Abydos as the Landscape of Postmortem Transformation", in: Geisen, C. (ed.), *Ritual Landscape and Performance: Proceedings of the International Conference on Ritual Landscape and Performance, Yale University, September* 23–24, 2016, New Haven: Yale Egyptology, 69–88.
- Pred, A. (1984), "Place as Historically Contingent Process: Structuration and the Time-Geography of Becoming Places", *AAAG* 74/2: 279–297.
- Pred, A. (1990), Making Histories and Constructing Human Geographies: The Local Transformation of Practice, Power Relations, and Consciousness, Boulder: Westview Press.

- Price, C. (2012), "Scotland at Saqqara: The Work of the Saqqara Geophysical Survey Project, 1990–Present", *Saqqara Newsletter* 10: 47–51.
- Pusch, E.B. (1979), *Das Senet-Brettspiel im Alten Ägypten*, мÄs 38, Munich: Deutscher Kunstverlag.
- Quack, J. (1992), Studien zur Lehre für Merikare, GOF 4/23, Wiesbaden: Harrassowitz.
- Quibell, J.E. (1907), Excavations at Saqqara (1905–1906), Cairo: IFAO.
- Quibell, J.E. (1908), Excavations at Saqqara (1906–1907), Cairo: IFAO.
- Quibell, J.E. (1909), Excavations at Saqqara (1907–1908), Cairo: IFAO.
- Quibell, J.E. (1912), Excavations at Saqqara (1908–9, 1909–10): The Monastery of Apa Jeremias, Cairo: IFAO.
- Quibell, J.E. (1913), Excavations at Saqqara (1911–1912): The Tomb of Hesy, Cairo: 1FAO.
- Quibell, J.E., Hayter, A.G.K. (1927), *Excavations at Saqqara: Teti Pyramid, North Side*, Cairo: 1FAO.
- Quibell, J.E., Olver, A. (1926), "An Ancient Egyptian Horse", ASAE 26: 172-176.
- Radwan, A. (1987), "Six Ramesside Stelae in the Popular Pyramidion-Form", *ASAE* 71: 223–228.
- Raedler, C. (2004), "Die Wesire Ramses' II.—Netzwerke der Macht", in: Gundlach, R., Klug, A. (eds), *Das ägyptische Königtum im Spannungsfeld zwischen Innen- und Außenpolitik im 2. Jahrtausend v. Chr.*, KSG 1, Wiesbaden: Harrassowitz, 277–416.
- Raedler, C. (2011), "Prestige, Role and Performance: Ramesside High Priests of Memphis", in: Gundlach, R., Spence, K. (eds), 5. Symposium zur altägyptischen Königsideologie/5th Symposium on Egyptian Royal Ideology: Palace and Temple. Architecture— Decoration—Ritual. Cambridge, July 16th–17th, 2007, KSG 4/2, Wiesbaden: Harrassowitz, 135–154.
- Raedler, C. (2012), ""Kopf der Schenut"—politische Entscheidungsträger der Ära Ramses' 11.", in: Beinlich, H. (ed.), 6. Symposium zur ägypischen Königsideologie / 6th Symposium on Egyptian Royal Ideology "Die Männer hinter dem König", KSG 4/3, Wiesbaden: Harrassowitz, 123–150.
- Rammant-Peeters, A. (1983), *Les pyramidions égyptiens du Nouvel Empire*, OLA 11, Leuven: Peeters.
- Raue, D. (1995), "Zum memphitischen Privatgrab im Neuen Reich", *MDAIK* 51: 255–268.
- Raue, D. (1998), "Ein Wesir Ramses' 11.", in: Guksch, H., Polz, D. (eds), Stationen: Beitrage zur Kulturgeschichte Ägyptens. Rainer Stadelmann gewidmet, Mainz: Von Zabern, 340–351.
- Raue, D. (1999), *Heliopolis und das Haus des Re: Eine Prosopographie und ein Toponym im Neuen Reich*, ADAIK 16, Berlin: Achet-Verlag.
- Raven, M.J. (1991), *The Tomb of Iurudef: A Memphite Official in the Reign of Ramesses 11*, EES EM 57, London: EES.
- Raven, M.J. (1997), "A Stela Relocated", in: Aksamit, J. (ed.), Essays in Honour of Prof.

Dr. Jadwiga Lipińska, Warsaw Egyptological Studies 1, Warsaw: National Museum in Warsaw, 139–148.

- Raven, M.J. (2001), *The Tomb of Maya and Meryt* 11: *Objects and Skeletal Remains*, EES EM 65, London: EES.
- Raven, M.J. (2005), The Tomb of Pay and Raia at Saqqara, EES EM 74, London: EES.
- Raven, M.J. (2007), *Hakken in het zand: 50 jaar opgraven in Egypte door het Rijksmuseum van Oudheden*, Leiden: RMO.
- Raven, M.J. (2014), "Eenheid in verscheidenheid: Veertig jaar opgraven in het Nieuwerijks grafveld van Sakkara", in: Kaper, O.E., Dercksen, J.G. (eds), *Waar de geschiedenis begon: Nederlandse onderzoekers in de ban van spijkerschrift, hiërogliefen en aardewerk. Uitgave naar aanleiding van het 75-jarig bestaan van het Nederlands Instituut voor het Nabije Oosten, 1939–2014*, Peeters: Leuven, 325–338.
- Raven, M.J. (2018), "The Saqqara Necropolis in the Ramesside Period: Between Tradition and Innovation", in: Kubisch, S., Rummel, U. (eds), *The Ramesside Period in Egypt: Studies into Cultural and Historical Processes of the 19th and 20th Dynasties*, Berlin: De Gruyter, 239–248.
- Raven, M.J., (2020a), "A Group of Minor Priests of Ptah from the New Kingdom Necropolis at Saqqara", in: Kamrin, J., Bárta, M., Ikram, S., Lehner, M., Megahed, M., (eds), *Guardian of Ancient Egypt. Studies in Honor of Zahi Hawass*, Vol. 111, Prague: Charles University, Faculty of Arts, 1303–1317.
- Raven, M.J. (2020b), *The Tombs of Ptahemwia and Sethnakht at Saqqara*, PALMA 22, Leiden: Sidestone Press.
- Raven, M.J., Martin, G.T., Van Dijk, J., Aston, B.G., Strouhal, E. (1997), "Preliminary Report on the Saqqara Excavations, Season 1996", *OMRO* 77: 73–86.
- Raven, M.J., Van Walsem, R., Aston, B.G., Dunsmore, A., Ikram, S. (2006–2007), "Preliminary Report on the Leiden Excavations at Saqqara, Season 2007: The Tomb of Ptahemwia", *JEOL* 40: 19–39.
- Raven, M.J., Hays, H.M., Lacher, C., Duistermaat, K., Regulski, I., Aston, B.G., Horáčková, L., Warner, N. (2008–2009), "Preliminary Report on the Leiden Excavations at Saqqara, Season 2008: The Tomb of Ptahemwia", *JEOL* 41: 5–30.
- Raven, M.J., Hays, H.M., Horáčková, L., Warner, N., Neilson, M (2010), "Preliminary Report on the Leiden Excavations at Saqqara, Season 2009: The Tombs of Khay 11 and Tatia", *JEOL* 42: 5–24.
- Raven, M.J., Hays, H.M., Aston, B.G., Cappers, R., Deslandes, B., Horáčková, L. (2011a),
 "Preliminary Report on the Leiden Excavations at Saqqara, Season 2010: An Anonymous Tomb", *JEOL* 43: 3–18.
- Raven, M.J., Verschoor, V., Vugts, M., Van Walsem, R. (2011b), *The Memphite Tomb of Horemheb Commander in Chief of Tutankhamun*, v: *The Forecourt and the Area South of the Tomb With Some Notes on the Tomb of Tia*, PALMA 6, Turnhout: Brepols.

- Raven, M.J., Aston, B.G., Horáčková, L., Picchi, D., Bleeker, A. (2012–2013), "Preliminary Report on the Leiden Excavations at Saqqara, Season 2013: The Tombs of Sethnakht and an Anonymous Official", *JEOL* 44: 3–21.
- Raven, M.J., Van Walsem, R. (2014), *The Tomb of Meryneith at Saqqara*, PALMA 10, Turnhout: Brepols.
- Raven, M.J., Aston, G.G., Del Vesco, P., Greco, C., Picchi, D., Weiss, L., Bleeker, A. (2014–2015), "Preliminary Report on the Leiden-Turin Excavations at Saqqara, Season 2015: The Tomb of an Anonymous Official (Tomb x) and Its Surroundings", *JEOL* 45: 3–17.
- Raven, M.J., Greco, C., Del Vesco, P., Weiss, L., Aston, B.G., Scheers, A.-J., Warner, N. (2019), "Preliminary Report on the Leiden-Turin Excavations at Saqqara, Season 2017: The Shaft of Samut and the New Area to the North of the Tomb of Maya", *JEOL* 47: 129–150.
- Raven et al. (forthcoming), *Five New Kingdom Tombs at Saqqara*, PALMA, Leiden: Sidestone Press.
- Raven, M.J., Staring, N. (forthcoming), "The Tomb of Ry", in: Raven, M.J. (ed.), *Five New Kingdom Tombs at Saqqara*, PALMA, Leiden: Sidestone Press.
- Reader, C. (2004), "On Pyramid Causeways", JEA 90: 63-71.
- Reader, C. (2017), "An Early Dynastic Ritual Landscape at North Saqqara: An Inheritance from Abydos?", *JEA* 103/1: 71–98.
- Reader, C. (2018), "Saqqara Before the Step Pyramid", *Ancient Egypt: The History, People and Culture of the Nile Valley* 106, 18/4: 34–40.
- Reeves, N. (1993), "The Ashburnham Ring and the Burial of General Djehuty", *JEA* 79: 259–261.
- Reinisch, L. (1863), "Die Grabstele des Priesters Ptah'emwa", Akademie der Wissenschaften (Wien), Philosophisch-Historische Klasse: Sitzungsberichte 42/6: 261–275.
- Reinisch, L. (1865), Die ägyptischen Denkmaeler in Miramar, Vienna: Braumüller.
- Regulski, I. (2011a), "Reinvestigating the Second Dynasty at Saqqara", in: Bárta, M., Coppens, F., Krejčí, J. (eds), *Abusir and Saqqara in the Year 2010*, vol. 2, Prague: Czech Institute of Egyptology, Faculty of Arts, Charles University, 694–708.
- Regulski, I. (2011b), "Investigating a New Necropolis of Dynasty 2 at Saqqara", in: Friedman, R.F., Fiske, P.N. (eds), *Egypt at Its Origins* 3: *Proceedings of the Third International Conference "Origins of the State: Predynastic and Early Dynastic Egypt", London, 27th–1st August 2008*, OLA 205, Leuven: Peeters, 293–311.
- Regulski, I. (ed.) (2019), *Abydos: The Sacred Land at the Western Horizon*, BMPES 8, Leuven: Peeters.
- Regukski, I., Lacher, C., Hood, A. (2010), "Prelimminary Report on the Excavations in the Second Dynasty Necropolis at Saqqara, Season 2009", *JEOL* 42: 25–53.
- Reisner, G.A. (1907), Amulets (Nos. 5218–6000 et 12001–12527), Catalogue général des antiquités égyptiennes du musée du Caire, Cairo: IFAO.

- Reisner, G.A. (1931), *Mycerinus: The Temples of the Third Pyramid at Giza*, Cambridge: Harvard University.
- Reisner, G.A. (1967), Canopics, CGC nos 4001-4740 and 4977-5033, Cairo: 1FAO.
- Renes, J. (2015), "Layered Landscapes: A Problematic Theme in Historic Landscape Research", in: Kolen, J., Renes, H., Hermans, R. (eds), Landscape Biographies: Geographical, Historical and Archaeological Perspectives on the Production and Transmission of Landscapes, Amsterdam: Amsterdam University Press, 403–421.
- Redford, D.B. (1986), *Pharaonic King-lists, Annals and Day-books: A Contribution to the Study of the Egyptian Sense of History*, SSEA Publication 4, Mississauga: Benben.
- Richards, J.E. (2005), Society and Death in Ancient Egypt: Mortuary Landscapes of the *Middle Kingdom*, Cambridge: Cambridge University Press.
- Rindi Nuzzolo, C. (2016), "Giuseppe and Amalia Nizzoli in Egypt: Details on the Formation of the Third Collection of Egyptian Antiquities as Seen from a Previously Unknown Document", in: Hudáková, L., Hudec, J. (eds), *Egypt and Austria IX. Perception of the Orient in Central Europe (1800–1918). Proceedings of the Symposium Held at Betliar, Slovakia (October 21st to 24th, 2013)*, Kraków: Aigyptos Foundation, 279–295.
- Rindi Nuzzolo, C., Guidotti, I. (2017), "Eight Years Following the Traces of Giuseppe and Amalia Nizzoli: Preliminary Results of the Nizzoli Project", in: Tomorad, M., Popielska-Grzybowska, J. (eds), *Egypt 2015: Perspectives of Research. Proceedings of the Seventh European Conference of Egyptologists 2nd–7th June 2015, Zagreb, Croatia,* Archaeopress Egyptology 18, Oxford: Archaeopress, 347–358.
- Roberts, S. (1991), "A Critical Evaluation of the City Life Cycle Idea", *Urban Geography* 12: 431–445.
- Roccati, A., Vittozzi, G.C. (eds) (2002), *Tra le Palme del Piceno: Egitto, Terra del Nilo. Catalogo della mostra a San Benedetto del Tronto, 14 luglio–30 ottobre 2002*, Poggibonsi: Arti Grafiche Nencini.
- Roeder, G. (1924), Aegyptische Inschriften aus den Staatlichen Museen zu Berlin, 2: Inschriften des Neuen Reichs, Leipzig: Hinrichs.
- Rooijendijk, C. (2005), *That City is Mine! Urban Ideal Images in Public Debates and City Plans, Amsterdam & Rotterdam, 1945–1995*, PhD thesis, University of Amsterdam (UvA), Amsterdam.
- Roymans, N. (1995), "The Cultural Biography of Urnfields and the Long-term History of a Mythical Landscape", *Archaeological Dialogues* 2/1: 2–24.
- Roymans, N., Gerritsen, F., Van der Heijden, C., Bosma, K. and Kolen, J. (2009), "Landscape Biography as a Research Strategy: The Case of the South Netherlands Project", *Landscape Research* 34/3: 337–359.
- Ruffle, J., Kitchen, K.A. (1979), "The Family of Urhiya and Yupa, High Stewards of the Ramesseum", in: Ruffle, J., Kitchen, K.A., Gaballa, G.A. (eds), *Glimpses of Ancient Egypt: Studies in Honour of H.W. Fairman*, Orbis Aegyptiorum speculum, Warminster: Aris & Phillips, 55–74.

- Rummel, U. (2018), "Ritual Space and Symbol of Power: Monumental Architecture in Thebes at the End of the New Kingdom", in: Kubisch, S., Rummel, U. (eds), *The Ramesside Period in Egypt: Studies into Cultural and Historical Processes of the 19th and 20th Dynasties*, Berlin: De Gruyter, 249–275.
- Salvador, C. (2014), "From the Realm of the Dead to the House of the God: The New Kingdom Appeals to the Living in Context at Thebes", in: Accetta, K., Fellinger, R., Lourenco Goncalves, P., Musselwhite, S., Van Pelt, P. (eds), *Current research in Egyptology 2013: Proceedings of the Fourteenth Annual Symposium: University of Cambridge, United Kingdom March 19–22, 2013*, Oxford: Oxbow Books, 153–167.
- Samuels, M.S. (1979), "The Biography of Landscape: Cause and Culpability", in: Meinig, D.W. (ed.), *The Interpretation of Ordinary Landscapes*, New York: Oxford University Press, 51–88
- Satzinger, H. (1994), Das Kunsthistorische Museum in Wien: Die Ägyptisch-Orientalische Sammlung, Mainz: Von Zabern.
- Schiaparelli, E. (1887), *Museo Archeologico di Firenze: Antichità Egizie*, Rome: Tipografia della R. Accademia dei Lincei; Salviucci.
- Schiffer, M.B. (1976), Behavioral Archaeology, New York: Academic Press.
- Schneider, H.D. (1977), Shabtis: An Introduction to the History of Ancient Egyptian Funerary Statuettes with a Catalogue of the Collection of Shabtis in the National Museum of Antiquities at Leiden, CNMAL 2, Leiden: RMO.
- Schneider, H.D. (1985), *De Laudibus Aegyptologiae: C.J.C. Reuvens als verzamelaar van Aegyptiaca*, Leiden: RMO.
- Schneider, H.D. (1996), *The Memphite Tomb of Horemheb, Commander-in-Chief of Tut'ankhamūn*, 11: A Catalogue of the Finds, EES EM 61, London: EES.
- Schneider, H.D. (1997), Life and Death Under the Pharaohs: Egyptian Art from the National Museum of Antiquities in Leiden, The Netherlands, Perth: Western Australian Museum.
- Schneider, H.D. (2012), The Tomb of Iniuia in the New Kingdom Necropolis of Memphis at Saqqara, PALMA 8, Turnhout: Brepols.
- Schneider, H.D., Raven, M.J. (1981), *De Egyptische Oudheid: Een inleiding aan de hand van de Egyptische verzameling in het Rijksmuseum van Oudheden te Leiden*, The Hague: Staatsuitgeverij.
- Schneider, H.D., Martin, G.T., Van Dijk, J., Greene Aston, B., Perizonius, R., Strouhal, E. (1993), "The Tomb of Iniuia: Preliminary Report on the Saqqara Excavations, 1993", *JEA* 78: 1–9.
- Schulz, R. (1992), Die Entwicklung und Bedeutung des kuboiden Statuentypus: Eine Untersuchung zu den sogenannten "Würfelhockern", HÄB 33, Hildesheim: Gerstenberg.
- Scott III, G.D. (1986), *Ancient Egyptian Art at Yale*, New Haven: Yale University Art Gallery.

- Seco Álvarez, M. (2017), "Excavations in the 'Temple of Millions of Years' of Thutmosis 111", in: Rosati, G., Guidotti, C. (eds), Proceedings of the x1 International Congress of Egyptologists, Florence Egyptian Museum, Florence, 23–30 August 2015, Archaeopress Egyptology 19, Oxford: Archaeopress, 581–586.
- Seco Álvarez, M., Martínez Babón, J. (2015), "A Ramesside Building in the Temple of Millions of Years of Thutmose III in Luxor", SAK 44: 383–391.
- Seliger, F. (unpublished), Die Grabanlagen des Dhw.tjj-nht(.w) in Saqqara/Unas Friedhof, Zone D.
- Selim, H. (2002), "The False Door Stela of Re and His Family", MDAIK 58: 399-411.
- Sethe, K. (1905), "Die Schwägerin Amenophis' IV.", ZÄS 42: 134–135.
- Seyfried, K.-J. (1995), "Generationeneinbindung", in: Assmann, J., Dziobek, E., Guksch, H., Kampp, F. (eds.), *Thebanische Beamtennekropolen: neue Perspektiven* archaologischer Forschung, Internationales Symposion Heidelberg 9.–13.6.1993, SAGA 12, Heidelberg: Heidelberger Orientverlag, 219–231.
- Simpson, W.K. (1974), *The Terrace oft he Great God at Abydos: The Offfering Chapels of Dynasties 12 and 13*, New Haven: Peabody Museum of Natural History of Yale University.
- Slingenberg, M., Veldmeijer, A.J. (2021), "Disclosing Archives: The Munro Archive Project", GM 263: 202–204.
- Smith, H.S. (1974), A Visit to Ancient Memphis: Life at Memphis & Saqqara, c. 500–30 BC, Warminster: Aris & Phillips.
- Smith, H.S. (1981), "A l'ombre d'Auguste Mariette", Suppl. BIFAO 81: 331-339.
- Snape, S. (2011), "Khaemwese and the Present Past: History and the Individual in Ramesside Egypt", in: Collier, M., Snape, S. (eds), *Ramesside Studies in Honour of K.A. Kitchen*, Bolton: Rutherford, 465–473.
- Soliman, D. (2017), "The Contextualisation of a Tomb Construction Dossier from Saqqara", *Saqqara Newsletter* 15: 32–38.
- Soliman, D. (2019–2020), "Het verloren graf van legerofficier May in Sakkara", *Ta-Mery* 12: 2–13.
- Sowada, K.N. (1994), "A Late Eighteenth Dynasty Statue in the Nicholson Museum, Sydney", *JEA* 80: 137–143.
- Sowada, K.N., (2006), "Sir Charles Nicholson: An Early Scholar-traveller in Egypt", in: Sowada, K.N., Ockinga, B.G. (eds), *Egyptian Art in the Nicholson Museum, Sydney*, Sydney: Mediterranean Archaeology, 1–13
- Sowada, K., Callaghan, T., Bentley, P. (1999), *Minor Burials and Other Material, The Teti Cemetery at Saqqara* 4, ACER 12, Warminster: Aris & Phillips.
- Spalinger, A.J. (1998), "The Limitations of Formal Ancient Egyptian Religion", *JNES* 57: 241–260.
- Speleers, L. (1923), *Recueil des inscriptions Egyptiennes des musées Royaux du Cinquantenaire à Bruxelles*, Brussels: Gand.

Spencer, J. (1979), Brick Architecture in Ancient Egypt, Warminster: Aris & Phillips.

- Stadelmann, R. (1986), "Vierhundertjahrstele", in: Helck, W., Westendorf, W. (eds), *Lexikon der Ägyptologie*, VI, Wiesbaden: Harrasowitz, 1039–1043
- Staring, N. (2014), "The Tomb of Ptahmose, Mayor of Memphis: Analysis of an Early 19th Dynasty Funerary Monument at Saqqara", *BIFAO* 114: 455–518.
- Staring, N. (2014–2015), "The Personnel of the Theban Ramesseum in the Memphite Necropolis", *JEOL* 45: 51–92.
- Staring, N. (2015a), "The Title *ḥ3.ty-ʿ.w ḥ3 ỉnb.w n.w Ptḥ*, "Mayor of Beyond the Walls of Ptah", and Early 19th Dynasty Temple Building at Memphis", *ZÄ* S 142/2: 167–190.
- Staring, N. (2015b), Studies in the Saqqara New Kingdom Necropolis: From the Mid-19th Century Exploration to New Insights into the Life and Death of Memphite Officials, Their Tombs and the Use of Sacred Space, PhD thesis, Macquary University, Sydney.
- Staring, N. (2016a), "The Tomb of Ptahemwia, 'Great Overseer of Cattle' and 'Overseer of the Treasury of the Ramesseum', at Saqqara", *JEA* 102: 145–170.
- Staring, N. (2016b), "Revisiting Three Objects in Berlin Pertaining to the Mayor of Memphis, Ptahmose: The "Lost" Faience Stela ÄM 19718 and the Limestone Pyramid Panels ÄM 1631–1632", SAK 45: 341–374.
- Staring, N. (2017a), "Toward a Prosopography of New Kingdom Tomb Owners in the Memphite Necropolis", in: Bárta, M., Coppens, F., Krejčí, J. (eds), *Abusir and Saqqara in the Year 2015*, Prague: Charles University, 593–611.
- Staring, N. (2017b), "The Mid-Nineteenth Century Exploration of the Saqqara New Kingdom Necropolis", in: Verschoor, V., Stuart, A.J., Demarée, C. (eds), *Imaging and Imagining the Memphite Necropolis: Liber Amicorum René van Walsem*, EU 30, Leiden/Leuven: NINO/Peeters, 95–114.
- Staring, N. (2018), "Products of the Physical Engagement with Sacred Space: The New Kingdom Non-textual Tomb-graffiti at Saqqara", in: Haring, B.J.J., Van der Moezel, K.J., Soliman, D.M. (eds), *Decoding Signs of Identity: Egyptian Workmen's Marks in Archaeological, Historical, Comparative and Theoretical Perspective*, EU 32, Leiden/Leuven: NINO/Peeters, 79–110.
- Staring, N. (2019), "From Landscape Biography to the Social Dimension of Burial. A View from Memphis, c. 1539–1078 BCE", in: Staring, N., Twiston Davies, H., Weiss, L. (eds), *Perspectives on Lived Religion: Practices—Transmission—Landscape*, PALMA 21, Leiden: Sidestone Press, 207–223.
- Staring, N. (2019–2020), "Landschapsbiografie en het gebruik van ruimte in een dodenstad", *Ta-Mery* 12: 80–93.
- Staring, N. (2020), "The Late Eighteenth Dynasty Tomb of Ry at Saqqara (Reign of Tutankhamun). Horemheb's Chief of Bowmen and Overseer of Horses Contextualised", *RiME* 4: 16–61.
- Staring, N. (2021a), "The Memphite Necropolis through the Amarna Period: A Study

of Private Patronage, Transmission of Iconographic Motifs, and Scene Details", in: Coppens, F. (ed.), *Continuity, Discontinuity and Change: Perspectives from the New Kingdom to the Roman Era*, Prague: Charles University, 13–73.

- Staring, N. (2021b), "The Necropolis as Lived Space and a Work in Continuous Progress", in: Bárta, M., Coppens, F., Krejčí, J. (eds), *Abusir and Saqqara in the Year 2020*, Prague: Charles University, 265–276.
- Staring, N. (in press, a), "Adaptation and Re-use of Earlier Tombs", in: Hagen, F., Soliman, D., Olsen, R. (eds), *Tomb Construction in New Kingdom Egypt*, Cambridge: Cambridge University Press.
- Staring, N. (in press, b), "«La nécropole de Saqqarah n'est plus aujourd'hui qu'un amas de ruines entassées sur des ruines» The Role of Auguste Mariette in the Exploration of Select New Kingdom Tombs", in: Podvin, J.-L., Devauchelle, D. (eds), Mariette, deux siècles après: actes du colloque, Lille: in press.
- Staring, N. (in press, c), "Memphite New Kingdom Graffiti Corpus in Tomb Contexts", in: Ragazzoli, C., Hassan, K. (eds), *Clamour from the Past: Graffiti, Secondary Epigraphy* and Rock Inscriptions from Ancient Egypt, Cairo: IFAO, in press.
- Staring, N. (forthcoming), "On the Relationship Between a Tomb's Commissioning Patron and His Chief Sculptor".
- Staring, N., Perfetti, L. (2020), "Recording Graffiti in the Tomb of Horemheb", in: Del Vesco, P., Greco, C., Soliman, D., Staring, N., Weiss, L. (2020), "The Leiden-Turin Archaeological Expedition to Saqqara: Preliminary Results of the 2019 Fieldwork Season", *RiME* 4: 73–80.
- Staring, N., Twiston Davies, H., Weiss, L. (2019), "Introduction: Perspectives on Lived Religion: Practices—Transmission—Landscape", in: Staring, N., Twiston Davies, H., Weiss, L. (eds), *Perspectives on Lived Religion. Practices—Transmission—Landscape*, PALMA 21, Leiden: Sidestone Press, 7–13.
- Sternberg, H. (1984), "Sachmet", in: Helck, W., Westendorf, W. (eds), *Lexikon der Ägyp-tologie*, 5, Wiesbaden: Harrassowitz, 323–333.
- Stevens, A. (2016), "Tell el-Amarna", in: Wendrich, W. (ed.), UCLA Encyclopedia of Egyptology, Los Angeles. https://escholarship.org/uc/item/1k66566f
- Stevens, A. (2018), "Death and the City: The Cemeteries of Amarna in Their Urban Context", *CAJ* 28/1: 103–126.
- Stewart, H.M. (1976), *Egyptian Stelae, Reliefs and Paintings from the Petrie Collection. Part 1: The New Kingdom*, Warminster: Aris & Phillips.
- Strouhal, E. (2008), *The Memphite Tomb of Horemheb, Commander-in-Chief of Tut'ankhamūn*, IV: *Human Skeletal Remains*, EES EM 87, London: EES.
- Strouhal, E., Callender, G. (1992), "A Profile of Queen Mutnodjmet", BACE 3: 67-75.

Strouhal, E., Horáčková, L. (2001), "Anthropological Notes", in: Martin, G.T., *The Tombs of Three Memphite Officials: Ramose, Khay and Pabes*, EES EM 66, London: EES, 62–66

Strudwick, N. (2020), "The Payment List for the Lector Priest on the Relief of Merymery

in Leiden", in: Weber, A., Grünhagen, M., Rees, L., Moje, J. (eds), *Akhet Neheh: Studies in Honour of Willem Hovestreydt on Occasion of His 75th Birthday*, London: Golden House, 27–36.

- Sullivan, E., (2020), Constructing the Sacred: Visibility and Ritual Landscape at the Egyptian Necropolis of Saqqara, Stanford: Stanford University Press. DOI: 10.21627/2020cts.
- Sykora, T. (2016), "'The Tomb of the Harps': Saqqara's Music-archaeological Treasury", *Saqqara Newsletter* 14: 53–59.
- Takahashi, K. (2017), "Blue Painted Pottery from a Mid-18th Dynasty Royal Mud-brick Structure in Northwest Saqqara", in: Rosati, G., Guidotti, C. (eds), *Proceedings of the XI International Congress of Egyptologists, Florence Egyptian Museum, Florence, 23– 30 August 2015*, Archaeopress Egyptology 19, Oxford: Archaeopress, 613–618.
- Tallet, P. (1996), "Une jarre de l'an 31 et une jarre de l'an 10 dans la cave de Toutânkhamon", *BIFAO* 96: 369–383.
- Tawfeek, F. (2018), "Decision to Display Salah's Shoes in British Museum Sparks off Dispute", *Egypt Independent*, 19.05.2018, https://egyptindependent.com/decision-to -display-salahs-shoes-in-british-museum-sparks-off-dispute/.
- Tawfik, S. (1991), "Recently Excavated Ramesside Tombs at Saqqara, 1: Architecture", MDAIK 47: 403–409.
- Tawfik, T.S. (2003), "The Extent of the New Kingdom Cemetery in the Memphite Necropolis", in: Hawass, Z.A., Pinch Brock, L. (eds), *Egyptology at the Dawn of the Twenty-first Century: Proceedings of the Eighth International Congress of Egyptologists, Cairo, 2000*, Vol. 1: Archaeology, Cairo: The American University in Cairo Press, 508–513.
- Tawfik, T. (2015), "A Special Type of Stelae from Saqqara as Substitute for a Tomb Superstructure?", ASAE 86: 397–406.
- Terdiman, R. (1993), *Present Past: Modernity and the Memory Crisis*, Ithaca: Cornell University Press.
- Te Velde, H. (1982), "Ptah", in: Helck, W., Westendorf, W. (eds), *Lexikon der Ägyptologie*, IV, Wiesbaden: Harrassowitz, 1177–1180.
- Thijs, A. (2018), "The Ramesside Section of the Serapeum", SAK 47: 293-318.
- Thompson, D.J. (1988), *Memphis Under the Ptolemies*, Princeton: Princeton University Press.
- Thompson, D.J. (2012), *Memphis Under the Ptolemies*, Princeton: Princeton University Press.
- Thrupp, F.H. (2003), "Maximilian Ferdinand Weidenbach—Member of the Royal Prussian Expedition to Egypt 1842–1845", *BACE* 14: 111–115.
- Tilley, C. (2994), *The Phenomenology of Landscape: Places, Paths, and Monuments,* Oxford: Berg.
- Tiradritti, F. (1994), L'egittologo Luigi Vassalli-bey 1812–1887: Guida alla Mostra. Museo Egizio del Cairo, 9 maggio–9 luglio 1994, Milan: ET.

- Toonen, W.H.J., Graham, A., Masson-Berghoff, A., Peeters, J., Winkels, T.G., Pennington, B.T., Hunter, M.A., Strutt, K.D., Barker, D.S., Emery, V.L., Sollars, L., Sourouzian, H. (2019), "Amenhotep 111's Mansion of Millions of Years in Thebes (Luxor, Egypt): Submergence of High Ground by River Floods and Nile Sediments", *JAS: Reports* 25: 195–205.
- Toonen, W., Odler, M., Arias, K., Krejčí, J., Brůna, V., Bárta, M. and Willems, H. (2020), "Short Contribution on the Past Desert Edge Landscape at (Lake) Abusir, Egypt", *PES* 25: 103–110.
- Tringham, R. (1995), "Archaeological Houses, Households, Housework, and the Home", in: Benjamin, D.N., Stea, D. (eds), *The Home: Words, Interpretations, Meanings, and Environments*, Aldershot: Ashgate, 79–107.
- Troy, L. (1986), *Patterns of Queenship in Ancient Egyptian Myth and History*, Uppsala: [s.n.]
- Twiston Davies, H. (forthcoming), *The Transmission of the Book of the Dead in New Kingdom Tombs at Saqqara*.
- Ullmann, M. (2002), König für die Ewigkeit: Die Häuser der Millionen von Jahren. Eine Untersuchung zu Königskult und Tempeltypologie in Ägypten, ÄAT 61, Wiesbaden: Harrassowitz.
- Ullmann, U. (2007), "Thebes: Origins of a Ritual Landscape", in: Dorman, P.F., Bryan, B.M. (eds), *Sacred Space and Sacred Function in Ancient Thebes*, SAOC 61, Chicago: Oriental Institute of the University of Chicago, 3–25.
- Università di Pisa (2003), *The North Saqqara Archaeological Site: Handbook for the Envi*ronmental Risk Analysis, Pisa: Plus: Università di Pisa.
- Van der Perre, A. (2014), "The Year 16 Graffito of Akhenaten in Dayr Abu Hinnis: A Contribution to the Study of the Later Years of Nefertiti", *JEH* 7: 67–108.
- Vandersleyen, C. (2010), "La tombe de Nebnefer à Saqqara", GM 226: 7-8.
- Van der Vliet, J. (2017), "Two Coptic Contributions to the Toponymy of the Memphite Region", in: Verschoor, V., Stuart, A.J. and Demarée, C. (eds.), *Imaging and Imagining* the Memphite Necropolis: Liber Amicorum René van Walsem, EU 30, Leiden/Leuven: NINO/Peeters, 2017, 167–174.
- Van Dijk, J. (1983), "A Ramesside Naophorous Statue from the Teti Pyramid Cemetery", OMRO 64: 49–60.
- Van Dijk, J. (1986), "The Symbolism of the Memphite Djed-pillar", OMRO 66: 7-20.
- Van Dijk, J. (1988), "The Development of the Memphite Necropolis in the Post-Amarna Period", in: Zivie, A.-P. (ed.), Memphis et ses necropoles au Nouvel Empire: Nouvelles données, nouvelles questions. Actes du Colloque International CNRS, Paris, 9 au 11 octobre 1986, Paris: CNRS, 37–46.
- Van Dijk, J. (1989a), "A Preliminary List of New Kingdom Names and Titles from the E.E.S.-Leiden Excavations at Saqqara (1982–1989)", NKNM 2: 8–12.
- Van Dijk, J. (1989b), "Two Blocks from the Tomb of Ptahmose, Mayor of Memphis and High Steward in the Domain of Ptah", *GM* 113: 47–54.

- Van Dijk, J. (1990), "The Overseer of the Treasury Maya: A Biographical Sketch", *омко* 70: 23–28.
- Van Dijk, J. (1993), *The New Kingdom Necropolis of Memphis: Historical and Iconographical Studies*, PhD thesis, Rijksuniversiteit Groningen, Groningen.
- Van Dijk, J. (1995), "Maya's Chief Sculptor Userhat-Hatiay: With a Note on the Length of the Reign of Horemheb", *GM* 148: 29–34.
- Van Dijk, J. (1996), "Hymnen aan Re en Osiris in Memphitische graven van het Nieuwe Rijk", *Phoenix* 42/1: 3–22.
- Van Dijk, J. (1997), "The Family and Career of Tia", in: Martin, G.T., *The Tomb of Tia and Tia: A Royal Monument of the Ramesside Period in the Memphite Necropolis*, EES EM 58, London: EES, 49–62.
- Van Dijk, J. (2008), "New Evidence on the Length of the Reign of Horemheb", *JARCE* 44: 193–200.
- Van Dijk, J. (2011), "The Date of the Gebel Barkal Stela of Seti I", in: Aston, D., Bader, B., Gallorini, C., Nicholson, P., Buckingham, S. (eds.), Under the Potter's Tree: Studies on Ancient Egypt Presented to Janine Bourriau on the Occasion of her 70th Birthday, OLA 204, Leuven: Peeters, 325–332.
- Van Dijk, J. (2016), "A Statue of Yupa and His Wife Nashaia in the New Kingdom Necropolis at Saqqara", in: Van Dijk, J. (ed.), Another Mouthful of Dust: Egyptological Studies in Honour of Geoffrey Thorndike Martin, OLA 246, Leuven: Peeters, 91– 106.
- Van Dijk, J. (2017a), "The Cloaked Man Determinative", in: Di Biase-Dyson, C., Donovan, L. (eds), The Cultural Manifestations of Religious Experience: Studies in Honour of Boyo G. Ockinga, ÄAT 85, Münster: Ugarit-Verlag, 327–337.
- Van Dijk, J., (2017b), "The Memphite Harîm Official Tjairy", in: Verschoor, V., Stuart, A.J., Demarée, C., (eds), *Imaging and Imagining the Memphite Necropolis: Liber Amicorum René van Walsem*, EU 30, Leiden/Leuven: NINO/Peeters, 3–8.
- Van Dijk, J. (2018), "Twee viziers in één graf? Speculaasjes in Sakkara", in: Kaper, O., Weiss, L., Ter Keurs, P., Baan, V. (eds), Liber Amicorum Martino Raven decies mille dierum ob strenuam felicemque antiquitatum aegyptiarum oblatus contentionem, Leiden: RMO, 31–33.
- Van Dijk, J. (2019), "Not Horemheb, but Meryneith: The Fields of Iaru Relief in the Liebieghaus", *GM* 257: 41–48.
- Van Dijk, J. (2021), "Four Notes on Tia and Iurudef", in: Van den Bercken, B. (ed.), Egyptian Delta Archaeology: Short Studies in Honour of Willen van Haarlem, Leiden: Sidestone Press, 61–70.
- Van Dyke, R.M., Alcock, S.E. (2003), "An Introduction", in: Van Dyke, R.M., Alcock, S.E. (eds), Archaeologies of Memory, Malden: Blackwell, 1–13.
- Van Haarlem, W.M., Lunsingh Scheurleer, R.A. (1986), Gids voor de afdeling Egypte, Allard Pierson Museum Amsterdam, Amsterdam: Vereniging van Vrienden van het Allard Pierson Museum.

- Van Pelt, P., Staring, N. (2019), "Interpreting Graffiti in the Saqqara New Kingdom Necropolis as Expressions of Popular Customs and Beliefs", *RiME* 3: 120–168. DOI: https://doi.org/10.29353/rime.2019.2577.
- Van Reybrouck, D. (2010), Congo: Een geschiedenis, Amsterdam: De Bezige Bij.
- Van Siclen, C., III (1990), "The Memphite Tomb of Horemheb and Its Cult Chapel", *VA* 6: 195–203.
- Van Walsem, R. (2001), "Preliminary Report on the Dutch Excavations at Saqqara, Season 2000", *JEOL* 35–36: 5–25.
- Van Walsem, R., Martin, G.T., Aston, B.G., Strouhal, E., Horáčková, L. (1999), "Preliminary Report on the Saqqara Excavations, Season 1999", OMRO 79: 19–35.
- Van Wijngaarden, W.D. (1939), "Verzameling Dr H.C. Jelgersma: Een reliëf uit het graf van Saï-em-petref", *JEOL* 6: 264.
- Vercoutter, J. (1945), "À propos des autels brûle-parfums puniques (Autel D 36 du Louvre)", *CdE* 20/39–40: 54–63.
- Vercoutter, J. (1984), "Serapeum", in: helck, W., Otto, E. (eds), *Lexikon der Ägyptologie*, v, Wiesbaden: Harrassowitz, 868–870.
- Verner, M. (2012), "Inb(w) hd "White Wall(s)": A Town or White Limestone Cliffs?", zäs 139/1: 103–104.
- Vernus, P. (1986), "Tell Edfu", in: Helck, W., Otto, E. (eds), *Lexikon der Ägyptologie*, VI, Wiesbaden: Harrassowitz, 324–331.
- Von Bergmann, E., Dedekind. A. (1894), "Die Sammlung der Aegyptischen Alterthümer", in: Uebersicht der kunsthistorischen Sammlungen des Allerhöchsten Kaiserhauses, Vienna: Im Selbstverlage der kunsthistorischen Sammlungen des Allerhöchsten Kaiserhauses.
- Von Bissing, F.W. (1905–1911), *Die Mastaba des Gem-ni-kai*, Berlin: Alexander Duncker.
- Von Minutoli, H., Freiherr (1824), *Reise zum Tempel des Jupiter Ammon in der Libyschen Wüste und nach Ober-Aegypten in den Jahren 1820 und 1821*, Berlin: Rücker.
- Warmenbol, E. (2019), *To Detail the General: An Unusual Votive Shabti for General Kasa*, Brussels: Harmakhis.
- Waziri, M., Youssef, M.M. (2018), "A New Kingdom Stela from the Bubasteion Necropolis Area at Saqqara", *Memnonia* 29: 183–188.
- Waziri, M., Youssef, M.M. (2019), "A Report on the Excavation of the Supreme Council of Antiquities in the Sacred Animal Necropolis at the Bubasteion in Saqqara", *PES* 23: 83–91.
- Weiss, L. (2015), "New Evidence of Amenhotep II at Saqqara", *Saqqara Newsletter* 13: 46–49.
- Weiss, L. (2017), "I am Re and Osiris", in: Verschoor, V., Stuart, A.J., Demarée, C. (eds), *Imaging and Imagining the Memphite Necropolis: Liber Amicorum René van Walsem*, EU 30, Leiden/Leuven: NINO/Peeters, 215–230.

- Weiss, L. (2019a), "Immortality as the Response of Others?", in: Staring, N., Twiston Davies, H., Weiss, L. (eds), *Perspectives on Lived Religion: Practices—Transmission— Landscape*, PALMA 21, Leiden: Sidestone Press, 59–71.
- Weiss, L. (2019b), "The Walking Dead at Saqqara: The Making of a Cultural Geography", Mythos 13: (online), http://journals.openedition.org/mythos/1440.
- Weiss, L. (2020–2021), "De kapel van Paätenemheb uit Sakkara in Leiden", *Ta-Mery* 13: 97–120.
- Weiss, L. (2021), "The City of the Dead or: The Making of a Cultural Geography", in: Lätzer, A., Urciuoli, E.R. (eds), *Urban Religion in Late Antiquity*, Berlin: De Gruyter, 123–148.
- Weiss, L. (2022), *The Walking Dead at Saqqara: Strategies of Social and Religious Interaction in Practice*, RVV 78, Berlin: De Gruyter.
- Wenig, S. (1967), "Eine neue Statue des Oberdomänenverwalters Jupa aus der 19. Dynastie", *FuB* 8: 95–98.
- Wenig, S. (1974), "Das Grab des Soldatenschreibers *Ḥwj*", in: Luft, U. (ed.), *Festschrift zum 150järigen Bestehen des Berliner Ägyptischen Museums*, мÄSB 8, Berlin: Akademie-Verlag, 239–245.
- Wente, E.F. (1963), "Two Ramesside Stelas Pertaining to the Cult of Amenophis I", *JNES* 22: 30–36.
- Werbrouck, M. (1938), *Les pleureuses dans l'Égypte ancienne*, Brussels: Éditions de la Fondation Égyptologique Reine Élisabeth.
- Wiedemann, A. (1985), "Varia", *RT* 17: 1–17.
- Wildung, D. (1967), Die Rolle ägyptischer Könige im Bewusstsein ihrer Nachwelt, 1: Posthume Quellen über die Könige der ersten vier Dynastien, Berlin: Hessling.
- Willeitner, J. (1993), "Ein neu entdecktes Grab bei Abusir in Ägypten", *Antike Welt* 24/3: 258.
- Willems, H. (1998), "The One and the Many in Stela Leiden v1", CdE 73: 31-43.
- Willems, H. (2020), "Dayr al-Barshā and Dayr al-Baḥrī: Two Ritual Landscapes in the Time of Mentuhotep 11", in: Geisen, C. (ed.), *Ritual Landscape and Performance: Proceedings of the International Conference on Ritual Landscape and Performance, Yale University, September 23–24, 2016*, New Haven: Yale Egyptology, 25–45.
- Williams, S.A. (2018), Visualising a Complex Ritual Landscape: Gaining a New Perspective on the Late Period/Early Ptolemaic Sacred Landscape of North Saqqara through the Application of Digital Technologies, PhD Thesis, Cardiff University, Cardiff.
- Winlock, H.E. (1941), *Materials Used at the Embalming of King Tūt-ʿankh-Amūn*, ммар 10, New York: мма.
- Wreszinski, W. (1914–1942), *Atlas zur Altaegyptischen Kulturgeschichte*, Leipzig: Hinrichs'sche Buchhandlung.
- Yoshimura, S., Baba, M. (2015), "Recent Discoveries of Intact Tombs at Dahshur North: Burial Customs of the Middle and New Kingdoms", in: Kousoulis, P, Lazaridis, N.

(eds), *Proceedings of the Tenth International Congress of Egyptologists: University of the Aegean, Rhodes, 22–29 May 2008, OLA 241, Leuven: Peeters, 545–556.*

- Yoshimura, S., Hasegawa, S. (1999), "A Ramesside Sarcophagus at Dahshur", *EA* 15: 5–10.
- Yoshimura, S., Hasegawa, S. (2000), "New Kingdom Necropolis at Dahshur—The tomb of Ipay and Its Vicinity", in: Bárta, M., Krejčí, J. (eds), *Abusir and Saqqara in the Year* 2000, Prague: Academy of Sciences of the Czech Republic, Oriental Institute, 145– 160.
- Yoshimura, S., Kawai, N. (2002), "Finds of the Old and Middle Kingdom at North Saqqara", *EA* 23: 38–40.
- Yoshimura, S., Kawai, N. (2003), "An Enigmatic Rock-cut Chamber", KMT 13/2: 23-29.
- Yoshimura, S., Kawai, N. (2010), "Report on the Waseda University Excavations at North Saqqara", *ASAE* 84: 467–483.
- Yoshimura, S., Kondo, J., Hasegawa, S., Nakagawa, T., Nishimoto, S., Kashiwagi, H., Sakata, T., Etaya, M. (1998), "Preliminary Report of Excavations at Dahshur North, Egypt", *Mediterraneus* 21: 3–30.
- Yoshimura, S., Kondo, J., Hasegawa, S., Nakagawa, S., Nishimoto, S. (2001), "Preliminary Report of Excavations at Dahshur North, Egypt: 7th Field Season, 2001", *JES* 9: 5–20.
- Yoshimura, S., Takamiya, I.H. (2000), "Waseda University Excavations at North Saqqara from 1991 to 1999", in: Bárta, M., Krejčí, J. (eds), *Abusir and Saqqara in the Year 2000*, Prague: Academy of Sciences of the Czech Republic, Oriental Institute, 161–172.
- Youssef, M. (1996), "A preliminary Report on a New Archaic Mastaba at Saqqara", *GM* 152: 105–112.
- Youssef, M.M. (2011), "Die Ausgrabungen südlich des Grabes des Nachtmin in Sakkara-Nord", *Sokar* 23: 84–89.
- Youssef, M.M. (2017) *The New Kingdom Tomb-chapels at the Teti Cemetery in Saqqara: According to the Recent Discoveries—Comparison Studying*, PhD thesis, Cairo University, Cairo.
- Youssef, M.M. (2020), "An Amarna Stela of Hornefer/Hornakht from Saqqara", in: Kamrin, J., Bárta, M., Ikram, S., Lehner, M., Megahed, M., (eds), *Guardian of Ancient Egypt. Studies in Honor of Zahi Hawass*, Vol. 111, Prague: Charles University, Faculty of Arts, 1701–1710.
- Youssef, M.M. (2021), "Three Pre-Amarna Stelae from the Teti Cemetery at Saqqara", in: Legros, R. (ed.), Dans les pas d'Imhotep: Mélanges offerts à Audran Labrousse, Leuven: Peeters, 229–232.
- Yoyotte, J. (1954), "Trois généraux de la XIXe dynastie (A propos de l'Égyptien *Suta*, KUB III, 57)", *Orientalia* 23: 223–231.
- Zéki, A. (1924–1925), "Sur la véritable étymologie du mot Saqqarah", BIE 7: 41–47.
- Zivie, A.-P. (1979), "La tombe d'un officier de la XVIIIe dynastie à Saqqara", *RdE* 31: 135–151.

- Zivie, A.-P. (1984a), "La localisation de la tombe du grand-prêtre de Ptah Ptahemhat-Ty", *RdE* 35: 200–203.
- Zivie, A.-P. (1984b), "Un chancelier nommé Nehesy", in: *Mélanges Adolphe Gutbub*, Orientalia monspeliensia 2, Montpellier: Université de Montpellier, 245–252.
- Zivie, A.-P. (1997), "Seth, échanson royal, et sa tombe de Saqqara", in: Van Dijk, J. (ed.), *Essays on Ancient Egypt in Honour of Herman te Velde*, Groningen: Styx Publications, 373–382.
- Zivie, A.-P. (1998), "Pascal Coste égyptologue", in: Jacobi, D. (ed.), *Pascal Coste, toutes les Égypte*, Marseille: Parentheses Eds, 184–185.
- Zivie, A.P. (2000), "La resurrection des hypogées du Nouvel Empire à Saqqara", in: Bartá, M., Krejčí, J. (eds), *Abusir and Saqqara in the Year* 2000, Prague: Charles University, 173–192.
- Zivie, A. (2003), Les tombeaux retrouvés de Saqqara, Monaco: Rocher.
- Zivie, A.-P. (2005), "Le point sur les travaux de la Mission archéologique française du Bubasteion à Saqqara", *BSFE* 162: 28–45.
- Zivie, A.-P. (2007), The Lost Tombs of Saqqara, [n.p.]: Ankhtawy.
- Zivie, A.-P. (2009), *La tombe de Maïa, Mère Nourricière du Roi Toutânkhamon et Grande du Harem (Bub. 1.20*), Les tombes du Bubasteion à Saqqara 1, Toulouse: Caracara.
- Zivie, A.-P. (2010), "Une «tombe des vignes» memphite", in: Warmenbol, E., Angenot, V. (eds), *Thèbes aux 101 portes: Mélanges à la mémoire de Roland Tefnin*, MonAeg 12, Turnhout: Brepols, 159–163.
- Zivie, A. (2012), "Amenhotep III et l'Ouest de Memphis", in: Evans, L. (ed.), Ancient Memphis Enduring is the Perfection': Proceedings of the International Conference held at Macquarie University, Sydney on August 14–15, 2008, OLA 214, Leuven: Peeters, 425– 443.
- Zivie, A. (2013), La tombe de Thoutmes, directeur des peintres dans la Place de Maât (Bub. 1.19), Les tombes du Bubasteion à Saqqara 2, Toulouse: Caracara.
- Zivie, A. (2014a), "Identifying the Riga Meryrâ", in: Ubur'ge, U. (ed.), Senā Ēģipte: Latvijas Nacionālā mākslas muzeja kolekcija = Ancient Egypt: The Collection of the Latvian National Museum of Art, Riga: Latvian National Museum of Art, 56–85.
- Zivie, A. (2014b), "Le vizir et père du dieu 'Aper-El ('Abdiel)", Vittozzi, G.C. (ed.), Egyptian Curses 1: Proceedings of the Egyptological Day Held at the National Research Council of Italy (CNR), Rome, 3rd December 2012 in the International Conference "Reading Catastrophes: Methodological Approaches and Historical Interpretation. Earthquakes, Floods, Famines, Epidemics between Egypt and Palestine, 3rd–1st Millennium BC. Rome, 3rd–4th December 2012, CNR—Sapienza University of Rome", Ahmes 1, Rome: CNR ISMA, 83–100.
- Zivie, A. (2015), "À propos de la «tombe à la vache» de Saqqâra", in: Legros, R. (ed.), Cinquante ans d'eternite: jubile de la Mission archeologie francaise de Saqqara. Mission archeologique de Saqqarah v, BdE 162, Cairo: 1FAO, 339–344.

- Zivie, C.M. (1975), "À propos de quelques reliefs du Nouvel Empire au musée du Caire: I. La tombe de Ptahmay à Giza", *BIFAO* 75: 285–310.
- Zivie-Coche, C. (1976), "À propos de quelques reliefs du Nouvel Empire au musée du Caire: 11. La tombe de Khaemouas, chef des charpentiers du roi, à Giza", *BIFAO* 76: 17–36.
- Zorn, O., Bisping-Isermann, D. (2011), *Die Opferkammern im neuen Museum Berlin*, Berlin: Michael Haase.

Index

1 Places (Egyptian)

Abu Roash 286n116 Abusir 54, 55, 56, 58, 67, 93, 99, 285, 290, 407, 444 cliffs opposite Abusir village 78, 79, 303, 464 Lake of Abusir 57, 58 Lake of Pharaoh 57 Wadi of Abusir 56, 57, 58, 61, 64, 250, 275, 285, 2881129 Abydos 6, 40, 61n20, 224, 255, 256, 261, 262n48, 264n50, 283, 301, 313, 403, 416, 461, 462, 463 Nebet-Djefau 262n48 Peqer (Umm el-Qaab) 40, 255-256, 301 temple of Millions of Years 277 tomb of Djer/Osiris 45 Wah-sut 6n20 Akhetaten 111, 37, 54, 55, 121, 122, 124, 125, 138, 209, 218, 224, 247, 293, 296, 298, 421 Deir Abu Hinnis stone quarry 111 North group of tombs 54, 125, 298n14 South group of tombs 54, 125 South Tombs Cemetery 209n26 Alexandria 258 Aswan Elephantine, temple of Satet 33n38 granite quarry 108 High Dam 65 Asyut (El-Khawaled) 165n211 Awlad Azzaz 127n122 Cairo 1, 49, 64n30, 75, 80, 223, 232n94, 269n60 Al Azhar area 46, 47, 48 Al Ghouriyya area 47, 48, 49 Fustat 55n7 Dahshur 54 North 81, 226n83, 286n116, 424 pyramid of Senwosret III 81 South 106n83 Dakhleh Oasis 11n34

Edfu 19

Giza 8, 63n24, 223, 252, 286n116 Kafr el-Gebel (Nazlet el-Batran) 184, 252n8 pyramid of Khufu 295n6 sphinx 99 temple of Amenhotep 11 93, 94, 245 Valley Temple of Menkaure 42

Heliopolis 63n27, 218, 258, 367, 442 Gebel Ahmar quartzite quarry 98n57, 218 Helwan 63n27

Itjtawy 63n24

Memphis 2, 3n7, 4, 9, 18n2, 52, 54, 55, 60, 63, 64, 65, 66, 72, 79, 81n94, 89n32, 93, 98, 99, 104n80, 107n87, 108, 117, 125, 1271122, 130, 138, 146, 158, 174, 184, 203, 203n4, 213n44, 244, 247, 250, 252, 255, 256, 257, 258, 263, 264, 266, 267, 270, 274, 277, 279, 280, 282, 283, 287, 291, 292, 293, 294, 295, 297, 298n15, 299, 300, 301, 302, 303 Bedrashein 102 Djed-sut-Teti 288 Hut-ka-Ptah (*Hw.t-k3-Pth*) 262, 263, 265 Kom el-Fakhry 18n2, 64, 65 Kom el-Rabi'a 18n2, 98 Kom el-Qala'a 18n2 Maadi 63n27 Memphis Island 64, 65 Mennefer (*Mn-nfr*) 2, 64, 65, 260n41, 262, 263 palace 55n7, 140, 141, 155, 213, 215, 290 ruin field 64, 252, 277 *Tariq Al-'Ijl* ('road of the bull') 252, 253112, 273167 *Mijar Al-'Ijl* ('tug-way of the bull') 252 temple of Aten 122, 221

temple(s) of Millions of Years 71, 109, 265, 277, 279, 281, 283 of Ahmose 280 of Amenhotep II 97 of Amenhotep 111 119, 218, 278, 279 of Horemheb 153, 281 of Ramesses II 281 of Thutmosis III 97, 109, 120, 280 temple of Ptah 9, 64, 98, 107n87, 158, 181, 203, 250, 257, 264, 266, 277, 279n87, 281, 283, 332, 433 temple of Ptah-Sokar 250n3, 257 Tura 63n27 Tura-Massara limestone quarries 60, 89, 97, 99, 280 White Walls (Inb.w-hd) 2n7, 55 Nile 1, 33n38, 54, 55, 58, 60, 63, 64, 65, 67, 89, 104n80, 106, 108, 158, 265, 277, 280, 290, 297 Bahr el-Libeini canal 55, 60117, 64 Delta 63 eastern branch 54, 64, 65, 67 floodplain 55, 56, 59115, 60, 63, 64, 65, 277, 285 inundation 56, 59, 61, 65, 67, 95, 102n76 levee 57, 59, 63 Mariyutiya canal 60n17, 64 Shubrament canal 64 Valley 56, 63, 93, 279 western channel/branch 55, 64, 65, 265, 266, 280 Sahara 65n34 Sakkāra (village) 1, 18n2, 102, 159, 269 Saqqara (necropolis) Abwab el-Qotat 69 Ankhtawy 93 Anubieion 224, 240, 287, 300 Bubasteion 55, 56, 69, 71, 76, 79, 93, 201, 241, 285, 286, 287n127, 303, 307, 418 Cliff of Ankhtawy 69, 78, 79, 201, 241, 242, 243, 246, 247, 248, 287, 288, 292, 298, 303, 307, 418 Causeway of Userkaf 287 Deir Abu Harmis 3n7 see also Monastery of Apa Jeremias Gisr el-Mudir 61 Great Wadi of Hutkaptah 263, 265, 269 Maadi Formation 61119

Mastabat Faraun (Shepseskaf) 57n9, 80 Monastery of Apa Jeremias 3n7, 55n6, 80183, 85, 86, 99, 100, 102, 120, 175, 176, 185, 253112, 266, 273167, 276, 294, 321, 352, 354, 358, 360, 361, 366, 368, 369, 370, 371, 372, 373, 374, 376 Peak of Ankhtawy 69n40, 244, 287 pyramid of Pepi 1 61, 65, 107, 267, 283 pyramid of Unas 85, 88, 91, 234, 274, 275 pyramid of Qakare Ibi 80 pyramid of Teti 21, 204, 299, 404, 411, 412, 413 Ras el-Gisr 83, 85, 102, 103n76, 283, 285 Rocky outcrop Northern Saqqara 79, 93, 99 Rosetau 184, 252, 253, 261, 269, 456 *Rue de tombeaux* 74, 203, 204, 292 Serapeum 79, 93, 95, 201, 203, 207, 234, 250, 251115, 252, 254, 265, 273, 274, 275, 276, 285, 287, 288, 299, 300, 301, 321, 371, 372, 373, 400, 402, 404, 408, 413, 414, 417, 427, 433, 436 Serapeum Way 77, 276, 287, 300, 400, 402, 404, 408 South Saggara plateau 54, 57n9, 61, 71, 80, 286 Step Pyramid (Djoser) 8n28, 23, 27, 59, 276, 286, 411, 421, 427 Unas causeway 55n6, 91 Tabbet el-Guesh 61, 90, 106, 107 Tell Saggara 18n2, 57 temple of Bastet 244 valley temple of Unas 56, 58, 69n39, 83, 86, 283, 351, 357, 362, 368 valley temple of Userkaf 241 Wadi Gamal 61, 106, 267, 268, 283 Wadi Merire 56, 61, 269, 283 Wadi Sekhemkhet 61 Wadi Taflah 61, 65, 286 Western Ankhtawy 70 Sedment 160, 177, 179n244, 184 Southern City see Thebes Tell el-Amarna see Akhetaten Thebes 9, 73, 109, 115n100, 125, 213n44, 215, 255, 256, 258, 264n50, 279n84, 283, 299116, 313, 363, 428, 443, 449 Armant 160

Asasif 125n119

Deir el-Bahri 242

| Deir el-Medina 256n30 |
|------------------------------------|
| Dra Abu el-Naga 281n98 |
| El-Khokha 433 |
| Malkata 213, 215n45, 216n54 |
| Medinet Habu 108n90 |
| Sheikh Abd el-Gurna 108, 281198 |
| temple of Amun (Karnak) 98, 158, |
| 213n39, 249, 42 0 |
| temple of Millions of Years 277 |
| of Amenhotep 111 218, 256n26, 279, |
| 280, 281n98 |

of Ramesses II (Ramesseum) 157, 158n191, 164, 177, 281 of Thutmosis III 108, 109 Valley of the Kings 133, 142, 144, 224

Western Desert 56, 65

Zawiyet el-Aryan 286n116

2 Names (ancient Egyptian)

Aaenmu (298/TPC) 402 Aha-aa (299/TPC) 402 Ahmose (134/USC) 351 Ahmose (210/TPC) 74, 75, 82n95, 226, 232, 380 Ahmose (290/TPC) 400 Ahmose [369] 423 Ahmose (king) 280 Akhenaten 111, 125, 199, 243, 280n88, 294, 296, 299, 300 see also Amenhotep IV Akhpet (133/USC) 198, 238, 239, 240, 351 Amenem-? (135/USC) 351 Amenem-? (136/USC) 352 Amenemhat (294/TPC) 401 Amenemheb [375] 424 Amenemheb [376] 425 Amenemheb Pakharu (116/USC) 161, 179, 347 Amenemheb/Paraemheb (137/USC) 352 Amenemone (005/USC) 72, 97, 98, 102, 124, 131, 280, 309 Amenemone (006/USC) 171, 176, 311 Amenemone (213/TPC) 21, 22, 23, 38, 74, 75, 77, 96, 210n31, 211, 221, 223, 224, 234, 266, 381 Amenemone/Iny 266n57 Amenemope (138/USC) 352Amenemope (139/USC) 353 Amenemope (293/TPC) 401 Amenemope (prince) 245 Amenhor [380] 426 Amenhotep (140/USC) 353

Amenhotep (347/TPC) 415 Amenhotep II 73n57, 91, 93, 94, 95, 96n54, 97, 98, 99, 102, 110, 245, 293 Amenhotep III 82, 82n97, 100, 103, 113, 119, 213n39, 216n54, 217, 244, 245, 250, 257, 278, 279, 280, 293, 294, 299 Amenhotep IV 123, 138, 243, 245, 296, 300 see also Akhenaten Amenhotep Huy (141/USC) 82, 82n97, 100, 102, 103, 106, 115, 119, 120, 1231117, 127, 218, 2451136, 273170, 277, 281, 282, 294, 353 Amenhotep Huy [382] 98, 426 Amenhotep Huy [383] 103, 427 Amenhotep Huy [384] 427 Amenhotep Pendua [381] 426 Amenia-Mutnodjmet 134, 142n155, 145, 149 Amenma (214/TPC) 115, 116, 213, 215, 216, 382 Amenmose 81 Amenmose (007/USC) 171, 182, 311 Amenmose [377] 425Amenmose [378] 425Amenmose [379] 425 Amenwahsu (292/TPC) 301n24, 401 Amenemwia 227 Amenemwia [374] 424 Amennakht (008/USC) 182, 195, 311 Anhuriautef [501] 463 Ankhesenamun 82n97 Ankhmahor 395 Aper-El/Aperia (352/Bub) 76, 243, 244, 247, 418 Ay 1411152, 2901133

Bak 218 Bakdjehuty (148/USC) 357 Bakenmenu [391] 429 Baket (345/TPC) 415 Baketwerner (016/USC) 171, 314 Benaa [393] 430, 435 Buri [392] 429 Djehuty (202/USC) 377 Djehuty [487] 103, 458 Djehuty [488] 458 462 Djehuty [499] Djehutyemheb (059/USC) 172, 175, 337 Djehutyemheb (238/TPC) 230, 232, 390 Djehutynakht (060/USC) 87, 187, 189, 190, 337 Djoser 8n28, 23, 27, 55n6, 59, 64, 70n44, 285 Gemankh 215 Hapyaa (186/USC) 369 Harsiese 98 Hatiay (044/USC) 147, 149, 150, 196, 330 Hatiay (184/USC) 369 Hatiay (227/TPC) 221, 224, 386 Hatiay (228/TPC) 224, 386 Hatiay (331/TPC) 411 Hatiay [454] 103, 113, 114, 116 Hatiay [454] 449 Hatiay [493] see Userhat Hatiay [493] Hatshepsut 242 Hednakhte 70n45 Hekamaatreneheh (232/TPC) 238, 239, 388 Hekaneheh 273n70 Hemy [456] 449 Hesynebef (048/USC) 110, 112, 113, 198, 333 Hetepherakhty 252 Hetepsekhemwy 91, 285 Horemheb (king) 111, 91137, 141, 143, 167, 281, 283 Horemheb (046/USC) 111, 5111, 45, 79, 80n82, 84n5, 89, 95, 102, 103, 110, 112, 113, 124, 127, 130, 133, 141, 143, 152, 165, 174, 179, 193, 195, 198, 269, 330 Horemheb (187/USC) 369 Hori (189/USC) 370, 435 Hori (190/USC) 371 Hori (191/USC) 371 Hori (231/TPC) 388

Hori [457] 432, 450 Hori [458] 450 Hori called Re [459] 450 Hormin (047/USC) 72n50, 73, 102, 103, 146, 153, 155, 157, 333 Hormose (188/USC) 370 Hornefer/nakht (342/TPC) 414 Horus Sekhemkhet 61, 83, 285 Huy (229/TPC) 73, 75, 82n95, 226, 227, 387, 395 Huy (230/TPC) 221, 222, 388 Ниу (330/ТРС) 411 Huy (352/Bub) 243, 247 Huy [455] 449 Huya (185/USC) 369 Huynefer (045/USC) 172, 173, 174, 191, 253, 330 Ну (343/ТРС) 414 Ianefer (002/USC) 171, 192, 308 Iniuia 281 Iniuia (009/USC) 95, 124, 125, 126, 127, 131, 152, 294, 312 Inu-? (143/USC) 355 Iny (129/USC) 350 Iny (142/USC) 74, 355 Ipay 81, 82, 226n83 Ipay (291/TPC) 400 Ipu [373] 96, 97, 280, 424 Ipuia (212/TPC) 75, 82n95, 210n31, 221, 223, 227, 272, 381 Ipy (211/TPC) 221, 222 Ipy [372] 82, 123n117, 127, 281, 353, 354, 423 Irdjedy (012/USC) 147, 151, 193, 314 Iry (144/USC) 73, 356 Irviry (296/TPC) 402 Iryiry [385] 428 Isisnofret 80 Itet (145/USC) 356 Itefnefer (297/TPC) 402 Iunu 81 Iurudef (003/USC) 161, 178, 308 Iuty [371] 423 Iwy [370] 423 Iwy [497] 462 Iy-iry 98 Ka-aper 21 Kagemni 20, 75, 203, 209, 216

Kamesi(u) (351/TPC) 417 Kasa [478] 455 Kasa [479] 79, 455 Kay [476] 455 Kem [477] 455 Kennakht (413/TPC) 413 Keses (200/USC) 376 Khaa (333/TPC) 411 Khaemneter (193/USC) 373 Khaemwaset (192/USC) 79, 80, 174, 266, 274, 275, 276, 371, 372 Khaemwaset (334/TPC) 223, 406, 412 Khaemwaset Kyawia [460] 451 Khaptah (349/TPC) 222, 416 Khay (050/USC) 189, 193, 334 Khay (051/USC) 147, 152, 334 Khay (194/USC) 177, 373 Khay (233/TPC) 389 Khay (335/TPC) 412 Khay [461] 451 Khayemipet (049/USC) 172, 333 Khayempet [500] 463 Khentika called Ikheki 207, 395 Khentisaennebta [463] 451 Khnumhotep (TT 26) 177 Khonsu 81 Khonsupawadj [462] 451 Khonsu named Ta (TT 31) 281n98 Khuywer 136n141 Kyiri (199/USC) 376 Mahu (030/USC) 171, 173, 174, 193n272, 281, 324 Mahu (218/TPC) 74, 115, 116, 213, 215, 216, 217, 222, 224, 231n93, 383 Mahu (315/TPC) 406 Mahuy (316/TPC) 212, 207 Mahuy [422] 440 Maia (355/Bub) 76, 245, 247, 248, 419 May 300 May (029/USC) 189, 191, 323 May (168/USC) 187, 363 May [421] 440 May (TA 14) 125 Maya (028/USC) 111, 73, 78, 84, 89, 124, 125, 129, 130, 134, 1411152, 144, 146, 155, 156, 165, 166, 180, 223, 224, 248, 253, 283, 294, 295, 296, 322 Maya [420] 439

Men 218 Menkauhor 22, 38, 203, 234, 287 Menkaure 42 Menkheper [423] 119, 440 Merenptah 80n84, 249 Merenptah [427] 441 Mereruka 20, 75, 77, 203, 209, 300 Meritaten 111 Mernakht (219/TPC) 75, 226, 227, 232, 383 Merya (220/TPC) 75, 221, 233, 384 Meryhor (321/TPC) 408 Merymaat (031/USC) 171, 182, 324 Merymaat (319/TPC) 408 Merymery [431] 217, 442 Meryptah [428] 441 Meryptah [429] 116, 117, 437, 441, 461 Meryptah [430] 442 Meryre (221/TPC) 73, 203, 228, 384 Meryre (320/TPC) 408 Meryre/Sennefer (356/Bub) 76, 241, 243, 244, 245, 267n57, 419 Meryre I (TA 04) 122, 125, 1331127 Merysakhmet (357/Bub) 76, 241, 245, 247, 248, 419 Mery(ty)neith/re (032/USC) 34, 36, 41n60, 42, 74, 89, 95, 120, 122, 123, 125, 134, 148, 149, 195, 196, 294, 325 Mesi 217 Messy (322/TPC) 408 Minhotep Hututu (318/TPC) 407 Minmose [424] 440 Minmose [425] 440 Minnakht (317/TPC) 407 Minnakht [426] 441 Minnefer 89, 172, 173, 190, 191, 192 Mose 82 Mose (222/TPC) 74, 75, 230, 231, 384 Mose [432] 443 Mutnodjmet see Amenia-Mutnodjmet Naherhu (169/USC) 364

 Naherhu (109/USC)
 304

 Naherhu (323/TPC)
 409

 Nahuher [433]
 443

 Nakht [446]
 446

 Nakhtamun (328/TPC)
 410

 Nakhtdjehuty (328/TPC)
 410

 Nakhtdjehuty (328/TPC)
 410

 Nakhtdjehuty (328/TPC)
 410

 Nakhtmin
 1411152

 Nakhtmin (503/AVV)
 464

 Nakhtmontu (175/USC)
 366

Nakhty (176/USC) 366 Nakhty (177/USC) 366 Nebansu (223/TPC) 75, 213, 215, 385 Nebmehyt (033/USC) 171, 178, 325 Nebmerutef (172/USC) 365 Nebmose [435] 444 Nebnefer (030/USC) 171, 173, 174, 193n272, 281, 324 Nebneheh [436] 444 Nebneteru [437] 115, 116, 217, 218, 219, 437 Nebwer (171/USC) 364 Nedjem (178/USC) 366 Nedjem-mennefer (179/USC) 367 Nedjetempet 207n22, 227, 228 Neferhat 280 Neferher (224/TPC) 213, 215, 217, 385 Neferher (324/TPC) 409 Neferher [439] 445 Neferher [495] 461 Neferhotep I 40 Neferhotep (036/USC) 171, 178, 192, 327 Neferhotep (325/TPC) 409 Neferhotep [440] 445 Neferhotep (TT 50) 257 Neferkare 235 Nefermose (173/USC) 365 Neferrenpet 177 Neferrenpet (034/USC) 76, 86, 171, 177, 192, 326 Neferrenpet (035/USC) 177, 189, 327 Neferrenpet (225/TPC) 82n95, 230, 232, 386 Neferrenpet [438] 445 Nefersekheru (326/TPC) 409 Neferseshemptah 395, 396 Neferseshemre 226 Nefertemhotep [441] 445 Nefertiti 111 Neferweben 107n87 Nehehenitef [445] 446 Nehemay [444] 446 Nehesy 242n131 Nehesy (358/Bub) 76, 241, 420 Nehy (174/USC) 365 Nemtymose [442] 446 Nena [443] 446 Nennaemdiamun (037/USC) 171, 181, 327 Netjerikhet Djoser see Djoser Netjerwymes (359/Bub) 69n39, 76, 241, 247, 249, 273170, 420

Niankhba 187 Miay [434] 444 Ninetjer 91, 285 Ny (170/USC) 364 Nyuserre 58 Osorkon II 98 Paatenemheb (150/USC) 132n126, 357 Paatenemheb (TA 14) 138 Pabes (018/USC) 188, 193, 316 Pagerger [404] 434 Pahemneter 160 Pahemneter (158/USC) 317, 360, 432 Pahemneter [400] 431 Paherypedjet (159/USC) 361 Pakana 223 Pakharu (157/USC) 359 Pakharu (216/TPC) 75, 221, 222, 382 Pamerikhu (344/TPC) 415 Panakhtemdedu (155/USC) 359 Panebpahau [396] 103, 431 Panehsy 165, 177 Panehsy (090/USC) 146, 147, 148, 181, 343 Panehsy (154/USC) 358 Panehsy [397] 431 Panehsy (TA 06) 298n14 Paraemheb (156/USC) 359 Paraemheb [398] 103, 431 Paraherwenemef [399] 431 (Pa-)Rahotep (020/USC) 171, 177, 184, 273, 274, 277, 316, 360 Parakhnawa see Netjerwymes Parennefer (TT 188; TA 07) 1251119 Pauty [394] 430 Paser (021/USC) 161, 167, 181 Paser (022/USC) 188, 318 Paser (305/TPC) 404 Paser [401] 432 Paser [402] 71, 432 Paser [403] 432 Paser [494] 461 Pashed (160/USC) 361 Pay (017/USC) 124, 131, 151, 152, 177, 185, 196, 254, 257, 260, 270n63, 295, 315, 351 Pay (149/USC) 357 Pay (302/TPC) 403 Pavtenheb 177 Penaa (023/USC) 189, 196n280, 318

Penamun (151/USC) 358 Penamun (215/TPC) 74, 221, 382 Penamun (303/TPC) 212-213, 403 Penamun [395] 430 Penamun (502/AVV) 464 Pendua (019/USC) 188, 195, 196, 197, 198, 316 Pendua (153/USC) 358 Peniuny 81 Penmehyt (304/TPC) 403 Pennesuttawy (305/TPC) 403 Penrennutet (152/USC) 358 Penrennutet (353/Bub) 76, 247, 249, 418 Pepi I 57n9, 64, 65 Peraaerneheh (024/USC) 150, 160, 161, 166, 167, 283, 318 Petiese 98 Piay (307/TPC) 404 Piay [405] 434 Ptahemhat Ty [408] 269, 270, 435 Ptahemheb (137/USC) 352Ptahemheb (162/USC) 361 Ptahemheb (308/TPC) 404 Ptahemwia (025/USC) 96, 97, 102, 103, 120, 122, 123, 125, 161, 168, 199, 209, 243, 294, 319 Ptahemwia (026/USC) 155, 161, 163, 165, 319 Ptahemwia [407] 432 Ptahhotep [419] 103, 439 Ptahhotep (LS 31) 89 Ptahmay (163/USC) 362 Ptahmay (217/TPC) 230, 234, 382 Ptahmay (309/TPC) 223, 405 Ptahmay (310/TPC) 405 Ptahmay [409] 103, 435 Ptahmay [410] 435 Ptahmay [411] 436 Ptahmose (027/USC) 98, 118n105, 146, 153, 156, 157, 163, 174, 254, 256n26, 264n49, 266n51, 281, 319 Ptahmose (164/USC) 362 Ptahmose (165/USC) 362 Ptahmose (166/USC) 363 Ptahmose (167/USC) 258, 259, 262, 263, 264, 265, 363 Ptahmose (311/TPC) 405 Ptahmose (312/TPC) 405 Ptahmose (354/Bub) 76, 241, 243, 418 Ptahmose [412] 103, 120, 436, 437, 461 Ptahmose [413] 119, 250n3, 437

Ptahmose [414] 438 Ptahmose [415] 438 Ptahmose [416] 438 Ptahmose [417] 438 Ptamose[418] 107, 110, 439 Ptahmose [491] 103, 437, 442 Ptahnefer (313/TPC) 406 Ptahsety (314/TPC) 406 Ptahshepses 227 Ptolemy III Uergetes 19 Ptolemy XII Neos Dionysos 19 Pyay (161/USC) 361 Qenherkhepshef (234/TPC) 238, 389 Ra [447] 447 Raia (041/USC) 171, 181 Raia (042/USC) 73, 147, 151, 152, 156n187, 156n189, 177, 183, 196, 198, 199, 315, 329 Raia(y)/Hatiay (360/Bub) 76, 247, 421 Ramesses 1 69n39, 145 Ramesses II 70n45, 80, 82, 249, 251, 257, 280n88 Ramesses IV 239 Ramessesemheb [449] 447 Ramessesemperre [448] 447 Ramessesnakht (040/USC) 171, 329 Ramessesnakht (183/USC) 368 Ramessesnakht [450] 448 Ramessesnakht [451] 448 Ramesses-userkhepesh (226/TPC) 386 Ramessu 145n165 Ramose 69n39 Ramose (039/USC) 124, 133, 151, 166, 167, 193, 198, 328 Ramose (180/USC) 368 Ramose (181/USC) 368 Ramose (182/USC) 368 Ramose (TT 55) 354, 442 Raneb 88n27, 91, 285 Rashepses (LS 16) 207 Ray (043/USC) 127n122, 171, 257, 329 Ray/Raia [452] 448 Rekhinheret (330/TPC) 410 Rekhmire (TT 100) 108, 109 Remy (329/TPC) 410 Resh (361/Bub) 76, 241, 421 Ry (038/USC) 10, 95, 96, 97, 98, 124, 131, 151, 152, 167, 169, 182, 196, 198, 199, 295, 327

Sa (350/TPC) 224, 416 Sa [464] 115, 116, 451 Sa-aset [465] 452 Sa-atum (prince) 245 Sahure 58 Saka [468] 453 Sakeh [474] 454 Samut (052/USC) 172, 184, 273n69, 334 Samut [466] 452 Sapair (346/TPC) 415 Sapair [467] 218n60, 452 Satre (QV 38) 1431156 Sayempetref (195/USC) 374 Sayempetref (336/TPC) 412 Seba [470] 453 Seba [471] 453 Sekhemkhet see Horus Sekhemkhet Sementawy (023/USC) 189, 196n280, 318 Senetruiu [496] 245, 462 Senged 127n122 Serbykhen Iby (196/USC) 375 Seth/Setesh (362/Bub) 76, 243, 421 Sethherwenemef (337/TPC) 413 Seti 145n165 Seti I 1n1, 145, 151 Setv 81 Sety (197/USC) 375 Sety (198/USC) 376 Sety (338/TPC) 413 Shepseskaf 286 Sheshong 98 Siankhuptah 395 Smenkhkare 1n1 Snefru 81 Sobekhotep [473] 103, 454 Sobekmose [472] 103, 454 Suheruwyamun (053/USC) 161, 167, 335 Suner (054/USC) 172, 335 Sutu [469] 453 Suty 165 Suty [475] 454 Suty (TA 15) 376 Ta 82 Tasahuy (055/USC) 172. 178, 335 Tatia (056/USC) 161, 167, 168, 181, 232, 335, 433 Taya [480] 456 Tenerdipara 181n248

Teti [484] 457 Teti(-Merenptah) 5n12, 20, 203, 287, 301 Tetu (340/TPC) 413 Thutmosis 279n82 Thutmosis I 93n43, 213n39 Thutmosis III 97, 258, 260, 280, 299, 391 Thutmosis IV 99, 103, 106, 213n213, 245, 299 Thutmosis (363/Bub) 76, 194n273, 243, 247, 422 Thutmosis [489] 460 Thutmosis [490] 460 Thutmosis [491] 104, 105, 106, 110, 116, 119 Thutmosis [492] 109, 110, 461 Tia (057/USC) 95, 150, 161, 164, 166, 178, 184, 193, 198, 296, 336 Tia-Satre 145 Tjairy (058/USC) 189, 190, 191, 336 Тјау (235/ТРС) 215, 389 Тјау (236/трс) 74, 230, 232, 390 Tjay (237/TPC) 213n38, 390 Tjay [485] 458 Tjener/Tjel (348/TPC) 416 Tjener/Tjel [482] 457 Tjener/Tjel [483] 457 Tjet (341/TPC) 414 Tjet [486] 458 Tjetji 207n22 Tjunery (201/USC) 167, 317, 377 Tyay (235/TPC) 75 Tutankhamun 21, 81, 82n97, 123, 139, 140, 144, 199, 213n39, 283, 294, 297, 299 Unas 83 Ugaf 40 Urkhiya (004/USC) 73, 146, 153, 155, 156, 157, 1581191, 159, 163, 308 User (014/USC) 314 Useramun (301/TPC) 403 Userhat (Hatiay) [493] 1411152, 233, 461 Userkaf 286 Usermaatre-emheb [498] 462 Usermaatrenakht (015/USC) 171, 314 Wadjmose (013/USC) 77, 161, 164, 172, 191, 192, 314 Wahty 241, 246

Wenefdjedsen (402/TPC) 402

 Wepwawetmose (147/USC) 356
 Yny (146/USC) 356

 Wesy [389] 107, 389
 Ypu [387] 428

 Ya (289/TPC) 400
 Yupa (011/USC) 159, 163, 177, 309, 313

 Yader / Userpehtynesu [390] 429
 Yuyu [386] 428

 Yamen (101/USC) 147, 150, 151, 167, 312
 Yuyu [386] 428

3 Museum Objects

| Amsterdam, Allard | l Pierson Museum | ÄMP 2297 | 77, 234, 383 |
|--------------------|-----------------------|-----------|--------------------|
| 8851 | 374 | ÄMP 3427 | 437 |
| 17000 | 374 | ÄMP 4704 | 216n53 |
| | | ÄMP 5097 | 216n53 |
| Ann Arbor, Kelsey | Museum of Archaeology | ÄMP 7171 | 457 |
| 1981.4.4 | 321 | ÄMP 7173 | 457 |
| | | Äмр 7269 | 423 |
| Avignon, Musée Ca | alvet A4 | ÄMP 7270 | 156n187, 329 |
| | 309 | ÄMP 7271 | 156n187, 329 |
| | | ÄMP 7272 | 115, 116, 452 |
| Baltimore, Walters | s Art Museum | ÄMP 7273 | 446 |
| 22.106 | 320 | ÄMP 7274 | 72n50, 333 |
| 22.128 | 331 | ÄMP 7275 | 328 |
| 22.86 | 323 | Äмр 7276 | 441 |
| | | ÄMP 7277 | 328 |
| Berlin, Ägyptische | s Museum und Papyrus- | Äмр 7278 | 328 |
| sammlung | | ÄMP 7279 | 441 |
| ÄMP 33 | 360 | ÄMP 7281 | 451 |
| ÄMP 39 | 216n51 | Äмр 7289 | 455 |
| ÄMР 57 | 371 | ÄMP 7290 | 328 |
| ÄMP 822 | 440 | ÄMP 7305 | 333 |
| Äмр 1267 | 216n52 | ÄMP 7306 | 328 |
| Äмр 1284 | 375 | ÄMP 7307 | 430 |
| Äмр 1446 | 420 | ÄMP 7315 | 454 |
| Äмр 1627 | 312 | ÄMP 7320 | 115, 116, 215, 382 |
| Äмр 1628 | 312 | ÄMP 7321 | 438 |
| ÄMP 1631 | 321 | ÄMP 7322 | 444 |
| ÄMР 1632 | 266n51, 321 | ÄMP 7781 | 452 |
| Äмр 1785 | 375 | Äмр 8665 | 375 |
| ÄMP 1882 | 375 | ÄMР 7314 | 334 |
| ÄMР 1935 | 216n53 | Äмр 7316 | 357 |
| ÄMP 2070 | 325 | ÄMР 7317 | 358 |
| Äмр 2087 | 387 | ÄMP 7991 | 216n53 |
| Ämp 2088 | 323 | ÄMP 8042 | 456 |
| Äмр 2089 | 323 | ÄMP 12410 | 269, 270 |
| ÄMP 2273 | 442 | ÄMP 12411 | 269n60, 270435 |
| ÄMP 2276 | 436 | ÄMP 12412 | 269n60, 271 |
| Ämp 2286 | 434 | Äмр 12694 | 325 |
| ÄMP 2290 | 326 | ÄMP 19718 | 321 |
| | | | |

| | Museum und Papyrus- | CG |
|---------------------|-------------------------|----|
| sammlung (cont.) | | CG |
| Äмр 20363 | 331 | CG |
| ÄMP 21595 | 419 | CG |
| Äмр 22663 | 331 | CG |
| ÄMP 24022 | 313 | CG |
| ÄMP 31009 | 218n62 | CG |
| _ | | CG |
| •••• | useum and Art Gallery | CG |
| inv. no. 134'72 | 309 | CG |
| | | CG |
| Bologna, Museo Civi | 0 | CG |
| EG 1885 | 103, 331 | CG |
| EG 1886 | 103, 331 | CG |
| EG 1887 = 1869 | 103, 331 | CG |
| EG 1888 | 103, 331 | CG |
| EG 1889 | 103, 331 | CG |
| EG 1891 | 103, 319 | CG |
| EG 1892 | 103, 431 | CG |
| EG 1893 | 103, 454 | CG |
| EG 1894 | 310 | JE |
| EG 1944 | 103, 333 | JE |
| EG 1945 | 103, 439 | JE |
| EG 3136 | 103, 560 | JE |
| NI 1913 | 447 | JE |
| P. 1094 | 411 | JE |
| | | JE |
| Boston, Museum of | | JE |
| 24.981 | 403 | JE |
| 25.635 | 406 | JE |
| 29.730 | 367 | JE |
| 34.50 | 405 | |
| 36.261 | 420 | JE |
| 1973.483 | 406 | |
| 1974.315 | 384 | JE |
| 1974.468 | 310 | JE |
| 1975.702 | 440 | JE |
| 1977.717 | 312 | JE |
| • | aux d'Art et d'Histoire | JE |
| E 3053-3055 | 445 | |
| E 5183 | 448 | JE |
| E 5189 | 313 | JE |
| Cairo, Egyptian Mus | eum | JE |
| CG 457 | 461 | JE |
| CG 567 | 313 | JE |
| CG 584 | 436 | JE |
| CG 630 | 433 | JE |
| | | |

| CG 763 | 354 |
|------------------------|---------------------|
| CG 805 | 451 |
| CG 827 | 432 |
| CG 1014 | 273n70 |
| CG 1034 | 326 |
| CG 1062 | 313 |
| CG 1220 | 367 |
| CG 4161-4164 | 367 |
| CG 4322 | 359 |
| CG 4323 | 359 |
| CG 20153 | 262n48 |
| CG 34054 | 425 |
| CG 34098 | 446 |
| CG 34183 | 213n39 |
| CG 34187 | 290n133 |
| CG 34508 | 367 |
| CG 47188 | 367 |
| CG 47209–47211 | 367 |
| CG 47221 | 367 |
| CG 68001 | 412 |
| JE 42 = CG 38411 | 400 |
| JE 3299 | 431 |
| JE 4103 | 321 |
| JE 4104 | 321 |
| JE 4105 = CG 12018 | 321 |
| JE 4106 = CG 5426 | 321 |
| JE 4461 = CG 46564 | 321 |
| JE 4462 = CG 47181 | 321 |
| JE 4494 | 321 |
| JE 4647 = CG 46563 | 374 |
| JE 4873 = TN 14.6.24.2 | 28 |
| | 320 |
| JE 4874 = TN 14.6.24.2 | 27 |
| | 320 |
| JE 4875 = 14.6.24.30 | 320 |
| JE 4736 = CG 604 | 374 |
| JE 4737 = CG 606 | 374 |
| JE 4872 = TN 12.6.24.1 | 1 = SR 11754 |
| | 374 |
| JE 4950-4953 = CG 4 | 7216, 47207, 47121, |
| 47653 | 462 |
| JE 6499 = CG 47618 | 455 |
| JE 8371 = CG 17109 = 7 | IN 7.11.24.3 |
| | 163n204, 319 |
| JE 8374-8379 | 333 |
| JE 8380a | 406 |
| JE 8380b-d | 333 |
| JE 8382 | 333 |
| JE 8383 | 319 |
| | |

```
JE 8385 = CG 1105
                      377
JE 8778
                      455
                      440
JE 8779 = CG 34050
JE 8781 = TN 14.3.25.6
                      455
JE 10079
                      312
JE 10080 = TN 5.11.24.9
                      449
JE 10174 = CG 34182
                      222n70, 388
JE 11332
                      332
JE 11333
                      332
JE 11334
                      332
JE 11335 = CG 34516
                     167n218, 377
JE 11913
                      381
JE 11975 = TN 5.7.24.15
                      381
JE 14126
                      350
JE 14975 = JE 48840 = sr 13738
                      328
JE 15033
                      354
JE 15114 = CG 34038
                      461
JE 15115 = TN 14.1.25.5
                      355
JE 17470-17471 = CG 4325-4326
                      433
JE 18181 = CG 34049
                      423
JE 18559 = CG 713
                      326
JE 18922
                      451
JE 18923
                      462
JE 18924 = CG 34516 B
                      377
JE 18924 = TN 20.1.21.3
                      457
JE 18925 = TN 27.3.25.15
                      352
JE 18927 = TN 19.5.25.1-19.5.25.2
                      224n18, 416
JE 18928 = TN 26.11.24.7
                      445
JE 19181 = CG 628
                      458
JE 20197-20199 = CG 4221-4224
                      455
JE 20221
                      462
JE 20222
                      445
JE 21772 = TN 11.11.24.5 = IM 18926
                      224n81, 416
JE 21871 = CG 806
                      450
JE 22109 = CG 597
                      444
JE 23257 = CG 23094 217, 383
```

```
JE 25145 = CG 4330
                     425
JE 25641
                     386
JE 27862 = CG 1169
                     277n80, 354
JE 27914 = CG 23079 407
JE 27947 = TN 4.3.25.1
                     408
JE 27958
                     369
JE 27961 = CG 642
                     362
JE 33107 = CG 34055
JE 33172 = CG 48500 = Loret NI 116A
                     389
JE 33176 = CG 48501 = Loret NI 118
                     389
JE 33238 = SR 14082 = Loret NI 180
                      413
JE 33255 = Loret NI 197
                     213n38, 390
                     115, 116, 217, 383
JE 33256
                     383
JE 33258
JE 33259
                     217, 383
                     217, 383
JE 33260
JE 34188
                     235n110
JE 34542 = TN 22.11.24.9 = SR 13463
                     390
JE 35256
                     40n56
JE 36853
                     411
JE 36856
                     413
JE 38539
                     404
JE 39140
                     412
JE 39925 = CG 68001 389
JE 40000
                     321
JE 40016 = TN 17.11.24.2
                     372
JE 40016 = TN 17.11.24.2
                     266n56, 176n77, 372
                     368
JE 40693
JE 41525
                     372
JE 41532
                     321
JE 41665
                     381
JE 43271
                     370
JE 43272
                     3^{23}
JE 43273
                     323
JE 43274
                     323
JE 43275 a-g = SR 11793
                     376
JE 43275 h-r = SR 11798
                     376
JE 43275 s, t, u = SR 11799
                     376
```

| Cairo, Egyptian Muse | eum (cont.) | TN 10.6.24.12 | 406, 412 |
|----------------------|--------------|-----------------|-----------------|
| JE 43276 | 370 | TN 11.1.25.12 | 405 |
| JE 43277 | 370 | TN 12.6.24.6 | 406 |
| JE 44722 | 381 | TN 12.6.24.20 | 412 |
| JE 44884 | 381 | TN 14.3.25.6 | 453 |
| JE 44924 | 381 | TN 14.6.24.2 | 405 |
| JE 44925 | 384 | TN 14.6.24.25 | 370 |
| JE 44926 | 384 | TN 14.6.24.29 | 312 |
| JE 44928 | 384 | TN 14.11.24.2 | 374 |
| JE 44929 | 384 | TN 17.5.25.1 | 384 |
| JE 44930 | 384 | TN 17.5.25.7 | 407 |
| JE 46190 | 352 | TN 17.6.24.5 | 370 |
| JE 46191 | 352 | TN 17.6.24.9 | 376 |
| JE 48845 = TN 14.4 | | TN 17.6.24.13 | 381 |
| <i>j</i> i io ii | 273n68, 317 | тn 17.6.25.1а–е | 381 |
| JE 50340 | 447 | TN 17.6.25.5 | 384 |
| JE 51515 | 447 | TN 17.11.24.2 | 372 |
| JE 52542 = SR 11766 | | TN 18.12.19.1 | 407 |
| JE 59128 | 98n61, 427 | TN 19.6.24.1 | 323 |
| JE 65061 | 159, 309 | TN 19.6.24.4 | 370 |
| JE 89046 | 360 | TN 19.6.24.5 | 370 |
| JE 89624 | 184 | TN 19.6.24.10 | 323 |
| JE 90221 | 363 | TN 19.6.24.11 | 370 |
| JE 95539 = CG 690 | | TN 19.6.24.13 | 323 |
| JE 99076 | 325 | TN 19.6.24.15 | 370 |
| JE 99640 | 308 | TN 19.6.24.16 | 370 |
| P. 52002 | 187n262, 364 | TN 19.6.24.17 | 370 |
| P. 52003 | 187n262, 364 | TN 19.6.24.18 | 370 |
| TN 1.7.24.3 | 412 | TN 20.1.21.4 | 447 |
| TN 1.7.24.5 | 405 | TN 20.1.25.5 | 426 |
| TN 1.7.24.6 | 406, 412 | TN 20.3.25.5 | 443 |
| TN 1.12.81.1 | 433 | TN 21.6.24.12 | 381 |
| TN 2.11.24.1 | 387 | TN 21.6.24.16 | 381 |
| TN 3.4.24.13 | 312 | TN 22.1.21.1 | 446 |
| TN 3.7.24.1 | 412 | TN 22.5.25.1 | 385 |
| TN 3.7.24.2 | 384 | TN 25.1.15.7 | 384 |
| TN 3.7.24.12 | 405 | TN 25.6.24.1 | 369 |
| TN 5.7.24.18 | 405 | TN 25.6.24.6 | 320 |
| TN 5.11.24.7 | 374 | TN 25.6.24.7 | 312 |
| TN 6.4.23.12 | 441 | TN 26.11.24.4 | 356 |
| TN 6.11.26.1-2 | 462 | TN 27.3.25.17 | 381 |
| TN 7.11.24.1 | 426 | TN 27.6.24.2 | 381 |
| TN 7.11.24.5 | 374 | TN 27.6.24.9 | 412 |
| TN 8.6.24.10 | 381 | TN 27.6.24.10 | 310 |
| tn 8.6.24.20 | 332 | TN 27.6.24.11 | 412 |
| tn 8.11.26.4 | 409 | TN 28.11.24.5 | 313 |
| tn 8.11.26.6 | 405 | TN 29.6.24.8 | 381 |
| TN 9.11.24.1 | 374 | TN 31.5.25.11 | 152n179, 281n94 |
| TN 10.6.24.8 = sr 11 | 732 | | |
| | 381 | | |
| | | | |

| Cairo, National Museum of Egyptian Civi- | | Essen, Museum Folkwang P. 143 | |
|--|-------------------------------|-------------------------------|-------------------------|
| lization excavation no. 19396 | | | 310 |
| | 416 | Florence, Museo Egizi | 0 |
| Cambridge, Fitzwilliar | n Museum F.SS.40 | 1605 = 2600 | 258n34, 315 |
| Cumpringe, Ph2winnar | 448 | 1605 = 2600 1606 = 2601 | 254n22, 271, 315 |
| | 440 | | |
| Chicago, Art Institute | 1804.246 | 1790 1812 | 437 326 |
| Chicago, Ant Histitute | | | 103, 458 |
| | 312 | 2207 | 103, 458 |
| Chicago, Field Museur | $n a a a n a \pi \pi - a a t$ | 2222-2225 | • • • |
| 0 | 279n82, 460 | 2237 | 431 |
| no. 31288 | 2791182, 400 | 2338 | 103, 354 |
| Chierry Orientel Inst | | 2339 | 103, 354 |
| Chicago, Oriental Inst | | 2532 | 336 |
| 10591 | 331 | 2537 | 436 |
| 10595 | 325 | 2538 | 440 |
| | | 2565 | 103, 104, 105, 116, 461 |
| Compiègne, Musée An | | 2566 | 331 |
| L. 496 | 321 | 2567 | 103, 354, 424 |
| | | 2584 | 103, 435 |
| Copenhagen, Ny Carls | 0 11 | 2588 | 103, 431 |
| ÆIN 45 | 428 | 2589 | 103, 454 |
| ÆIN48 | 336 | 2592 | 424 |
| ÆIN 53 | 430 | 2593 | 103, 113, 114, 116, 449 |
| ÆIN 714 | 310 | 2610 | 103, 354 |
| ÆIN 715 | 310 | 2788 | 103, 459 |
| ÆIN 716 | 310 | 2929-2937 | 103, 459 |
| ÆIN 897 | 420 | 3078 | 354 |
| ÆIN 1554 | 434 | 3080 | 354 |
| | | 4542 | 326 |
| Copenhagen, Thorvald | lsens Museum | 5412 | 163n203, 309 |
| H264 | 436 | 2557 | 320 |
| H349 | 434 | | |
| | | Frankfurt, Liebieghaus | |
| Darmstadt, Hessisches | Landesmuseum | 270 | 325 |
| Ae: 1,6 | 459 | IN 1643 | 320 |
| | | St.P. 425 | 323 |
| Dublin, National Muse | eum 1908.514 | | |
| | 330 | Geneva, Fondation Ga | ndur pour l'Art |
| | | FGA-ARCH-EG-0656 | 310 |
| Durham, Oriental Mus | seum | FGA-ARCH-EG-271 | 409 |
| EG 518 = N 1859 | 427 | | |
| N. 1379 | 436 | Grenoble, Musée des E | Beaux-Arts |
| N. 1965 | 179n239, 308, 336, | no. 20, inv. 1963 | 401 |
| | 347 | no. 24, inv. 1953 | 405 |
| Durham (US), Nasher | Museum of Art at | Hamburg, Museum für | Kunst und Gewerbe |
| Duke University 1984.2.3 | | 1924.123 | 323 |
| | 3 320 | 5-75 | 5.5 |
| | 0 | | |

INDEX

| Hannover, Museum Au | ıgust-Kestner | ам 14b | 434 |
|--------------------------------------|------------------------|---------------|-------------|
| 2933 | 444 | АМ 108-а | 316 |
| 4506 | 374 | AMT 1–35 | 357 |
| 1935.200.181 | 374 | AO 1a | 459 |
| 1935.200.183 | 372 | AO 1b | 459 |
| 935.200.184 | 409 | AO 2b | 459 |
| 1935.200.186 | 310 | АО за | 459 |
| 1935.200.187 | 374 | AO 4 | 459 |
| 1935.200.190 | 385 | ар 6-а | 443 |
| 1935.200.191 | 385 | ар 6-b | 443 |
| 1935.200.192 | 362 | AP 9 | 424 |
| 1935.200.196 | 456 | AP 11 | 117, 441 |
| | | AP 12 | 224n82 |
| Heidelberg, Sammlung | g des Ägyptologis- | AP 14 | 224n82 |
| chen Instituts 559 | 310 | AP 50 | 450 |
| | | AP 51a | 321 |
| Hildesheim, Roemer-F | Pelizaeus Museum | AP 51b | 321 |
| 4886 | 433 | AP 51C | 321 |
| | | AP 51d | 321 |
| Istanbul, Archaeologic | cal Museum inv. | AP 52 | 357 |
| no. 10864 | 364 | AP 53 | 119, 440 |
| | | AP 54 | 320 |
| Jerusalem, Studium Biblicum Francis- | | AP 55 | 253n20, 323 |
| canum Museum CTS-SB-06202 | | AP 56 | 460 |
| | 328 | AST 1 | 323 |
| | | AST 2 | 323 |
| Karlsruhe, Badisches I | Landesmuseum | AST 3 | 323 |
| H.1046 | 442 | AST 4 | 332 |
| | | AST 5 | 333 |
| Kuybyshev, Regional Museum | | ast 6 | 336 |
| | 315 | AST 7 | 320 |
| | | ast 8 | 321 |
| Leiden, Rijksmuseum | van Oudheden | AST 11 | 448 |
| AAL 4c, d | 424 | AST 13 | 428 |
| AAL 37 | 459 | AST 14 | 457 |
| AAL 157a-c | 360 | AST 15 | 457 |
| AD 37 | 425 | AST 16 | 177, 327 |
| AD 39 | 460 | AST 22 | 452 |
| AD 54 | 108, 439 | AST 23 | 438 |
| AH 126 | 354, 355 | AST 30a | 443 |
| AH 140C | 357 | AST 30b | 443 |
| AM 1-a | 107, 439 | аsт 44a–b | 443 |
| AM 2 | 354 | AST 45 | 442 |
| ам 6-b | 354 | AST 52 | 443 |
| ам 7 <i>bis</i> | 434 | cat. 3.2.1.24 | 443 |
| AM 7-C | 430 | EG-ZM3019 | 332 |
| ам 8-b | 115, 116, 218n61, 219, | F 1904/3.1-b | 252n9 |
| _ | 445 | F 1914/4.1 | 332 |
| AM 14a, 15, 16b, 17 | 434 | F 1987/3.3 | 329 |

| F 1987/3.10-11 | 336 | EA 551 | 332 |
|--|---------------------------|----------------------|------------------------|
| F 1993/8.1 | 323 | EA 552 | 332 |
| H. 299, 305, 30 | 9, 360 | EA 845 | 370 |
| | 436 | EA 909 | 326 |
| H.III.0000 | 332 | EA 972 | 435 |
| H.III.PPPP | 332 | EA 1119 | 118, 321 |
| н.ш.qqqqa-l | 332 | EA 1465 | 444 |
| H.III.SSSSa-c | 33 ² | EA 3076 | 459 |
| 1.86 | 449 | EA 4104 | 326 |
| i. 89 | 435 | EA 4640 | 436 |
| I. 519 | 437 | EA 5472 | 437 |
| i. 635 | 437 | EA 5513 | 415 |
| L.VII.14 | 443 | EA 8703 | 415 |
| L.VIII.20 | 459 | EA 10184 = P. Sallie | r IV |
| L.X.1 | 463 | | 279n85 |
| L.X.2 | 332 | EA 10249 = P. Anas | stasi IV |
| L.XI.7 | 434 | | 253119 |
| RA 39a | 310 | EA 10384 = P. Malc | olm |
| S. 65 | 443 | | 244n134 |
| XLII 109 | 460 | EA 12778 | 425 |
| XLII 110 | 460 | EA 22932-22934 | 456 |
| | | EA 33957 | 456 |
| Leipzig, Ägyptisches Museum Georg Stein- | | EA 35029 | 415 |
| dorff | 0 | EA 36237 | 451 |
| ÄMUL 1827 | 454 | EA 36530-36535 | 371 |
| ÄMUL 2885 | 444 | EA 36635 | 332 |
| Ū | | EA 54989 | 437 |
| Linköping, Stifts- | och Landsbibliothek | EA 56863 | 437 |
| 1 8, | 423 | EA 69863 | 458 |
| | | EA 71492 | 458 |
| Lisbon, Fundação | o Calouste Gulbenkian 205 | EA 95151 | 44n68 |
| | 310 | 55-5- | 11 |
| 310 | | London, Petrie Muse | um of Egyptian |
| Liverpool, World | Museum | Archaeology | and of 28, permit |
| M11015 | 326 | UC 12 | 429 |
| M13980 | 430 | UC 232 | 367 |
| 1113900 | т.) С | UC 14463 | 117, 441 |
| London, British N | Auseum | UC 14477 | 438 |
| EA 18 | 360 | 0014477 | т)° |
| EA 36 | 332 | Lyon, Musée des Bea | ux-Arts, Palais Saint- |
| EA 108 | 326 | Pierre inv. no. 84 | 309 |
| EA 149 | 430 | 110110 1111 1101 04 | 309 |
| EA 149 EA 155 | 430 | Mantua Palazzo To (| Giuseppe Acerbi Egyp- |
| EA 155 EA 156 | | tian Collection | 438 |
| EA 160 | 315 | | 450 |
| | 363 | Marca Matrub Archa | oological Musaum |
| EA 165 | 167n217, 317 | Marsa Matruh Archa | - |
| EA 167 | 430, 434 | | 312, 313, 323, 332, |
| EA 211 | 458 | | 334 |
| EA 550 | 332 | | |

| Marseille, Musée de | la Vieille Charité | 37.1512E | 108, 439 |
|---|------------------------|---|--|
| 211 | 301n24, 401 | 48.30.1-4 | 377 |
| 235 | 428 | | |
| 240-243 | 456 | New York, Memorial Aı | t gallery, Univer- |
| 369/1-369/3 | 456 | sity of Rochester 42.55 | |
| Manahia (Tananana | ·) Manarilia Stata Hai | | 323 |
| versity Collection 198 | e), Memphis State Uni- | New York, Metropolita | n Museum of Art |
| versity concetion ig | 367 | 04.2.527 | 260n43, 315 |
| | 307 | 08.205.3 | 354 |
| Mit Rahineh, Matha | Ramsis | 21.2.25 | 325 325 |
| MO2 = Mus. 33 = E | | 23.10.1 | 320 332 |
| MO2 - Mu3. 55 - L | 185n258, 317 | 32.103 | |
| мо5, мо8 | 98n60, 427 | 37.2.1 | 332 354 |
| M05, M00 M027 | 354 | 55.144.5 | 354 411 |
| M027 | 304 | 55•144•5 67.3 | 258, 259, 363 |
| Moscow, The Pushki | n Stata Musaum of | P. 3569 | 258, 259, 303 187n262, 364 |
| Fine Arts | ii State Wuseum of | 1.3009 | 10/11202, 304 |
| | 400 | Oxford, Ashmolean Mu | 1012 162 |
| 1295 1.1.a.5637 (4124) | 433 | Oxford, Asimolean Mu | |
| = = (, | 423 | | 354 |
| I.1a 1711 | 456 | Paris, Musée du Louvre | |
| Munich, Staatliches Museum Ägyptischer | | A 60 = N 61 = cc 84 | 442 |
| Kunst | Museum Agyptischer | A 72 = N 73 = CC 85 = | •• |
| 7089 | 332 | 11/2 - 11/5 - 0005 - | 432, 45 0 |
| Gl. 298 | 332 381 | A 116 = E 5343 = AF 57 | |
| Gl. WAF 33 | 453 | M HO = E 3545 = MP 3 | 428 |
| äs 48 | 435 436 | AF 483 = Salt no. 833 | • |
| ÄS 51 | 430 | AF 6735 | 354 437 |
| A5 31 | 440 | | |
| Naples Musee Areh | alagiaa Nagianala di | AF 9923 AF 12653 = Drovetti r | 411 |
| Naples, Museo Archeologico Nazionale di | | AF 12053 = D10Vett11 | |
| Napoli 1016 | 427 | AF 10654 - N 1954 - I | 459 Drovotti no. 055 – A.F. |
| Nouchâtel Mucáe d' | Ethnographic Eg. 199 | AF 12654 = N 1854 = I | |
| Neuchâtel, Musée d' | • • • | 2799 | 459 |
| | 388, 410 | AF 12655 = AF 2799 = - N 1850 - Drovet | n 1854 = Salt no. 991 ti no. 257 = N 1858 |
| New Haven, Yale Uni | versity Art Gallery | - 11 1039 - Diover | 459 |
| 13.1.1953 | 359 | B 6 = N 123 = AF 105 = | |
| 1937.126 | 335 | no. 423 | 310 |
| -331 | 555 | B = N 125 = LP 1641 | 0 |
| New York, Brooklyn | Museum | | 310 |
| 35.1315 | 447 | B 48 = E 3028 = N 151 | • |
| 37.39E | 328 | | 22, 234, 381 |
| 37.46E | 328 | B 50 = N 152 = N5414 | |
| 07 10 F | 450 | 5 5 511 | 414 |

414

108

463

71n49, 432

37.125E

37**.**1486E

37.440E

37.1353E

37.1487E

C 143 = N 292 = LP 1677 = Mimaut no. 394 72n54, 310 C 208 = N 304 = IM 3750 416 C 210 = N 306 = IM 3044 436 C 213 = E 3337 = im 6166 1551182, 333 C 226 256n31 D 2 = N 338 = LL 380 312 $D_{14} = N_{355} = CC_{320}$ (?) 312 D 20 = N 361 456 D 21= N 362 315 D 44 = N 363 = lp 14 = Comte d'Hauterive no. 506 434 D 49 = E3070 434 E 68 = N 762 = IM 2893 433 E 69 = N 763 = IM 2894 433 E 70 = N 725 433 E 71 = AF 2434 433 E 75 = N 760 = IM 2888 433 E 1155 = AF 2382 = Clot bey C 21 P no. 181 375 E 2208 = N 4568 375 E 3012 = IM 5305 = S 1168 300n23 E 3143 = Anastasi no. 65 309, 313 E 3860 375 E 4886 = Anastasi no. 956 559 E 5336 449 E 8420 435 E 11273 = B 56 332 E 11274 = B 57 332 E 11523 448 E 15562 315 E 25497 372 N 388 = cc 254 = D 36 = Denon no. 135 383 N 421 = IM 5269 321 $N_{518} = IM_{6149}$ 373 N 519 = AF 450 = IM 3394 N 713 = Drovetti no. 260 459

N 768 = IM 1738 371 N 772 = IM 3702 433 N 772 = IM 3703? = S 1424 433 N 773 433 N 1127 = Drovetti no. 238 459 N 1538 323 N 1851 459 N 1852 = Drovetti no. 256 459 N 2657 315 N 2986-2989 = Durand no. 93-96 108, 439, 442 N 3026 = LP 14 = Comte d'Hauterive no. 483 108, 439 OGL 2261 177n232 SH 213 = AF 12824 = IM 2870 = S 1441 321 Paris, Musée Rodin Co. 03076 = NI 237 Co. 06417 310 NI 104 315 Parma, Museo Archeologico Nazionale di Parma E.108 310 **Private collections** 310, 326, 353, 362, 363, 367, 370, 374, 385, 426, 435, 436, 443, 446, 447, 448, 452, 456, 457 Riga, National Museum of Art Sk-95 419 Rome, Musei di Villa Torlonia 554 447 557 447 Rouen, Musée départemental des antiquités, inv. no. unknown 359 San Jose, California Rosicrucian Museum 588 437

| Saqqara, Imhotep Muse 17.86 | eum inv. no. D 3/4– 353 | r |
|---|-------------------------------------|---|
| Sharm el-Sheikh Museu | ım | |
| Sharm er Sheiki Muset | 320 | |
| | <u> </u> | |
| Stockholm, Medelhavs | museet | |
| 11443 | 401 | |
| NME 23 | 439 | |
| NME 26 | 448 | |
| NME 037A,B = 32013 | | |
| NME 038A = 32011 | 360 | 1 |
| NME 053 = 32014 | 360 |] |
| NME 054 32015 | 360 | |
| St. Louis, Saint Louis A | | |
| | 85n7 | |
| St. Omer, Musée de St. | Omer | |
| St. Offici, Musee de St. | 421 | 1 |
| | 421 | |
| St. Petersburg, State He | ermitage Museum | |
| дв-738 | 311 | |
| дв-999 | 354 | |
| дв-1061 | 332 | |
| дв-1072 | 424 | |
| дв-1092 | 430 | |
| P. 1116 | 407 | |
| Strasbourg, Institut d'É versité de Strasbourg | gyptologie de l'Uni- | |
| 2540A | 163n203, 309 | |
| 2439A | 310 | |
| 243911 | 510 | |
| Sydney, Chau Chak Wir versity of Sydney | ng Museum, The Uni- | |
| NMR. 1138 | 332 | |
| NMR 1131-1133 | 232n94, 385 | |
| NMR 1134.1, 4 | 232n94, 385 | 1 |
| NMR 1135 | 232n94, 385 | • |
| NMR 1137 | 232n94, 385 | |
| - | | |
| Tokyo, Matsuoka Muse | um of Art 568 | |
| | 320 | |
| | | 2 |
| Toronto, Royal Ontario | Museum 955.79.1 3 ² 3 | |
| | | |
| Toulouse, Musée Georg | | |
| | 360 | |

Turin, Museo Egizio

| 0 | |
|--------------------|---------|
| acc. no. 1379 | 145n164 |
| cat. 3225 | 458 |
| cat. 3226 | 458 |
| cat. 3227 | 459 |
| cat. 3228 | 459 |
| cat. 1465 | 313 |
| cat. 1572 | 383 |
| CGT 22052 = cat. 1 | 1755 |
| | 448 |
| | |

Uppsala, Victoriamuseum för Egyptiska Fornsaker 35 446

Vatican, Museo Gregoriano Egizio

| 251 | 363 |
|-------------|-----|
| 19163 | 457 |
| 19163–19164 | 457 |

Vienna, Kunsthistorisches Museum

| ÄS 11 | 429 |
|---------|--------------|
| ÄS 123 | 103, 427 |
| ÄS 178 | 103, 427 |
| ÄS 214 | 332 |
| ÄS 5081 | 372 |
| ÄS 5082 | 372 |
| ÄS 5083 | 372 |
| ÄS 5095 | 372 |
| Äs 5096 | 372 |
| ÄS 5097 | 372 |
| äs 5814 | 245, 419 |
| ÄS 5815 | 419 |
| ÄS 5816 | 454 |
| ÄS 5908 | 315 |
| P. 3934 | 187n262, 364 |
| P. 3937 | 187n262, 364 |
| P. 9352 | 187n262, 364 |
| | |

Vienne (Isère), Museé des Beaux Arts et d'Archéologie NE 1555 447

Warsaw, Muzeum Narodwe 142294

150n150, 318

Zagreb, Archaeological Museum

| 548 | 437 |
|-----|-----|
| 567 | 437 |